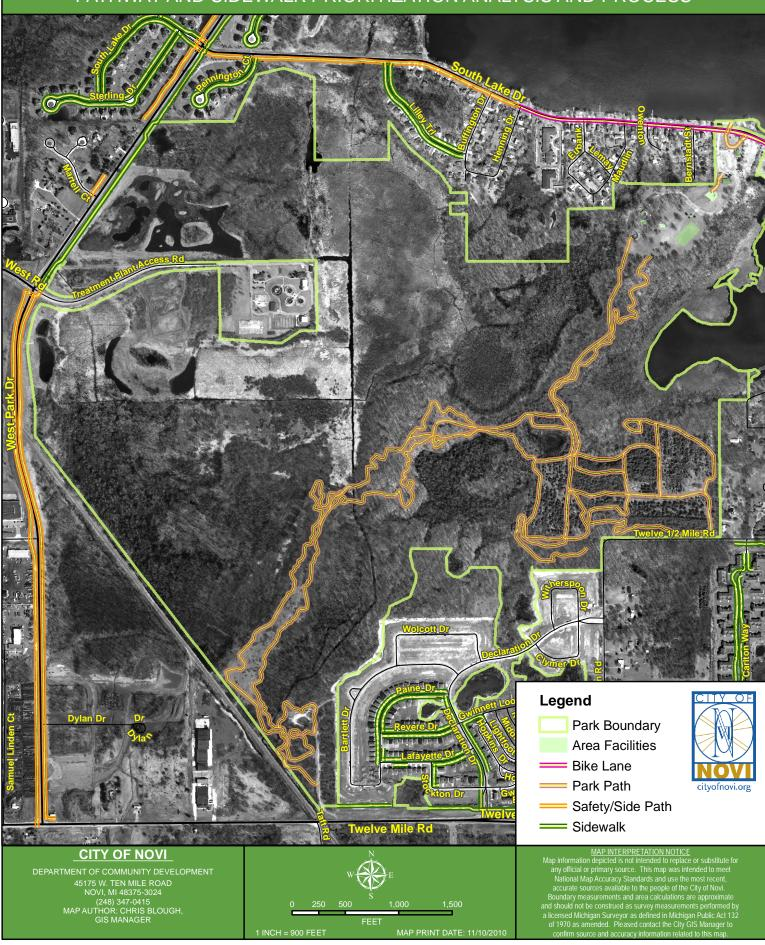
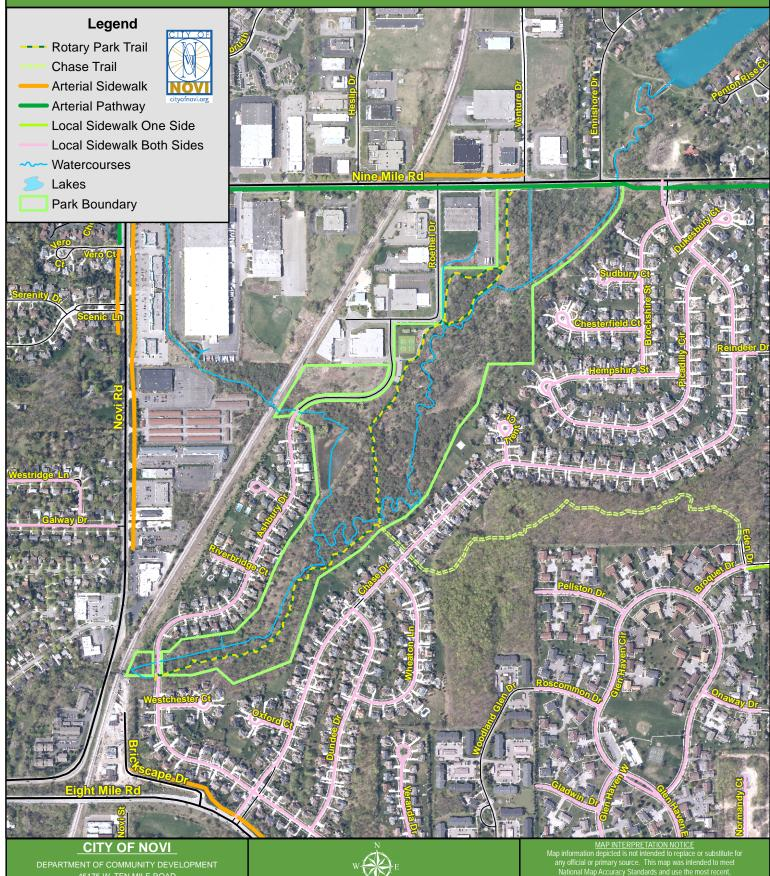
LAKESHORE PARK 2010 UPDATE PATHWAY AND SIDEWALK PRIORITIZATION ANALYSIS AND PROCESS

Page 30



ROTARY PARK 2010 UPDATE PATHWAY AND SIDEWALK PRIORITIZATION ANALYSIS AND PROCESS



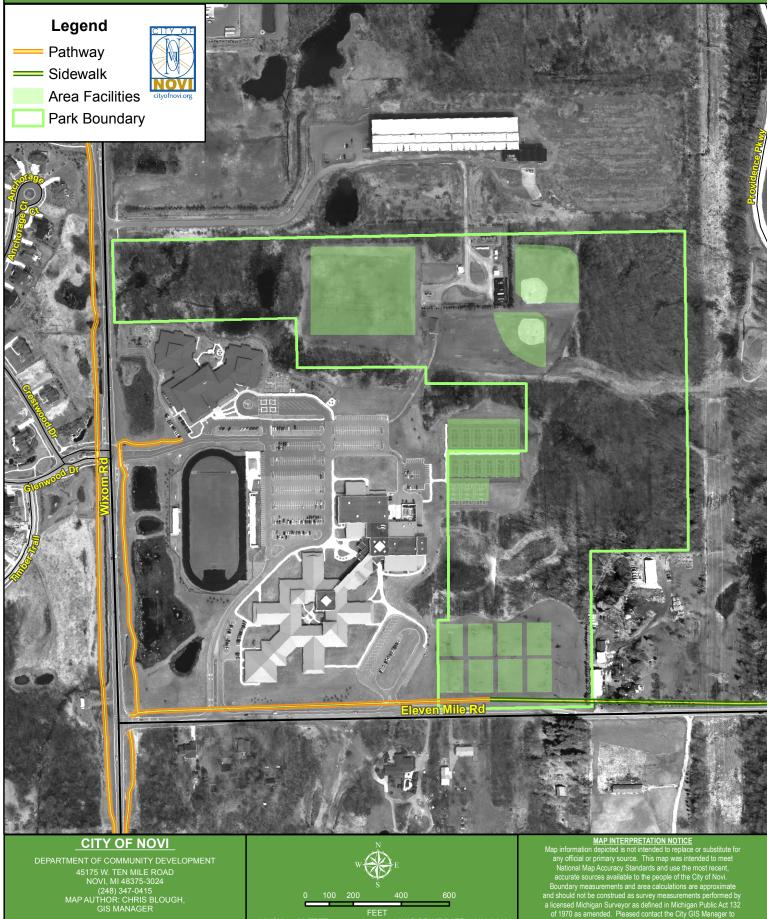
45175 W. TEN MILE ROAD NOVI, MI 48375-3024 (248) 347-0415 MAP AUTHOR: CHRIS BLOUGH, GIS MANAGER



Map information depicted is not interneed to replace or substitute for any official or primary source. This map was intended to meet National Map Accuracy Standards and use the most recent, accurate sources available to the people of the City of Novi. Boundary measurements and area calculations are approximate and should not be construed as survey measurements performed by a licensed Michigan Surveyor as defined in Michigan Public Act 132 of 1970 as amended. Pleased contact the City GIS Manager to

Page 31

WILDLIFE WOODS PARK **2010 UPDATE** PATHWAY AND SIDEWALK PRIORITIZATION ANALYSIS AND PROCESS





Page 32