# **CITY of NOVI CITY COUNCIL**



Agenda Item 6 July 13, 2015

**SUBJECT:** Approval to award a construction contract for Catherine Industrial Drive Cul-de-sac Reconstruction project to Fonson Company, Inc., the low bidder, in the amount of \$187,698, subject to final review and approval of form of agreement by City Manager's office and the City Attorney.

SUBMITTING DEPARTMENT: Department of Public Services, Engineering Division BTC

# CITY MANAGER APPROVAL:

| EXPENDITURE REQUIRED | \$ 187,697.50      |  |
|----------------------|--------------------|--|
| AMOUNT BUDGETED      | \$ 190,000         |  |
| LINE ITEM NUMBER     | 202-202.00-865.166 |  |

# **BACKGROUND INFORMATION:**

The north end of Catherine Industrial Road terminates in a large cul-de-sac that has deteriorated significantly over the past few years, and now has areas that have completely failed, as shown in the attached photos. The remainder of the road is in better condition, and improvements south of the cul-de-sac are not included with this project. (See attached June 5, 2014 memo for additional background).

Four bids were received and opened on June 24, 2015 following a public bid solicitation period. The lowest responsible bidder is Fonson Company. Fonson's bid is recommended as being in the best interest of the City as it is responsive (i.e., Fonson has complied with all requirements of the bidding instructions) and it is the lowest price.

(OHM's award recommendation letter including the bid tabulation dated June 26, 2015 is attached). A summary of the four bids is as follows:

| Bid Price<br>(including Crew Days)* |
|-------------------------------------|
| \$196,657.50                        |
| \$217,190.00                        |
| \$218,282.50                        |
| \$230,982.00                        |
|                                     |

\* Crew Days are included to compare bids, but are not included in the award.

The construction engineering services award is proposed for consideration elsewhere on this agenda. It is anticipated that this project will be completed by fall 2015.

**RECOMMENDED ACTION:** Approval to award a construction contract for Catherine Industrial Drive Cul-de-sac Reconstruction project to Fonson Company, Inc., the low bidder, in the amount of \$187,697.50, subject to final review and approval of form of agreement by City Manager's office and the City Attorney.

|                        | 1 | 2 | Υ | Ν |
|------------------------|---|---|---|---|
| Mayor Gatt             |   |   |   |   |
| Mayor Pro Tem Staudt   |   |   |   |   |
| Council Member Casey   |   |   |   |   |
| Council Member Markham |   |   |   |   |

|                        | 1 | 2 | Υ | Ν |
|------------------------|---|---|---|---|
| Council Member Mutch   |   |   |   |   |
| Council Member Poupard |   |   |   |   |
| Council Member Wrobel  |   |   |   |   |





ARCHITECTS. ENGINEERS. PLANNERS.

June 26, 2015

# City of Novi DPS - Engineering Division

26300 Lee BeGole Drive Novi, MI 48375

Attention: Ben Croy, P.E., Engineer

Regarding: Catherine Industrial Road Recommendation of Award OHM Job # 0163-14-0040

Dear Mr. Croy:

Sealed bids for the Catherine Industrial Road project were received and publicly read aloud on Wednesday, June 24, 2015. Proposals were received from four (4) bidders. The four (4) bidders and their bid amounts are summarized below and in the attached bid tabulation. The Engineer's Opinion of Construction Cost for this project was estimated to be \$171,820.

| Contractor                                | Amount       |
|-------------------------------------------|--------------|
| Fonson Company, Inc.                      | \$196,657.50 |
| Nagle Paving Company                      | \$217,190.00 |
| Florence Cement Company                   | \$218,282.50 |
| Commerce Construction & Landscaping, Inc. | \$230,982.00 |

The project scope consists of reconstruction of a cul-de-sac with new HMA road pavement, concrete curb and gutter, grading, and minor drainage improvements.

The work to be done under this Contract includes the furnishing of materials, equipment, and labor necessary to complete the proposed work, as well as all necessary restoration in accordance with the specifications.

Fonson Company Inc., located in Brighton, Michigan, is the apparent low bidder. They have positive references and have satisfactorily completed public projects for the City of Novi in the past. Based on our findings and discussions with City Staff, we recommend award of the Catherine Industrial Road project to Fonson Company, Inc., in the amount of **\$187,697.50**, per the unit prices bid for the project.

If you have any questions please do not hesitate to give our office a call at (734) 522-6711.

Sincerely, OHM Advisors

1 Mars

Jacob Rushlow, P.E.

OHM Advisors 34000 PLYMOUTH ROAD LIVONIA, MICHIGAN 48150

T 734.522.6711 F 734.522.6427

OHM-Advisors.com

Catherine Industrial Road Recommendation of Award June 25, 2015 Page 2 of 2

# Project Manager

Enclosures: Bid Tabulation

Cc: File P:\0126\_0165\0163140040\_Catherine\_Drive\\_MUNI\Award\Award Recommendation Catherine Rd.docx

| Cathe | ation for Bids Received on 6/24/15<br>rine Industrial Road<br><sup>5</sup> Novi, MI<br>OHM Job No.: 0163-14-0040 |            | Fonson Compa<br>7644 Whitmore<br>Brighton, MI 4 | e Lake Rd.   | Nagle Paving (<br>39525 W. 13 N<br>Novi, MI 4837 | lile, Ste. 300 | Florence Ceme<br>12585 23 Maile<br>Shelby Twp., N | e Rd.        | Commerce Co<br>& Landscapi<br>555 Golden Oa<br>Milford, MI 48 | ng, Inc.<br>aks Ct. |
|-------|------------------------------------------------------------------------------------------------------------------|------------|-------------------------------------------------|--------------|--------------------------------------------------|----------------|---------------------------------------------------|--------------|---------------------------------------------------------------|---------------------|
|       |                                                                                                                  |            | Phone: 810-23                                   | 1-5188       | Phone: 248-55                                    | 3-0600         | Phone: 586-99                                     | 7-2666       | Phone: 248-86                                                 | 6-7789              |
| Item  |                                                                                                                  | Estimated  | Unit                                            |              | Unit                                             |                | Unit                                              |              | Unit                                                          |                     |
| No.   | Description                                                                                                      | Quantity   | Price                                           | Amount       | Price                                            | Amount         | Price                                             | Amount       | Price                                                         | Amount              |
|       |                                                                                                                  |            |                                                 |              |                                                  |                |                                                   |              | • • • • • • • •                                               |                     |
| 1)    | Digital Video Recorded Survey                                                                                    | 1 LS       | \$1,200.00                                      | \$1,200.00   | \$1,200.00                                       | \$1,200.00     | \$1,000.00                                        | \$1,000.00   | \$1,200.00                                                    | \$1,200.00          |
| 2)    | Traffic Maintenance and Control                                                                                  | 1 LS       | \$1,800.00                                      | \$1,800.00   | \$2,400.00                                       | \$2,400.00     | \$6,100.00                                        | \$6,100.00   | \$6,200.00                                                    | \$6,200.00          |
| 3)    | Mobilization, Max. 10%                                                                                           | 1 LS       | \$18,500.00                                     | \$18,500.00  | \$12,500.00                                      | \$12,500.00    | \$20,000.00                                       | \$20,000.00  | \$18,275.00                                                   | \$18,275.00         |
| 4)    | Curb and Gutter, Rem                                                                                             | 435 Ft     | \$6.00                                          | \$2,610.00   | \$10.00                                          | \$4,350.00     | \$19.00                                           | \$8,265.00   | \$15.00                                                       | \$6,525.00          |
| 5)    | Pavt, Rem                                                                                                        | 1,750 Syd  | \$3.50                                          | \$6,125.00   | \$5.00                                           | \$8,750.00     | \$4.00                                            | \$7,000.00   | \$12.00                                                       | \$21,000.00         |
| 6)    | Subgrade Undercutting, Type II                                                                                   | 150 Cyd    | \$35.00                                         | \$5,250.00   | \$50.00                                          | \$7,500.00     | \$66.00                                           | \$9,900.00   | \$54.00                                                       | \$8,100.00          |
| 7)    | Station Grading                                                                                                  | 5 Sta      | \$4,275.00                                      | \$21,375.00  | \$3,200.00                                       | \$16,000.00    | \$2,400.00                                        | \$12,000.00  | \$2,000.00                                                    | \$10,000.00         |
| 8)    | Erosion Control, Inlet Protection, Fabric Drop                                                                   | 4 Ea       | \$135.00                                        | \$540.00     | \$150.00                                         | \$600.00       | \$130.00                                          | \$520.00     | \$125.00                                                      | \$500.00            |
| 9)    | Erosion Control, Silt Fence                                                                                      | 100 Ft     | \$6.00                                          | \$600.00     | \$3.00                                           | \$300.00       | \$5.00                                            | \$500.00     | \$3.00                                                        | \$300.00            |
| 10)   | Aggregate Base, 21AA, Limestone                                                                                  | 1,340 Ton  | \$25.00                                         | \$33,500.00  | \$19.50                                          | \$26,130.00    | \$24.00                                           | \$32,160.00  | \$24.50                                                       | \$32,830.00         |
| 11)   | Maintenance Gravel                                                                                               | 4 Ton      | \$45.00                                         | \$180.00     | \$25.00                                          | \$100.00       | \$100.00                                          | \$400.00     | \$50.00                                                       | \$200.00            |
| 12)   | Pavement Interlayer                                                                                              | 1,750 Syd  | \$6.25                                          | \$10,937.50  | \$8.00                                           | \$14,000.00    | \$5.57                                            | \$9,747.50   | \$6.75                                                        | \$11,812.50         |
| 13)   | Geogrid                                                                                                          | 1,750 Syd  | \$4.00                                          | \$7,000.00   | \$5.00                                           | \$8,750.00     | \$4.00                                            | \$7,000.00   | \$5.90                                                        | \$10,325.00         |
| 14)   | Dr Structure, 60 inch dia, Cover Type M1                                                                         | 2 Ea       | \$5,300.00                                      | \$10,600.00  | \$18,000.00                                      | \$36,000.00    | \$11,200.00                                       | \$22,400.00  | \$11,500.00                                                   | \$23,000.00         |
| 15)   | HMA, 4E3                                                                                                         | 270 Ton    | \$95.00                                         | \$25,650.00  | \$100.00                                         | \$27,000.00    | \$91.00                                           | \$24,570.00  | \$102.60                                                      | \$27,702.00         |
| 16)   | HMA, 5E3                                                                                                         | 180 Ton    | \$97.00                                         | \$17,460.00  | \$100.00                                         | \$18,000.00    | \$109.00                                          | \$19,620.00  | \$104.75                                                      | \$18,855.00         |
| 17)   | HMA, LVSP                                                                                                        | 50 Ton     | \$145.00                                        | \$7,250.00   | \$150.00                                         | \$7,500.00     | \$142.00                                          | \$7,100.00   | \$157.00                                                      | \$7,850.00          |
| 18)   | Curb and Gutter, Conc, Det D2                                                                                    | 415 Ft     | \$32.00                                         | \$13,280.00  | \$26.00                                          | \$10,790.00    | \$32.00                                           | \$13,280.00  | \$34.50                                                       | \$14,317.50         |
| 19)   | Curb and Gutter, Conc, Det F4                                                                                    | 20 Ft      | \$32.00                                         | \$640.00     | \$26.00                                          | \$520.00       | \$32.00                                           | \$640.00     | \$35.00                                                       | \$700.00            |
| 20)   | Surface Restoration, Seeding THM                                                                                 | 100 Syd    | \$32.00                                         | \$3,200.00   | \$20.00                                          | \$2,000.00     | \$20.00                                           | \$2,000.00   | \$10.50                                                       | \$1,050.00          |
| 21)   | Crew Days                                                                                                        | 640 \$/day | 14.0                                            | \$8,960.00   | 20.0                                             | \$12,800.00    | 22.0                                              | \$14,080.00  | 16.0                                                          | \$10,240.00         |
|       | TOTAL BID AMOUNT                                                                                                 | :          |                                                 | \$196,657.50 |                                                  | \$217,190.00   | ı                                                 | \$218,282.50 | _                                                             | \$230,982.00        |

### CORRECTIONS

<sup>1</sup> Bidder's summation error wss corrected.

\\ohm\dfs\Corporate\Projects\0126\_0165\0163140040\_Catherine\_Drive\\_MUNI\Award\Bid Results\[bidtab 0163-14-0040.xls]Sheet1

City of Novi - Catherine Industrial Road

# BID

## for Catherine Industrial Road

Bid of <u>FOUSON</u> COMPANY, <u>INC.</u> hereinafter called Bidder, organized and existing under the laws of or a resident of the State of Michigan, doing business as A CORPORATION \*.

Insert as applicable: "a corporation", "a partnership" or "an individual".

### TO THE CITY OF NOVI, MICHIGAN, hereinafter called OWNER:

The undersigned as Bidder hereby declares: that this Bid is made in good faith without fraud or collusion with any person or persons bidding on the same Contract; that the Bidder has read and examined the Advertisement for Bids, Instructions to Bidders, Bid, General Conditions, Supplementary Conditions, Agreement, Forms of Bond, Specifications and Drawings, as prepared by the ENGINEER, and understands all of the same; that the Bidder of its representative has made personal investigation at the site and has become fully familiar with regard to the conditions to be met in the execution of this Contract, and the undersigned proposes to furnish all labor, materials, tools, power, transportation, and construction equipment necessary for the construction of the Project and performing related work in full accordance with the aforesaid Contract Documents, including any and all Addenda officially issued, their receipt of which is hereby acknowledged:

| Addendum No. | Addendum Date                         |
|--------------|---------------------------------------|
|              |                                       |
|              |                                       |
|              | · · · · · · · · · · · · · · · · · · · |

The Contract will be awarded to the lowest responsive, responsible Bidder based on the unit prices for all Work specified.

The Bidder agrees to complete the Project for the following unit prices:



| Item | Description                                    |       |      | <br>Unit Cost | <br>Amount                     |
|------|------------------------------------------------|-------|------|---------------|--------------------------------|
| 1    | Digital Video Recorded Survey                  | 1     | LS   | \$<br>1,2000  | \$<br>1.2000                   |
| 2    | Traffic Maintenance and Control                | 1     | LS   | \$<br>1,800=" | \$<br>1,800=                   |
| 3    | Mobilization, Max. 10%                         | 1     | LS   | \$<br>18,500- | \$<br>18,5000                  |
| 4    | Curb and Gutter, Rem                           | 435   | Ft   | \$<br>6-00    | \$<br>2,6102                   |
| 5    | Pavt, Rem                                      | 1,750 | Syd  | \$<br>350     | \$<br>6,1250                   |
| 6    | Subgrade Undercutting, Type II                 | 150   | Cyd  | \$<br>35-00   | \$<br>5,2502                   |
| 7    | Station Grading                                | 5     | Sta  | \$<br>4,2750  | \$<br>21,3752                  |
| 8    | Erosion Control, Inlet Protection, Fabric Drop | 4     | Ea   | \$<br>1354    | \$<br>54000                    |
| 9    | Erosion Control, Silt Fence                    | 100   | Ft   | \$<br>62      | \$<br>6000                     |
| 10   | Aggregate Base, 21AA, Limestone                | 1,340 | Ton  | \$<br>2500    | \$<br>33,5002                  |
| 11   | Maintenance Gravel                             | 4     | Ton  | \$<br>452     | \$<br>180-                     |
| 12   | Pavement Interlayer                            | 1,750 | Syd  | \$<br>625     | \$<br>10,937 20                |
| 13   | Geogrid                                        | 1,750 | Syd  | \$<br>400     | \$<br>7,000-20                 |
| 14   | Dr Structure, 60 inch dia, Cover Type M1       | 2     | Ea   | \$<br>5,300-  | \$<br>10,600                   |
| 15   | HMA, 4E3                                       | 270   | Ton  | \$<br>9500    | \$<br>25,650-                  |
| 16   | HMA, 5E3                                       | 180   | Ton  | \$<br>9720    | \$<br>17,460=                  |
| 17   | HMA, LVSP                                      | 50    | Ton  |               | 7,2500                         |
| 18   | Curb and Gutter, Conc, Det D2                  | 415   | Ft   | \$<br>325     | \$<br><u>13,280°°</u><br>640°° |
| 19   | Curb and Gutter, Conc, Det F4                  | 20    | Ft   | \$<br>3200    | \$<br>640-                     |
| 20   | Surface Restoration, Seeding THM               | 100   |      |               | 3,2002                         |
| 21   | Crew Days                                      | 14    | Days | \$<br>640     | \$<br>8,9602                   |
|      | Total Bid Amount:                              |       |      |               | \$<br>196,657 50               |



If the foregoing Bid shall be accepted by the OWNER, the undersigned agrees to enter into the attached form of Agreement within ten (10) days after receiving notice of such acceptance, will furnish the OWNER satisfactory bonds and certificates of insurance coverage, and will complete the Project, at the price and within the time stated in this Bid.

The undersigned further agrees that if the foregoing Bid shall be accepted, work will commence immediately after the Contract has been awarded, the Agreement executed, and a Notice to Proceed received. The undersigned shall complete the Work to Substantial Completion within 30 calendar days, and to Final Completion, including restoration and all punch list items, within 45 calendar days.

The undersigned attaches hereto its Bid security, as required by the Advertisement for Bids and Instructions to Bidders. The undersigned agrees that in case it shall fail to fulfill its obligations under the foregoing Bid, and/or shall fail to furnish bonds, as specified, the OWNER may, at its option determine that the undersigned has abandoned its rights and interests in such Contract and that its Bid security accompanying its Bid; has been forfeited to the said OWNER, but otherwise the Bid security shall be returned to the undersigned upon the execution of the Contract and the acceptance of the bonds.

The undersigned also agrees that for each and every calendar day that he may be in default of Substantial Completion of the Work, within the time specified in this Bid, the OWNER will suffer a damage of SIX hundred dollars (\$600.00) per day, and said OWNER shall be compensated therefore at the rate as liquidated damages in accordance with the Agreement.

In submitting this Bid, it is understood that the right is reserved by the OWNER to accept any bid, to reject any or all Bids, and to waive irregularities in bidding in the interest of the OWNER.

SUBMITTED on <u>G-24-15</u> Date\*

7644 VHITTIORE LAKE RD. Street\*

SPIGHTON, 195 43116 City, State, ZIP\*

(&10) 231-5188 Telephone Number\* (&10) 231-5404 Facsimile Number\*

BY: HONSON CONPANY, INC. Name of Bidder\* Signature

JOHN HEAVEY, EST. & CONST. MANAGER Name and Title of Signatory\*

\*Typed or printed in ink.



# BIDDER'S QUALIFICATION AND EXPERIENCE STATEMENT

The OWNER will require supporting evidence regarding Bidder's Qualifications and competency. The Bidder will be required to furnish all of the applicable information listed below, which must be submitted with the sealed Bid at the time of Bid Opening. The Qualifications and Experience Statement must be typewritten and signed in ink.

A fill-in-the blank version of this form is available for your convenience on the City of Novi's website (<u>www.cityofnovi.org</u>) under Forms & Permits/Public Services.

# QUALIFICATIONS AND EXPERIENCE STATEMENT

The undersigned certifies under oath that the information provided herein is true and sufficiently complete so as not to be misleading.

| Submitted to:                                       |                          |  |  |  |
|-----------------------------------------------------|--------------------------|--|--|--|
| Address: _45175 W. Ten Mile Rd., Novi, MI 48375     |                          |  |  |  |
| Submitted by Fonson Company, Inc.                   |                          |  |  |  |
| Name: John Heavey                                   |                          |  |  |  |
| Address:7644 Whitmore Lake Road                     |                          |  |  |  |
| City, State, ZIP Brighton, MI 48116                 |                          |  |  |  |
| Telephone Number:810-231-5188                       | Fax Number: 810-231-5404 |  |  |  |
|                                                     |                          |  |  |  |
| Corporation: X                                      | Joint Venture:           |  |  |  |
| Partnership:                                        | Other:                   |  |  |  |
| Individual:                                         |                          |  |  |  |
| Name of Project: Catherine Industrial Roa           | d                        |  |  |  |
| Type of Work (file separate form for each classific | cation of work):         |  |  |  |
| General:                                            | Plumbing:                |  |  |  |
| HVAC:                                               | Electrical:              |  |  |  |
| Other:                                              | (Please Specify)         |  |  |  |

[Engineer to modify list of applicable trades experience, tailored to requirements of the project.]



City of Novi - Catherine Industrial Road

### **Organization**

How many years has your organization been in business as a CONTRACTOR?

# 28

How many years has your organization been in business under its present business name?

# 1

Under what other business names has your organization operated?

 Fonson, Inc.

 If your organization is a corporation, answer the following:

 Date of Incorporation:

 8/27/2014

 State of Incorporation:

 Michigan

 President's Name:

 Peter Scodeller

 Vice President's Name:

 Edward Dwyer

 Secretary's Name:

 Peter Scodeller

 Treasurer's Name:

 Peter Scodeller

If your organization is a partnership, answer the following:

Date or Organization:

Type of Partnership:

Names of General Partners:

If your organization is individually owned, answer the following:

Date or Organization:

Name of OWNER: \_\_\_\_\_

If the form of your organization is other than those listed above, describe it and name the principals:



### Licensing

List jurisdictional and trade categories in which your organization is legally qualified to do business, and indicate registration or license numbers, if applicable:

MDOT Vendor #07604 - See attached approval letter dated 10/16/2014

List jurisdiction in which your organization's partnership or trade name is filed:

### **Experience**

List the categories of work that your organization normally performs with its own forces:

Excavation and Underground Utilities

On a separate sheet, list major construction projects your organization has in progress. List the name of project, owner, architect/engineer, contract amount, percent complete, and scheduled completion date.

On a separate sheet, list the major construction projects your organization has completed in the past five (5) years. List the name of the project, owner, architect/engineer, contract amount, date of completion, and percentage of the cost of the work performed with your own forces.

On a separate sheet, list the construction experience and present commitments of the key individuals of your organization who would be employed in the Work.

### **Claims and Suits**

If the answer to any of the questions below is yes, please attach details.

Has your organizations ever failed to complete any work awarded to it?

Are there any judgments, claims, arbitration proceedings or suits pending or outstanding against your organization or officers? NO



City of Novi - Catherine Industrial Road

Has the City of Novi filed a claim on any contract within the prior three years which asserted that your organization:

1) failed to perform as required by the contract?

\_\_\_\_\_YES X\_\_\_\_NO

2) completed contracted work in an untimely manner causing delays and interference;

\_\_\_\_\_YES \_\_\_\_\_NO

3) lacked financial resources and the ability to satisfactorily perform the contract or provide the services or supplies;

\_\_\_\_YES X\_\_\_\_NO

4) exhibited poor quality of performance or completed work under the contract;

\_\_YES \_\_\_\_NO

5) failed to comply with laws and ordinances relating to the contract performance;

YES X NO

6) defaulted on its quotations or prices;

\_\_\_\_YES X\_\_\_\_NO

# **References**

| Entity                             | Contact Name   | Phone        |
|------------------------------------|----------------|--------------|
| Trade References                   |                |              |
| <sup>1.</sup> Corrigan Oil         |                | 810-229-6323 |
| <sup>2.</sup> HD Supply Waterworks |                |              |
| <sup>3.</sup> Michigan CAT         |                | 248-349-4800 |
| Bank References                    |                |              |
| <sup>1.</sup> Fifth Third Bank     | Walter Elliott | 248-603-0186 |
| 2.                                 |                |              |
| 3.                                 |                |              |
| Surety                             |                |              |
| Ohio Farmers Insurance Co.         |                | 734-741-0044 |



City of Novi - Catherine Industrial Road

| Name of Bonding Company: Ohio Farmers Insurance Company |                                  |  |  |  |
|---------------------------------------------------------|----------------------------------|--|--|--|
| Name of Bonding Agent:                                  | ylant Group                      |  |  |  |
|                                                         | 24 Frank Lloyd Wright Drive      |  |  |  |
|                                                         | P.O. Box 541 Ann Arbor, MI 48106 |  |  |  |

| SUBMITTED on             | 6/24/2015 | BY: Fonson Company, Inc.                                                                          |
|--------------------------|-----------|---------------------------------------------------------------------------------------------------|
|                          | Date*     | Name of Bidder*<br>Signature<br>Low HENNES Est. " Const. Managers<br>Name and Title of Signatory* |
| *Typed or printed in ink |           | Name and Title of Signatory*                                                                      |

Barbara A. Baran being duly sworn deposes and says that the information provided herein is true and sufficiently complete so as not to be misleading.

| Subscribed and sworn before | me this            | day of         | ne           | 20 <u>15</u> . |
|-----------------------------|--------------------|----------------|--------------|----------------|
| Notary Public:              | Br At              | 2              |              |                |
| My Commission Expires:      | 3-24-22            |                |              |                |
| <b>IF THIS INFORMATION</b>  | IS NOT SUBMITTED W | /ITH THE SEALE | ,D BID AT TH | E TIME OF      |

BID, THE BID WILL BE CONSIDERED INCOMPLETE.





RICK SNYDER Governor

STATE OF MICHIGAN DEPARTMENT OF TRANSPORTATION Lansing

October 16, 2014

Fonson Company, Inc. 7644 Whitemore Lake Rd Brighton MI 48116-1662

07604 (810) 231-5188 KIRK T. STEUDLE

Director

Dear Vendor:

In accordance with our Administrative Rules we have established your numerical rating which is based on a financial rating of \$19,760,000.00 covering the classifications in the amounts stated below. This prequalification rating is effective until April 30, 2016.

| 19760 | Ea | Grading, Drainage Structures & Agg. Cons |
|-------|----|------------------------------------------|
| 200   | G  | Building Moving And Demolition           |
| 19760 | 1  | Sodding And Seeding/Turf Establishment   |
| 500   | J  | Concrete C, C&G, Driveways, Sidewalks    |
| 19760 | К  | Sewers and Watermains                    |
| 19760 | N2 | Clearing & Grubbing                      |

It will be assumed that the rating is satisfactory unless the Prequalification Committee is notified in writing to the contrary within 15 days after the bidder has been advised of the rating granted. The Department, may declare a prequalified bidder ineligible to bid at any time because of developments subsequent to prequalification which, in their opinion, would affect the responsibility of the bidder or their ability to perform the contract work.

Jill D. Mullins Manager Construction Contracts Section Contract Services Division

MURRAY D. VANWAGONER BUILDING • P.O. BOX 30050 • LANSING, MICHIGAN 48909 www.michigan.gov • (517) 373-2090

LH-LAN-0(01/11)

| <sup>-</sup> onson Con | npany, Inc.                              | Contract Status  |                   | Contractor Code (    | 07604             |                          |                       |
|------------------------|------------------------------------------|------------------|-------------------|----------------------|-------------------|--------------------------|-----------------------|
| lob No                 | Job Desciption                           | Class            | Contract<br>Value | Completed<br>to Date | Work<br>Remaining | Subcontract<br>Remaining | FCI<br>Work Remaining |
| 15730                  | ) MDOT 81475-125841 Wagner Rd            | MDOT Prime       | 425,710           | 5,947                | 419,763           | 106,649                  | 313,114               |
|                        |                                          |                  |                   |                      | -                 |                          | -                     |
|                        |                                          |                  |                   |                      | -                 |                          | -                     |
|                        |                                          |                  |                   |                      | -                 | ·                        | -                     |
|                        |                                          | Total MDOT Prime | 425,710           | 5,947                | 419,763           | 106,649                  | 313,114               |
| 14707                  | 7 Barrett Paving 81101-87521A Jackson Rd | MDOT Sub         | 823,817           | 689,964              | 133,853           |                          | 133,853               |
| 15736                  | 5 Ajax 82081-116524 Ford Rd              | MDOT Sub         | 1,145,892         | 99,804               | 1,046,088         | 20,465                   | 1,025,623             |
|                        | Ajax 81475-126351 Textile                | MDOT Sub         | 283,784           | -                    | 283,784           |                          | 283,784               |
|                        | Ajax 63459-127334 Hickory                | MDOT Sub         | 83,450            | -                    | 83,450            | -                        | 83,450                |
|                        | Ajax 81132-124034 Mich. Ave              | MDOT Sub         | 372,911           | -                    | 372,911           | 10,000                   | 362,911               |
|                        |                                          |                  |                   |                      | -                 |                          | -                     |
|                        |                                          | Total MDOT Sub   | 2,709,854         | 789,768              | 1,920,086         | 30,465                   | 1,889,621             |
| 15731                  | L Genoa Twp Lake Edgewood                | Non MDOT         | 102,845           | 89,495               | 13,350            | -                        | 13,350                |
|                        | Prospect Road - City of Ypsilanti        | Non MDOT         | 1,535,400         | 210,175              | 1,325,225         | 850,372                  | 474,853               |
| 15734                  | Lake Trust Credit Union                  | Non MDOT         | 182,008           | 144,661              | 37,347            | 20,849                   | 16,498                |
| 15735                  | 5 YCUA Michigan Ave. Water Main          | Non MDOT         | 503,225           | 15,397               | 487,828           | 164,478                  | 323,350               |
| 15737                  | 7 WCRC Lohr Road                         | Non MDOT         | 96,624            | -                    | 96,624            | -                        | 96,624                |
| 15737                  | 7 WCRC Oak Valley                        | Non MDOT         | 158,198           | -                    | 158,198           | -                        | 158,198               |
|                        | West. Liberty Water                      | Non MDOT         | 192,472           | -                    | 192,472           | 5,936                    | 186,536               |
| 15742                  | 2 LCRC D-19                              | Non MDOT         | 437,530           |                      | 437,530           | 8,917                    | 428,613               |
|                        | Metro Fuel Facility                      | Non MDOT         | 418,600           | -                    | 418,600           | 52,926                   | 365,674               |
|                        | Greenfield Rd                            | Non MDOT         | 629,594           | -                    | 629,594           | -                        | 629,594               |
|                        | Deluca House Demo                        | Non MDOT         | 16,900            |                      | 16,900            |                          | 16,900                |
|                        |                                          |                  |                   |                      | -                 |                          | -                     |
|                        |                                          |                  |                   |                      | -                 |                          | -                     |
|                        |                                          |                  |                   |                      | -                 |                          | -                     |
|                        |                                          |                  |                   |                      | -                 |                          | -                     |
|                        |                                          |                  |                   |                      | -                 |                          | -                     |
|                        |                                          | Total Non MDOT   | 4,273,396         | 459,728              | 3,813,668         | 1,103,478                | 2,710,190             |
|                        |                                          | Grand Total      | 7,408,960         | 1,255,443            | 6,153,517         | 1,240,592                | 4,912,925             |

# Fonson Company, Inc.

| Key Employees            |                     |                                         |             |
|--------------------------|---------------------|-----------------------------------------|-------------|
| Individual's Name        | Title               | Years & Type of Construction Experience | Education   |
| Peter D. Scodeller       | President           | 34 Yrs - See Attached Resume            | College     |
| Edward (Eamonn) S. Dwyer | Vice President      | 28 Yrs - See Attached Resume            | B.C.E       |
| John D. Heavey           | Est & Const Manager | 39 Yrs - See Attached Resume            | B.C.E       |
| David Fons               | Superintendent      | 35 Yrs - See Attached Resume            | High School |
| Craig Fons               | Superintendent      | 35 Yrs - See Attached Resume            | High School |
| Steven Staley            | Project Manager     | 24 Yrs - See Attached Resume            | B.B.A       |
| Brendon Fons             | Project Manager     | 4 Yrs - See Attached Resume             | B.C.E       |
| Benjamin Spada           | Project Manager     | 9 Yrs - See Attached Resume             | B.C.E       |
| Jeff Stannis             | Foreman             | 33 Yrs - Grading / Sewer                | High School |
| Gustavo De La Torre      | Foreman             | 17 Yrs - Underground                    | High School |
| Chuck Hubert             | Superintendent      | 18 Yrs - Road Construction              | High School |
|                          |                     |                                         |             |
|                          |                     |                                         |             |
|                          |                     |                                         |             |
|                          |                     |                                         |             |

### Fonson Company, INC.

### CONSENT RESOLUTIONS OF A SPECIAL MEETING OF THE

# BOARD OF DIRECTORS

I, the undersigned, being the sole director of FONSON COMPANY, INC., a Michigan Corporation (the "Corporation"), hereby waive the necessity of notice and holding of a special meeting of the Board of Directors of the Corporation and in its stead I adopts as of December 8,2014 the following:

**RESOLVED,** that the following persons are elected to the offices set forth beside his name, to serve until the next annual meeting of the Board of Directors and until the election and qualification of their respective successors (or until the effective date of their resignation ,or removal with or without cause by the Board of Directors):

| President:      | Peter D. Scodeller |
|-----------------|--------------------|
| Vice President: | Edward S. Dwyer    |
| Secretary:      | Peter D. Scodeller |
| Treasurer:      | Peter D. Scodeller |

**RESOLVED**, that Peter D. Scodeller shall have authority to enter into and sign bids, proposals, and contracts on behalf of the Corporation.

**RESOLVED**, that Edward S. Dwyer shall have authority to enter into and sign bids, proposals, and contracts on behalf of the Corporation.

**RESOLVED**, that John Heavey shall have authority to enter into and sign bids, proposals, and contracts on behalf of the Corporation.

Dated as of:

December 8, 2014

Wicole

PETER D. SCODELLER

# MEMORANDUM



| TO:      | ROB HAYES, P.E.; DIRECTOR OF PUBLIC SERVICES    |
|----------|-------------------------------------------------|
| FROM:    | BRIAN COBURN, P.E.; ENGINEERING MANAGER BC      |
| SUBJECT: | CATHERINE INDUSTRIAL DRIVE CUL-DE-SAC OWNERSHIP |
| DATE:    | JUNE 5, 2014                                    |

Staff received a complaint from one of the businesses on Catherine Industrial Drive (located north off of Ten Mile Road and east of Novi Road) regarding the poor condition of the cul-de-sac at the north end of the street. The answer that has been provided over the years is that the cul-de-sac is located on a private parcel and in under private ownership. It has come to our attention that this statement is incorrect as explained below.

Catherine Industrial Drive is part of the Ten-Novi Industrial Park plat containing a single street, 17 lots and an outlot for storm water detention. The plat is attached for reference and was recorded in 1980. The northern part of the plat including lots 6 through 9, lots 15 through 17, Outlot A and the right-of-way adjacent to these lots was vacated by the Circuit Court in 1991. The parcel layers in the GIS mapping data shows that the cul-de-sac at the north end of Catherine Industrial Drive is entirely located within a private parcel, which was a result of the 1991 change to the plat. Based on this information, it was believed that the cul-de-sac was under private ownership and control because it was entirely located within a private parcel as shown below and on the attached map.

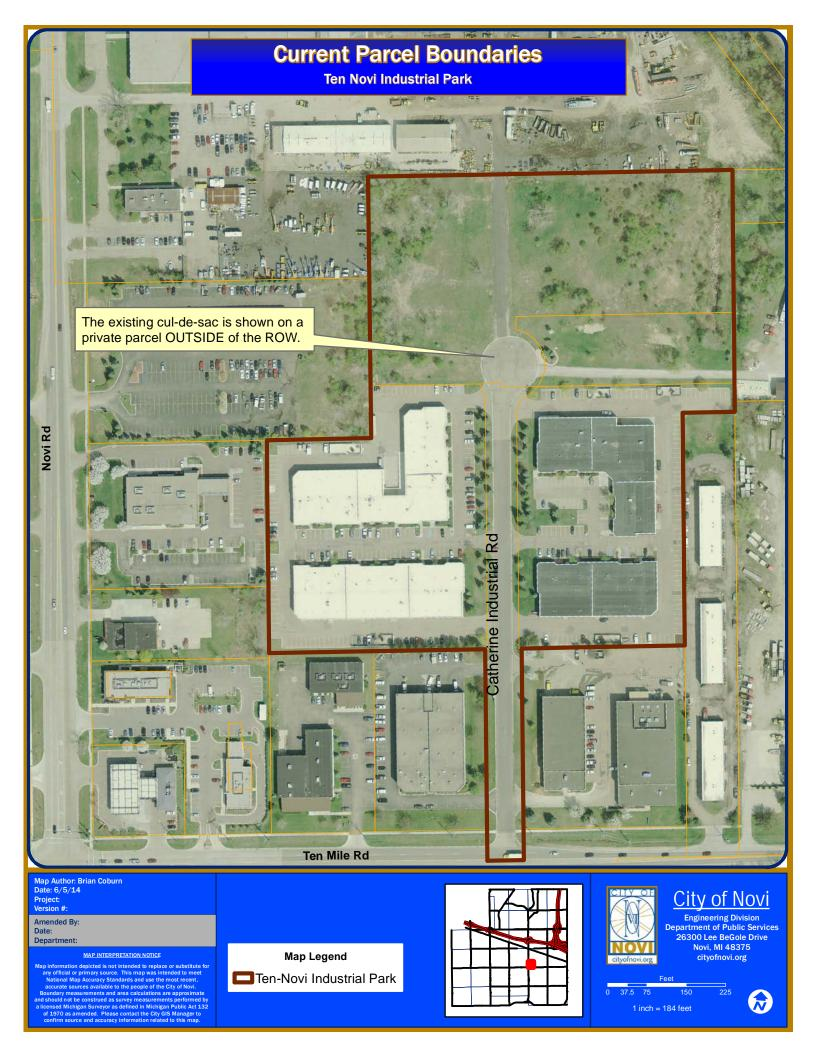


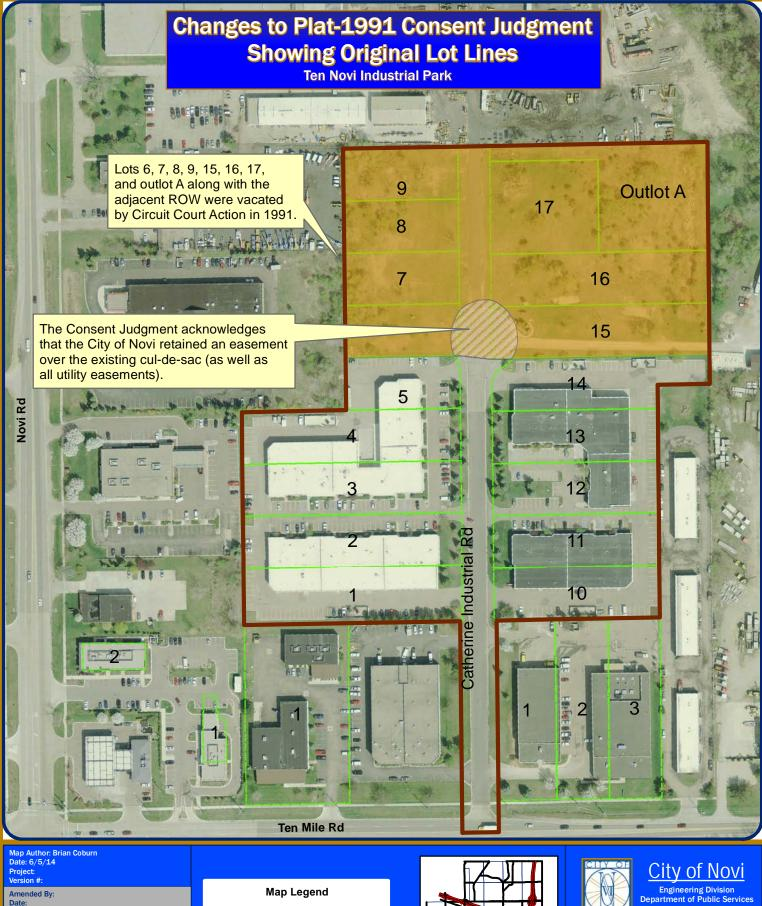
We recently received research from the Community Development Department that indicated there was more to the history than what is shown on the parcel layer. The attached Consent Judgment and associated appendices reveal that while a portion of the plat was vacated, the City retained an easement over the existing cul-de-sac. Since easements are not shown in the parcel layer or any of the GIS data, this is not readily apparent unless we were to research the legal documents recorded at Oakland County. The map below shows the area of the plat that was vacated and the easement area that was retained for the cul-de-sac.



Not only was easement granted for the land area of the cul-de-sac, but we also found evidence that the City owns the improvements. Attached to the consent judgment is a Bill of Sale executed by the owner of the conveying all improvements within the plat including street paving to the City of Novi.

Based on this new information, we have identified unused funds from recently completed construction projects that can be used to complete the design engineering to reconstruct the cul-de-sac. The attached photos show that the pavement has completely failed and must be addressed.





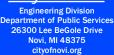
# Department:

MAP INTERPRETATION NOTICE

Ten-Novi Industrial Park **Z** Road Easement Retained Plat Area Vacated in 1991

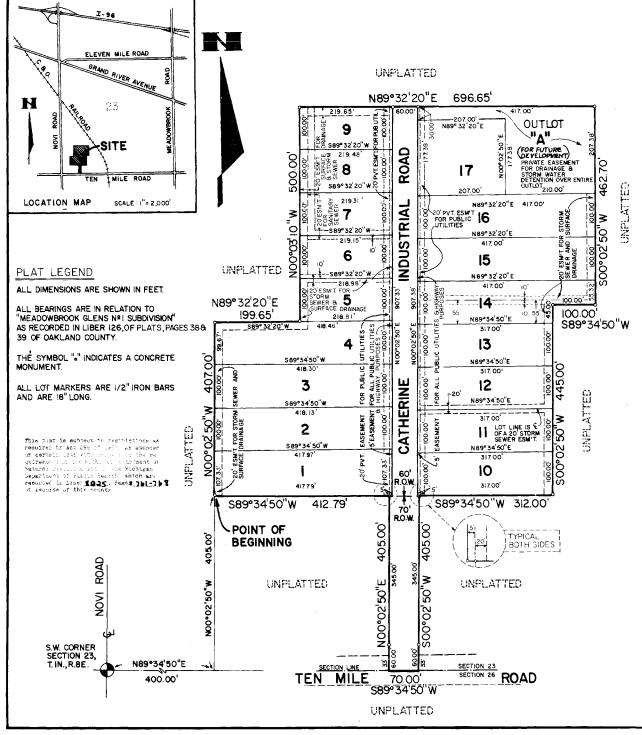






 $\overline{\mathbf{N}}$ 

225 1 inch = 184 feet



1

# TEN-NOVI INDUSTRIAL PARK

A SUBDIVISION OF PART OF THE S.W. 1/4 OF SECTION 23, T. IN., R.8E.

# CITY OF NOVI, OAKLAND COUNTY, MICHIGAN



SCALE: 1 INCH = 100 FEET

#### SURVEYOR'S CERTIFICATE

I, Roy J. Russell, Surveyor, Certify:

That I have surveyed, divided and mapped the land shown on this plat described as follows:

TEN-NOVI INDUSTRIAL PARK, a subdivision of part of the S.W. 1/4 of Section 23 T. IN., R. 8E., City of Novi, Oakland County, Michigan,

Described as beginning at a point located N.89°34'50"E. 400.00 feet and N.00°02'50"W. 405.00 feet from the S.W. Corner of said Section 23; thence N.00°02'50"W. 407.00 feet, thence N.89°32'20"E. 199.65 feet, thence N.00°03'10"W. 500.00 feet, thence N.89°32'20"E. 696.65 feet, thence S.00°02'50"W. 445.00 feet, thence S.89°34'50"W. 100.00 feet, thence S.00°02'50"W. 445.00 feet, thence S.89°34'50"W. 121.00 feet, thence S.00°02'50"W. 445.00 feet, thence S.89°34'50"W. 312.00 feet, thence S.00°02'50"W. 445.00 feet, thence S.89°34'50"W. 100.00 feet, thence S.00°02'50"W. 445.00 feet, thence S.89°34'50"W. 100.00 feet, thence S.00°02'50"W. 405.00 feet, thence S.89°34'50"W. 412.79 feet to the point of beginning.

Said plat consists of 17 lots numbered 1 through 17 inclusive and one (i)Outlot and contains 15.990 acres.

That I have made such survey, land division and plat by the direction of the owners of such land.

That such plat is a correct representation of all the exterior boundaries of the land surveyed and the subdivision of it.


That the required monuments and lot markers have been located in the ground or that the surety has been deposited with the municipality, as required by Section 125 of the Act.

That the accuracy of survey is within the limits required by Section 126 of the Act.

That the Bearings shown on the Plat are expressed as required by Section 126 (3) of the Act and as explained in the legend.

DATE: JUNE 20, 1980

ROY J. RUSSELL & ASSOCIATES, P.C. ENGINEERS, PLANNERS & SURVEYORS 32910 THIRTEEN MILE ROAD FARMINGTON HILLS, MICHIGAN 48018



#### PROPRIETOR'S CERTIFICATE

We as Proprietors, certify that we caused the land embraced in this plat to be surveyed, divided, mapped and dedicated as represented on this plat and that the streets are for the use of the public; that the public utility easements are private easements, and that all other casements are for the uses shown on the plat; and that Outlot "A" is subject to private easement for droinoge and storm woter detention. Outlot "A" is for furture descriptions.

WIINESS:

WM. MICHAEL HOPP

William M. Ditzhazy 32316 Five Mile Road P.O. Box 2806 Livonia, Michigan 48151

James P. Broome

Catherine M. Ditzhary Catherine M. Ditzhary 32316 Five Mile Road P.O. Box 2806 Livonia, Michigan 48151

ACKNOWLEDGEMENT

STATE OF MICHIGAN ) COUNTY OF WAYNE ) SS.

Personally came before me this \_\_\_\_\_\_ day of July \_\_\_\_\_, 1980, the above named William M. Ditzhazy and Catherine M. Ditzhazy, his wife, to me known to be the persons who executed the foregoing instrument and acknowledged that they executed the same as their free act and deed.

My Commission Expires: 12-5-83

M. A. Lickael for M. Michael Hopp Not of Public WAYNE County, Michigan

#### PROPRIETOR'S CERIIFICATE

We as Proprietors, certify that we caused the land embraced in this plat to be surveyed, divided, mapped and dedicated as represented on this plat and that the streets are for the use of the public, that the public utility easements are private easements, and that all other easements are for the uses shown on the plat; and that Outlot "A" is subject to a private easement for drainage and storm water detention. Outlet "A" is Performed electorer ent.

> J J T Properties A Michigan Co-Partnership 1565 Woodward Avenue Terrace #5 Bloomfield Hills, Michigan 48013

Register File No. 80-1291 County of Oakland Filed February 21, 1980

WITNESS:

conder

Patricia Leonard PATRICIA LEONARD

James P. Broome JAMES P. BROOME

.

5

Thomas F. Franke, Co-Partner

# TEN-NOVI INDUSTRIAL PARK

A SUBDIVISION OF PART OF THE S.W. 1/4 OF SECTION 23, T. IN., R.8E.

CITY OF NOVI, OAKLAND COUNTY, MICHIGAN

#### ACKNOWLEDGEMENT

STATE OF MICHIGAN ) COUNTY OF WAYJE SS.

Personally came before me this 12 day of July, 1980, Jarvis J. Schmidt, Co-Partner, James W. Draper, Co-Partner, and Thomas F. Franke, Co-Partner of the above-named co-partnership, to me known to be the persons who executed the foregoing instrument and to me known to be such co-partners of said co-partnership, and acknowledged that they executed the foregoing instrument as such co-partners as the free act and deed of said co-partnership, by its authority.

My Commission Expires: 12-5-83

Wm. Hickael WM. Michael HOPP Nothry Public County, Michigan WATNE



# **TEN-NOVI** INDUSTRIAL PARK

A SUBDIVISION OF PART OF THE S.W. 1/4 OF SECTION 23, T.IN., R.BE.

CITY OF NOVI, OAKLAND COUNTY, MICHIGAN

COUNTY PLAT BOARD CERTIFICATE

This plat has been reviewed and is approved by the Oakland County Plat Board on  $\underline{M}$   $\underline{A}$   $\underline{Y}$   $\underline{12}$   $\underline{1981}$  as bein; in compliance with all the provisions of Act 288, P.A. of 1967, and the Plat Board's applicable rules and regulations.

Richard R. Wilcox Richard R Wilcox Chairman of Board of Commissioners

County Treasurer

5. allen Lynn D. Allen, County Clerk and Register of Deeds

Harry E. Braga, R.L.S., County Plat Engineer

RECORDING\_CERTIFICATE

State of Michigan ) ss. County of Oakland

1

This plat was received for record on <u>177h</u> day of <u>June</u>, 1981, at <u>**1**:57 A.M.</u> and recorded in Liber <u>178</u> of Plats on Page (s) <u>53, 53, 424</u>.

Lynn D. Allen, Register of Deeds



58083 SHEET 3 OF 3 SHEETS

COUNTY TREASURER'S CERTIFICATE

The records in my office show no unpaid taxes or special assessments for the five years preceding  $\underline{J_{way}}_{a}$ ,  $if \ell \ell$  involving the lands included in this plat.

Dougles ) & Chame Dougles J Williams, County Treasurer JEP074 Oakland County, Michigan

COUNTY DRAIN COMMISSIONER'S CERTIFICATE

Approved on <u>July 2</u>, <u>1980</u> as complying with Section 192 of Act 283, P.A. 1967, and the applicable rules and regulations published by my office in the County of Oakland.

George W. Kown, Drain Comm Oakland County, Michigan

CERTIFICATE OF COUNTY ROAD COMMISSIONERS

Approved on <u>Macu (6, 198)</u> as complying with Section 183 of Act 288, P.A. 1967, and the applicable pulsished rules and regulations of the Board of Read Commissioners of Oakland County.

1 Mayrein Houghten, Chairman

John R. Gnau, Jr., Commissioner

Richard V. Vogt, Vice Chair

CERTIFICATE OF MUNICIPAL APPROVAL

I certify that this plat was approved by the City Council of the City of Novi, at a meeting held on <u>Council 6, 1981</u>, and was reviewed and found to be in accordance with Act 288, P.A. of 1967, that adequate surety has been deposited with the Clerk for the placing of monuments and lot markers within a reasonable length of time, not to exceed one year from the above date, and that adequate surety has been deposited to insure the installation of sanitary sewer and water facilities within the plat.

1

\$

Jeraldine Stipp, Traldine Stipp, City Clerk

CARTIFIED TALLE GUPY OF RECORDED PLAT BE BEPARTMENT OF COMMERCE

Berhard & Lomesin

1801 28 rad metal 28

58083-04

RECEIVED FOR FILING

### STATE OF MICHIGAN

IN THE CIRCUIT COURT FOR THE COUNTY OF OAKLAND '91 AUG -7 A9:03

P.S.I. REPAIR SERVICES, INC., d/b/a P.S.I. HYDRAULICS, INC., a Michigan corporation,

Plaintiff,

vs.

THE CITY OF NOVI, a municipality, et al.,

Defendants.

Case No. 91-403321-CH Hon. Francis X. O'Brien

DEFAULT AND CONSENT, JUDGMENT

| ABBOTT, NICHOLSON, QUILTER,<br>ESSHAKI & YOUNGBLOOD, P.C.<br>By: Timothy J. Kramer (P 3622)<br>Attorneys for Plaintiff<br>19th Floor, One Woodward Avenue<br>Detroit, Michigan 48226<br>(313) 963-2500 |                                                                                                                                                                                                                                                                                      |
|--------------------------------------------------------------------------------------------------------------------------------------------------------------------------------------------------------|--------------------------------------------------------------------------------------------------------------------------------------------------------------------------------------------------------------------------------------------------------------------------------------|
| NANCY T. SLUTSKY (P 26597)<br>Attorney for Defendant Board o<br>County Road Commissioners of<br>County of Oakland<br>31001 Lahser Road<br>Birmingham, Michigan 48010<br>(313) 645-2000                 |                                                                                                                                                                                                                                                                                      |
| DAVID M. FRIED (P 13710)<br>Attorney for Defendant City of<br>30700 Telegraph Road, Suite 36<br>Birmingham, Michigan 48010-373<br>(313) 645-1003                                                       | 55 4                                                                                                                                                                                                                                                                                 |
| Attorney for Defendant Consume<br>Power Company<br>212 Michigan Avenue<br>Jackson, Michigan 49201-2236<br>(517) 788-0316                                                                               | STATE OF MICHIGAN<br>COUNTY OF OAKLAND<br>SS.<br>SS.<br>County OF OAKLAND<br>Clerk of the Circuit Court thereof, the same being a<br>Court of record and having a Seal, hereby certify that<br>the attached is a true copy.<br>In Testimony whereof, I have hereunto set my hand and |
| PETER L. WANGER (P 25223)<br>Attorneys for Defendants NovaW                                                                                                                                            | Placed the Seal of said Court this <u>AUG 0-7 1991</u><br>Lyfin D. ALLEN, Cierk - Register of Deeds<br>By <u>M. Chuccher</u> Deputy Clerk<br>tion Co.                                                                                                                                |

KARL W. RANDALL (P 33216) Attorney for Defendant Oakland County Drain Commissioner 1200 N. Telegraph Road Pontiac, Michigan 48341 (313) 858-0550

KEVIN T. SMITH (P 32825) Attorney for Defendant State of Michigan P.O. Box 30028 Lansing, Michigan 48909 (517) 373-7540

MARTIN SZYMANSKI (P 29334) Attorney for Defendant CPI and Modern 28000 Dequindre Road Warren, Michigan 48092 (313) 578-6493

### DEFAULT AND CONSENT JUDGMENT

58085

Plaintiff having filed a Complaint to vacate the plat of a certain piece of real property described herein, it appearing from the file that all parties named as Defendants herein have been served; it further appearing that certain Defendants have filed answers to the Complaint and other Defendants listed on Exhibit A attached hereto have failed to appear or file answers; defaults having been entered against the Defendants who have not appeared or answered as listed on Exhibit A attached hereto; the consent of the remaining Defendants to this Judgment who have appeared having been given and the Court

-2-

being otherwise fully advised in the premises, on Motion of Timothy J. Kramer, Attorney for Plaintiff:

IT IS HEREBY ORDERED AND ADJUDGED that the plat with respect to the subject property involved in this matter, including the roadway located between the lots described below, within the property located in the City of Novi, County of Oakland, State of Michigan, described as:

Lots 6, 7, 8, 9, 15, 16, 17 and outlot A of 10 Novi Industrial Park, as described in Liber 178 of Plats, page 22, 23, and 24, Oakland County Records

be and hereby is vacated, subject to the retention of any and all easements of record currently existing and subject to the Resolutions of the City of Novi dated September 22, 1986, attached hereto and marked as Exhibit B.

IT IS FURTHER ORDERED AND ADJUDGED that this Judgment be filed with the Oakland County Register of Deeds within 30 days from the date it is entered.

IT IS FURTHER ORDERED AND ADJUDGED that Plaintiff prepare a new plat for the portion of the subdivision affected by this Judgment and provide five true copies of this new plat, accompanied Judgment, by copy of this to the а state The caption of the new plat shall treasurer. include a statement that it is a corrected or a revised plat of all or part of the same subdivision covered by the original plat.

-3-

scieter of Deret

IT IS FURTHER ORDERED AND ADJUDGED that the City of Novi shall return to Plaintiff a letter of credit in the amount of \$120,000, provided to the City of Novi by Plaintiff, upon: (1) entry of this Judgment; (2) filing of this Judgment and five (5) true copies of the new plat with the State Treasurer; and acceptance by the City of Novi of bills of sale from (3) Plaintiff for all city utilities within utility easements attached as Exhibit C.

IT IS FURTHER ORDERED AND ADJUDGED that the rights of Plaintiff in the vacated portion of the Plat of 10-Novi Industrial Park are subject to the easement and rights of Consumers Power Company, its successors and assigns, to construct, operate, maintain, repair, replace, enlarge, improve, add to, serve from, and remove its existing and future qas distribution facilities. L1747 D.

FRANCIS X. O'BRIEN CIRCUIT JUDGE

CIRCUIT COURT JUDGE

CARSON FISCHER & POTTS

The appearing parties, through their respective counsel, hereby consent to the entry of the above Order.

ABBOTT, NICHOLSON, QUILTER ESSHAKI & YOUNGBLOOD, P.C.

wthey 7 cam By:

Timothy 7. (Tramer (P 36223) Attorneys for Plaintiff 19th Floor One Woodward Ave. Detroit, MI 48226 (313) 963-2500

Dated: August 6, 1991

Tette L. Wong By:

OSA

Peter L. Wanger (P 25223) Attorneys for Defendants NovaWest Tech Center, Jonna Realty Enterprises, Inc., The Jonna Companies and Jonna Construciton Co. 300 E. Maple, 3rd Floor Birmingham, MI 48009-6308 (313) 644-4840

Dated: Argust / , 1991

58083

<u>Hancy</u> <u>Litchy</u> (w/concent <u>Any 6,1991754</u>) NANCY J. SLUTSKY (P/26591) Attorney for Defendant <u>KARL W. RANDALL (P 33216)</u> Attorney for Defendant

Accorptey for Defendant Board of County Road Commissioners of the County of Oakland 31001 Lahser Road Birmingham, MI 48010 (313) 645-2000

Dated: Augustie, 1991

FRIED & LEVITT, P.C.

KARL W. RANDALL (P 33210 Attorney for Defendant Oakland County Drain Commissioner 1200 N. Telegraph Rd. Pontiac, MI 48341 (313) 858-0550

Dated: <u>August 6</u>, 1991

David M. Fried (P 13710) KEWIN -Attorney for Defond J. Smith (Ang 1,1991 Tok KEVIN T. SMITH (P 32825)

Attorney for Defendant City of Novi 30700 Telegraph Road Suite 3655 Birmingham, MI 48010-3734 (313) 645-1003

Attorney for Defendant State of Michigan P.O. Box 30028 Lansing, MI 48909 (517) 373-7540

Dated: August 1, 1991

Deborah. A. Kill (Any. 1.1991) Martin. DEBORAH A. KILE (P 26689)

Attorney for Defendant Consumers Power Company 212 Michigan Avenue Jackson, MI 49201-2236 (517) 788-0316

Dated: August le , 1991

Dated: August 1, 1991

13:5482

Jartin Anymonistic Buy 6, 1991 MARTIN SZYMANSKI (P 29334)

Attorney for Defendant CPI and Modern 28000 Dequindre Road Warren, MI 48092 (313) 578-6493

Dated: 10 gust 4, 1991

58083

### EXHIBIT A

LIST OF DEFENDANTS WHO HAVE NOT APPEARED OR FILED ANSWERS

The Detroit Edison Company 2000 Second Avenue Detroit, Michigan 48226

Michigan Bell Telephone Company 444 Michigan Avenue Detroit, Michigan 48226

ANCA (USA), Inc. 24371 Catherine Industrial Drive Suite 235 Novi, Michigan 48050

IBEC, Inc. Computer Repair 24371 Catherine Industrial Drive Suite 229 Novi, Michigan 48050

Lynn-Michael'Industries 24371 Catherine Industrial Drive Suite 229 Novi, Michigan 48050

Ricque Professional Golf Equipment 24371 Catherine Industrial Drive Suite 227 Novi, Michigan 48050

The Cotton Factory, Inc. 24371 Catherine Industrial Drive Suite 219 Novi, Michigan 48050

Atec Environmental Consultants 24371 Catherine Industrial Drive Suite 100 Novi, Michigan 48050

Donnellon Design Service, Inc. 24301 Catherine Industrial Drive Suite 100 Novi, Michigan 48050

Landis Gage Sales, Inc. 24301 Catherine Industrial Drive Suite 100 Novi, Michigan 48050

EXHIBIT PAGE

Mediq PRN Life Support Services 24301 Catherine Industrial Drive Suite 102 Novi, Michigan 48050

Mi-Tech Sales, Inc. 24301 Catherine Industrial Drive Suite 108 Novi, Michigan 48050

Novi Fence & Supply Company 24301 Catherine Industrial Drive Suite 118 Novi, Michigan 48050

Amerinetics Electrical Automation Components 24301 Catherine Industrial Drive Suite 120 Novi, Michigan 48050

MVP Products 24301 Catherine Industrial Drive Suite 108 through 110 Novi, Michigan 48050

The Johna Companies 24301 Catherine Industrial Drive Suite 108 through 110 Novi, Wichigan 48050

Homelite Division of Textron 24404 Catherine Industrial Drive Suite 300 Novi, Michigan 48050

Nyberg 24404 Catherine Industrial Drive Suite 306 Novi, Michigan 48050

Decanter Imports 24404 Catherine Industrial Drive Suite 308 Novi, Michigan 48050

B.C. Manufacturing, Inc. 24404 Catherine Industrial Drive Suite 310 Novi, Michigan 48050

Micro-Poise 24404 Catherine Industrial Drive Suite 312 Novi, Michigan 48050

| EXHIBIT_ | A |      |
|----------|---|------|
| PAGE     | 2 | OF 5 |

-2-

58083

Stanley Steemer of Detroit, Inc. 24404 Catherine Industrial Drive Suite 316 Novi, Michigan 48050 JPF Enterprises, Inc. 24404 Catherine Industrial Drive Suite 320 Novi, Michigan 48050 Random House Interiors, Inc. 24404 Catherine Industrial Drive Suite 320 Novi, Michigan 48050 Prep Film Service, Inc. 24300 Catherine Industrial Drive Suite 417 Novi, Michigan 48050 C & M Associates, Inc. 24300 Catherine Industrial Drive Suite 415 Novi, Michigan 48050 Weltronic-Technitron 24300 Catherine Industrial Drive Suite 413 Novi, Michigan 48050 Lorillard 24300 Catherine Industrial Drive Suite 407 Novi, Michigan 48050 LNT, Inc. 24300 Catherine Industrial Drive Suite 405 Novi, Michigan 48050 Ricoh Corporation Facsimile Sales and Service 24300 Catherine Industrial Drive Suite 401 Novi, Michigan 48050 James Blain Associates, Inc. 24300 Catherine Industrial Drive Suite 419 Novi, Michigan 48050

-, <sup>1</sup>

| EXHIBIT_ | A | 1 |
|----------|---|---|
| PAGE     | 3 |   |

J.S. Trudeau Concrete Forming, Inc. 42900 Ten Mile Road Novi, Michigan 48050

Joseph S. Trudeau 42900 Ten Mile Road Novi, Michigan 48050

Michigan Tractor & Machine, d/b/a Michigan Cat 24800 Novi Road Novi, Michigan 48050

Mark O'Laughlin 7525 Sweetbriar Orchard Lake, Michigan 48033

Omni Commerce Center Suite 109 37799 Professional Center Building Livonia, Michigan 48154

Omni Auto Service Center 24400 Novi Road Novi, Michigan 48050

X-Mation Tool Company 42850 W. Ten Mile Novi, Michigan 48050

State Farm Mutual Insurance Company 24360 Novi Road Novi, Michigan 48050

NovaWest Tech Center 1533 N. Woodward Avenue Svite 120 Bloomfield Hills, Michigan 48304

Jonna Realty Enterprises, Inc. 1533 N. Woodward Avenue Suite 120 Bloomfield Hills, Michigan 48304

CSX Transportation, Inc., formerly Chesapeake & Ohio Railroad Company 12780 Levan Livonia, Michigan 48150

Horse Farms Only-A Real Estate Company 24460 Novi Road Novi, Michigan 48050

EXHIBIT PAGE

O'Laughlin Construction Company 24460 Novi Road Novi, Michigan 48050

·~.

Hart Laser Publishing, Inc. 24301 Catherine Industrial Drive Novi, Michigan 48050

R.R. Baker Team 24460 Novi Road Novi, Michigan 48050

38:336

| EXHIBIT_ | A | 1      |
|----------|---|--------|
| PAGE     | 5 | _OF_5_ |

### RESOLUTIONS OF THE CITY OF NOVI OAKLAND COUNTY, MICHIGAN

WHEREAS, P.S.I. Hydraulics, Inc., a Michigan corporation, is the proprietor in a plat described as:

Premises situated in the City of Novi, County of Oakland, State of Michigan, being Ten-Novi Industrial Park, a subdivision of part of the southwest 1/4 of Section 23, TlN, R8E, as recorded in Liber 178 of Plats, Pages 22, 23 and 24, Oakland County Records; and

WHEREAS, the northerly portion of said plat can not be developed for light industrial use without extraordinary expense; and

WHEREAS, P.S.I. Hydraulics, Inc. has requested that said northerly portion be vacated, including all areas which may have been dedicated to the public; and

WHEREAS, the City Council of the City of Novi has determined that the extraordinary conditions presented warrant the vacating of all areas dedicated to the public in said northerly portion as hereinafter described, including the northerly portion of Catherine Industrial Road included therein, and that such vacating will not be detrimental to the health, welfare, comfort or safety of the people of the City of Novi; and

WHEREAS, the City Council of the City of Novi has also determined that certain easements for ingress, egress, future road, sanitary sewers, water mains, storm sewers, drainage, gas mains and public utilities over said northerly portion of the plat to be vacated should be preserved.

NOW THEREFORE,

RESOLVED, that all property dedicated to the public in the property described on Exhibit "A", which includes a part of Catherine Industrial Road, a public street in Ten-Novi Industrial Park subdivision, a subdivision recorded in Liber 178 of Plats, Pages 22, 23 and 24 of Oakland County Records, br and the same hereby is vacated from said Plat;

RESOLVED FURTHER, that a permanent easement for future roadway and utility purposes is herebubly established over said vacated portion of Catherine / Industrial Road;

RESOLVED FURTHER, that a permanent easement is hereby established for a cul-de-sac north of the non-vacated portion of said Catherine Industrial Road, said easement being more particularly described on Exhibit "A" attached hereto;

RESOLVED FURTHER, that all existing easements for sanitary sewers, water mains, storm sewers, drainage, gas mains, public utilities, ingress, egress and future road purposes are hereby retained except a certain easement on Outlot A for water detention, which is hereby reduced according to the Roy J. Russell & Associates, P.C. revised plans dated January 4, 1982, Job 79-1094;

RESOLVED FURTHER, that the proprietor may utilize these resolutions in any circuit court action filed for the purpose of vacating the northerly portion of said Ten-Novi Industrial Park Subdivision plat as approved herein; and

RESOLVED FURTHER, that the City Clerk of the City of Novi shall record these resolutions with the Register of Deeds for the County of Oakland within thirty (30) days of the date hereof and shall forward a copy to the Treasurer of the State of Michigan.

This action is taken pursuant to Sections 256 and 257 of Act 288 of the Public Acts of 1967, MCLA 560.256 and MCLA 560.257 and may be subject to the approval of the Oakland County Circuit Court pursuant to Section 226 of Act 288 of the Public Acts of 1967, MCLA 560.226.

Dated: September 22, 1986

I hereby certify that the foregoing is a true and correct copy of a resolution adopted by the City Council of the City of Novi, Michigan, at a Regular Meeting held the 22nd day of September, 1986.

Geraldine Stipp, Clerk

Mayor Patricia

Geraldine Clerk Stipp

EXHIBIT OF PAGE.

#### EXHIBIT "A"

#### TO RESOLUTIONS OF THE

### CITY OF NOVI

Premises situated in the City of Novi, Oakland County, Michigan, being part of TEN-NOVI INDUSTRIAL PARK, a subdivision of part of the SW 1/4 of Section 23, T. 1N.,R.8E., as recorded in Liber 178 of Plats, Pages 22, 23, and 24, Oakland County Records described as:

- 1. Vacated Property: Lots 6,7,8,9,15,16 and 17 of TEN-NOVI INDUSTRIAL PARK, as recorded in Liber 178 of Plats, Page 22, 23, and 24, Oakland County Records.
- 2. Permanent Easement for cul-de-sac:
  - 1. Lot 5 Beginning at the northeast corner of said Lot 5, thence S 00°02'50" W along the East lot line (Westerly R.O.W. line of Catherine Industrial Road, 60 ft. wide) 37.41 feet, thence northwesterly on a curve to the left (radius equals 70.26 feet, long chord bears N 15°59'31" W 38.82 feet) a distance of 39.33 feet to a point on the north line of said Lot 5, thence N 89° 32' 20" E along lot line 10.73 feet to the point of beginning, together with a five foot wide easement for all public utilities and highway purposes adjacent to and westerly of the above-described part of Lot 5. Above described part of Lot 5 contains 130 square feet.
  - 11. Lot 6 Beginning at the southeast corner of said Lot 6, thence N 00°02'50" E along the East lot line (Westerly R.O.W. line of Catherine Industrial Road, 60 ft. wide) 85.26 feet, thence southwesterly on a curve to the left (radius equals 68.00 feet, long chord bears S. 07°12'34" W 86.03 feet) a distance of 93.14 feet to a point on the south line of said Lot 6, thence N 89°32'20" E along lot line 10.73 feet to the point of beginning, together with a five foot wide easement for all public utilities and highway purposes adjacent to and westerly of the above described part of Lot 6, which described area contains 1359 square feet.
  - iii. Lot 14 Beginning at the northwest corner of said Lot 14, thence S 00°02'50" W along the West lot line. (Easterly R.O.W. line of Catherine Industrial Road, 60 ft. wide) 50.00 feet, thence northeasterly on a curve to the right (radius equals 38.00 feet, long chord bears N 30°38'05" E 38.67 feet) a distance of 40.57 feet, thence northeasterly on a curve to the left (radius equals 68.00 feet, long chord bears N 49°58'55" E 26.51') a distance of 26.68 feet to a point on the north line of said Lot 14, thence S 89°32'20" W along lot line 39.97 feet to the point of beginning, together with a five foot wide easement for all public utilities and highway purposes adjacent to and easterly of the above-described part of which described area contains 714 squarePAGEL

58083

### EXHIBIT "A"

### ' Page 2'

- iv. Lot 15 Beginning at the northwest corner of said Lot 15, thence S 00°02'50" W along the West lot line (Easterly R.O.W. line of Catherine Industrial Road, 60 ft. wide) 100.00 feet to the Southwest Corner of said Lot 15, thence N 89\* 32'20" E along south line of said Lot 15 a distance of 39.97 feet, thence northwesterly on a curve to the left (radius equals 68.00 feet, long chord bears N 09\*20'55" W 101.21 feet), a distance of 114.15 feet to a point on the north line of said Lot 15, thence 5 89°32'20" W along lot line 23.44 feet to the point of beginning, together with a five foot wide easement for all public utilities and highway purposes adjacent to and easterly of the above-described part of Lot 15, which described area contains 4753 square feet.
- v. Lot 16 Beginning at the southwest corner of said Lot 16, thence N 00°02'50" E along the west lot line (Easterly R.O.W. line of Catherine Industrial Road, 60 ft. wide) 9.59 feet, thence southeasterly on a curve to the right (radius equals 68.00 feet, long chord bears S 68° 08'22" E 25.25 feet) a distance of 25.40 feet to a point on the south line of said Lot 16, thence S 89°32'20" W along lot line 23.44 feet to the point of beginning, together with a five foot easement for all public utilities and highway purposes, sanitary sever and water mains, adjacent to and northerly of the above described part of Lot 16. Above described part of Lot 16 contains 132 square feet.

EXHIBI PAGE

#### BILL OF SALE

11.-

KNOW ALL MEN BY THESE PRESENTS, that P.S.I. Repair Services, Inc., d/b/a P.S.I. Hydraulics, Inc., a Michigan corporation, 11900 Mayfield, Livonia, Michigan 48150, for the sum of (\$1.00) one dollar and other good valuable consideration, the receipt and sufficiency of which is hereby acknowledged, does hereby grant, bargain, sell and convey the CITY OF NOVI, 45175 West Ten Mile, Novi, Michigan 48375, all of the pipes, valves, joints and appurtenances and other personal property attached to or installed in the ground as a part of the water supply systems, sanitary sewer systems, storm sewer system, storm detention systems, and street paving according to the easements and/or public rights-of-way, as established by the plat of subdivision of Ten-Novi Industrial Park, except for the stormwater detention basin located on Outlot A of said plat, being more fully described as follows:

Land situated in the City of Novi, Oakland County, Michigan, being described as Ten-Novi Industrial Park as recorded in Liber 178 of Plats, Pages 22, 23 and 24, Oakland County Records.

IN WITNESS WHEREOF, the undersigned has executed this Bill of Sale on this 3/5f day of  $\sqrt{a_{4}/2}$ , 1991.

WITNESSES:

P.S.I. Repair Services, Inc., d/b/a P.S.I. Hydraulics, Inc., a Michigan corporation

3D83

BY: ITS:

STATE OF MICHIGAN) ) SS COUNTY OF GIKKENNE) KALAMAZOO ACTING IN WAYNE Subscribed and sworn before me thi

Subscribed and sworn before me this <u>31st</u> day of <u>July</u>, 1991, by <u>William T. Phillips</u>, for and on behalf of P.S.I. Repair Services, Inc., d/b/a P.S.I. Hydraulics, Inc., a Michigan corporation.

 $\sim$ J. Rumne an KALAMAZOO ACTING IN Notary Public WAYNEXAXXXXXXX County, Michigan

My commission expires MARILYN G. RUMANEY

Drafted By:

Dennis Watson Fried & Levitt, P.C. 30700 Telegraph, Ste. 3655 Birmingham, MI 48010 When recorded, return to:

Gary Bowman JCK and Associates, Inc. 45650 Grand River Avenue Novi, MI 48374

EXHIBIT\_ OF... PAGE\_

Notary Public, Kalamazoo County, Michigan My Commission Expires January 15, 1992