

TAFT KNOLLS III JSP16-67

TAFT KNOLLS III JSP 16-67

Consideration at the request of 25150 Taft Road, LLC for Preliminary Site Plan With Open Space Preservation Option, Site Condominium, Wetland Permit, Woodland Permit and Stormwater Management Plan Approval. The Subject Property is located in Section 22, South of Eleven Mile Road and East of Taft Road and is Zoned R-4 (One Family Residential). The applicant is proposing to construct up to 15 unit single-family residential development (Site Condominium) utilizing the Open Space Preservation Option.

Required Action

Approval of the Preliminary Site Plan with Open Space Preservation Option, Site Condominium, Wetland Permit, Woodland Permit, and Stormwater Management Plan.

REVIEW	RESULT	DATE	COMMENTS
Planning	Approval recommended	Revised: 08-10-17 Original: 05-02-17	 Approval of Open Space Preservation Option which allows a 20% reduction of lot size and 12.5% reduction of lot width. (Staff supports) Area undeveloped will be preserved in a permanent Open Space Preservation Easement. (Staff supports) City Council approval of modification of existing drainage and conservation easements. (Staff supports) Items to be addressed on the Final Site Plan submittal.
Engineering	Approval recommended	05-31-17	 DCS Variance for lack of sidewalk one side of street for a portion of Danyas Way near the wetlands at the front entrance (Staff do not support) Not meeting the minimum storm water detention pond buffers (Staff supports) Not providing a stub street at 1300 feet intervals along property line (Staff supports) Items to be addressed on the Final Site Plan submittal.
Landscaping	Approval recommended	05-04-17	 Landscape waivers for not providing the berm along Taft Road and street tree requirements. (Staff supports) Items to be addressed on the Final Site Plan submittal.
Wetlands	Approval recommended	05-08-17	 Requires a City of Novi Minor Wetland Permit and an Authorization to encroach the 25-Foot Natural Features Setback. Physical means of protection is suggested for wetland buffers that are located in the rear of proposed lots.

			Items to be addressed on the final site plan submittal
Woodlands	Approval recommended	05-04-17	 Requires a City of Novi Woodland Permit Items to be addressed on the final site plan submittal
Traffic	Approval recommended	05-26-17	 Planning Commission waiver for not meeting the minimum driveway spacing for opposite side driveways. (Staff supports) Items to be addressed on the Final Site Plan submittal.
Facade	Not Applicable		
Fire	Approval recommended	04-24-17	

MOTION SHEET

Postpone

In the matter of Taft Knolls III JSP 16-67, motion **to approve** the <u>Preliminary Site Plan Open</u> Preservation and the Site Condominium based on and subject to the following:

- a. Reduction of minimum site area (10,000 required, 8,000 provided), minimum lot width (80 feet required, 70 feet provided) and minimum side yard setbacks (25 feet total two sides required, 20 feet provided), as the proposed site plan utilizes Open Space Preservation by preserving approximately 54 percent of Open Space on Site, as listed in Section 3.30 of Zoning Ordinance;
- b. A Landscape waiver for absence of required berm along entire Taft Road Frontage, as listed in Sec. 5.5.3.B.ii and iii, due to presence of wetlands between the road and lots that are being preserved, which is hereby granted;
- c. A Landscape waiver for absence of five required street trees along entire Taft Road Frontage, as listed in 5.5.3.E.i.c and LDM 1.d., due to lack of space caused by presence of wetlands, which is hereby granted;
- d. City Council Variance for not meeting the minimum 25 foot landscape buffers around proposed storm water detention ponds (25 feet required, 7 feet and 16 feet provided for detention pond #1 and 10 feet and 24 feet provided for detention pond 2), as listed in Sec. 5.6.5 of Engineering Design manual;
- e. City Council Variance for not providing sidewalk on both sides of Danyas Way, for a portion where it conflicts with the existing wetlands near the entrance to the development, as listed in Sec. 11-256;
- f. City Council approval to proposed modifications to existing drainage easement and the conservation easement;
- g. Administrative variance for not providing a stub street at 1300 feet intervals along property line, as listed in Sec.4.04 A.i.b of Subdivision Ordinance, due to presence of existing regulated woodlands and wetlands;
- h. Planning Commission waiver for not meeting the minimum distance requirement for Opposite side driveways (200 feet required south of school drive, approximately 160 feet provided) due to estimated low volume of vehicles expected from the proposed development, which is hereby granted;
- i. The findings of compliance with Ordinance standards in the staff and consultant review letters, and the conditions and items listed in those letters, as well as all of the terms and conditions of the PRO Agreement as approved, with these items being addressed on the Final Site Plan; and
- j. (additional conditions here if any)

(This motion is made because the plan is otherwise in compliance with Article 3, Article 4 and Article 5 of the Zoning Ordinance and all other applicable provisions of the Ordinance.)

-AND-

Approval - Wetland Permit

In the matter of Taft Knolls III JSP 16-67, motion to **approve** the <u>Wetland Permit</u> based on and subject to the following:

a. The applicant should consider demarcation of wetland buffers on-site behind lots 4,5,6,7,14 and 15 through the use of proposed easement signage and potentially other means such as boulders or decorative fencing along the setback boundaries

- b. The findings of compliance with Ordinance standards in the staff and consultant review letters, and the conditions and items listed in those letters being addressed on the Final Site Plan; and
- c. (additional conditions here if any)

(This motion is made because the plan is otherwise in compliance with Chapter 12, Article V of the Code of Ordinances and all other applicable provisions of the Ordinance.)

-AND-

Approval - Woodland Permit

In the matter of Taft Knolls III JSP 16-67, motion to **approve** the <u>Woodland Permit</u> based on and subject to the following:

- a. The findings of compliance with Ordinance standards in the staff and consultant review letters, and the conditions and items listed in those letters being addressed on the Final Site Plan; and
- b. (additional conditions here if any)

(This motion is made because the plan is otherwise in compliance with Chapter 37 of the Code of Ordinances and all other applicable provisions of the Ordinance.)

-AND-

Approval - Stormwater Management Plan

In the matter of Taft Knolls III JSP 16-67, motion to **approve** the <u>Stormwater Management Plan</u>, based on and subject to:

- a. The findings of compliance with Ordinance standards in the staff and consultant review letters, and the conditions and items listed in those letters being addressed on the Final Site Plan: and
- b. (additional conditions here if any)

(This motion is made because it otherwise in compliance with Chapter 11 of the Code of Ordinances and all other applicable provisions of the Ordinance.)

-OR-

<u>Denial - Preliminary Site Plan with Site Condominium</u>

In the matter of Taft Knolls III JSP 16-67, motion to **deny** the <u>Preliminary Site Plan Open Preservation and the Site Condominium</u>... (because the plan is not in compliance with Article 3, Article 4 and Article 5 of the Zoning Ordinance and all other applicable provisions of the Ordinance.)

-AND-

Denial-Wetland Permit

In the matter of Taft Knolls III JSP 16-67, motion to **deny** the <u>Wetland Permit</u>... (because the plan is not in compliance with Chapter 12, Article V of the Code of Ordinances and all other applicable provisions of the Ordinance.)

-AND-

Denial- Woodland Permit

In the matter of Taft Knolls III JSP 16-67, motion to **deny** the <u>Woodland Permit</u>... (because the plan is not in compliance with Chapter 37 of the Code of Ordinances and all other applicable provisions of the Ordinance.)

-AND-

<u>Denial - Stormwater Management Plan</u>

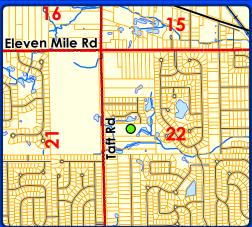
In the matter of Taft Knolls III JSP 16-67, motion to **deny** the <u>Stormwater Management Plan</u>... (because the plan is not in compliance with Chapter 11 of the Code of Ordinances and all other applicable provisions of the Ordinance.)

MAPS Location Zoning Future Land Use **Natural Features**

16-67 Taft Knolls III

Location





LEGEND





City of Novi

Dept. of Community Development City Hall / Civic Center 45175 W Ten Mile Rd Novi, MI 48375 cityofnovi.org

Map Author: Sri Komaragiri Date: 06/08/17 Project:16-67 Taft Knolls III Version #: 1

160 240 80 160 0

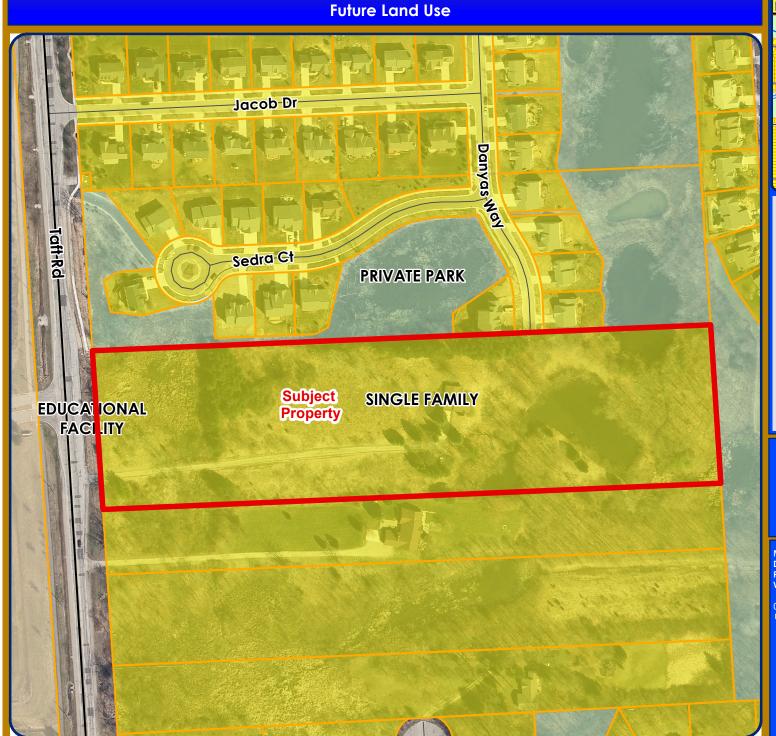


1 inch = 198 feet

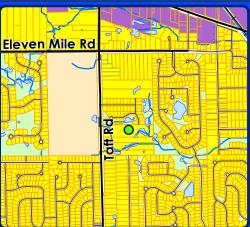
MAP INTERPRETATION NOTICE

Map information depicted is not intended to replace or substitute for any official or primary source. This map was intended to meet National Map Accuracy Standards and use the most recent, accurate sources available to the people of the City of Novi. Boundary measurements and area calculations are approximate and should not be construed as survey measurements performed by a licensed Michigan Surveyor as defined in Michigan Public Act 132 of 1970 as amended. Please contact the City GIS Manager to confirm source and accuracy information related to this map.

16-67 Taft Knolls III Eleven Mile Rd **Zoning** Jacob Dr Danyas Way **LEGEND** -Taft-Rd R-A: Residential Acreage R-1: One-Family Residential District Sedra Ct R-2: One-Family Residential R-4: One-Family Residential District I-1: Light Industrial District R-4 I-2: General Industrial District OST: Office Service Technology Subject **Property City of Novi Dept. of Community Development** City Hall / Civic Center 45175 W Ten Mile Rd Novi, MI 48375 cityofnovi.org Map Author: Sri Komaragiri Date: 06/08/17 Project:16-67 Taft Knolls III RA Version #: 1 0 40 80 1 inch = 198 feet MAP INTERPRETATION NOTICE Map information depicted is not intended to replace or substitute for Boundary measurements and area calculations are approximate and should not be construed as survey measurements performed by a licensed Michigan Surveyor as defined in Michigan Public Act 132 of 1970 as amended. Please contact the City GIS Manager to confirm source and accuracy information related to this map.



16-67 Taft Knolls III



LEGEND

FUTURE LAND USE

Single Family

Industrial RD Tech
Educational Facility

Private Park



City of Novi

Dept. of Community Development City Hall / Civic Center 45175 W Ten Mile Rd Novi, MI 48375 cityofnovi.org

Map Author: Sri Komaragiri Date: 06/08/17 Project:16-67 Taft Knolls III Version #: 1

0 40 80 160 24



1 inch = 198 feet

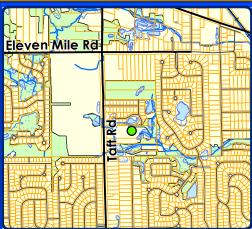
MAP INTERPRETATION NOTICE

Map information depicted is not intended to replace or substitute for any official or primary source. This map was intended to meet National Map Accuracy Standards and use the most recent, accurate sources available to the people of the City of Novi. Boundary measurements and area calculations are approximate and should not be construed as survey measurements performed by a licensed Michigan Surveyor as defined in Michigan Public Act 132 of 1970 as amended. Please contact the City GIS Manager to confirm source and accuracy information related to this map.

16-67 Taft Knolls III

Natural Features





LEGEND





City of Novi

Dept. of Community Development City Hall / Civic Center 45175 W Ten Mile Rd Novi, MI 48375 cityofnovi.org

Map Author: Sri Komaragiri Date: 06/08/17 Project:16-67 Taft Knolls III Version #: 1

0 40 80 160 24



1 inch = 198 feet

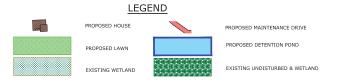
MAP INTERPRETATION NOTICE

Map information depicted is not intended to replace or substitute for any official or primary source. This map was intended to meet National Map Accuracy Standards and use the most recent, accurate sources available to the people of the City of Novi. Boundary measurements and area calculations are approximate and should not be construed as survey measurements performed by a licensed Michigan Surveyor as defined in Michigan Public Act 132 of 1970 as amended. Please contact the City GIS Manager to confirm source and accuracy information related to this map.

SITE PLAN (Full plan set available for viewing at the Community Development Department.)

NOVI TAFT KNOLLS III DEVELOPMENT







"Engineering A Better Michigan"

TEATING & Associates, LLC



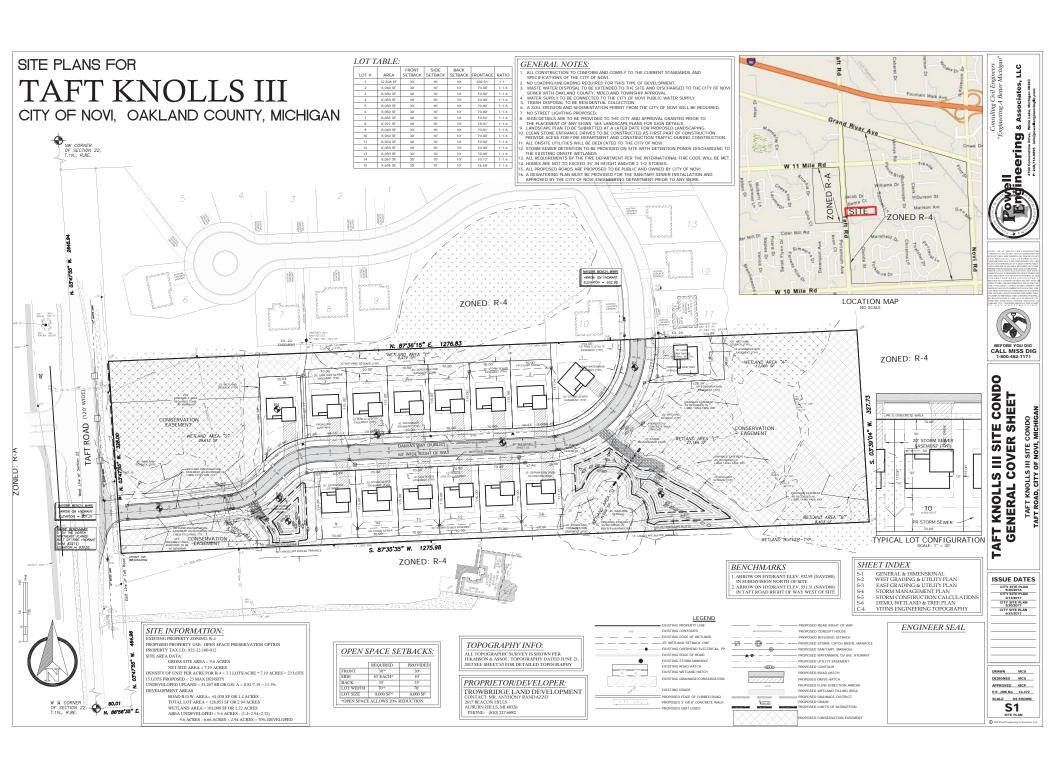
SIGNED AS AGENT ART COMES, REFT THE SIGNED AS AGENT AS AG




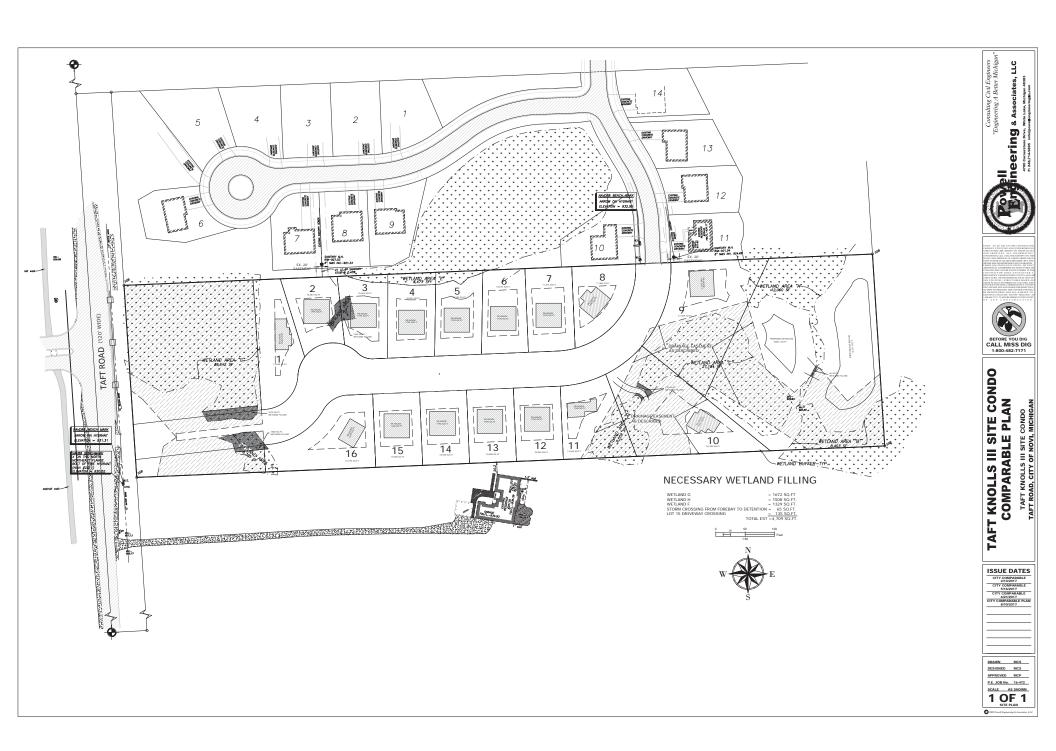
TAFT KNOLLS III SITE CONDO PRESENTATION PLAN TAFT KNOLLS III SITE CONDOMINIUM

ISSUE DATES

DRAWN MCS
DESIGNED MCS
APPROVED MCP
P.E. JOB No. 16-472
SCALE AS SHOWN










EXHIBIT "A"

RECEIVED

HH 3 2 2017

CITY OF NOVI
COMMUNITY DEVELOPMENT

CONSERVATION EASEMENT

THE PROPOSED PERMANENT EASEMENT BEING DESCRIBED AS BEGINNING AT THE SOUTHWEST CORNER OF SUBJECT PROPERTY; THENCE ALONG THE SOUTH PROPERTY LINE N87°35'35"W, 1275.98 FT. TO THE SOUTHEAST CORNER OF SUBJECT PROPERTY; THENCE ALONG THE EAST PROPERTY LINE N03°39'04"W, 327.73 FT. TO THE NORTHEAST PROPERTY CORNER; THENCE ALONG THE NORTH PROPERTY LINE S87°36'15"W, 252.46 FT; THENCE S02°23'45"E, 64.74 FT.; THENCE S87°35'35"W, 70.10 FT; THENCE S02°46'04"W, 20.33 FT.; THENCE S87°36'15"W, 26.43 FT; THENCE ALONG A NON-TANGENT CURVE TO THE LEFT, LENGTH OF 215.82 FT AND RADIUS 209.92 FT, HAVING A CHORD S50°06'29"W, 206.44 FT; THENCE S02°23'11"E, 107.09 FT; THENCE S87°35'34"W, 419.96 FT; THENCE N02°24'25"W, 103.90 FT; THENCE S87°35'35"W, 30.82 FT; THENCE A CURVE TO THE LEFT, LENGTH 10.60 FT AND RADIUS 70.00 FT, HAVING A CHORD S50°33'02"W, 10.59 FT; THENCE S46°12'50"W, 39.52 FT; THENCE ALONG A CURVE TO THE RIGHT, LENGTH 84.02 FT; RADIUS 130.00 FT, HAVING A CHORD S64°43'42"W, 82.56 FT; THENCE S83°14'33"W, 93.12 FT; THENCE ALONG A CURVE TO THE RIGHT, LENGTH 27.36 FT, RADIUS 530.00 FT. HAVING A CHORD S84°43'18"W, 27.36 FT; THENCE S86°12'03"E, 70.02 FT TO THE WEST PROPERTY LINE OF SUBJECT PROPERTY; THENCE S03°47'55"W, 39.20 FT TO THE POINT OF BEGINNING. CONTAINS 3.65 ACRES MORE OR LESS.

ALSO INCLUDING BEGINNING AT THE NORTHWEST PROPERTY CORNER OR POINT OF BEGINNING A; THENCE ALONG THE NORTH PROPERTY LINE N87°36′15″E, 327.93 FT; THENCE S10°10′41″W, 37.92 FT; THENCE S02°14′06″E, 0.83 FT; THENCE S87°35′35″W, 64.00 FT; THENCE S02°14′15″E, 125.83 FT; THENCE S46°13′41″W, 41.23 FT; THENCE ALONG A CURVE TO THE RIGHT LENGTH 36.19 FT, RADIUS 56.04 FT, HAVING A CHORD S64°43′42″W, 35.56 FT; THENCE S83°14′33″W, 93.12 FT; THENCE ALONG A CURVE TO THE RIGHT, LENGTH 19.82 FT, RADIUS 456.00 FT, HAVING A CHORD S84°57′21″W, 19.81 FT TO THE WEST PROPERTY LINE; THENCE ALONG THE WEST PROPERTY LINE N03°47′55″W, 214.80 FT TO THE POINT OF BEGINNING. CONTAINS 1.25 ACRES MORE OR LESS.

ALSO INCLUDING BEGINNING AT POINT OF BEGINNING B BEING 348.42 FT FROM THE NORTHWEST CORNER OF SUBJECT PROPERTY; THENCE ALONG THE NORTH PROPERTY LINE N87°36'15"E, 510.37 FT; THENCE ALONG A NON-TANGENT CURVE TO THE RIGHT LENGTH 23.88', RADIUS 129.44 FT, HAVING A CHORD S01°51'01"W, 23.85 FT; THENCE S87°51'20"W, 93.27 FT; THENCE S02°14'58"E, 4.41 FT; THENCE S87°36'36"W, 93.08 FT; THENCE S02°24'25"E, 25.00 FT; THENCE S87°35'35"W, 267.04 FT; THENCE N43°21'51"W, 33.10'; THENCE S87°35'35"W, 39.71 FT; THENCE N10°10'41"E, 28.52 FT TO THE POINT OF BEGINNING AND CONTAINING 0.48 ACRES MORE OR LESS.

SUBJECT PROPERTY LEGAL DESCRIPTION (TAX I.D. #22-22-100-012)

LOT 4 OF "MUNRO SUBDIVISION" OF THE WEST HALF OF THE NORTHWEST QUARTER OF SECTION 22, T.1N, R.8E., CITY OF NOVI, OAKLAND COUNTY, MI, AS RECORDED IN LIBER 61 OF PLATS, PAGE 26, OAKLAND COUNTY RECORDS, MORE PARTICULARLY DESCRIBED AS: COMMENCING AT THE WEST QUARTER CORNER OF SECTION 22; THENCE ALONG THE WEST LINE OF SECTION 22 AND THE CENTERLINE OF TAFT ROAD, N03°47'55"W, 465.64 FT; THENCE N87°35'35"E, 60.02 FT TO THE POINT OF BEGINNING; THENCE ALONG THE EAST LINE OF TAFT ROAD, NORTH 03°47'55" WEST 328.00 FEET; THENCE ALONG THE SOUTH LINE OF "TAFT KNOLLS II", OAKLAND COUNTY CONDOMINIUM SUBDIVISION PLAN NO. 1879, N87°36'15"E, 1276.83 FT; THENCE ALONG THE WEST LINE OF "CEDARSPRING ESTATES SUBDIVISION NO. 4" AS RECORDED IN LIBER 216 OF PLATS, PAGES 22-27, OAKLAND COUNTY RECORDS, \$03°39'04"W, 327.73 FT; THENCE \$87°35'35"W, 1275.98 FT TO THE POINT OF BEGINNING. CONTAINS 9.605 ACRES. SUBJECT TO EASEMENTS AND RESTRICTIONS OF RECORD. CONTAINS 9.605 ACRES.

© 2013 Powell Engineering & Associates LLC

BEFORE YOU DIG CALL MISS DIG 1-800-482-717

UNITES THAN AND PROFILES ALL INFORMATION CONCERNING ALL UTILITIES SHOWN ON THESE PLANS AND PROFILES ALL INFORMATION CONCERNING ALL UTILITIES SHOWN ON THE PLANS AND PROFILES IS TAKEN FROM FIELD TOPO AND/OR AVAILABLE RECORDS, BUT THE OWNER AND ENGINEER DOES NOT GUARANTEE THEIR LOCATION/ELEVATION, OR THAT ADDITIONAL UNDERGROUND STRUCTURES OR UTILITIES MAY NOT BE ENCOUNTERED IF THE CONTRACTOR DOES ENCOUNTER A PREVIOUSLY UNIDENTIFIED UTILITY AND/ OR STRUCTURE, OR DETERMINES THAT ONE OF THE UTILITIES / STRUCTURES SHOWN ON THESE PLANS IS INCORRECTLY LOCATED. THE CONTRACTOR SHALL IMMEDIATELY NOTIFY THE OWNER AND ENGINEER FOR DIRECTION ON HOW TO PROCEED. THE CONTRACTOR WILL BE RESPONSIBLE FOR ALL DAMAGE TO EXISTING UTILITIES.

CONSERVATION EASEMENT EXHIBIT "A"

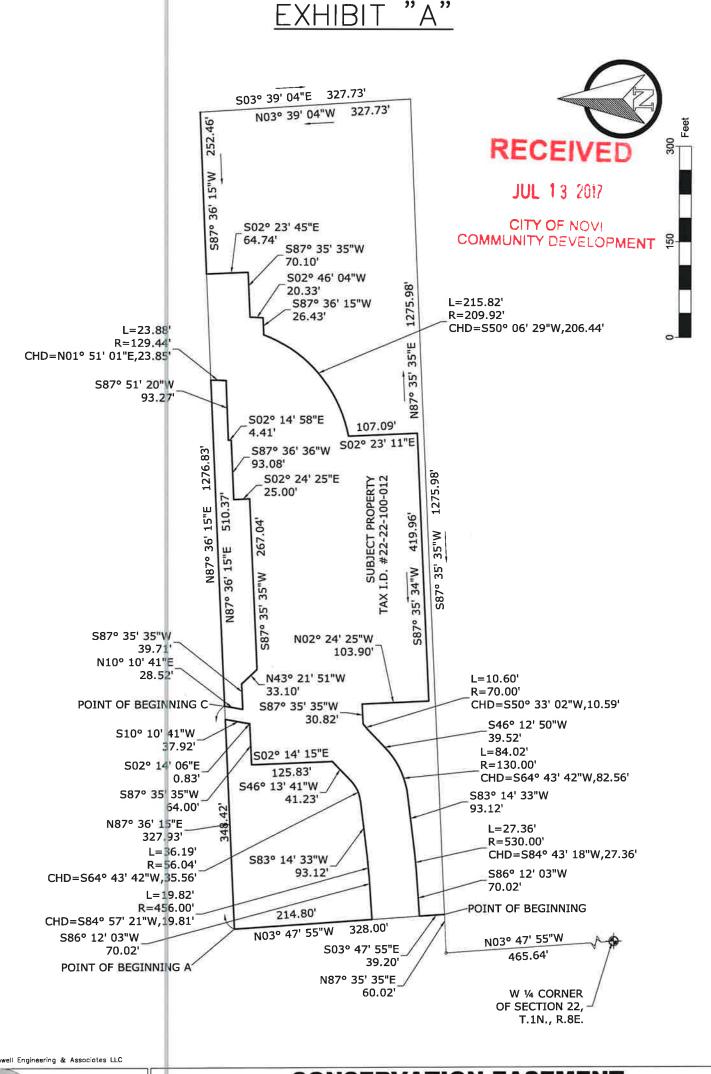
TAFT KNOLLS III, CITY OF NOVI, OAKLAND COUNTY, MI



4700 Cornerstone Dr. White Lake, MI 48383 Office: 248.714.9895

Email: info@powelleng.net

VII.	<u> </u>	
	DRAWN	MCS
	DESIGNED	MCS
	APPROVED	MCP
	P.É. JOB No.	12-441
	SCALE	1"=180'
	20	F2
.	EXHIBI	TA



© 2013 Powell Engineering & Associates LLC

BEFORE YOU DIG CALL MISS DIG -800 - 482 - 717

NOTE TO THE CONTRACTOR VARIOUS THE CONTRACTOR VARIOUS THE CONTRACTOR VARIOUS TRUCTURES ARE SHOWN ON THESE PLANS AND PROFILES. ALL INFORMATION CONCERNING ALL UTILITIES SHOWN ON THE PLANS AND PROFILES IS TAKEN FROM FIELD TOPO AND/OR AVAILABLE RECORDS, BUT THE OWNER AND ENGINEER DOES NOT GUARANTEE THEIR LOCATION/ELEVATION, OR THAT ADDITIONAL UNDERGROUND STRUCTURES, OR UTILITIES MAY NOT BE ENCOUNTER A PREVIOUSLY UNIDENTIFIED UTILITY AND/OR STRUCTURE, OR DETERMINES THAT ONE OF THE UTILITIES, VIRUCTURES SHOWN ON THESE PLANS IS INCORRECTLY LOCATED, THE CONTRACTOR SHALL IMMEDIATELY LOCATED, THE CONTRACTOR SHALL IMMEDIATELY LOCATED, THE CONTRACTOR WILL BE SESPONSHELF FOR ALL DAMAGE TO EXISTING UTILITIES.

NOTICY "MISS DIG" AT 1-800-482-7171, 72 HOURS PRIOR TO THE START OF ANY CONSTRUCTION. PRIOR TO CONSTRUCTION,

CONSERVATION EASEMENT EXHIBIT "A"

TAFT KNOLLS III, CITY OF NOVI, OAKLAND COUNTY, MI



4700 Cornerstone Dr. White Lake, MI 48383 Office: 248.714.9895

1"=150" 10F2 **EXHIBIT A**

JOB No.

MCP


12-441

DRAWN

P.E.

DESIGNED

APPROVED



MEMORANDUM



TO: CITY COUNCIL

THRU: BARBARA MCBETH, AICP, CITY PLANNER

FROM: SRI RAVALI KOMARAGIRI, PLANNER

SUBJECT: TAFT KNOLLS III: PROPOSED MODIFICATIONS TO

EXISTING CONSERVATION EASEMENTS

DATE: AUGUST 01, 2017

The purpose of this memo is to share information regarding a plan that was recently submitted to the Plan Review Center for possible consideration of a 15 unit single-family site condominium. The subject property is located on the east side of Taft Road north of 10 Mile Road in Section 22 of the City of Novi. The property totals 9.6 acres. Following the submittal of the plans, it came to staff's attention that the property is subject to two existing easements that had previously been dedicated to the City of Novi, but had not been included in the information provided by the applicant.

Existing Easements

The subject property has two existing easements. One, a preservation easement (1.52 acres) recorded on January 8, 1987, which was donated as a gift to the City of Novi by the then current owner, and is intended to preserve the floodplain and wetland area in the western part of the subject property. A twelve foot wide strip of land was excluded from the easement to allow for driveway access from Taft Road to the existing home. Two, a drainage easement(1.53 acres) recorded December 16, 1993, which was offered by the then current owner to the City of Novi to construct, operate, maintain and repair a storm drainage system on the eastern side of the property. Copies of the recorded easements are attached to this memo.

Project History and Planning Commission Action

In 2014, staff reviewed a 14-unit site condominium for the subject property. A preapplication plan and a preliminary site plan were reviewed. At that time, planning did not recommend approval due to outstanding comments and the plan did not go to the Planning Commission for approval.

The applicant '25150 Taft Road, LLC' is now proposing a 15-unit single-family residential development (Site Condominium) utilizing the Open Space Preservation Option. A preapplication meeting was held on November 15, 2016 and a Preliminary Site Plan was reviewed in May of 2017. All reviews were recommending approval. However, staff discovered the above mentioned existing easements which were not indicated on the plan. Since the plan was already advertised for public hearing, the Planning

Commission held a public hearing on June 14, 2017, but postponed the consideration for a later date based on the following motion

In the matter of Taft Knolls III JSP16-67, motion to postpone the consideration of the Preliminary Site Plan with open Space Preservation Option, Site Condominium, Wetland Permit, Woodland Permit, and Stormwater Management Plan to another Planning Commission meeting, to be determined by staff, to evaluate the impacts of recently identified pre-existing easements on the site.

Open Space Preservation Option (Section 3.30 of City of Novi Zoning Ordinance)

The Open Space Preservation Option is intended "...to encourage the long-term preservation of open space and natural features and the provision of recreation and open space areas." The subject property meets the general eligibility requirements outlined in the ordinance detailing the Open Space Preservation Option. This option allows certain reductions to lot development standards that can be approved by Planning Commission provided the site plan proposes to preserve a certain amount of qualifying open space.

Per Section 3.30, a parallel (bona fide) plan shall be submitted to the approving body in order to establish the maximum permitted density:

A parallel (bona fide) plan shall identify how a parcel could be developed, including all roads and other infrastructure improvements, under the conventional development standards of the City. All unbuildable areas and areas with limitations to development must be accurately identified on the parallel (bona fide) plan including but not limited to wetlands, watercourses, drains, floodplains, steep slopes, habitat areas, woodlands and similar features. The approving body shall make the determination that a parallel (bona fide) plan is acceptable once it meets all applicable City ordinance requirements and, based on the plan, determine the maximum number of dwelling units that would be permitted under this Open Space Preservation Option.

Existing vs Proposed Easements

The bonafide plan initially submitted by the applicant did not indicate the existing easements and proposed 16 lots that can be developed per conventional standards. The proposed Open Space Preservation Option indicates 15 lots. However, in light of the recently discovered existing easements, staff has asked the applicant to submit a revised bonafide plan (see attached) indicating the existing easements in order to determine maximum permitted density for the open space preservation plan.

The applicant is essentially asking that the existing easements be modified through the submittal and possible approval of the proposed plan. The Planning Commission is authorized to approve the plan under the ordinance standards. However, in this case, the applicant will also be asking the City Council to modify the existing easements and replace the preservation easement and the drainage easement with one Open Space Preservation Easement. The boundaries of the easements would be modified as shown on the attached exhibit.

The existing drainage easement is 1.53 acres and preservation easement is 1.51 acres. The applicant is now proposing to dedicate a total of 5.2 acres (total site area of 9.6 acres) of land into open space preservation easement if the land is approved to be developed as proposed. If the submitted plan is approved, with the proposed easement, the applicant is proposing to dedicate an additional 2.16 acres to the City to be preserved.

Revised submittal and staff comments

The applicant has submitted the following for staff review and input (attached to the memo):

- 1. Updated bonafide plan
- 2. Draft Conservation Easement
- 3. Updated Preliminary site plan with existing and proposed easements indicated.

An additional exhibit is attached to the memo that indicates the existing and proposed easements (provided by the applicant) and additional notes from staff. Working with our attorney's staff has made some preliminary determinations.

- The site plan is in general conformance with all our Zoning Ordinance, except for a few deviations that are supported by staff. All reviews were recommending approval.
- 2. Lot 10 as indicated on the bonafide plan cannot be approved due to major conflicts with easements and natural features.
- 3. Lot 9 and Lot 11 on the bonafide plan includes majority of wetlands in their side yards. However, they can be counted towards the maximum permitted density.
- 4. The entrance drive can be moved further north in order to reduce the impacts to the wetlands and to include the existing access easement.
- 5. If there is no need to maintain the drainage easement for any purpose, it might as well be vacated. Staff did not find any history why this easement was created. Staff will look into it further if required.

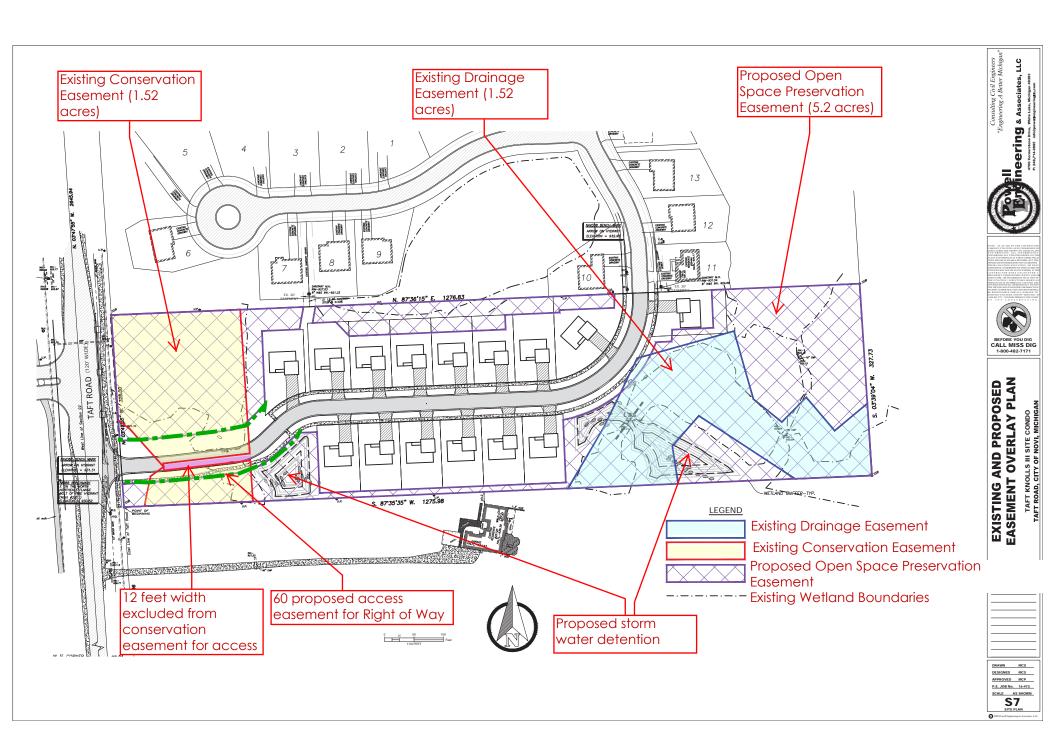
Council Input

The feasibility of both the bonafide plan and the proposed open space preservation plan will be dependent on Council's inclination to modify the easements as indicated in this memo, following the Planning Commission's consideration and possible approval of the plan. If the City Council is not inclined to approve the modifications to the easement, it is likely that the applicant will need to modify the plan in a way that will respect the existing easements. Barring any comments from the City Council at this time, staff will advise the applicant to return to the Planning Commission with the plan as presented, with the formal modification of the easement to be placed on a subsequent City Council meeting for consideration and adoption.

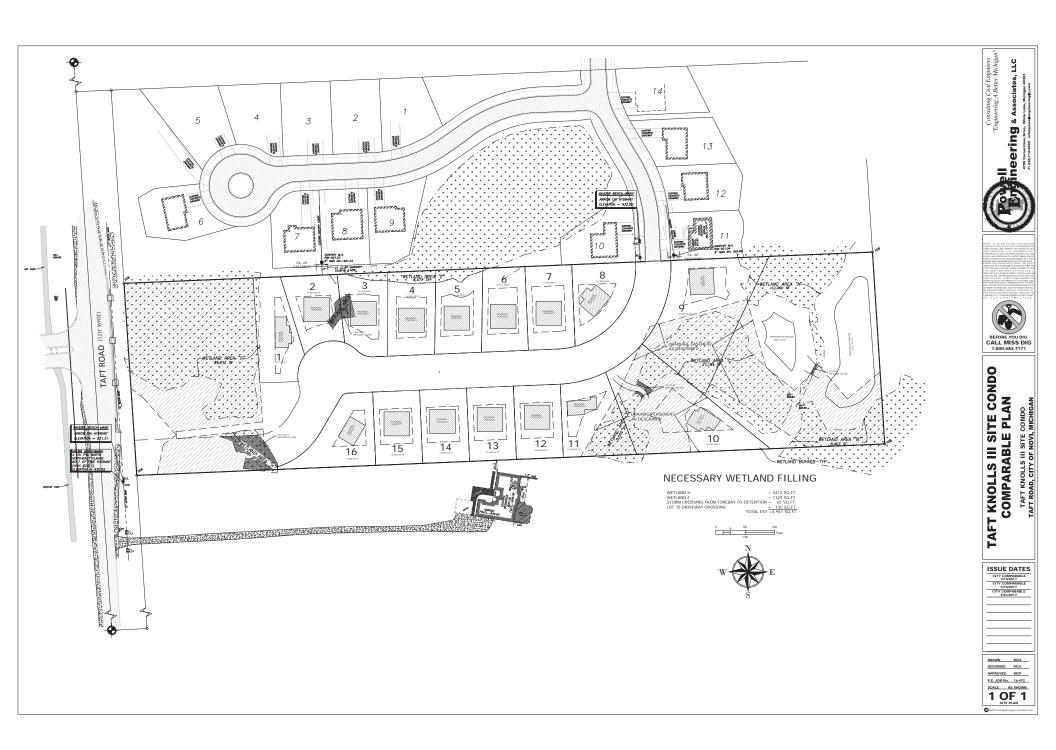
Attachments


- 1. Existing and Proposed Easement Overlay Plan (staff comments)
- 2. Bonafide plan (by applicant)
- 3. Existing Drainage easement
- 4. Existing Conservation easement
- 5. Proposed preservation easement exhibit draft(by applicant)
- 6. Existing and Proposed Easement Overlay Plan(by applicant)

Existing and Proposed Easement Overlay Plan (Staff comments)		



2. Bonafide plan (by applicant)





DRAINAGE EASEMENT

KNOW ALL MEN BY THESE PRESENTS, that Lutheran Church Extension Fund-Missouri Synod, a Missouri Non-Profit Corporation, whose address is 1333 South Kirkwood Road, St. Louis, Missouri, 63122 hereby conveys to City of Novi, a Michigan Municipal Corporation, whose address is 45175 West Ten Mile Road, Novi, Michigan 48375, an easement for constructing, operating, maintaining and repairing a storm drainage system in, over, upon and through the following described premises situated in the City of Novi, Oakland County, State of Michigan, to wit: 61026

Part of Lot 4 of "Munro Subdivision", a subdivision of part of the N-W 1/4 of Section 22. T.1N., R.8E., City of Novi, Oakland County, Michigan, as recorded in Liber 61 of Plats, Page 26, Oakland County Records, described as beginning at a point on the South line of Lot 4 located distant S87°30'00"E 757.28 feet from the Southwest come; of said Lot 4; thence S87°30'00"E 128.06 feet; thence N03°52'30"W 64.82 feet; thence N45°59'24"E 68.80 feet; thence S51°50'08"E 196.10 feet, thence S87°30'00"E 190.96 feet; thence N01°16'00"E 122.98 feet; thence S55°07'01"W 72.25 feet, thence N35°25'55"W 74.46 feet; thence S49°55'26"W 59.32 feet; thence N46°05'14"W 62.39 feet; thence N10°55'40"W 120.21 feet; thence S79°21'03"W 171.20 feet; thence S30°41'23"W 132.48 feet; thence S35°28'18"W 119.40 feet to the point of 22-22-100-012 part parcel

SEE EXHIBIT 'A' ATTACHED HERETO AND MADE A PART HEREOF.

For the sum of \$ Two Thousand Four Hundred Fifty and 00/100 (\$2,450.00)

As further consideration for the granting of this easement, the City of Novi shall indemnify and save harmless, the Grantor, from and against any and all detriments, damages, losses, claims, suits, costs or other expenses which the Grantor may suffer, sustain, or be subject to caused either wholly or in part, directly or indirectly, by reason of the use of the above premises pursuant to the rights granted herein.

The acquisition of the property rights conveyed herein is an exercise of the City of Novi's eminent domain authority by purchase in lieu of condemnation.

This instrument shall be binding and inure to the benefit of the parties hereto, their heirs, representatives, successors and assigns.

Signed in the presence of:

Lutheran Church Extension Fund Missouri Synod, a Missouri Non-Profit Corporation

Senior Vice President

DEBBE TILLEY STATE OF MACHINE MAMISSOJIRI COUNTY OF ST. LOUIS)

0001 FEB.14/94 02:10PM

REG/DEEDS PAID

Gerald E. Wendt, Senior Vice President of the Lutheran The foregoing instrument was acknowledged before me this 16th , by

Church Extension Fund-Missouri Synod

Dent. of Leantion

My Commission Expires

Notary Public

County, Michigan Missouri

Drafted by and return to: Gary E. Bowman JCK & Associates, Inc. P.O. Box 759 Novi, Michigan 48376

OFFICIAL NOTARY SEAL SUZANNE M RYAN Notary Public State of Missouri ST LOUIS COUNTY Commission Expires JUL 15,1994

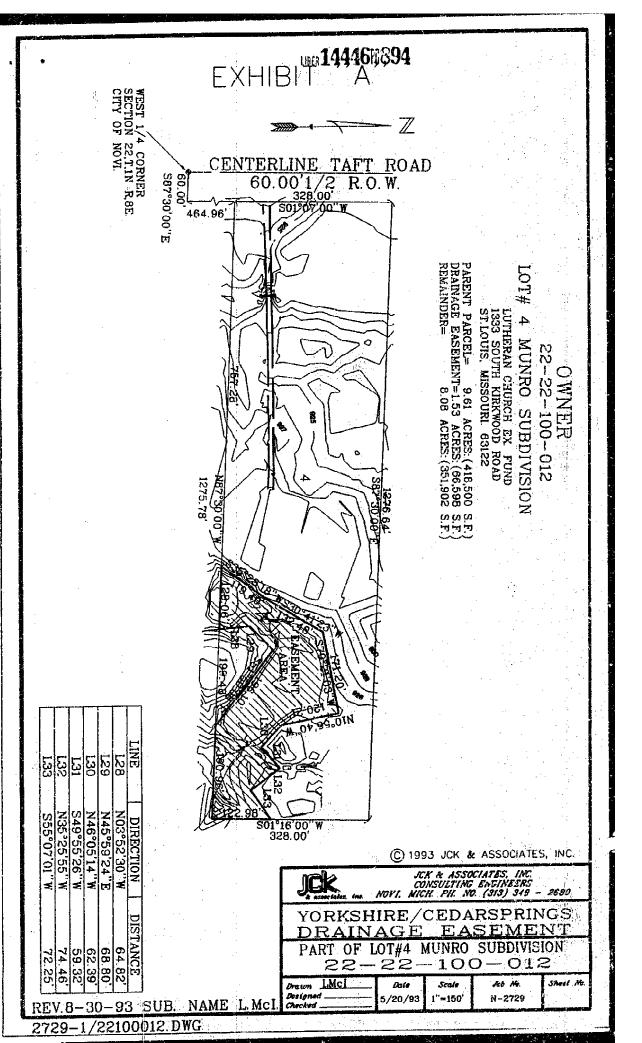
REG/DEEDS 0001 FEB.14194 02110Ph


18808 RATE FEE

N-2729 8/31/93 Part of 22-22-100-012

9492 REG/DEEDS PAID 0001 FEB.14-94 02:10PM

C.K. - J.S. SHOS TRASE TX





Page 1 of 3

January 8 1987

LEER 9713 PAGE 779

EASEMENT

87

4874

KNOW ALL MEN BY THESE PREJENTS, that LARRY W. CUPP AND JERET L. CUPP. HIS

WIFE, WHOSE ADDRESS IS 25150 TAFF ROAD, MOVI. MICHIGAN 48050

hereinafter called Grantors, do hereby donate as a gift to the City of Novi, a Michigan Municipal Corporation, whose address is 45225 West Ten Mile Road, Novi, Michigan 48050, hereinafter called Grantee, being exempt pursuant to MCLA 207.505(a), an easement described herein for the purpose of preserving the floodplain and wetland areas and for ingress and egress purposes across and through the following described land situated in Section 22, T.IN., R.BE., City of Novi, Oakland County, Michigan, to wit:

A permanent easement described as beginning at a point on the west property line located NO3°46'50"W 148.05 feet from the southwest property corner; thence continuing along the west property line NO3°46'50"W 179.95 feet to the northwest property corner; thence along the north property line N87°36'27"E 220.00 feet; thence SO3°46'50"E 328.00 feet to the south property line; thence along the south property line S87°36'30"W 184.14 feet; thence N06°12'39"W 8.14 feet; thence N11°35'37"E 49.12 feet; thence N54°48'53"E 27.16 feet; thence N11°35'37"E 49.12 feet; thence N54°48'53"E 27.16 feet; thence N41°30'48"W 46.26 feet; thence N41°42'49"W 39.39 feet; thence N62°39'17"W 22.41 feet to the point of beginning on the west property lines Containing 1.51 acres.

Driveway Exception - The following is excepted from the aforementioned assement description: A 12 foot wide strip of land with a centerline beginning at a point located N87°36'30"E 35.86 feet; thence N06°12'39"W 8.14 feet; thence N11°35'37"E 49.12 feet and N54°48'53"E 27.16 feet from the southwest property corner; thence N83°30'51"E 148.39 feet to a point of ending on the east line of the aforementioned easement description.

SEE EXHIBIT 'A' ATTACHED HERETO AND MADE A PART HEREOF.

Said easements being over and across the following described parcel:

(

Lot 4 "Munro Sub.", a part of the NM 1/4 of Section 22, T.IN., R.8E., City of Novi, Oakland County, Michigan.

6076

900

22-22-100-012

dkov

January 8 1987

LISER 9713 PAGE 780 As further consideration for the granting of this Easement, the City of Novi shall indemnify and save harmless, the Grantor, from and against any and all detriments, damages, losses, claims, demand suits, costs, or other expenses which the cantor may surrer, sustain, or be subject to caused either wholly or in part, directly or indirectly or indirectly or the clubs occared basels. pursuant to the rights granted herein. The premises so disturbed by reason of the exercise of any of the foregoing powers shall be reasonably restored to its original condition by the City. This instrument shall be binding upon and inure to the benefit of the parties hereto, their heirs, representatives, successors, and assigns. IN WITNESS WHEREOF, the undersigned have hereunto affixed there signatures this 14th day of DECEMBER, A.D., 1986 Witnessed By: Grantor's Signature(s): (L.S.) _(L.S.) STATE OF MICHIGAN COUNTY OF CAKLAND SS On this 14th day of DECEMBER, A.D., 1986, before me, a Notary Public in and for said County, appeared LARRY W. CUPP AND JERET L. CUPP (his wife) to me known to be the person (s) described in and who executed the foregoing instrument and respectively acknowledged the execution thereof to be their

This instrument was drafted by and return to: Michael G. Kalinowski

JCX & ASSOCIATES, INC. 9215 Dixie Highway P.O. Box 329 Clarkston MI 48016

free act and deed.

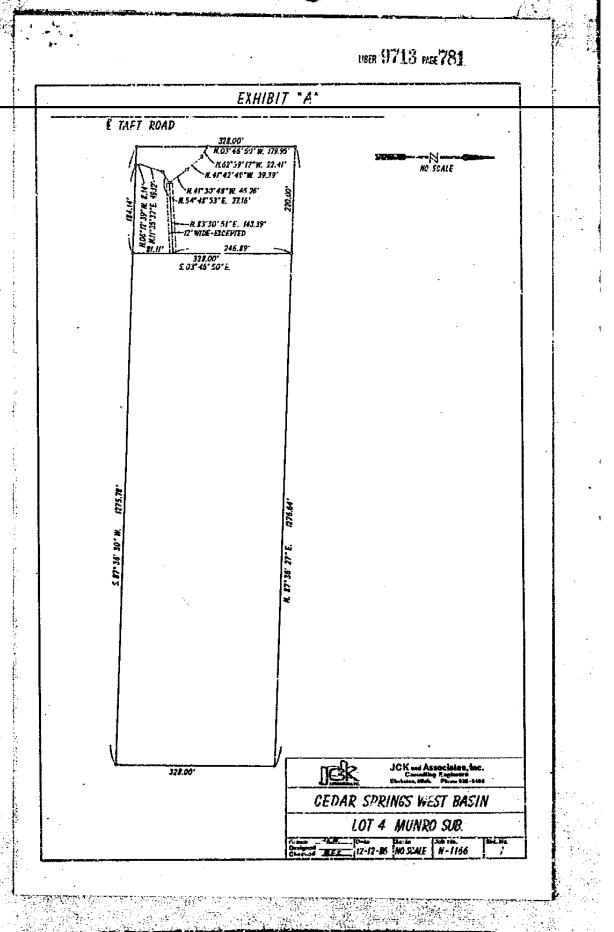
FLUX F. SUPERISELISE MUTATY PUBLIC

OAMANO County, Michigan

My Commission Expires:

12-14-86

January 8 1987






EXHIBIT "A"

RECEIVED

HH 3 2 2017

CITY OF NOVI
COMMUNITY DEVELOPMENT

CONSERVATION EASEMENT

THE PROPOSED PERMANENT EASEMENT BEING DESCRIBED AS BEGINNING AT THE SOUTHWEST CORNER OF SUBJECT PROPERTY; THENCE ALONG THE SOUTH PROPERTY LINE N87°35'35"W, 1275.98 FT. TO THE SOUTHEAST CORNER OF SUBJECT PROPERTY; THENCE ALONG THE EAST PROPERTY LINE N03°39'04"W, 327.73 FT. TO THE NORTHEAST PROPERTY CORNER; THENCE ALONG THE NORTH PROPERTY LINE S87°36'15"W, 252.46 FT; THENCE S02°23'45"E, 64.74 FT.; THENCE S87°35'35"W, 70.10 FT; THENCE S02°46'04"W, 20.33 FT.; THENCE S87°36'15"W, 26.43 FT; THENCE ALONG A NON-TANGENT CURVE TO THE LEFT, LENGTH OF 215.82 FT AND RADIUS 209.92 FT, HAVING A CHORD S50°06'29"W, 206.44 FT; THENCE S02°23'11"E, 107.09 FT; THENCE S87°35'34"W, 419.96 FT; THENCE N02°24'25"W, 103.90 FT; THENCE S87°35'35"W, 30.82 FT; THENCE A CURVE TO THE LEFT, LENGTH 10.60 FT AND RADIUS 70.00 FT, HAVING A CHORD S50°33'02"W, 10.59 FT; THENCE S46°12'50"W, 39.52 FT; THENCE ALONG A CURVE TO THE RIGHT, LENGTH 84.02 FT; RADIUS 130.00 FT, HAVING A CHORD S64°43'42"W, 82.56 FT; THENCE S83°14'33"W, 93.12 FT; THENCE ALONG A CURVE TO THE RIGHT, LENGTH 27.36 FT, RADIUS 530.00 FT. HAVING A CHORD S84°43'18"W, 27.36 FT; THENCE S86°12'03"E, 70.02 FT TO THE WEST PROPERTY LINE OF SUBJECT PROPERTY; THENCE S03°47'55"W, 39.20 FT TO THE POINT OF BEGINNING. CONTAINS 3.65 ACRES MORE OR LESS.

ALSO INCLUDING BEGINNING AT THE NORTHWEST PROPERTY CORNER OR POINT OF BEGINNING A; THENCE ALONG THE NORTH PROPERTY LINE N87°36′15″E, 327.93 FT; THENCE S10°10′41″W, 37.92 FT; THENCE S02°14′06″E, 0.83 FT; THENCE S87°35′35″W, 64.00 FT; THENCE S02°14′15″E, 125.83 FT; THENCE S46°13′41″W, 41.23 FT; THENCE ALONG A CURVE TO THE RIGHT LENGTH 36.19 FT, RADIUS 56.04 FT, HAVING A CHORD S64°43′42″W, 35.56 FT; THENCE S83°14′33″W, 93.12 FT; THENCE ALONG A CURVE TO THE RIGHT, LENGTH 19.82 FT, RADIUS 456.00 FT, HAVING A CHORD S84°57′21″W, 19.81 FT TO THE WEST PROPERTY LINE; THENCE ALONG THE WEST PROPERTY LINE N03°47′55″W, 214.80 FT TO THE POINT OF BEGINNING. CONTAINS 1.25 ACRES MORE OR LESS.

ALSO INCLUDING BEGINNING AT POINT OF BEGINNING B BEING 348.42 FT FROM THE NORTHWEST CORNER OF SUBJECT PROPERTY; THENCE ALONG THE NORTH PROPERTY LINE N87°36'15"E, 510.37 FT; THENCE ALONG A NON-TANGENT CURVE TO THE RIGHT LENGTH 23.88', RADIUS 129.44 FT, HAVING A CHORD S01°51'01"W, 23.85 FT; THENCE S87°51'20"W, 93.27 FT; THENCE S02°14'58"E, 4.41 FT; THENCE S87°36'36"W, 93.08 FT; THENCE S02°24'25"E, 25.00 FT; THENCE S87°35'35"W, 267.04 FT; THENCE N43°21'51"W, 33.10'; THENCE S87°35'35"W, 39.71 FT; THENCE N10°10'41"E, 28.52 FT TO THE POINT OF BEGINNING AND CONTAINING 0.48 ACRES MORE OR LESS.

SUBJECT PROPERTY LEGAL DESCRIPTION (TAX I.D. #22-22-100-012)

LOT 4 OF "MUNRO SUBDIVISION" OF THE WEST HALF OF THE NORTHWEST QUARTER OF SECTION 22, T.1N, R.8E., CITY OF NOVI, OAKLAND COUNTY, MI, AS RECORDED IN LIBER 61 OF PLATS, PAGE 26, OAKLAND COUNTY RECORDS, MORE PARTICULARLY DESCRIBED AS: COMMENCING AT THE WEST QUARTER CORNER OF SECTION 22; THENCE ALONG THE WEST LINE OF SECTION 22 AND THE CENTERLINE OF TAFT ROAD, N03°47'55"W, 465.64 FT; THENCE N87°35'35"E, 60.02 FT TO THE POINT OF BEGINNING; THENCE ALONG THE EAST LINE OF TAFT ROAD, NORTH 03°47'55" WEST 328.00 FEET; THENCE ALONG THE SOUTH LINE OF "TAFT KNOLLS II", OAKLAND COUNTY CONDOMINIUM SUBDIVISION PLAN NO. 1879, N87°36'15"E, 1276.83 FT; THENCE ALONG THE WEST LINE OF "CEDARSPRING ESTATES SUBDIVISION NO. 4" AS RECORDED IN LIBER 216 OF PLATS, PAGES 22-27, OAKLAND COUNTY RECORDS, \$03°39'04"W, 327.73 FT; THENCE \$87°35'35"W, 1275.98 FT TO THE POINT OF BEGINNING. CONTAINS 9.605 ACRES. SUBJECT TO EASEMENTS AND RESTRICTIONS OF RECORD. CONTAINS 9.605 ACRES.

© 2013 Powell Engineering & Associates LLC

BEFORE YOU DIG CALL MISS DIG 1-800-482-717

UNITES THAN AND PROFILES ALL INFORMATION CONCERNING ALL UTILITIES SHOWN ON THESE PLANS AND PROFILES ALL INFORMATION CONCERNING ALL UTILITIES SHOWN ON THE PLANS AND PROFILES IS TAKEN FROM FIELD TOPO AND/OR AVAILABLE RECORDS, BUT THE OWNER AND ENGINEER DOES NOT GUARANTEE THEIR LOCATION/ELEVATION, OR THAT ADDITIONAL UNDERGROUND STRUCTURES OR UTILITIES MAY NOT BE ENCOUNTERED IF THE CONTRACTOR DOES ENCOUNTER A PREVIOUSLY UNIDENTIFIED UTILITY AND/ OR STRUCTURE, OR DETERMINES THAT ONE OF THE UTILITIES / STRUCTURES SHOWN ON THESE PLANS IS INCORRECTLY LOCATED. THE CONTRACTOR SHALL IMMEDIATELY NOTIFY THE OWNER AND ENGINEER FOR DIRECTION ON HOW TO PROCEED. THE CONTRACTOR WILL BE RESPONSIBLE FOR ALL DAMAGE TO EXISTING UTILITIES.

CONSERVATION EASEMENT EXHIBIT "A"


TAFT KNOLLS III, CITY OF NOVI, OAKLAND COUNTY, MI



4700 Cornerstone Dr. White Lake, MI 48383 Office: 248.714.9895

Email: info@powelleng.net

VII.	<u> </u>	
	DRAWN	MCS
	DESIGNED	MCS
	APPROVED	MCP
	P.É. JOB No.	12-441
	SCALE	1"=180'
	20	F2
.	EXHIBI	TA



© 2013 Powell Engineering & Associates LLC

BEFORE YOU DIG CALL MISS DIG -800 - 482 - 717

NOTE TO THE CONTRACTOR VARIOUS THE CONTRACTOR VARIOUS THE CONTRACTOR VARIOUS TRUCTURES ARE SHOWN ON THESE PLANS AND PROFILES. ALL INFORMATION CONCERNING ALL UTILITIES SHOWN ON THE PLANS AND PROFILES IS TAKEN FROM FIELD TOPO AND/OR AVAILABLE RECORDS, BUT THE OWNER AND ENGINEER DOES NOT GUARANTEE THEIR LOCATION/ELEVATION, OR THAT ADDITIONAL UNDERGROUND STRUCTURES, OR UTILITIES MAY NOT BE ENCOUNTER A PREVIOUSLY UNIDENTIFIED UTILITY AND/OR STRUCTURE, OR DETERMINES THAT ONE OF THE UTILITIES, VIRUCTURES SHOWN ON THESE PLANS IS INCORRECTLY LOCATED, THE CONTRACTOR SHALL IMMEDIATELY LOCATED, THE CONTRACTOR SHALL IMMEDIATELY LOCATED, THE CONTRACTOR WILL BE SESPONSHELF FOR ALL DAMAGE TO EXISTING UTILITIES.

NOTICY "MISS DIG" AT 1-800-482-7171, 72 HOURS PRIOR TO THE START OF ANY CONSTRUCTION. PRIOR TO CONSTRUCTION,

CONSERVATION EASEMENT EXHIBIT "A"

TAFT KNOLLS III, CITY OF NOVI, OAKLAND COUNTY, MI



4700 Cornerstone Dr. White Lake, MI 48383 Office: 248.714.9895

1"=150" 10F2 **EXHIBIT A**

JOB No.

MCP

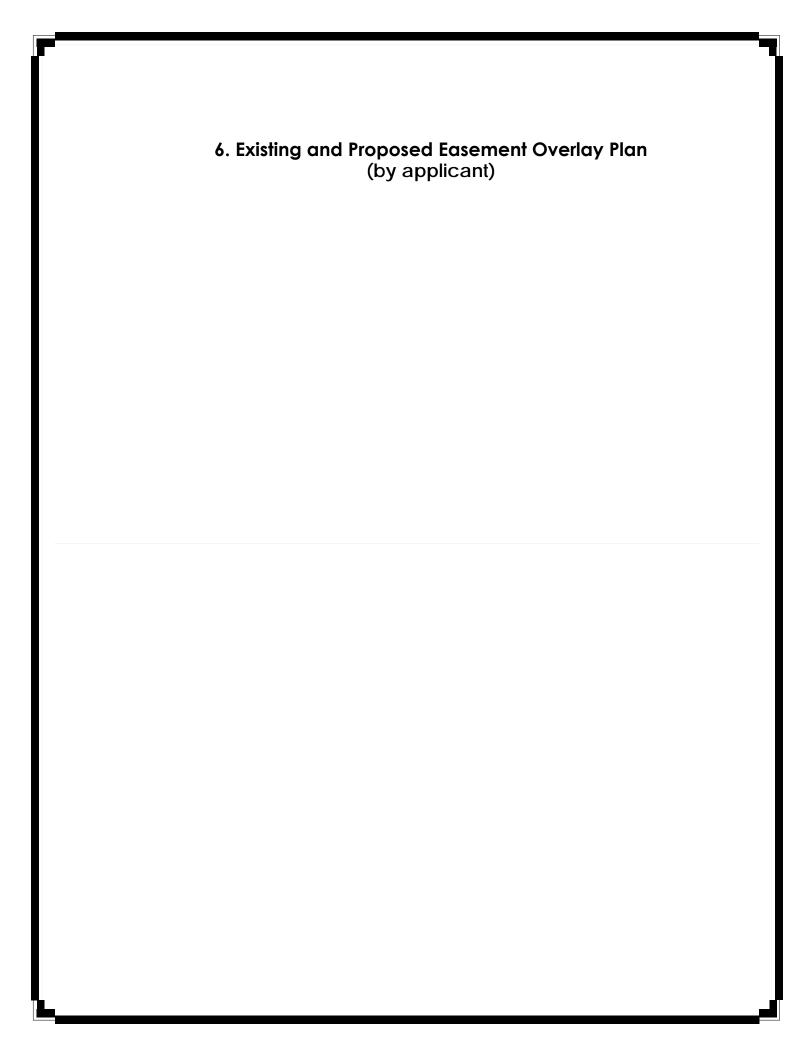
12-441

DRAWN

P.E.

DESIGNED

APPROVED




dineering & Associates, LC Consulting Civil Engineers "Engineering A Better Michigan"

EXISTING AND PROPOSED EASEMENT OVERLAY PLAN TAFT KNOLLS III SITE CONDO TAFT ROAD, CITY OF NOVI, MICHIGAN

ISSUE DATES EXHIBIT 7/19/2017

DRAWN MCS
DESIGNED MCS
APPROVED MCP
P.E. JOB No. 16-472
SCALE AS SHOWN
S7
SITE PLAN





PLAN REVIEW CENTER REPORT

August 10, 2017

Planning Review

Taft Knolls III JSP 16-67

Petitioner

25150 Taft Road, LLC

Review Type

Revised Preliminary Site Plan with Open Conservation Easement

Property Characteristics

Toperty Characteristics					
Section	22	22			
Site Location	north of 10	Mile Road and east of Taft Road			
Site School District	Novi Comr	munity School District			
Site Zoning	R-4, One-Fo	amily Residential			
Adjoining Zoning	North R-4, One-Family Residential				
	East R-4, One-Family Residential				
	West RA, One-Family Residential				
	South	South R-4, One-Family Residential			
Current Site Use	Vacant				
	North	North Single-Family Residential			
Adicining Hoos	East	Single-Family Residential			
Adjoining Uses West		School			
	South	South Single-Family Residential			
Site Size	9.6 acres				
Plan Date	June 22, 20	17			

Project Summary

The subject property is located on the east side of Taft Road north of 10 Mile Road in Section 22 of the City of Novi. The property totals 9.6 acres. The current zoning of the property is R-4, One-Family Residential. The applicant has proposed a 15 unit single-family residential development (Site Condominium) utilizing the Open Space Preservation Option.

The Open Space Preservation Option is intended "...to encourage the long-term preservation of open space and natural features and the provision of recreation and open space areas." The site meets the general eligibility requirements outlined in the ordinance detailing the Open Space Preservation Option. The site also has a substantial amount of both regulated wetlands and woodlands.

Previous Planning Commission Actions

The Planning Commission held a public hearing on June 14, 2017, but postponed the consideration for a later date based on the following motion:

In the matter of Taft Knolls III JSP16-67, motion to postpone the consideration of the Preliminary Site Plan with open Space Preservation Option, Site Condominium, Wetland Permit, Woodland Permit, and Stormwater Management Plan to another Planning Commission meeting, to be determined by staff, to evaluate the impacts of recently identified pre-existing easements on the site.

The applicant was asked to review the easements and make any adjustments required as a result of their limitations.

Recommendation

Approval of the **Preliminary Site Plan with Open Space Conservation**, **Site Condominium is recommended**. The plan mostly conforms to the requirements of the Zoning Ordinance, with a few deviations listed in this and other review letters. **Planning Commission's approval for Preliminary Site Plan with Open Space Conservation**, **Site Condominium and Storm Water Management Plan is required**.

Ordinance Requirements

This project was reviewed for conformance with the Zoning Ordinance with respect to Article 3 (Zoning Districts), Article 4 (Use Standards), Article 5 (Site Standards), and any other applicable provisions of the Zoning Ordinance. **Deviations from the Zoning Ordinance are listed below**.

<u>Please see the attached chart for information pertaining to ordinance requirements.</u> Items in **bold** below must be addressed and incorporated as part of the Final Site Plan submittal:

- 1. Open Space Preservation Option: The applicant is utilizing the Open Space Preservation Option which allows an applicant to develop the allowed number of units on a property on a portion of the site in exchange for the preservation of natural features and open space. The applicant has provided the required parallel plan showing the number of units that could be developed on the site. In order to qualify for the option, the applicant must save a minimum of 10% of the site as permanent open space. The applicant has proposed 54% open space in this case. The applicant has shared an Open Space exhibit via e-mail. Please include the plan in the Final Site Plan in 24" x 36" size.
- 2. Existing Easements: The subject property is subject to two existing easements. The first is a preservation easement (1.52 acres) recorded on January 8, 1987, which was donated as a gift to the City of Novi by the then current owner, and is intended to preserve the floodplain and wetland area in the western part of the subject property. A twelve foot wide strip of land was excluded from the easement to allow for driveway access from Taft Road to the existing home. The second is a drainage easement (1.53 acres) recorded December 16, 1993, which was offered by the then current owner to the City of Novi to construct, operate, maintain and repair a storm drainage system on the eastern side of the property. The feasibility of both the bonafide plan and the proposed Open Space Preservation plan will be dependent on Council's inclination to modify the easements. Staff shared a memo with the City Council explaining the issues with the existing easements. Staff has not received any comment regarding the issues raised, and has reviewed the revised plans based on the assumption that Council will be willing to consider modification of the existing easements, following Planning Commission's review of the plan. Staff's current recommendation for Planning Commission's approval is contingent on Council's approval to modification to the easements.

The existing drainage easement is 1.53 acres and preservation easement is 1.51 acres. The applicant is now proposing to dedicate a total of 5.2 acres (total site area of 9.6 acres) of land into open space preservation easement if the land is approved to be developed as proposed. In other words, if the submitted plan is approved, with the proposed easement, the applicant is proposing to dedicate an additional 2.16 acres to the City to be preserved.

3. <u>Bonafide plan:</u> A parallel plan is required, which identifies how the property will be developed under conventional developmental standards. A bonafide plan is included in the plan which indicates 16 lots that can be developed under conventional development standards. The plan included additional details such as setbacks, frontage, conceptual storm water management and wetland fills. The bonafide plan provided proposes 16 lots. Lot 10 on the bonafide plan does not conform to the Ordinance requirements and cannot be calculated towards the maximum

number of lots. The proposed road in the plan proposes the least possible impacts to the wetlands. Staff determined that a maximum of 15 lots can be proposed using Open Space Preservation Option.

- 4. Non-Access Greenbelt: A 40 ft. non-access greenbelt is required adjacent to Taft Road. It does not appear there would be any conflicts with the current layout. Please show and label the non-access greenbelt on the plans.
- 5. <u>Sidewalk Variance</u>: The applicant has requested a variance to allow absence of sidewalk for a small stretch (260 ft) on northern side of Danyas way Taft Road entrance due to conflict with existing wetlands. Staff reviewed the request and notes that there is not enough justification provided for the request. The sidewalk does not add much additional fill to wetlands beyond what is going on with the development already. The amount of wetland fill is not significant to waive the requirement. In addition, staff suggests considering a boulder wall or other measures to design it in a way to minimize wetland fill.
- 6. Residential Development Entrance Lighting: A residential development entrance light must be provided at the entrances to the development off of Dixon Road. The applicant should contact the Engineering Division at 248-735-5695 to begin the process of working with the City and DTE on the installation of the entrance light. The applicant indicated their intent to work with Engineering at the time of Final site plan
- 7. Signage: Exterior Signage is not regulated by the Planning Division or Planning Commission.
 - o Sign permit applications that relate to construction of a new building or an addition to an existing building may submitted, reviewed, and approved as part of a site plan application. Proposed signs shall be shown on the preliminary site plan.
 - o Alternatively, an applicant may choose to submit a sign application to the Building Official for administrative review. Following preliminary site plan approval, any application to amend a sign permit or for a new or additional sign shall be submitted to the Building Official. Please contact the Ordinance Division 248.735.5678 for information regarding sign permits.

The applicant indicated to meet the requirements at the time of Final site plan submittal and is not planning on requesting any variances.

8. Open Space Preservation Easement: All open space ownership and maintenance agreements shall be reviewed and approved as to form and content by City legal counsel prior to acceptance by the approving body. The applicant has provided a draft easement exhibit and is working with the attorney on the easement language.

Other Reviews

The current revisions include changes that pertain to easement boundary modification and the bonafide plan. All other reviews

- a. <u>Engineering Review (05-31-17)</u>: DCS variances may be required for this site plan which would require additional information prior to Planning Commission meeting. Additional comments to be addressed with Final Site Plan. Engineering recommends approval.
- b. <u>Landscape Review(05-044-17):</u> Landscape review has identified waivers that may be required. Refer to review letter for more comments. Landscape recommends approval.
- a. <u>Wetlands Review (05-08-17):</u> A City of Novi Wetland Permit and Buffer Authorization are required for the proposed impacts to wetlands and regulated wetland setbacks. Additional comments to be addressed with Final Site Plan. Wetlands recommend approval.
- b. <u>Woodlands Review (05-04-17):</u> A City of Novi Woodland permit is required for the proposed impacts to regulated woodlands. Additional comments to be addressed with Final Site Plan. Woodlands recommend approval.

- c. <u>Traffic Review (05-26-17):</u> Additional comments to be addressed with Final Site Plan. Traffic recommends approval.
- d. Traffic Study Review: none required
- e. Facade Review: Not Applicable for single family homes at the time of site plan review
- f. Fire Review (04-24-17): Fire recommends approval.

NEXT STEP: Planning Commission Meeting

This Site Plan is scheduled to go before Planning Commission for consideration on August 23, 2017. Please provide the following no later than 9:00am, August 17, 2017 if you wish to keep the schedule.

- 1. Site plan submittal (dated 06-22-17) in PDF format.
- 2. A response letter addressing ALL the comments from ALL the review letters and a request for waivers as you see fit.
- 3. A color rendering of the Site Plan, if any.

Final Site Plan Submittal

After receiving the Preliminary Site Plan approval, please submit the following for Final site plan review and approval

- 1. Six copies of Final Site Plan addressing all comments from Preliminary review
- 2. Response letter addressing all comments and refer to sheet numbers where the change is reflected.
- 3. Final Site Plan Application
- 4. Final Site Plan Checklist
- 5. Engineering Estimate
- 6. Landscape Estimate
- 7. Other Agency Checklist
- 8. <u>Hazardous Materials Packet</u> (Non-residential developments)
- 9. Non-Domestic User Survey (Non-residential developments)
- 10. Legal Documents as required per the attached Planning and Engineering Legal Transmittals

Electronic Stamping Set Submittal and Response Letter

After receiving Final Site Plan approval, please submit the following for Electronic stamping set approval:

- 1. Plans addressing the comments in all of the staff and consultant review letters in PDF format.
- 2. Response letter addressing all comments in ALL letters and ALL charts and refer to sheet numbers where the change is reflected.

Stamping Set Approval

Stamping sets are still required for this project. After having received all of the review letters from City staff the applicant should make the appropriate changes on the plans and submit 10 size 24" x 36" copies with original signature and original seals, to the Community Development Department for final Stamping Set approval. Plans addressing the comments in all of the staff and consultant review letters should be submitted electronically for informal review and approval prior to printing Stamping Sets.

Site Addressing

New addresses will be required for the proposed lots. The applicant should contact the Building Division for an address prior to applying for a building permit. Building permit applications cannot be processed without a correct address. The address application can be found by clicking on this <u>link.</u>

Please contact the Ordinance Division 248.735.5678 in the Community Development Department with any specific questions regarding addressing of sites.

Street and Project Name

This project does not require approval from the Street and Project Naming Committee. If required, please contact Community Development Department at 248-347-0475 for additional information. The address application can be found by clicking on this <u>link</u>.

Pre-Construction Meeting

A Pre-Construction meeting is required for this project. Prior to the start of any work on the site, Pre-Construction (Pre-Con) meetings must be held with the applicant's contractor and the City's consulting engineer. Pre-Con meetings are generally held after Stamping Sets have been issued and prior to the start of any work on the site. There are a variety of requirements, fees and permits that must be issued before a Pre-Con can be scheduled. If you have questions regarding the checklist or the Pre-Con itself, please contact Sarah Marchioni [248.347.0430 or smarchioni@cityofnovi.org] in the Community Development Department.

Chapter 26.5

Chapter 26.5 of the City of Novi Code of Ordinances generally requires all projects be completed within two years of the issuance of any starting permit. Please contact Sarah Marchioni at 248-347-0430 for additional information on starting permits. The applicant should review and be aware of the requirements of Chapter 26.5 before starting construction.

If the applicant has any questions concerning the above review or the process in general, do not hesitate to contact me at 248.735.5607 or skomaragiri@cityofnovi.org.

Sri Ravali Komaragiri – Planner



PLANNING REVIEW CHART:

Request: R-4 One Family Residential with Open Space Preservation Option

Review Date: August 10, 2017
Review Type: Preliminary Site Plan
Project Name: JSP16-67 Taft Knolls III

Plan Date: June 22, 2017

Prepared by: Sri Komaragiri, Planner

Contact: E-mail: skomaragiri@cityofnovi.org; Phone: (248) 735-5607

Items in **Bold** need to be addressed by the applicant and/or the Planning Commission before approval of the Preliminary Site Plan. <u>Underlined</u> items need to be addressed on the Final Site Plan.

Item	Required Code	Proposed	Meets Code	Comments
Zoning and Use Re	quirements			
Master Plan (adopted August 25, 2010)	Single Family, with master planned 1.65 maximum dwelling units per acre.	15 Unit single family residential development with 2.08 DUA (net site area: 7.19 Ac)	Yes	While the proposed density if slightly above what is master planned, it is well within the density permitted by zoning
Zoning (Effective December 25, 2013)	R-4:One-Family Residential	R-4: One-Family Residential Site Condominium with Open Space preservation Option	Yes	This would require a Planning Commission approval following a 15- day public hearing
Uses Permitted (Sec.3.1.6)	Single Family Dwellings	Single Family Dwellings	Yes	
Phasing		Phasing is not proposed	Yes	
Open Space Prese	rvation Option (Sec. 3.30)			
Intent (Sec. 3.30.1)	To encourage long- term preservation of open space and natural features and provision of recreation and open space areas	Total site area: 9.6 Ac Total ROW: 1.4 Ac Total Lots: 2.94 Ac Total Wetlands: 2.32 Ac Total Developed: 4.34 Ac (46 %) Total area preserved: 5.26 Ac (54%)	Yes	Recreation Open space is not proposed
Eligibility Requirements (Sec. 3.30.2)	Shall be zoned RA to R-4 if served by municipal sewer If not, shall be zoned RA to R-2	Has City water and sewer; Zoned: R-4	Yes	
Density Maximum developable land (Sec. 3.30.3.A & Sec. 3.30.3.B)	No more than 80% of the land can be developed using this options A special land use permit is required for more than 80%	Only 70 percent of land is proposed to be developed. Maximum number of units that can be developed with typical development: 15(according to	Yes	

Item	Required Code	Proposed	Meets Code	Comments
	Other conditions apply	bonafide plan)		
Permitted Density and Bonafide Plan (Sec. 3.30.3.C)	A parallel plan shall identify how the property will be developed under conventional developmental standards	A bonafide plan is included in the plan which indicates 16 lots that can be developed under conventional development standards. The plan included additional details such as setbacks, frontage, conceptual storm water management and wetland fills	Yes	The bonafide plan appears to conform to minimum requirements for lot sizes, frontage and setback. It would require wetland and woodland permit, which would be typically required for any plan. The plan indicates 16 lots. Lot 10 has existing easements and wetland and would not be approved. Staff determined that a maximum of 15 lots can be developed for the subject property.
Design Requirements: Permanent Open Space (Sec. 3.30.4.A) Qualifying Open Space (Sec. 3.30.4.B)	10% of gross site area shall be preserved as permanent open space or for recreational purposes Steep slopes Wetlands Wetland Setback Areas Floodplains Natural watercourses Woodlands Scenic views Agricultural or equestrian components Recreational facilities as listed in Sec 3.30.4.8	Undisturbed Open Space: 1.8 Acres Undisturbed wetlands: 2.29 Acres Disturbed Open Space: 1.15 Acres Total area under Conservation easement: 5.18 Acres	Yes	Please include both Open space exhibits shared via e-mail as part of Final Site Plan submittal
Allowable lot area reductions (Sec. 3.30.4.C)	Equal to the percentage of qualifying open space permanently preserved, up to the limits listed in the chart For R-4 10,000 reduced to a minimum of 8,000	8,000 SF minimum (20% reduction)	Yes	Bonafide plan allows for the requested reduction
Allowable side yard setback reductions (Sec. 3.30.4.C)	Equal to one-half of the percentage of qualifying open space permanently preserved, up to the limits listed in the chart For 70 or greater, but less than 90, 10 ft side	10 ft. minimum, 20 ft. aggregate	Yes	Bonafide plan allows for the requested reduction

Item	Required Code	Proposed	Meets Code	Comments
	yard minimum, with 20 feet aggregate on two sides			
Additional Modifications (Sec. 3.30.4.C)	Additional modifications to lot and width may be permitted by the approving body to comply with the intent of Sec. 3.30	Current site plan is requesting a reduction of lot width from 80 ft. to 70 ft.	Yes	
Accessibility to Open Space (Sec. 3.30.4.D)	It must be accessible to all lots in the development	Open space accessible to all lots via the internal sidewalk system	Yes	
Connected with other Open Space (Sec. 3.30.4.E)	It shall be connected with adjacent open space, public land, and existing or planned pedestrian/bicycle paths, where feasible, as determined by the approving body.	Internal sidewalks are connected to public sidewalks	Yes?	
Open Space Preservation Option (Sec. 3.30.4.F)	Approval of this option does not constitute zoning change	The plans are in compliance with Sec. 3.30 and other applicable regulations except for Sec. 3.30.3.A & Sec. 3.30.3.B	Yes	
Restrictions (Sec. 3.30.4.G)	 No multi-family units No effect on welfare of person or property No unreasonable burden on public facilities No unreasonable burden on surrounding properties 	No multi-family units are proposed	Yes	
Qualifying Permanent Open Space Maintenance (Sec. 3.30.5.A)	- Conservation easement required for all open space areas except developed recreation areas Developed recreation areas shall be preserved via a restrictive covenant or other legal means	An Open space exhibit was provided which indicates 5.18 Acres of disturbed and undisturbed Open Space proposed under Conservation easement	No	A conservation easement is required for review and approval along with Final Site Plan submittal Applicant must provide a conservation easement for undeveloped woodland and wetland areas Applicant must preserve any developed recreation areas
Donation of land to the City	City Council shall approve any donations	No donation of land is begin proposed	NA	

Item	Required Code	Proposed	Meets Code	Comments
(Sec. 3.30.5.C)	to the City following a public hearing			
Resource Inventory (Sec. 3.30.6.B)	 1) All floodplains, wetlands, and water bodies; (2) A woodlands analysis identifying all regulated woodlands; (3) All wildlife habitat areas, per the City's Wildlife Habitat Master Plan. (4) An analysis of onsite soils and topography to identify limitations to development; and (5) An analysis of the contextual features of the site, such as scenic views, historic structures, patterns of original farm fields, fences or stone walls, recreational uses and the like 	A topographic survey has been provided which indicates all the wetlands, woodlands and soils information	Yes?	
Maximum	The approving body shall determine that the proposed plan satisfies the intent A public hearing will be held A special land use is required if development is proposed more than 80% of the site, as could be developed using standard development sity and area limitations (Section 1).		Yes	Public hearing was held on June 14, 2017
Dwelling Unit Density (Sec. 3.1.6)	3.3 DUA	2.08 DUA	-	
Minimum Lot Area (Sec 3.1.5)	10,000 square feet	8,000 sq. ft. minimum Open Space Preservation Option	Yes	Open Space Preservation Option

Item	Required Code	Proposed	Meets Code	Comments
Minimum Lot Width (Sec 3.1.5)	80 ft.	70 ft. minimum Open Space Preservation Option	Yes	
Building Setbacks	(Sec 3.1.5)			
Front	30 ft.	30 ft.	Yes	
Side	10 ft. one side 25 ft. total two sides	10 ft. one side 20 ft. total two sides	Yes	Open Space Preservation Option
Rear	35 ft.	35 ft.	Yes	
Maximum % of Lot Area Covered (Sec 3.1.5)	25% (By All Buildings)	Unknown	Yes	Provide the maximum lot area covered by all buildings
Minimum Floor Area (Sec 3.1.5)	1,000 Sq.ft.	Information not provided	N/A	Individual buildings are reviewed as part of the
Building Height (Sec 3.1.5)	35 ft. or 2.5 stories whichever is less	Information not provided	N/A	building permit application
Frontage on a Public Street. (Sec. 5.12)	No lot or parcel of land shall be used for any purpose permitted by this Ordinance unless said lot or parcel shall front directly upon a public street, unless otherwise provided for in this Ordinance.	All units front on a proposed public road (Danyas Way) within the proposed condominium, with access to Taft Road	Yes	
Note to District Star	ndards (Sec 3.6)			
Area Requirements (Sec 3.6A & Sec. 2.2)	 Lot width shall be measured between two lines where a front setback line intersects with side setback lines. Distance between side lot lines cannot be less than 90% between the front setback line and the main building. 	Complies	Yes	
Additional Setbacks (Sec 3.6B)	NA	Single family development and no off-street parking	NA	
Exterior Side yard abutting Streets(Sec 3.6C)	NA	Side yards abutting residential districts	NA	
Wetland/Water-	25ft. from boundary of	25ft. wetland buffer	Yes?	Refer to wetlands review
course Setback (Sec 3.6M)	a wetland and 25ft. from the ordinary high water mark of a watercourse.	indicated. Lots 3 through 7 have wetland buffers in the rear yards		for additional comments. Clarify the means of wetland buffer protection

Item	Required Code	Proposed	Meets Code	Comments
Subdivision Ordina	nce			
Blocks (Subdivision Ordinance: Sec. 4.01)	 Maximum length for all blocks shall not exceed 1,400 ft. Widths of blocks shall be determined by the conditions of the layout. 	Layout appears to be in conformance	Yes	
Lots: Sizes and Sha	pes (Subdivision Ordinance	e: Sec. 4.02A)		
Lot Depth Abutting a Secondary Thoroughfare (Subdivision Ordinance: Sec. 4.02.A5)	Lots abutting a major or secondary thoroughfare must have a depth of at least 140'	None of the lots are abutting major or secondary thoroughfare	NA	
Depth to Width Ratio (Subdivision Ordinance: Sec. 4.02.A6)	Single Family lots shall not exceed a 3:1 depth to width ratio	Appear to comply	Yes	
Arrangement (Subdivision Ordinance: Sec. 4.02.B)	 Every lot shall front or abut on a street. Side lot lines shall be at right angles or radial to the street lines, or as nearly as possible thereto. 	 All lots front on proposed street Al lots conform to shape requirement 	Yes	
Streets (Subdivision Ordinance: Sec. 4.04)	Extend streets to boundary to provide access intervals not to exceed 1,300 ft. unless one of the following exists: - practical difficulties because of topographic conditions or natural features - Would create undesirable traffic patterns	Stub streets are not proposed at 1300 feet interval along property line	No	Refer to Engineering review letter for more details. This is a deviation that can be approved administratively
Topographic Cond	litions (Subdivision Ordina)	nce Sec 4.03)		
A. Flood plain	Compliance with applicable state laws and City Code Areas in a floodplain cannot be platted	A 0.2% Chance Flood Zone X is located on the southeast corner of the parcel, however lots do not extend into floodplain	NAŞ	Work with the Building Official at 248-347-0417 or to obtain any required permits


Item	Required Code	Proposed	Meets Code	Comments
B. Trees and Landscaping	Compliance with Chapter 37 and Article 5 of City Zoning Code	Landscape Plan is provided	Yes	Refer to Landscape review letter for further details
C. Natural Features	To be preserved Lots cannot extend into a wetland or watercourse	The site has wetlands	Yes	Refer to Wetland review letter for more comments
D. Man-made Features	To be built according to City standards	None Proposed	NA	
E. Open Space Areas	Any Open Space Area shall meet the following: - Require performance guarantee - Shall be brought to a suitable grade - Compliance with zoning ordinance - Except for wooded areas, all ground area should be top dressed with a minimum of 25% of red fescue and a maximum of 20% perennial rye.	The open space that is provided will need to meet these standards.	Yes	
F. Non-Access Greenbelt Easements	For lots abutting major thoroughfares - Shall be 15 feet wide - Shall be 20 feet wide where power lines exist	Non-access greenbelt is not shown	No	Landscape Subdivision code requires a 40 ft. non-access greenbelt easement. Show the required 40' non-access greenbelt easement on the plans
G. Zoning Boundary Screening	A non-residential development abutting a residential development would need screening	Subject property is not abutting any non-residential development	NA	
Sidewalks Require			_	
Non-Motorized Plan	A six foot wide is required along Taft Road	Six foot wide sidewalk is proposed along Taft Road	Yes	
Sidewalks (Subdivision Ordinance: Sec. 4.05)	Sidewalks are required on both sides of proposed drives	Five foot Sidewalks are proposed on either side of the proposed public drive within the development, except along the extent of wetland near the entrance	No	A DCS variance to be approved by Council may be required. Please refer to Engineering review for more details.

Item	Required Code	Proposed	Meets Code	Comments
Other Requiremen	ts		•	
Design and Construction Standards Manual	Land description, Sidwell number (metes and bounds for acreage parcel, lot number(s), Liber, and page for subdivisions).	Not provided	No	Include an additional sheet with existing conditions/survey with all required information
General layout and dimension of proposed physical improvements	Location of all existing and proposed buildings, proposed building heights, building layouts, (floor area in square feet), location of proposed parking and parking layout, streets and drives, and indicate square footage of pavement area (indicate public or private).	Some provided	No	Refer to all review letters for additional information requested
Residential Entryway Lighting	A residential development entrance light must be provided at the entrances to the development off of Dixon Road	None indicated	No	The residential light may have conflicts with corner clearance or required landscape trees and existing wetlands and buffer. Indicate the location of monument sign on the plans to determine if any variances would be required. Work with Engineering on entryway lighting
Development and Street Names	Development and street names must be approved by the Street Naming Committee before Preliminary Site Plan approval	Taft Knolls is the name of the existing development and Danyas way is an existing public street	NA	
Economic Impact Information	 Total cost of the proposed building & site improvements Home size & expected sales price of new homes 			
Legal Requirement	ts			
Property Split or Combination	Property combination or split shall be reviewed and approved by the	Not applicable	NA	

Item	Required Code	Proposed	Meets Code	Comments
	Community Development Department.			
Development/ Business Sign	Sign permit applications that relate to construction of a new building or an addition to an existing building may submitted, reviewed, and approved as part of a site plan application. Refer to Planning review for more details	Signage is not indicated	Yes/ No	The entryway sign may have conflicts with corner clearance or required landscape trees and existing wetlands and buffer. Indicate the location of monument sign on the plans to determine if any variances would be required. For sign permit information contact Ordinance at 248-735-5678
Master Deed	A draft master deed is required at the time of electronic stamping sets	Not required at this time	Yes/N o	Please submit a draft Master Deed including buffers and other easement at the time of electronic stamping sets
Conservation Easements	The Applicant shall provide preservation/conservation on easements for any areas of remaining wetlands and woodland.	Wetland and Woodland Conservation easements can be integrated with Open Space Conservation easement		Refer to woodlands review letter for more details. Applicant is required to submit the drafts prior to stamping sets approval

NOTES:

- 1. This table is a working summary chart and not intended to substitute for any Ordinance or City of Novi requirements or standards.
- 2. The section of the applicable ordinance or standard is indicated in parenthesis. Please refer to those sections in Article 3, 4 and 5 of the zoning ordinance for further details.
- 3. Please include a written response to any points requiring clarification or for any corresponding site plan modifications to the City of Novi Planning Department with future submittals.





PLAN REVIEW CENTER REPORT

May 31, 2017

Engineering Review

Taft Knolls III JSP16-0067

Applicant

25150 Taft Road, LLC

Review Type

Engineering Review of Preliminary Site Plan

Property Characteristics

Site Location: East of Taft Road and South of 11 Mile Road

Site Size: 9.6 acres

Plan Date: Revised 03/30/17

Design Engineer: Powell Engineering & Associates, LLC

Project Summary

- Construction of 15-unit Site Condominium
- Water service would be provided by the 8-inch water main extension from the existing 12-inch water main along the east side of Taft Road and connecting to the existing 8-inch water main stub at the south end of existing Danyas Way.
- Sanitary sewer would be provided from the existing sanitary sewer stubs one at the south end of existing Danyas Way and the other from the existing manhole between existing Lots 7 and 8 to the north.
- Storm sewer would be collected and directed to two (2) separate proposed detention basins.

Recommendation

Approval of the Preliminary Site Plan and Preliminary Storm Water Management Plan is recommended.

Comments:

The Preliminary Site Plan meets the general requirements of the design and construction standards as set forth in Chapter 11 of the City of Novi Codified Ordinance, the Storm Water Management Ordinance and the Engineering Design Manual with the following items to be addressed at the time of Final Site Plan submittal (further engineering detail will be required at the time of the final site plan submittal):

Additional Comments (to be addressed upon Final Site Plan submittal):

General

- 1. The City standard detail sheets are not required for the Final Site Plan submittal. They will be required with the Stamping Set submittal. They can be found on the City website (www.cityofnovi.org/DesignManual).
- 2. Consider having separate sheets for storm sewer & grading plan, water main & sanitary sewer plan, and paving plan.

Water Main

- 3. Sheet \$1: The proposed 10 ft. wide water main easement is indicated to be approximately 6 feet onto the proposed public right-of-way. Easement is not necessary if the utility, private or public, is located within the public right-of-way. Also, it does not appear that the shown easement is necessary provided that the water main maintains adequate distance from the right-of-way line. Provide dimension for the water main distance from said line.
- 4. Provide three (3) signed and sealed sets of revised utility plans along with the MDEQ permit application (1/07 rev.) for water main construction. The Streamlined Water Main Permit Checklist should be submitted to the Engineering Division for review, assuming no further design changes are anticipated. Utility plan sets shall include only the cover sheet, any applicable utility sheets and the standard detail sheets.

Sanitary Sewer

- 5. Per previous comment, hanging plumbing for sanitary sewer is discouraged. If low pressure pumped leads are considered to service houses with shallow sewer leads, the said leads would require review and approval from the city's Water and Sewer Department.
- 6. Provide seven (7) signed sealed sets of revised utility plans along with the MDEQ permit application (04/14 rev.) for sanitary sewer construction and the Streamlined Sanitary Sewer Permit Certification Checklist should be submitted to the Engineering Division for review, assuming no further design changes are anticipated. Utility plan sets shall include only the cover sheet, any applicable utility sheets and the standard detail sheets. Also, the MDEQ can be contacted for an expedited review by their office.

Storm Sewer

7. It appears that storm sewer layout can be revised on the south side of proposed street such that storm run between Units 9 and 10 can be relocated to between Units 13 and 14 saving/minimizing depth for the whole storm run on the south side of units.

Storm Water Management Plan

8. The Storm Water Management Plan for this development shall be designed in accordance with the Storm Water Ordinance and Chapter 5 of the new Engineering Design Manual.

- 9. Per previous comment on pre-application submittal review, add c-factors and imperviousness of the existing and proposed conditions in "Wetland Areas Before and After Construction" table.
- 10. Per previous comment on pre-application submittal review, a 25-foot vegetated buffer must be provided around the perimeter of each storm water basin. This buffer cannot encroach onto the adjacent units and or parcel. The alternative would be to obtain easements to preserve and maintain any offsite vegetated buffer. The developer is seeking variance for the remainder of the 25' landscaped buffer encroaching onto the adjacent property to the south.

Paving & Grading

- 11. As noted on Sheet S2, "proposed retaining required if walk to be concrete."

 The retaining wall design, detail and specifications must be included in the final engineering plan submittal. This can be addressed in the final engineering plan submittal review. A permit is required from the Building Department.
- 12. Per previous comment on pre-application submittal review (Sheet S3), shown "standard road cross" must include the cross-section for the whole 60 ft. right-of-way, i.e., show proposed sidewalks, area between sidewalk and road, etc. Also, the noted 1 ½" HMA <u>SE1</u> should be written as 1 ½" HMA <u>5E1</u>.
- 13. Call out the relocation of the existing pole from the proposed street location
- 14. Mitigate the finish grade differences between Unit 1 and the adjacent existing lot to the north and between Unit 15 and its adjacent existing lot to the north.
- 15. Per previous comment, the proposed sidewalk must not cut through the proposed street. Also, provide ADA-compliant ramp on both sides of proposed street.
- 16. Per previous comment, provide sidewalk along the north side of Danyas Way between Unit 8 and Taft Road. The developer is seeking a variance from this requirement due to the impact on wetlands. The variance applicant must complete the Request for Variance form available on the City website http://www.cityofnovi.org/Reference/Forms/Eng-DesignAndConstructionVariance.aspx) and submit said form to the Community Development. The variance request must include justification and include some description of the extent of the wetland impact. The staff would like more information on this matter to determine whether the variance is to be supported or denied.
- 17. The proposed street layout should extend to the boundary of the proposed development site to provide access to adjoining property. City Council approval is required for the stub street requirement waiver.

Flood Plain

18. A small area of Zone X is indicated on the southeast corner of the project site as shown on the Topographic Survey sheet.

Soil Erosion and Sediment Control

19. A SESC permit is required. A full review has not been done at this time. The review checklist detailing all SESC requirements is attached to this letter. An informal review will be complete with the Final Site Plan if SESC plans are included in the submittal.

Off-Site Easements

20. Any off-site utility easements anticipated must be executed prior to final approval of the plans. If you have not done so already, drafts of the easements and a recent title search shall be submitted to the Community Development Department as soon as possible for review, and shall be approved by the Engineering Division and the City Attorney prior to executing the easements. The portion of the required 25' detention basin landscape area encroaches onto the abutting parcel to the south and requires an offsite easement for this encroachment portion. The developer is seeking a variance for this landscape area requiring off-site easement on the abutting parcel. The variance applicant must complete the Request for Variance form available on the City website (http://www.citvofnovi.org/Reference/Forms/Eng-DesignAndConstructionVariance.aspx) and submit said form to the Community Development.

The following must be submitted at the time of Final Site Plan submittal:

- 21. A letter from either the applicant or the applicant's engineer <u>must</u> be submitted with the Final Site Plan highlighting the changes made to the plans addressing each of the comments listed above <u>and indicating the revised</u> sheets involved
- An itemized construction cost estimate must be submitted to the Community Development Department at the time of Final Site Plan submittal for the determination of plan review and construction inspection fees. This estimate should only include the civil site work and not any costs associated with construction of the building or any demolition work. *The cost estimate must be itemized* for each utility (water, sanitary, storm sewer), on-site paving, right-of-way paving (including proposed right-of-way), grading, and the storm water basin (basin construction, control structure, pretreatment structure and restoration).
- 23. Draft copies of any off-site utility easements, a recent title search, and legal escrow funds must be submitted to the Community Development Department for review and approved by the Engineering Division and the City Attorney prior to getting executed.
- 24. All request for variances from the City of Novi Design and Construction Standards must be approved by the City Council.

The following must be submitted at the time of Stamping Set submittal:

25. A draft copy of the maintenance agreement for the storm water facilities, as outlined in the Storm Water Management Ordinance, must be submitted to the Community Development Department with the Final Site Plan. Once the form of the agreement is approved, this agreement must be approved by

- City Council and shall be recorded in the office of the Oakland County Register of Deeds.
- 26. A draft copy of the conservation easement must be submitted to the Community Development Department.
- 27. A draft copy of the easement for the water main to be constructed on the site must be submitted to the Community Development Department.
- 28. A draft copy of the 20-foot wide easement for the sanitary sewer to be constructed on the site must be submitted to the Community Development Department.
- 29. A 20-foot wide easement where storm sewer or surface drainage crosses lot boundaries must be shown on the Exhibit B drawings of the Master Deed.
- 30. Executed copies of any required <u>off-site</u> utility easements must be submitted to the Community Development Department.

The following must be addressed prior to construction:

- 31. A pre-construction meeting shall be required prior to the commencement of any site work. Please contact Sarah Marchioni in the Community Development Department to setup a meeting (248-347-0430).
- 32. A City of Novi Grading Permit will be required prior to any grading on the site. This permit will be issued at the pre-construction meeting.
- 33. A Soil Erosion Control and Sedimentation Control (SESC) Permit must be obtained from the City of Novi. Contact Sarah Marchioni in the Community Development Department (248-347-0430) for forms and information.
- 34. An NPDES permit must be obtained from the MDEQ since the site is over 5 acres in size. The MDEQ requires an approved SESC plan to be submitted with the Notice of Coverage application.
- 35. A permit for work within the right-of-way of Taft Road must be obtained from the City of Novi. The application is available from the City Engineering Division and should be filed at the time of Final Site Plan submittal. Please contact the Engineering Division at 248-347-0454 for further information.
- 36. A permit for water main construction must be obtained from the MDEQ. This permit application must be submitted through the Water and Sewer Senior Manager after the water main plans have been approved.
- 37. A permit for sanitary sewer construction must be obtained from the MDEQ. This permit application must be submitted through the Water and Sewer Senior Manager after the sanitary sewer plans have been approved.
- 38. A permit for all work in state-regulated wetlands must be obtained from the MDEQ.
- 39. Construction Inspection Fees, to be determined once the construction cost estimate is submitted, must be paid prior to the pre-construction meeting.

- 40. A storm water performance guarantee, equal to 1.2 times the amount required to complete storm water management and facilities as specified in the Storm Water Management Ordinance, must be posted at the Treasurer's Office.
- 41. An incomplete site work performance guarantee, equal to 1.2 times the amount required to complete the site improvements (excluding the storm water detention facilities) as specified in the Performance Guarantee Ordinance, must be posted at the Treasurer's Office.
- 42. A street sign financial guarantee in an amount to be determined (\$400 per traffic control sign proposed) must be posted at the Treasurer's Office.
- Permits for the construction of each retaining wall must be obtained from the Community Development Department (248-347-0415).

To the extent this review letter addresses items and requirements that require the approval of or a permit from an agency or entity other than the City, this review shall not be considered an indication or statement that such approvals or permits will be issued.

Please contact Noel Y. Santos or David E. Richmond at (248) 844-5400 with any questions.


Moel Y. Santos, P.E.

cc: Darcy Rechtien, Engineering

Theresa Bridges, Engineering George Melistas, Engineering

Barb McBeth, Community Development

Tina Glenn, Treasurers Kristen Pace, Treasurers Ben Croy, Water and Sewer





PLAN REVIEW CENTER REPORT

May 4, 2017

Preliminary Site Plan - Landscaping

Taft Knolls III

Review TypeProject NumberPreliminary Site Plan Landscape ReviewJSP16-0067

Property Characteristics

• Site Location: East side of Taft, south of Taft Knolls II

• Site Zoning: R-4

Adjacent Zoning: North, East and South: R-4, West: R-A (Novi Woods School)

Plan Date: March 13, 2017

Recommendation:

This project is **recommended for approval** with the understanding that the items listed below and on the associated Landscape Chart will be addressed satisfactorily in the Final Site Plans.

Landscape Waivers Required:

- 1. Right-of-way greenbelt berm along entire frontage not provided due to presence of wetlands between the road and lots that are being preserved. Supported by staff
- 2. Five (5) Street trees not proposed due to lack of room between wetland and road. Supported by staff.

Ordinance Considerations

This project was reviewed for conformance with Chapter 37: Woodland Protection, Zoning Article 5.5 Landscape Standards, the Landscape Design Manual and any other applicable provisions of the Zoning Ordinance. Items in **bold** in this letter and on the associated landscape chart must be addressed and incorporated as part of the Preliminary Site Plan submittal. Please follow guidelines of the Zoning Ordinance and Landscape Design Guidelines. This review is a summary and not intended to substitute for any Ordinance.

EXISTING ELEMENTS

Existing Soils (Preliminary Site Plan checklist #10, #17)

Soil information is provided.

Existing and proposed overhead and underground utilities, including hydrants.(LDM 2.e.(4))

Provided. Trees have minimum 10 feet between them and utility structures.

Existing Trees and Tree Protection (Sec 37 Woodland Protection, Preliminary Site Plan checklist #17 and LDM 2.3 (2))

- 1. All existing trees, tree removals and trees to be saved are shown on plans.
- 2. Tree protection fencing and fencing details have been provided.

LANDSCAPING REQUIREMENTS

Adjacent to Public Rights-of-Way - Berm (Wall) & Buffer (Zoning Sec. 5.5.3.B.ii and iii)

1. Based on frontage, a 4 foot tall berm with a 4 foot wide crest is required across the entire 328lf frontage (less the road access). This berm is not provided due to the existing wetlands. A landscape waiver is requested, and is supported by staff.

2. Also based on the frontage, 5 large evergreen trees or deciduous canopy trees, and 8 subcanopy trees are required. All required trees are provided at the road entry.

Street Tree Requirements (Zoning Sec. 5.5.3.E.i.c and LDM 1.d.)

- 1. Based on the Taft Road frontage, 5 deciduous canopy trees are required between the sidewalk and the road. Since the wetland extends into the right-of-way, there is no room between the sidewalk and the road so a landscape waiver is requested to not provide the required trees. This waiver is supported by staff.
- 2. Based on the lot frontages, 33 street trees are required. A total of 44 street trees on the interior road are provided, including in front of the open space areas. The extra trees are counted toward the required woodland replacements.

Storm Basin Landscape (Zoning Sec 5.5.3.E.iv and LDM 1.d.(3)

- 1. The required number of large shrubs is provided around the detention pond.
- 2. Please replace Clethra alnifolia with a species that is native to Michigan.

<u>Transformer/Utility Box and Fire Hydrant Plantings (LDM 1.3 from 1-5, Zoning Sec 5.5.3.C.ii.d</u>

- 1. The required utility box screening and screening details have been provided.
- 2. Trees are located at least 10 feet from utility structures and a note on the plan stating the required spacing for use by contractors is provided.

OTHER REQUIREMENTS

Plant List, Notations and Details (LDM 2.h. and t.)

All have been provided satisfactorily.

Tree Credits (LDM 1.3.b.(1).d

Please do not take credit for preserving trees #125 or #126 since they are being removed, or for #163 or #163 since they are in the right-of-way.

Cost estimates for Proposed Landscaping (LDM 2.t.)

Cost estimates were provided.

<u>Irrigation (LDM 1.a.(1)(e) and 2.s)</u>

An irrigation plan for all landscaped areas is required as part of the Final Site Plans.

Proposed topography. 2' contour minimum (LDM 2.e.(1))

Provided.

Snow Deposit (LDM.2.q.)

Snow deposit areas have been noted on the plans.

Corner Clearance (Zoning Sec 5.9)

Required corner clearances are provided.

If the applicant has any questions concerning the above review or the process in general, please do not hesitate to contact me at 248.735.5621 or rmeader rmeader@cityofnovi.org.

The Meader

LANDSCAPE REVIEW SUMMARY CHART

Review Date: May 4, 2017

Project Name: JSP16 – 0067: TAFT KNOLLS III

Plan Date: March 13, 2017

Prepared by: Rick Meader, Landscape Architect E-mail: rmeader@cityofnovi.org;

Phone: (248) 735-5621

Items in **Bold** need to be addressed by the applicant before approval of the Preliminary Site Plan. <u>Underlined</u> items need to be addressed for Final Site Plan.

Item	Required	Proposed	Meets Code	Comments
Landscape Plan Requir	ements (LDM (2)			
Landscape Plan (Zoning Sec 5.5.2, LDM 2.e.)	 New commercial or residential developments Addition to existing building greater than 25% increase in overall footage or 400 SF whichever is less. 1"=20' minimum with proper North. Variations from this scale can be approved by LA Consistent with plans throughout set 	Yes	Yes	Overall plan 1"=50'
Project Information (LDM 2.d.)	Name and Address	Yes	Yes	
Owner/Developer Contact Information (LDM 2.a.)	Name, address and telephone number of the owner and developer or association	Yes	Yes	
Landscape Architect contact information (LDM 2.b.)	Name, Address and telephone number of RLA/LLA	Yes	Yes	
Sealed by LA. (LDM 2.g.)	Requires original signature	Yes	Yes	Need for Final Site Plan
Miss Dig Note (800) 482-7171 (LDM.3.a.(8))	Show on all plan sheets	Yes	Yes	
Zoning (LDM 2.f.)	Include all adjacent zoning	Site: R-4 North, East, South: R-4 West: R-A	Yes	
Survey information (LDM 2.c.)	Legal description or boundary line surveyExisting topography	Yes	Yes	Topographic survey has been provided.

Item	Required	Proposed	Meets Code	Comments
Existing plant material Existing woodlands or wetlands (LDM 2.e.(2))	Show location type and size. Label to be saved or removed.	Yes	Yes	 Please show all tree tag labels on L-2 in a legible weight. Please show tree fencing for #152 since it is being saved for credit.
Soil types (LDM.2.r.)	 As determined by Soils survey of Oakland county Show types, boundaries 	Yes	Yes	
Existing and proposed improvements (LDM 2.e.(4))	Existing and proposed buildings, easements, parking spaces, vehicular use areas, and R.O.W	Yes	Yes	
Existing and proposed utilities (LDM 2.e.(4))	Overhead and underground utilities, including hydrants	Yes	Yes	Existing and proposed utility lines, including overhead lines, are shown.
Proposed grading. 2' contour minimum (LDM 2.e.(1))	Provide proposed contours at 2' interval	Yes	Yes	Proposed spot elevations are shown on Sheets S2 and S3.
Snow deposit (LDM.2.q.)	Show snow deposit areas on plan	Yes	Yes	Note indicates snow will be deposited adjacent to drives and on curb lawn. This is acceptable.
LANDSCAPING REQUIRE	MENTS			
Parking Area Landscap	e Requirements LDM 1.c. &	Calculations (LDM 2.0	o.)	
General requirements (LDM 1.c)	Clear sight distance within parking islandsNo evergreen trees	NA		There are no parking areas on the plan.
Name, type and number of ground cover (LDM 1.c.(5))	As proposed on planting islands	NA		
General (Zoning Sec 5.5	5.3.C.ii)			
Parking lot Islands (a, b. i)	 A minimum of 300 SF to qualify 6" curbs Islands minimum width 10' BOC to BOC 	NA		
Curbs and Parking stall reduction (C)	Parking stall can be reduced to 17' and the curb to 4" adjacent to a sidewalk of minimum 7 ft	NA		
Contiguous space	Maximum of 15	NA		

Item	Required	Proposed	Meets Code	Comments
limit (i)	contiguous spaces			
Plantings around Fire Hydrant (d)	No plantings with matured height greater than 12' within 10 ft. of fire hydrants	All proposed trees are away from utility structures.	Yes	A note on the plan indicates that all trees are to be at least 10' away from hydrants, manholes.
Landscaped area (g)	Areas not dedicated to parking use or driveways exceeding 100 sq. ft. shall be landscaped	NA		
Clear Zones (LDM 2.3.(5))	25 ft corner clearance required. Refer to Zoning Section 5.5.9			Clear zones are provided at Taft Road.
Berms, Walls and ROW	Planting Requirements			
Berms				
 All berms shall have a maximum slope of 33%. Gradual slopes are encouraged. Show 1ft. contours Berm should be located on lot line except in conflict with utilities. 				
Residential Adjacent to	Non-residential (Zoning Se	c 5.5.3.A and LDM 1.a)	
Berm requirements (Zoning Sec 5.5.A)	Adjacent Zoning is RA and R1	NA		
Planting requirements (LDM 1.a.)	LDM Novi Street Tree List	NA		
Adjacent to Public Righ	ts-of-Way (Zoning Sec 5.5.3	B.A and LDM 1.b)		
Cross-Section of Berms	(Zoning Sec 5.5.3.B and LI	OM 2.j)		
Slope, height and width (Zoning Sec 5.5.3.A.v)	 Label contour lines Maximum 33% slope Min. 4 feet crest Constructed of loam 6" top layer of topsoil 	No	No	 Due to existing topography and wetlands, no berms are provided along Taft Road. A landscape waiver is requested, and is supported by staff. It has been listed on the landscape plan.
Type of Ground Cover		Yes	Yes	Lawn is indicated.
Setbacks from Utilities	Overhead utility lines and 15 ft. setback from edge of utility or 20 ft. setback from closest pole	Yes	Yes	No trees are proposed near overhead utilities.
Walls (LDM 2.k & Zoning Sec 5.5.3.vi)				
Material, height and type of construction footing	Freestanding walls should have brick or stone exterior with	None proposed		

Item	Required	Proposed	Meets Code	Comments
	masonry or concrete interior			
Walls greater than 3 ½ ft. should be designed and sealed by an Engineer		NA		
ROW Landscape Scree	ning Requirements (Sec 5.5	.3.B. ii)		
Greenbelt width (2)(3) (5)	34 ft.	255' minimum distance from Taft to nearest lot	Yes	
Min. berm crest width	4 ft.	None		 No berm is proposed due to existing wetland to remain between Taft and homesites. A landscape waiver, which is supported by staff, is requested on the plan
Minimum berm height (9)	4 ft.	4'	Yes	See above
3' wall (4) (7)	NA	No		
Canopy deciduous or large evergreen trees Notes (1) (10) LDM1.d.(1)(b)	 1 tree per 35 l.f.; Taft Road 328 lf frontage – 166 lf preserved area/35 = 5 trees 	<u>Taft Road</u> : 5 spruce trees	Yes	A waiver is not required since the required trees are proposed.
Sub-canopy deciduous trees Notes (2)(10)	 1 tree per 20 l.f.; 9 Mile Road (328 - 166)/20 = 8 trees 	Taft Road: 8 subcanopy trees	Yes	A waiver is not required since the required trees are proposed.
Street Trees (LDM 1.d.(1) and Novi Street Tree List))	 Taft Road: 1 tree per 35 lf 328/35 = 9 trees Internal lots: 33 trees required based on number of lots and lot widths 	Taft Road: 0 trees Interior: 33 trees	No	1. Taft Road frontage is occupied by either the entry and corner clearance zones, or wetland to be preserved. A landscape waiver to requested and is supported by staff since there is no room for the trees in the right-of-way or behind it. 2. Internal lot trees meet requirement. They are spread throughout the development, including along the interior wetland


Item	Required	Proposed	Meets Code	Comments	
				frontages.	
Island & Boulevard Planting (Zoning Sec & LDM 1.d.(1)(e))	 Must be landscaped & irrigated Mix of canopy/subcanopy trees, shrubs, groundcovers, etc. No plant materials between heights of 3-6 feet 	NA			
Transformers/Utility boxes (LDM 1.e from 1 through 5)	 A minimum of 2ft. separation between box and the plants Ground cover below 4" is allowed up to pad. No plant materials within 8 ft. from the doors 	No		 Standard screening detail is provided with other details. If/when location of transformer/utility boxes is determined, add landscaping per city requirements. 	
Detention/Retention Ba	sin Requirements (Sec. 5.5.	3.E.iv)			
Planting requirements (Sec. 5.5.3.E.iv)	 Clusters shall cover 70-75% of the basin rim area 10" to 14" tall grass along sides of basin Refer to wetland for basin mix 	110 shrubs total proposed for 3 ponds	Yes	Please use a species other than Clethra alnifolia since it is not native to Michigan.	
Woodland Replacemen	nts (Chapter 37 Woodlands	Protection)			
Woodland Replacement Calculations – Required/Provided	 Show calculations based on existing tree chart. Indicate boundary of regulated woodland on plan 	Tree chart showing trees to be removed has been provided.	Yes	Calculations are provided and replacement trees are clearly marked.	
LANDSCAPING NOTES, DETAILS AND GENERAL REQUIREMENTS					
Landscape Notes - Utilize City of Novi Standard Notes					
Installation date (LDM 2.1. & Zoning Sec 5.5.5.B)	Provide intended date	Between April – November 2017	Yes		
Maintenance & Statement of intent (LDM 2.m & Zoning Sec 5.5.6)	 Include statement of intent to install and guarantee all materials for 2 years. Include a minimum one cultivation in June, July and August for the 2-year warranty period. 	Yes	Yes		
Plant source (LDM 2.n & LDM	Shall be northern nursery grown, No.1 grade	Yes	Yes		

Item	Required	Proposed	Meets Code	Comments	
3.a.(2))					
Irrigation plan (LDM 2.s.)	A fully automatic irrigation system and a method of draining is required with Final Site Plan	No	No	Need for final site plan	
Other information (LDM 2.u)	Required by Planning Commission	NA			
Establishment period (Zoning Sec 5.5.6.B)	2 yr. Guarantee	Yes	Yes		
Approval of substitutions. (Zoning Sec 5.5.5.E)	City must approve any substitutions in writing prior to installation.	Yes	Yes		
Plant List (LDM 2.h.) - In	clude all cost estimates				
Quantities and sizes		Yes	Yes		
Root type		Yes	Yes		
Botanical and common names		Yes	Yes		
Breakdown of genus/species diversity (LDM 1.d.(1).d.	Refer to LDM suggested plant list	No		Diversity of plantings is sufficient.	
Type and amount of lawn		No		Please indicate areas of sod or seed on Final Site	
Cost estimate (LDM 2.t)	For all new plantings, mulch and sod as listed on the plan	No		Please use \$6/sy for sod, \$3/yd for seed, \$400/tree for replacement trees, \$325 for evergreen trees	
Planting Details/Info (LDM 2.i) - Utilize City of Novi Standard Details					
Canopy Deciduous Tree		Yes	Yes		
Evergreen Tree	Refer to LDM for detail drawings	Yes	Yes		
Shrub		Yes	Yes		
Perennial/ Ground Cover		Yes	Yes		
Tree stakes and guys. (Wood stakes, fabric guys)		Yes	Yes		
Tree protection fencing	Located at Critical Root Zone (1' outside of dripline)	Yes	Yes		
Other Plant Material Re	Other Plant Material Requirements (LDM 3)				
General Conditions (LDM 3.a)	Plant materials shall not be planted within 4 ft. of property line	Yes	Yes		

Item	Required	Proposed	Meets Code	Comments
Plant Materials & Existing Plant Material (LDM 3.b)	Clearly show trees to be removed and trees to be saved.	Yes	Yes	
Landscape tree credit (LDM3.b.(d))	Substitutions to landscape standards for preserved canopy trees outside woodlands/wetlands should be approved by LA. Refer to Landscape tree Credit Chart in LDM	Yes	Yes	 Calculations on Sheet L-3 show 70 credits are being taken. Please do not take credit for trees #125 or #126 since they are being removed, or for #163 or #163 since they are in the right-of-way.
Plant Sizes for ROW, Woodland replacement and others (LDM 3.c)	Refer to Chapter 37, LDM for more details	Yes	Yes	
Plant size credit (LDM3.c.(2))	NA	No		
Prohibited plants (LDM 3.d)	No plants on City Invasive Species List	None	Yes	
Recommended trees for planting under overhead utilities (LDM 3.e)	Label the distance from the overhead utilities			No proposed trees are near overhead utilities.
Collected or Transplanted trees (LDM 3.f)		None		
Nonliving Durable Material: Mulch (LDM 4)	 Trees shall be mulched to 4"depth and shrubs, groundcovers to 3" depth Specify natural color, finely shredded hardwood bark mulch. Include in cost estimate. Refer to section for additional information 	Yes	Yes	

NOTES:

- 1. This table is a working summary chart and not intended to substitute for any Ordinance or City of Novi requirements or standards.
- 2. The section of the applicable ordinance or standard is indicated in parenthesis. For the landscape requirements, please see the Zoning Ordinance landscape section 5.5 and the Landscape Design Manual for the appropriate items under the applicable zoning classification.
- 3. Please include a written response to any points requiring clarification or for any corresponding site plan modifications to the City of Novi Planning Department with future submittals.





ECT Project No. 170313-0100

May 4, 2017

Ms. Barbara McBeth
City Planner
Community Development Department
City of Novi
45175 W. Ten Mile Road
Novi, Michigan 48375

Re: Taft Knolls III (JSP14-0009)

Wetland Review of the Preliminary Site Plan (PSP17-0064)

Dear Ms. McBeth:

Environmental Consulting & Technology, Inc. (ECT) has reviewed the Preliminary Site Plan for the proposed Taft Knolls III project prepared by Powell Engineering & Associates, LLC dated March 30, 2017 (Plan). The Plan was reviewed for conformance with the City of Novi Wetland and Watercourse Protection Ordinance and the natural features setback provisions in the Zoning Ordinance. ECT conducted a wetland evaluation for the property on May 2, 2017.

ECT recommends approval of the Preliminary Site Plan for Wetlands; however, the Applicant should address the items noted below in the *Wetland Comments* Section of this letter prior to receiving Wetland approval of the Final Site Plan.

The following wetland related items are required for this project:

Item	Required/Not Required/Not Applicable
Wetland Permit (specify Non-Minor or Minor)	Required (Non-Minor)
Wetland Mitigation	Not Required (Impacts currently 0.11-acre < 0.25-acre wetland mitigation threshold
Wetland Buffer Authorization	Required
MDEQ Permit	To Be Determined. It is the applicant's responsibility to contact the MDEQ in order to determine the need for a wetland use permit.
Wetland Conservation Easement	Required

The proposed project is located east off of Taft Road, between Ten and Eleven Mile Roads, and just south of the Taft Knolls (Phase 2) project (Section 22). The property consists of approximately 9.6 acres (Sidwell No. 22-22-100-012). An existing home is located on the parcel. The parcel contains a mix of land cover/land types including wetlands, open field and relatively sparse tree cover in several areas of the site including around some areas of the on-site wetlands.

2200 Commonwealth Blvd., Suite 300 Ann Arbor, MI 48105

> (734) 769-3004

FAX (734) 769-3164 Taft Knolls III (JSP14-0009) Wetland Review of the Preliminary Site Plan (PSP17-0064) May 4, 2017 Page 2 of 9

An on-site wetland delineation and tree survey have been previously completed for the site. The project includes the construction of 15 residential units, access drive (Danyas Way), associated utilities and two (2) proposed storm water detention basins. Based on our review of the Plan, Novi aerial photos, Novi GIS, and the City of Novi Official Wetlands and Woodlands Maps (see Figure 1); it appears as if this proposed project site contains both Regulated Wetlands and Regulated Woodlands.

Wetland Evaluation

ECT's in-office review of available materials included the City of Novi Regulated Wetland and Watercourse map, USGS topographic quadrangle map, NRCS soils map, USFWS National Wetland Inventory map, and historical aerial photographs. The site includes areas indicated as City-regulated wetland on the official City of Novi Regulated Wetland and Watercourse Map (see Figure 1).

ECT visited the site on May 2, 2017 for the purpose of a wetland boundary verification. The focus of the inspection was to review site conditions in order to determine whether on-site wetlands are considered regulated under the City of Novi's Wetland and Watercourse Protection Ordinance. Wetland boundary flagging was in place at the time of this site inspection, however it is not clear how recently the wetland delineation had been completed on the site. ECT concurs with the eight (8) wetland areas (Wetlands A, B, C, D, E, F, G, and H) indicated on the Plan. These wetlands appear to be accurately flagged in the field.

Wetlands A, B, C, and D are all primarily open water/emergent wetlands located in the eastern section of the subject property. These wetland areas contained standing water at the time of our site visit. These wetlands contains the following species of vegetation around their fringes: common buckthorn (*Rhamnus cathartica*), American elm (*Ulmus americana*), silky dogwood (*Cornus amomum*), green ash (*Fraxinus pennsylvanica*), and some narrow-leaved cattail (*Typha angustifolia*). Of these four wetland areas, Wetland B is the most vegetated.

Wetland E is an open water wetland with emergent fringe located on the northern edge of the subject parcel. This wetland also contained standing water at the time of our visit and contains the same species of vegetation as Wetlands A through D, listed above. Some areas of the Wetland E fringe contain the invasive common reed (*Phragmites australis*).

Wetland F is a scrub shrub wetland located in the northern and western section of the site (south of existing Lots 7 & 8 of the Taft Knolls South development. This wetland appears to contain seasonal standing water. This area contains common buckthorn (*Rhamnus cathartica*) and common reed (*Phragmites australis*).

Wetlands G and H are emergent wetlands with areas of open water. These wetlands are located in the western portion of the property and appear to be connected with a culvert under the existing gravel driveway. These wetlands contain mainly cattails (*Typha spp.*) and some areas of common reed (*Phragmites australis*).

What follows is a summary of the wetland impacts associated with the proposed site design.



Taft Knolls III (JSP14-0009) Wetland Review of the Preliminary Site Plan (PSP17-0064) May 4, 2017 Page 3 of 9

Wetland Impact Review

The Plan indicates eight (8) areas of existing wetland on the development site (totaling 2.35-acre). A description of proposed wetland impacts on this parcel follows. The following table (Table 1) summarizes the existing wetlands and the proposed wetland impacts.

Table 1. Proposed Wetland Impacts

Wetland Area	Wetland Area (square feet)	Wetland Area (acre)	City Regulated?	Impact Area (square feet)	Impact Area (acre)	Impact Volume (cubic yards)
Α	12,060	0.28	City/Essential	None	0	None
В	8,403	0.19	City/Essential	None	0	None
С	27,184	0.62	City/Essential	1,000	0.02	Not Provided
D	6,559	0.15	City/Essential	510	0.02	Not Provided
Е	3,477	0.08	City/Essential	None	0	None
F	1,326	0.03	City/Essential	1,326	0.03	Not Provided
G	39,612	0.91	City/Essential	1,622	0.04	Not Provided
Н	3,705	0.09	City/Essential	1,295	0.03	Not Provided
TOTAL	102,326	2.35		5,753	0.13	Not Provided

As shown in Table 1, the current Plan indicates a permanent wetland impact of 0.13-acre. The proposed volume of fill for each of these impacts has not been provided.

In addition to wetland impacts, the Plan also proposes impacts to the 25-foot natural features setbacks. These impact have not, however, been indicated on the Plan. It should be noted that sections of 25-foot wetland buffers are contained within proposed Lots, 4, 5, 6, 7, 14, and 15.

The applicant shall show the following information on subsequent site plans:

- Area (square feet) and volume (cubic yards) of all wetland impacts (both permanent and temporary);
- Area (square feet) of all existing 25-foot wetland buffers;
- Area (square feet) and volume (cubic yards) of all wetland buffer impacts (both permanent and temporary).

The currently proposed wetland impacts do not appear to require wetland mitigation as the City's threshold for wetland mitigation is 0.25-acre of wetland impact and the MDEQ's threshold is 0.30-acre.



Taft Knolls III (JSP14-0009) Wetland Review of the Preliminary Site Plan (PSP17-0064) May 4, 2017 Page 4 of 9

Permits & Regulatory Status

Any proposed use of on-site wetlands A through H will require a City of Novi *Wetland Use Permit* as well as an *Authorization to Encroach the 25-Foot Natural Features Setback* for any proposed impacts to the 25-foot wetland buffers. The on-site wetlands are considered essential by the City as they appear to meet one or more of the essentiality criteria set forth in the City's Wetland and Watercourse Protection Ordinance (i.e., storm water storage/flood control, wildlife habitat, etc.). It is the Applicant's responsibility to contact MDEQ in order to determine if the proposed development would require a wetland use permit from the MDEQ. The on-site wetlands could be regulated by the Michigan Department of Environmental Quality (MDEQ) as some appear to be located within 500-feet of a pond, stream, drain or lake. Final determination of regulatory status should be made by the MDEQ. A permit from this agency may be required for any direct impacts, or potentially for storm water discharge from the proposed detention basin to existing wetlands (i.e., to Wetland C on the eastern side of the site and to Wetland H on the western side of the site).

Wetland Comments

Please consider the following comments when preparing subsequent site plan submittals:

- 1. The applicant shall show the following information on subsequent site plans:
 - a. Area (square feet) and volume (cubic yards) of all wetland impacts (both permanent and temporary);
 - b. Area (square feet) of all existing 25-foot wetland buffers;
 - c. Area (square feet) and volume (cubic yards) of all wetland buffer impacts (both permanent and temporary).
- 2. ECT encourages the Applicant to minimize impacts to on-site wetlands and wetland setbacks to the greatest extent practicable. The Applicant should consider modification of the proposed lot boundaries and/or site design in order to preserve wetland and wetland buffer areas. The City regulates wetland buffers/setbacks. Article 24, Schedule of Regulations, of the Zoning Ordinance states that:

"There shall be maintained in all districts a wetland and watercourse setback, as provided herein, unless and to the extent, it is determined to be in the public interest not to maintain such a setback. The intent of this provision is to require a minimum setback from wetlands and watercourses".

This is especially true in the case of Wetland E. As noted above, six (6) of the proposed Lots contain areas of 25-foot wetland setback. The Plan does not clearly indicate if these buffers will be impacted.

It is ECT's opinion that the preservation of the 25-foot wetland buffer areas is important to the overall health of these wetlands, especially after site development. The existing buffer serves to filter pollutants and nutrients from storm water before entering the wetlands, as well as to provide additional wildlife habitat.

3. Should temporary impacts to either wetland or wetland setback be required, the applicant shall designate on the Plan a proposed native seed mix to be used in the restoration of these areas. Temporary impacts to wetlands and wetland setbacks shall be restored using a native seed mix; common grass seed or sod is not authorized in these areas. Seed mix details shall be included on the Plan, if applicable. The applicant should review and revise the Plan as necessary.



Taft Knolls III (JSP14-0009) Wetland Review of the Preliminary Site Plan (PSP17-0064) May 4, 2017 Page 5 of 9

- 4. The Applicant shall provide wetland conservation easements as directed by the City of Novi Community Development Department for any areas of remaining wetland as well as for any proposed wetland mitigation areas (if applicable). A Conservation Easement shall be executed covering all remaining wetland areas on site as shown on the approved plans. This language shall be submitted to the City Attorney for review. The executed easement must be returned to the City Attorney within 60 days of the issuance of the City of Novi Wetland and Watercourse permit.
- 5. It is the Applicant's responsibility to contact MDEQ in order to determine if the proposed development would require a wetland use permit from the MDEQ. The on-site wetlands could be regulated by the Michigan Department of Environmental Quality (MDEQ) as some appear to be located within 500-feet of a stream or drain. Final determination of regulatory status should be made by the MDEQ. A permit from this agency may be required for any direct impacts, or potentially for storm water discharge from the proposed detention basins to existing wetlands. A City of Novi Wetland Permit shall not be issued until this information is received from the Applicant.

Recommendation

ECT recommends approval of the Preliminary Site Plan for Wetlands; however, the Applicant should address the items noted below in the *Wetland Comments* Section of this letter prior to receiving Wetland approval of the Final Site Plan.

If you have any questions regarding the contents of this letter, please contact us.

Respectfully submitted,

ENVIRONMENTAL CONSULTING & TECHNOLOGY, INC.

Pete Hill, P.E.

Senior Associate Engineer

cc: Sri Komaragiri, City of Novi Planner

Richelle Leskun, City of Novi Planning Assistant Rick Meader, City of Novi Landscape Architect

Kirsten Mellem, City of Novi Planner

Attachments: Figure 1 – City of Novi Regulated Wetland and Woodland Map

Site Photos



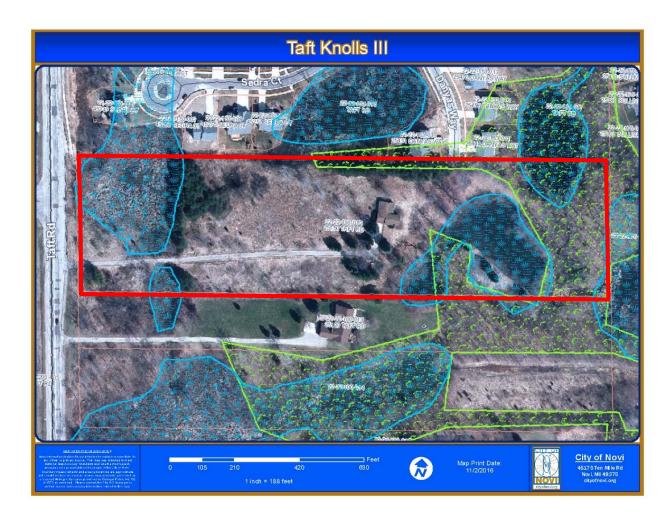


Figure 1. City of Novi Regulated Wetland & Woodland Map (approximate project boundary shown in red). Regulated Woodland areas are shown in green and regulated Wetland areas are shown in blue).

Site Photos



Photo 1. Looking north towards Wetland A (ECT, May 2, 2017).



Photo 2. Looking west at Wetland C (ECT, May 2, 2017).





Photo 3. Looking west at the north side of Wetland E (ECT, May 2, 2017).



Photo 4. Looking south at Wetland G from the Taft Knolls South development, located north of the subject site (ECT, May 2, 2017.






Photo 5. Looking north at Wetland G from driveway of existing on-site residence (ECT, May 2, 2017).



Photo 6. Looking south at Wetland H from driveway of existing on-site residence (ECT, May 2, 2017).







ECT Project No.: 170313-0200

May 4, 2017

Ms. Barbara McBeth
City Planner
Community Development Department
City of Novi
45175 West Ten Mile Road
Novi, MI 48375

Re: Taft Knolls III (JP14-0009)

Woodland Review of the Preliminary Site Plan (PSP17-0064)

Dear Ms. McBeth:

Environmental Consulting & Technology, Inc. (ECT) has reviewed the Preliminary Site Plan for the proposed Taft Knolls III project prepared by Powell Engineering & Associates, LLC dated March 30, 2017 (Plan). The Plan was reviewed for conformance with the City of Novi Woodland Protection Ordinance Chapter 37. ECT conducted a wetland evaluation for the property on May 2, 2017.

ECT recommends approval of the Preliminary Site Plan for Woodlands; however, the Applicant should address the items noted below in the *Woodland Comments* Section of this letter prior to receiving Woodland approval of the Final Site Plan.

The following woodland related items are required for this project:

Item	Required/Not Required/Not Applicable	
Woodland Permit	Required	
Woodland Fence	Required	
Woodland Conservation Easement	Required	

The proposed project is located east off of Taft Road, between Ten and Eleven Mile Roads, and just south of the Taft Knolls (Phase 2) project (Section 22). The property consists of approximately 9.6 acres (Sidwell No. 22-22-100-012). An existing home is located on the parcel. The parcel contains a mix of land cover/land types including wetlands, open field and relatively sparse tree cover in several areas of the site including around some areas of the on-site wetlands.

An on-site wetland delineation and tree survey have been previously completed for the site. The project includes the construction of 15 residential units, access drive (Danyas Way), associated utilities and two (2) proposed storm water detention basins. Based on our review of the Plan, Novi aerial photos, Novi GIS, and the City of Novi Official Wetlands and Woodlands Maps (see Figure 1); it appears as if this proposed project site contains both Regulated Wetlands and Regulated Woodlands. The Regulated Woodland Boundary as shown on the City of Novi Regulated Woodland Map appears to have been accurately shown on the Landscape Plan (Sheet L-2).

2200 Commonwealth Blvd., Suite 300 Ann Arbor, MI 48105

> (734) 769-3004

FAX (734) 769-3164 Taft Knolls III (JSP14-0009) Woodland Review of the Preliminary Site Plan (PSP17-0064) May 4, 2017 Page 2 of 8

The purpose of the Woodlands Protection Ordinance is to:

- 1) Provide for the protection, preservation, replacement, proper maintenance and use of trees and woodlands located in the city in order to minimize disturbance to them and to prevent damage from erosion and siltation, a loss of wildlife and vegetation, and/or from the destruction of the natural habitat. In this regard, it is the intent of this chapter to protect the integrity of woodland areas as a whole, in recognition that woodlands serve as part of an ecosystem, and to place priority on the preservation of woodlands, trees, similar woody vegetation, and related natural resources over development when there are no location alternatives:
- 2) Protect the woodlands, including trees and other forms of vegetation, of the city for their economic support of local property values when allowed to remain uncleared and/or unharvested and for their natural beauty, wilderness character of geological, ecological, or historical significance; and
- 3) Provide for the paramount public concern for these natural resources in the interest of health, safety and general welfare of the residents of the city.

What follows is a summary of our findings regarding on-site woodlands associated with the proposed project.

On-Site Woodland Evaluation

ECT has reviewed the City of Novi Official Woodlands Map and completed an onsite Woodland Evaluation on May 2, 2017. ECT's in-office review of available materials included the City of Novi Regulated Woodland map and other available mapping. The subject property does include areas indicated as City-regulated woodland on the official City of Novi Regulated Wetland and Watercourse Map (see Figure 1).

An existing tree survey has been completed for the site by Allen Design. The Plan includes a Surveyed Tree List (Sheet L-3) that identifies tree tag numbers, diameter-at-breast-height (DBH), common/botanical name, and condition of all surveyed trees. The same sheet includes a Woodland Summary that lists the total woodland replacements credits that are required for the proposed tree removals.

The surveyed trees have been marked with aluminum (foil-type) tree tags allowing ECT to compare the tree diameters reported on the Plan to the existing tree diameters in the field. ECT found that the Plan appears to accurately depict the location, species composition and the size of the existing trees. ECT took a sample of diameter-at-breast-height (DBH) measurements and found that the data provided on the Plan was consistent with the field measurements.

Common tree species found in the woodland areas include American elm (*Ulmus americana*), Austrian pine (*Pinus nigra*), basswood (*Tilia Americana*), beech (*Fagus grandifolia*), black cherry (*Prunus serotina*), black willow (*Salix nigra*), blue spruce (*Picea pungens*), bur oak (*Quercus macrocarpa*), cottonwood (*Populus deltoides*), Scotch pine (*Pinus sylvestris*), sugar maple (*Acer saccharum*), white cedar (*Thuja occidentalis*), white pine (*Pinus strobus*), and several other species.

The highest quality woodlands on site are found in the eastern section of the subject site (in the areas surrounding Wetlands A, B, and C). These areas are dominated by basswood (Tilia americana), sugar maple (Acer saccharum) and black cherry trees (Prunus serotina). There are two (2) main areas of previously-planted coniferous trees



Taft Knolls III (JSP14-0009) Woodland Review of the Preliminary Site Plan (PSP17-0064) May 4, 2017 Page 3 of 8

(Scotch pine) are found on the site. One area is located along the southern edge of Wetland E. The other area is located in the area of proposed Lot 8.

It should be noted that the current Plan does not appear to show the locations of all of the trees listed in the *Tree List*. The locations of all trees should be indicated on the Plan regardless of the status of the tree (i.e., trees to be preserved, removed and/or exempt trees should all be indicated on the Plan). Specifically, it appears as though a number of Scotch pine trees located on the eastern side of Wetland Area "G" in the western portion of the site are not indicated on the Plan. The Plan should be reviewed and revised as necessary.

In terms of habitat quality and diversity of tree species, the overall subject site consists of fair to good quality trees. In terms of a scenic asset, wildlife habitat, windblock, noise buffer or other environmental asset, the forested area located on the subject site is considered to be of fair quality. The central and western sections of the site are not mapped as Regulated Woodland on the City of Novi's Regulated Woodland Map. Based on Section 37-29 (*Application Review Standards*) of the City of Novi Woodland Ordinance, the following standards shall govern the grant or denial of an application for a use permit required by this article:

No application shall be denied solely on the basis that some trees are growing on the property under consideration. However, the protection and conservation of irreplaceable natural resources from pollution, impairment, or destruction is of paramount concern. Therefore, the preservation of woodlands, trees, similar woody vegetation, and related natural resources shall have priority over development when there are location alternatives.

In addition,

"The removal or relocation of trees shall be limited to those instances when necessary for the location of a structure or site improvements and when no feasible and prudent alternative location for the structure or improvements can be had without causing undue hardship".

The City of Novi regulates all trees 8-inches diameter-at-breast-height (DBH) and greater that are located within the areas delineated as regulated woodlands on the City-Regulated Woodlands Map. The City also regulates any individual tree greater than or equal to 36-inches DBH, irrespective of whether such tree is within a regulated woodland. Proposed woodland impacts will require a Woodland Permit and the regulated trees shall be relocated or replaced by the permit grantee.

Proposed Woodland Impacts and Replacements

A Woodland Summary Table has been included on Sheet L-3 (Landscape Plan). The Applicant has noted the following woodland impacts associated with the Plan:

Total Trees: 349
Regulated Trees Removed: 53
Exempt Trees Removed: 64
Regulated Trees Preserved: 232 (66.4%)

Stems to be Removed 8" to 11": 25 x 1 replacement
Stems to be Removed 11" to 20": 17 x 2 replacements
Stems to be Removed 20" to 30": 5 x 3 replacements
Stems to be Removed 30"+: 1 x 4 replacements
(Requiring 25 Replacements)
(Requiring 15 Replacements)
(Requiring 4 Replacements)



Taft Knolls III (JSP14-0009) Woodland Review of the Preliminary Site Plan (PSP17-0064) May 4, 2017 Page 4 of 8

Multi-Stemmed Trees:
 5 trees
 (Requires 19 Replacements)

Sub-Total Replacement Trees Required:

• Credit for Non-Woodland Tree Preservation: 70 (preservation of 28

Non-Woodland trees)

Total Woodland Replacements Required:

27

Sheet L-1 (*Landscape Plan*) notes that all 27 required Woodland Replacement trees will be provided for on-site. The following acceptable, on-site Woodland Replacement trees are proposed:

- 6 Red maple (Acer rubrum);
- 6 Sugar maple (Acer saccharum);
- 4 Tulip tree (Liriodendron tulipifera);
- 6 Swamp white oak (Quercus bicolor);
- <u>5 Red oak (Quercus rubra)</u>
- Total 27 Woodland Replacements provided

City of Novi Woodland Review Standards and Permit Requirements

Based on Section 37-29 (*Application Review Standards*) of the City of Novi Woodland Ordinance, the following standards shall govern the grant or denial of an application for a use permit required by this article:

No application shall be denied solely on the basis that some trees are growing on the property under consideration. However, the protection and conservation of irreplaceable natural resources from pollution, impairment, or destruction is of paramount concern. Therefore, the preservation of woodlands, trees, similar woody vegetation, and related natural resources shall have priority over development when there are location alternatives.

In addition,

"The removal or relocation of trees shall be limited to those instances when necessary for the location of a structure or site improvements and when no feasible and prudent alternative location for the structure or improvements can be had without causing undue hardship".

The City of Novi regulates all trees 8-inches diameter-at-breast-height (DBH) and greater that are located within the areas delineated as regulated woodlands on the City-Regulated Woodlands Map. The City also regulates any individual tree greater than or equal to 36-inches DBH, irrespective of whether such tree is within a regulated woodland. Proposed woodland impacts will require a Woodland Permit and the regulated trees shall be relocated or replaced by the permit grantee.

Woodland Comments

Please consider the following comments when submitting future site development plan submittals:

1. It should be noted that the current Plan does not appear to show the locations of all of the trees listed in the *Tree List*. The locations of all trees should be indicated on the Plan regardless of the status of the tree (i.e., trees to be preserved, removed and/or exempt trees should all be indicated on the Plan). The Plan should be reviewed and revised as necessary.



Taft Knolls III (JSP14-0009) Woodland Review of the Preliminary Site Plan (PSP17-0064) May 4, 2017 Page 5 of 8

- 2. The applicant shall review the tree removals as shown on the Landscape Plan to ensure that this plan is consistent with the Tree List in terms of removal vs. preservation. For example Trees No. 158 and 159 do not appear to graphically be shown as being removed on Sheet L-2, however they are listed as being removed in the Tree List on Sheet L-3. The applicant shall review and revise the Plan as necessary making any changes to the tree removals and Woodland Replacements information, as needed.
- 3. All Woodland Replacement Trees will need to be planted in common areas or greenspaces and not on individual Lots. Woodland replacement credit will not be granted for any trees planted within the residential lots.
- 4. A Woodland Permit from the City of Novi would be required for proposed impacts to any trees 8-inch DBH or greater located within the regulated woodland boundaries or any tree greater than 36-inches DBH. Such trees shall be relocated or replaced by the permit grantee either through approved on-site replacement trees or through a payment to the City of Novi Tree Fund. All deciduous replacement trees shall be two and one-half (2 ½) inches caliper or greater and will be counted at a 1:1 replacement ratio. All proposed coniferous replacement trees shall be 6-feet in height (minimum) and will be counted at a 1.5:1 replacement ratio. See the attached City of Novi Woodland Replacement Chart for acceptable woodland replacement species.
- 5. A Woodland Replacement Performance financial guarantee for the planting of replacement trees will be required. This financial guarantee will be based on the number of on-site woodland replacement trees (credits) being provided at a per tree value of \$400.
- 6. The Applicant will be required to pay the City of Novi Tree Fund at a value of \$400/credit for any Woodland Replacement tree credits that cannot be placed on site.
- 7. Based on a successful inspection of the installed on-site Woodland Replacement trees, the Woodland Replacement Performance Guarantee shall be returned to the Applicant. A Woodland Maintenance and Guarantee bond equal to twenty-five percent (25%) of the value of the original Woodland Replacement material will then be kept for a period of 2-years after the successful inspection of the tree replacement installation.
- 8. The Applicant shall provide preservation/conservation easements as directed by the City of Novi Community Development Department for any areas of remaining woodland and woodland replacement trees. The applicant shall demonstrate that the all proposed woodland replacement trees and existing regulated woodland trees to remain will be guaranteed to be preserved as planted with a conservation easement or landscape easement to be granted to the city. This language shall be submitted to the City Attorney for review. The executed easement must be returned to the City Attorney within 60 days of the issuance of the City of Novi Woodland permit.
- 9. Replacement material should not be located 1) within 10' of built structures or the edges of utility easements and 2) over underground structures/utilities or within their associated easements. In addition, replacement tree spacing should follow the *Plant Material Spacing Relationship Chart for Landscape Purposes* found in the City of Novi *Landscape Design Manual*.



Taft Knolls III (JSP14-0009) Woodland Review of the Preliminary Site Plan (PSP17-0064) May 4, 2017 Page 6 of 8

Recommendation

ECT recommends approval of the Preliminary Site Plan for Woodlands; however, the Applicant should address the items noted in the *Woodland Comments* Section of this letter prior to receiving Woodland approval of the Final Site Plan.

If you have any questions regarding the contents of this letter, please contact us.

Respectfully submitted,

ENVIRONMENTAL CONSULTING & TECHNOLOGY, INC.

Pete Hill, P.E.

Senior Associate Engineer

cc: Sri Komaragiri, City of Novi Planner

Richelle Leskun, City of Novi Planning Assistant Rick Meader, City of Novi Landscape Architect

Kirsten Mellem, Čity of Novi Planner

Attachments: Figure 1 – City of Novi Regulated Wetland & Woodland Map

Site Photos



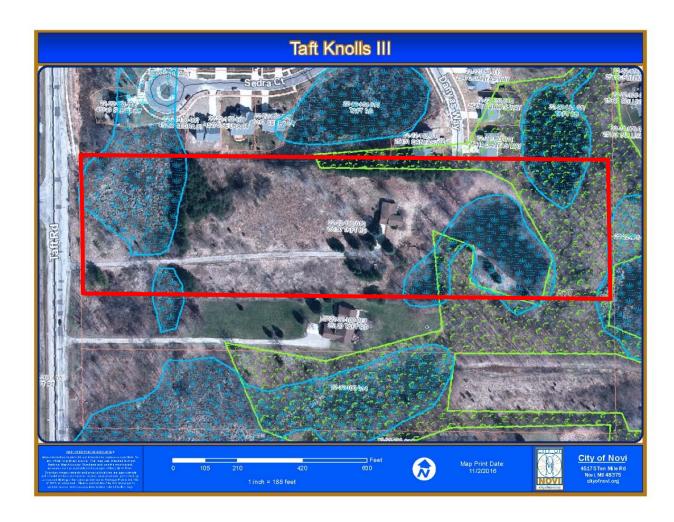


Figure 1. City of Novi Regulated Wetland & Woodland Map (approximate project boundary shown in red). Regulated Woodland areas are shown in green and regulated Wetland areas are shown in blue).

Site Photos




Photo 1. Looking west at area of planted conifers located on north of proposed Lots 2, 3, and 4 (ECT, May 2, 2017).



Photo 2. Higher quality woodland areas are located on the east side of the Site; near Wetlands A, B, and C (ECT, May 2, 2017).







To:

Barbare McBeth, AICP City of Novi 45175 10 Mile Road Novi, Michigan 48375

CC:

Sri Komaragiri, Kirsten Mellem, George Melistas, Darcy Rechtien, Theresa Bridges, Richelle Leskun AECOM 27777 Franklin Road Southfield MI, 48034 USA aecom.com

Project name:

JSP16-0067 Taft Knolls III Preliminary Traffic Review

From:

Date: May 26, 2017

Memo

Subject: Taft Knolls Preliminary Traffic Review

The preliminary site plan was reviewed to the level of detail provided and AECOM **recommends approval** for the applicant to move forward with the condition that the comments provided below are adequately addressed to the satisfaction of the City.

GENERAL COMMENTS

- 1. The applicant, Powell Engineering, is proposing a 15 unit residential development on the west side of Taft Road nearly one half mile south of 11 Mile Road.
- 2. The site is currently zoned R-4 (Residential) and the applicant is not proposing to rezone the site.
- 3. The site consists of one east/west residential street off of Taft Road that connects to the existing Danyas Way (north/south residential street), located within the residential development to the north.
- 4. The distance between Danyas Way and the Novi Meadows/Novi Woods Elementary school entrance on the opposite side of Taft Road do not meet driveway spacing requirements. City standards require the proposed driveway be spaced 200' south of the school driveway and 150' north of the residential driveway. Since City standards are not met, a **Planning Commission waiver** is required. Due to the estimated low volume of vehicles expected from the proposed development, AECOM would support the waiver.
- 5. The applicant is requesting a **City Council variance** from the requirement to put walks on both sides of the road in the wetlands area. See the Engineering review letter for more information. AECOM does support this variance.

TRAFFIC IMPACTS

 AECOM performed an initial trip generation estimate based on the ITE Trip Generation Manual, 9th Edition, as follows:

ITE Code: 210 (Single-Family Detached Housing) Development-specific Quantity: 15 dwelling units

Zoning Change: N/A

Trip Generation Summary			
	City of Novi Threshold	Estimated Trips	Analysis

AM Peak-Hour, Peak-Direction Trips	100	15	Fitted Curve
PM Peak-Hour, Peak-Direction Trips	100	12	Fitted Curve
Daily (One- Directional) Trips	750	183	Fitted Curve

2. The number of trips does not exceed the City's threshold of more than 750 trips per day or 100 trips per either the AM or PM peak hour. AECOM recommends performing the following traffic impact study in accordance with the City's requirements:

Traffic Impact Study Recommendation			
Type of Study	Justification		
None	N/A		

EXTERNAL SITE ACCESS AND OPERATIONS

The following comments relate to the external interface between the proposed development and the surrounding roadway(s).

- 1. Provide dimensions for the Taft Road entrance such as radii and driveway width.
- 2. The applicant is proposing right turn entrance and exit tapers. Provide dimensions for each of these to show that the modifications are in compliance with the City of Novi's Code of Ordinances.
- 3. Provide sight distance in both directions for Danyas Way at Taft Road.
- 4. The driveway spacing requirements are not met and a **Planning Commission waiver** is required. Alignment with the school driveway would be preferred but not feasible so AECOM supports this waiver.
- 5. Provide a dimension for the distance between Danyas Way and the residential driveway to the south.
- 6. There are an adequate number of site access drives provided.
- 7. The proposed Danyas Way entrance is in the middle of the left turn passing lane for the Novi Schools' driveway. Indicate on the plans where Danyas Way entrance and exit tapers are located in relation to the existing left turn passing lane tapers and the left turn passing lane, and update the plan as applicable.
- 8. The applicant should confirm that the proposed plantings at the entrances do not interfere with the 25' sight triangles. L-1 indicates potential interferences on the north side of the driveway.

INTERNAL SITE OPERATIONS

The following comments relate to the on-site design and traffic flow operations.

- General traffic flow
 - a. Provide radii throughout the site to ensure emergency access and large truck maneuverability.
- 2. Parking facilities
 - a. Parking will be provided via attached garages and driveways that the applicant has proposed for each dwelling unit.
 - b. The applicant should include the intent to allow or disallow on-street parking, and indicate where on the site such locations are proposed.
- 3. The applicant has proposed a road width of 28 feet which is in compliance with City standards.
- 4. Sidewalk Requirements
 - a. The proposed internal sidewalk is 5'. The proposed external sidewalk is 8'. Both are in compliance.

- a. The applicant is **requesting a variance** for the variance from the requirement to put walks on both sides of the road in the wetlands area. AECOM does support this variance and would recommend that the applicant consider additional notification (signing and/or pavement markings) near the proposed mid-block crossing at station 3+50 if the waiver is granted.
- b. The applicant should provide additional details for the sidewalk ramps, to include the "NOTES" sections.
- 5. All on-site signing and pavement markings shall be in compliance with the Michigan Manual on Uniform Traffic Control Devices.
 - a. The applicant has included a note on sheet S1 that refers to the Landscape plans for signing details; however, they are not provided in the landscape plans.
 - b. Signing and striping details were not included in this submittal and should be provided in future submittals.

Should the City or applicant have questions regarding this review, they should contact AECOM for further clarification.

Sincerely,

AECOM

Paula K. Johnson, PE


Reviewer, Senior Transportation Engineer

Paulo K. Johnson

Maureen N. Peters, PE

Senior Traffic/ITS Engineer

Maurer Deter





April 24, 2017

TO: Barbara McBeth- City Planner Sri Ravali Komaragiri- Plan Review Center Kirsten Mellem- Plan Review Center

CITY COUNCIL

Mayor Bob Gatt

Mayor Pro Tem Dave Staudt

Gwen Markham

Andrew Mutch

Wayne Wrobel

Laura Marie Casey

Brian Burke

City Manager Pete Auger

Director of Public Safety Chief of PoliceDavid E. Molloy

Director of EMS/Fire OperationsJeffery R. Johnson

Assistant Chief of Police

Erick W. Zinser

Assistant Chief of Police

Jerrod S. Hart

RE: Taft Knolls III

PSP# 17-0064

Project Description:

Add onto an existing subdivision, 15 single family homes off of Taft

road in section 22.

Comments:

Must have all fire hydrants in place and operational during construction.

Recommendation:


APPROVAL.

Sincerely,

Kevin S. Pierce-Fire Marshal City of Novi – Fire Dept.

cc: file

Novi Public Safety Administration 45125 W. Ten Mile Road Novi, Michigan 48375 248.348.7100 248.347.0590 fax



4700 Cornerstone Drive White Lake, MI 48383 Phone: (248)714-9895 Fax: (248)694-9222

Email: info@powelleng.net

August 17, 2017

Ms. Sri Ravali Komaragiri, Planner Ms. Barb Mcbeth, City Planner City of Novi Engineering Department 45125 W. Ten Mile Road Novi, MI 48375

RE: Proposed Novi Taft Knolls III – Planner 3rd review response letter

PSP #16-67; PE Job #16-472

Dear Ms. Sri Ravali Komaragiri:

We have received the third review for our engineered Site Plans for the above referenced job and have the following responses to address all the comments on each review letter as follows:

PLAN REVIEW CENTER REPORT (dated August 10, 2017 and June 22, 2017)

- 1. <u>Open Space Preservation Option:</u> The prepared open space exhibit is included with the full set of Preliminary Site Plans in this current submittal.
- 2. <u>Existing Easement:</u> As stated we are requesting to allow access through the current conservation easement with a 60′ road right of way, but are offsetting this request with the additional 2.16 acres provided to the City for preservation.
- 3. <u>Bonafide Plan:</u> As stated in the review the bonafide plan provides for 16 lots, however, we understand that due to the drainage easement Lot 10 is not a viable optional. Therefore, the bonafide plan provides for 15 lots and the proposed development proposes 15 lots.
- 4. <u>Non-Access Greenbelt:</u> The nearest development to Taft Rd. other than the entrance drive is more then 250' from the edge of Taft Road, We have labeled Sheet 1 of the site plans with the 40' non-access greenbelt as required.
- 5. Sidewalk Variance: We understand that staff does not support this variance request.
- 6. <u>Residential Development Entrance Lighting:</u> The applicant will work with the City and DTE to get an entrance lighting plan to meet the City's requirements. We would request the Planning Commission allow us to work with the City's Administration to get a plan done and approved and not hold up site plan approval.
- 7. <u>Signage-</u> The entrance sign location will be shown on the final landscape drawings. We would request to be able to work with the Planning Department Administration for the entrance sign to meet the City requirements. Our intent is not to need any variances on the entrance sign.

8. <u>Open Space Preservation Easement –</u> We have provided the draft easement exhibit for the conservation easement on the property. We are working with the City Attorney to complete it per the submitted if Planning Commission approves the Site Plan.

PLAN REVIEW CHART (dated May 5, 2017 and May 24, 2017)

MASTER PLAN – A bonafide plan was submitted showing that the density is within the permitted zoning as stated by your planner.

ZONING - We are seeking out Planning Commission approval for the Open Space development with the required 15 day public hearing timing.

PERMITTED USE- The use is per the approved use of Single Family Home.

PHASING - Phasing is not proposed in the plan.

INTENT - The proposed development is Open Space due to the large amount of natural features including woodlands and wetlands we are looking to maintain in the proposed development. No recreational open space is proposed in the development.

ELIGIBILITY - This site meets the eligibility per the Zoning Ordinance by being both R-4 and having City water and Sewer.

A bonafide plan has been submitted understanding zoning configuration showing that the proposed development meets the allowable 15 lot configuration in a standard development omitting lot 10 due to the drainage easement crossing.

DESIGN - We meet the required open space per the ordinance. Please see the 2 open space exhibits in the current submittal to document all the site layout and open space.

LOT AREA- The lot reductions meet the requirements of not exceeding 80% of the standard zoning lot area. Please see lot chart on sheet S1 of the submitted site plans.

SETBACK- The lot building setbacks meet the requirements open space setbacks. Please see lot chart on sheet S1 of the submitted site plans.

MODIFICATIONS-To maintain and protect as much existing open space of wetlands and woodlands we are requesting a lot width reduction from 80' to 70' which is permitted in the proposed open space use Section 3.30.

OPEN SPACEThe proposed open space is accessible by all lots within the proposed development. In addition it is connected to the open space in the adjacent subdivision to the North and the existing parcel to the South of the proposed development. In addition the Open space preserves a great deal of natural features as the purpose of the open space option requires.

CONNECTION - The internal sidewalks are connected to the public sidewalks. **OPEN SPACE PRESERVATION -** Plans meet the ordinance zoning requirements

RESTRICTIONS – No restrictions necessary – units are single family.

PERMANENT OPEN SPACE MAINTENANCE

The Conceptual Conservation Easement have been submitted for City Attorney review as required. The Applicant will provide woodland and wetland conservation easements as part of the Conservation Easement. The application will preserve all developed recreation areas as required.

RESOURCE INVENTORY

Information is provided as stated in the preliminary site plans.

REVIEW PROCEDURES

The site public hearing was held on June 14th.

HEIGHT, BULK, DENSITY AND AREA LIMITATIONS

- The Density meets Ordinance
- The minimum lot area meets the Open Space Preservation Option
- The minimum lot width meets the Open Space Preservation Option
- The Building setbacks meet the Open Space Preservation Option
- The maximum % of lot area covered meets the Zoning Ordinance with 12.4% maximum building coverage and this will be added to the final site plans.
- The minimum floor area and building height will meet code when reviewed with the building department.
- The frontage on a public street meets the required.
- The lots meet the Area and dimensional requirements of the Zoning Ordinance.
- There are no additional setbacks required for the development
- There is no time when a side yard abuts a street or residential district.
- We are providing a 25' setback from the flagged wetland at everyplace on the plan, however, we are proposing a portion of the 25' setback into the lots with a conservation easement. This will be an exhibited and recorded conservation easement. In addition, we are proposing signs spaced along the proposed conservation easement prohibiting any fertilizer or vegetation disruption beyond that point.
- The site meets Block requirements of not exceeding 1,400 feet.
- No lot abuts a secondary thoroughfare
- The depth to Width ratio of each lot meets the requirements of the Zoning Ordinance.
- All lots abut a street and lot lines are at or close to right angles to the street as required.
- We have provided 2 ingress egress locations into the site. We are requesting a
 deviation from additional ingress egress due to site difficulties to be approved
 administratively.

From this point on the letter reflects the reviews done from the consultants which letters did not changes from previous reviews.

TOPOGRAPHIC CONDITIONS:

- No lot is proposed to extend into the floodplain which is located in the southeast corner of the property where no proposed disruption is to occur.
- Landscape Plan has been provided. There are a few landscape waivers which are being requested. Please see the Landscape response letter for these requested waivers and response to the other items from the landscape review.
- We have provided the existing wetlands which were flagged by Brooks Williamson and the wetland report. We have designed the site per the Open Space Development option to protect as much of the wetlands as possible. Please see our specific response to the wetland review in the wetland section of this letter.
- No man made features exist on the proposed site for development.
- The open space provided meets the requirements of the Zoning Ordinance for an open space development.
- A 40′ non-access greenbelt will be shown on sheet 1 of the final site plan. There will be more than 250′ from the edge of Taft Road to the nearest lot making more than enough space for the 40′ greenbelt along Taft Road.
- All surrounding zoning is the same as the subject zoning; therefore, no special screening requirements are provided.

SIDEWALK REQUIREMENTS

- We are providing a 6' wide walk/or boardwalk along Taft Road as required. Detailed grading and cross section will be provided on the final site plans.
- Sidewalks within the development are proposed most of the site proposes sidewalks on both sides, however, the crossing of the wetland out to Taft from the end of the lots we are proposing a sidewalk only on one side of the road. The purpose for this is due to the additional wetland filling which would be required and would further disrupt the natural features of the lot. In addition, the additional filling may require wetland mitigation per the required ordinance. We are requesting a DCS variance for this additional sidewalk. The neighboring subdivision to the North also received a waiver due to the encroachment and filling which would be required into the wetlands.

ADDITIONAL REQUIREMENTS

- The applicant will work with the City and DTE to get an entrance lighting plan to meet the City's requirements as well as show the proposed location of the monument sign to verify no special variances will be required. We would request the Planning Commission allow us to work with the City's Administration to get a plan done and approved and not hold up site plan approval.
- No street names are required as the site proposes the extension of a previously approved road and no new roads are proposed.
- Applicant will the proposed cost of the new homes and site improvements prior to final site plan approval as well as estimated sale price of the new proposed homes in the development.

LEGAL REQUIREMENTS

- No property split or recombination is requested with the current submittal.
- We understand that the entry sign to the proposed development needs to be shown on the landscape plans both size and location to determine if any variances will be required

with the landscaping requirements. The applicant and their landscape architect will provide detailed sign information which meets the ordinance prior to final site plan approval.

- A Master Deed is being worked on by applicant's attorney. We hope to have this submitted soon. We will work with the City Administration to meet the requirements of the City for the Master Deed of the proposed subdivision.
- We understand that Easements exhibits drafts must be submitted and approved by the City Officials for the following will be required prior to obtaining final site plan approval:
 - Wetland Conservation Easement Exhibit
 - Woodlands Conservation Easement Exhibit
 - o Open Space Conservation Easement Exhibit
 - o Wetland 15' Buffer Easement Exhibit
 - Greenbelt Easement Exhibit
 - o Storm Water Detention Easement Exhibit
 - o Sanitary Sewer Easement Exhibit
 - Watermain Easement Exhibit
 - o Road Right of Way Easement Exhibit

PLAN ENGINEERING REVIEW CENTER REPORT (dated May 31, 2017)

General

- 1. The City standard detail sheets will be provided with the Final Site Plan/Construction Plans as required for final construction approval.
- 2. Final Construction Plans will have separate sheets for Grading, Storm, Watermain, Sanitary Sewer and Paving due to the additional items which will be added to the plans.

Water Main

- 3. The proposed centerline of said watermain is exactly 7' from the right of way as requested to be in previous reviews. It is our understanding that a 3' additional easement will be required to maintain 10' from the centerline of said watermain. We want to make sure that adequate easement is provided if any future restoration is required. An easement for any encroachment of the 10' into the lots will be provided.
- 4. MDEQ water permit application with full watermain construction drawings will be submitted upon completion once the project has City Planning Commission and Council approval.

Sanitary Sewer

- 5. We believe the current design will allow all but (worst case scenario) 4 homes into said to sanitary via gravity. We believe it is a better option for the City to have an ejector pump with hung plumbing in these 4 homes than to have the City responsible for grinder pumps on all 15 homes. However, we will design the sanitary to meet the requirements of the City's Water and Sewer Department Engineering Standards.
- 6. Once the sanitary construction plans meet the approval of the City's Water and Sewer Department whether gravity sewer or low pressure sewer we will submit 7 sets of approved construction drawings to the City with a completed MDEQ Part 41 application.

Storm Sewer

7. We will change the location of the for connection of the storm sewer into Detention Pond #2 to between Lots 13 and 14 as recommended. This will be completed on the Final Site Plan/Construction plans where we can also use the expected storm water flow to size the pipes. Thank you for your recommendation.

Storm Water Management Plan

- 8. We understand that for final engineered site plan/construction plans the required Storm Water Ordinance and Chapter 5 of the new Engineering Design Manual must be met. The current plans are an overview design to show that the ordinance can be met in the current design.
- 9. As requested a chart will be added to the plans for the final construction plans depicting the c-factor/impervious factor for all wetlands both pre- and post-construction.
- 10. We have provided as much landscape buffer as possible for both Lots 9 and 14 as well as to the property to the South. We were unable to maintain the full 25' landscape buffer; Therefore, we are requesting a waiver for the 4 areas as shown in the chart below:

	Provided	Variance
		(distance requested)
Lot 9 – Detention Pond #1	16′	9′
Lot 14 - Detention Pond #2	24'	1'
South of Detention Pond #1	7'	18'
South of Detention Pond #2	10'	15′

Paving & Grading

- 11. We understand that there will be retaining wall required along the proposed 6′ walk on Taft Road if concrete walk is proposed. This pathway will be designed as part of the Final Construction plans and some may have to be a boardwalk. Either way we will work with the City if the design of the pathway and/or retaining wall to meet the City Requirements. Finally, we will apply for a permit from the Building Department of the installation of said walk.
- 12. As required the standard road cross section for the entire 60' proposed right of way will be shown with the pavement cross section on the final construction plans. All paving will be per City requirements.
- 13. The proposed relocation of the power pole will be specified in distance from the proposed edge of road for relocation purposes.
- 14. On the final Construction drawings we will be lowering the proposed finished floor grades for Lot 15 so it is just high enough to connect into the gravity sanitary sewer without hung plumbing. In addition, the proposed house on Lot 1 was set slightly higher than the existing house on Lot 10 of the subdivision to the north because the grade raises a great deal to the proposed building setback area from the adjacent lot and in addition, our goal is to provide gravity sanitary service to Lot 1 without hung plumbing. We do not believe the difference between these lots is extreme, the

- topography was provided prior to Lot 10 house being built. The Final Site Plan will have finish floors of Lot #10 to show the finish floors as being comparable between Lot 1 on the subject site and Lot 10 of the neighboring site.
- 15. The proposed walk is proposed to cross the street with the same cross section as the road paving. In addition, the walk crossing identifies an ADA compliant ramp. This will be well documented on the final site plan submittal with the necessary pavement details.
- 16. Enclosed with this submittal is a copy of the filled out request for variance. We will be submitting this form in addition to the Community Development. In addition we are enclosing a 8.5"x11" drawing showing the additional impact on the wetlands from the current design. We would request that the Community Development department, engineering department and the Planning Commission uphold our request for this variance due to the added disruption to the natural features of the site.
- 17. We are requesting a stub street requirement waiver for the street being extended to the property to the south of subject development. The area which would be the optimum location is a heavily wooded area with many combined wetlands via culverts.

<u>Floodplain</u>

18. A small area of Flood Plain Zone X is on the southeast corner of the project site, however, no grade changes or disruption is proposed in the area near this portion of Zone X.

Soil Erosion and Sediment Control

19. We understand that a SESC permit is required for the site. The SESC plan and details will be submitted with the final site plan and will meet the requirements of the City.

Off-Site Easements

20. No offsite easements are required for the proposed Site Plan with regards to utilities, however, applicant is requesting a waiver or variance for the portion of the 25' detention pond landscape area which is offsite on the property to the south. A variance application has been completed and is included in this submittal.

Items to be submitted at time of final site plan submittal

- 21. Our office will submit a letter with the final site plans itemizing all changes made to address the items above in the final site plan submittal and specifying the sheet that the revision can be found on.
- 22. Our office will submit an itemized construction cost estimate with the Final site Plan submittal to determine plan review and construction inspection fees. The cost will be itemized for the civil site development costs.
- 23. Draft copies of all utilities, the most recent title work and legal escrow funds will be submitted to Community Development Department for approval with the Final Site Plans prior to being executed.
- 24. All requests for variances from the City of Novi and Construction standards have had submitted variances with this letter and will be requested when appearing before City Council.
- 25. A draft copy of the maintenance agreement for the storm water facilities, as outlined in the Storm Water Management Ordinance, will be submitted as part of the Final Site Plan

- package. Once approval is granted of the maintenance agreement will be recorded with the Register of Deeds.
- 26. A draft copy of the conservation easement will be submitted for approval to the Community Development Department.
- 27. A draft copy of the watermain easement to be constructed will be submitted to the Community Development Department.
- 28. A draft copy of the sanitary sewer easement to be constructed will be submitted to the Community Development Department.
- 29. A draft copy of the storm sewer and surface drainage easement and onsite storm water storage will be shown and provided on the Exhibit B Drawings as part of the Master Deed.
- 30. No offsite utility easement is proposed with the current development.
- 31. A pre-construction meeting will be required after the final site plan have been approved, but prior to any onsite construction. A meeting will be setup at that time with Ms. Marchioni.
- 32. We understand that no onsite construction can commence until the final site plan is approved and the grading permit has been issued at said pre-construction meeting.
- 33. A SESC Plan will be submitted with Final Site Plan for approval and understand no work onsite can commence until the SESC permit is issued by the Community Development Department.
- 34. An NPDES permit will be applied for once SESC plan has been approved and permit issued, but prior to any onsite work.
- 35. A Right of Way permit for proposed paving within Taft Road right of way will be applied for and received prior to any work commencing in said right of way.
- 36. We understand that a permit from the MDEQ for the watermain must be obtained before final approval of the site construction.
- 37. We understand that a permit from the MDEQ for the sanitary must be obtained before final approval of the site construction.
- 38. We understand that a permit from the MDEQ is required for all wetland filling as well as wetland discharge. This permit has been applied for and will be issued prior to final site plan approval.
- 39. We understand that the construction cost estimate submitted as part of the final site plan package will determine the required Construction Inspection fees and must be paid in full prior to the pre-construction meeting.
- 40. We understand that a storm water performance guarantee must be posted at the Treasurer's office according to the Management Ordinance.
- 41. We understand that an incomplete site work performance guarantee as required in the Performance Guarantee Ordinance is required to be posted at the Treasurer's office.
- 42. We understand that a street sign financial guarantee will be required to be posted at the Treasurer's office.
- 43. We understand that any and all retaining walls proposed onsite must have permits obtained by the Community Development Department prior to approval.

- 1. A 4' tall and 4' wide berm is required along the entire frontage of the property, however, we are requesting a waiver from this requirement due to the existing wetland and vegetation of the area at the frontage of the site.
- 2. As required 5 evergreen or deciduous trees as well as 8 subcanopy trees are required and have been provided.

Street Trees Required

- 1. Per the length of the frontage on Taft 5 deciduous trees are required along Taft, however the existing wetland extends the entire frontage of Taft Road, therefore, we are requesting a waiver from the required trees.
- 2. Per the proposed lot frontages on Danya's Court 33 trees are required. 44 Street trees have been provided; 33 for the street tree requirement and an additional 11 for the woodland replacement trees.

Storm Basin Landscape

- 1. The required number of large shrubs has been provided around the detention pond.
- 2. The Clethra alnifolia will be replaced on the final site plan landscape plans to a species native to Michigan which is on the approved plantings list for the City of Novi.

Transformer/Utility Box/ Fire Hydrant Plantings

- 1. The utility box screening have been provided.
- 2. Trees are located the required minimum of 10' from utility structures and a note on the plan stating the required spacing has been provided for contractor use.

Revisions to be completed on the final Landscape Site Plan are as follows:

- The Clethra alnifolia around the detention pond will be replaced with a species native to Michigan and on City of Novi approved plantings.
- The Final Landscape Site Plans will be Signed and Sealed by a Registered Landscape Architect as required.
- The revised final Landscape plans will show all tree tag labels on L-2 in a legible weight.
- The revised final Landscape plans will show tree fencing for tree #152 since it is being saved for credit.
- Any proposed monument sign location, size and materials to be shown on revised site landscape plans.
- A landscape cost estimate per the recommended costs will be completed and submitted with the final site landscape plans.
- An irrigation plan will be submitted with final landscape site plans.

ECT WETLAND REVIEW (dated May 4, 2017)

- 1. a. Final Engineered Site Plans will provide all Area in Square feet and volume in cubic yards of all wetland impacts both permanent and temporary. Volume will be added to chart as requested on the final Site Plan.
 - b. Final Engineered Site Plans will provide Area of filling in the 25' wetland buffer area.

- c. Final Engineered Site Plans will provide area of filling and volume of filling in the 25' wetland buffer setback both permanent and temporary.
- 2. We understand the concern of ECT of the proposed fill into the 25' wetland buffer of Wetland E. Please understand that the proposed grading on the North side of the site specifically 6 lots which rear yards are encroaching into the 25' landscape buffer. The current grading plans being proposed show absolutely no fill being proposed in the 25' landscape buffer of Wetland E. Furthermore, we are proposing a conservation easement to prevent any filling in the future into Wetland E or into the 25' wetland landscape setback.
- 3. The final site plans will depict any location in which the 25' wetland landscape buffer will have fill and if any fill is proposed the plan will specify that the restoration will use native seed mix rather than common grass seed or sod (seed mix will be specified on the final landscape plan).
- 4. A wetland conservation easement will be submitted for review and approval prior to being included in the master deed and recorded with the property.
- 5. A wetland fill application is being submitted to the MDEQ for the small areas of wetland fill as well as storm water outlet into said wetlands. A copy of the approved permit will be submitted to the City of Novi prior to final site plan approval.

ECT WOODLANDS REVIEW (dated May 4, 2017)

- 1. The current existing tree plan will be reviewed to verify that all trees listed on the tree list are shown on the plan view and any necessary revisions will be shown on the final site plan.
- 2. The tree removals will be reviewed to verify the Landscape plan is consistent with the Tree list in terms of removal vs. preservation.
- 3. Woodland replacement trees will be relocated into open space rather than in the lots as required.
- 4. Detailed Woodland replacement tree calculations will be provided on revised plans.
- 5. We understand that a Woodland Replacement financial guarantee for the replacement trees at a cost of \$400/tree.
- 6. We understand that the Applicant will be required to pay the City of Novi Tree fund at \$400/credit for any Woodland replacement tree credit that cannot be placed onsite.
- 7. We understand that once the Woodland Replacement trees have been planted and approved that the performance guarantee will be returned and at that time a bond of 25% of the original Woodland replacement material will then be kept for a period of 2-years to verify successful tree replacement installation.
- 8. A woodland preservation/conservation easement exhibit will be submitted for approval by the City and once approved by the City will be recorded with the Master Deed for issuance of the City of Novi Woodland permit.
- 9. We understand the replacement materials must not be located within 10' of any proposed structure and or over underground utilities or within their associated easement. We also understand the tree spacing must also meet the requirements of the City of Novi Landscape Design material and spacing Chart.

AECOM REVIEW (dated May 26, 2017)

- 1. Dimensions at the entrance radii and driveway widths will be provided on Final Site Plans.
- 2. Dimensions for the tapers and radii at the entrance off of Taft Road will be provided on the Final Site Plans to verify they meet City of Novi requirements.
- 3. Site Distance in both directions from the proposed drive entrance onto Taft will be provided on the Plan to verify they meet with City of Novi requirements.
- 4. We are requesting a waiver for the drive spacing between the proposed Danya's and the school driveway on the east side of Taft due to the difficulty in having the drives directly across from each other is hindered by the large wetland across from the school drive.
- 5. We will provide the proposed dimension from Danya's centerline to the residential driveway to the south on the final site plan.
- 6. Site access drives meet the requirements of the City of Novi.
- 7. All dimensions of entrance and exit tapers in relation to the existing left turn school passing lane will be shown on the final site plan as required.
- 8. The proposed plantings at the entrance of Danya's from Taft will be reviewed to verify that the 25' site triangle is not interfered and the landscaping will be updated accordingly will be completed to maintain the 25' sight triangle and shown as such on the final site plans.
- 9. A signage and pavement marking plan will be submitted as necessary with the final site plans.

FIRE MARSHAL COMMENTS – April 24, 2017 Review

We understand that all fire hydrants must be in place and operation during any building instruction.


If you have any further questions please feel free to contact our office.

Sincerely,

Michelle C. Spencer Project Engineer

File

Planner Response Letter August 17, 2017 Page 12 of 12



4700 Cornerstone Drive White Lake, MI 48383 Phone: (248)714-9895 Fax: (248)694-9222

Email: info@powelleng.net

August 17, 2017

Ms. Sri Ravali Komaragiri, Planner Ms. Barb Mcbeth, City Planner City of Novi Engineering Department 45125 W. Ten Mile Road Novi, MI 48375

RE: Proposed Novi Taft Knolls III – Waiver and Variance Request Letter

PSP #16-67; PE Job #16-472

Dear Ms. Sri Ravali Komaragiri:

The waivers being requested are as follows:

- Allowing the rear of Lots 3, 4, 5, 6 and 7 to encroach on the 25' setback of Wetland E by 2' to 19.8'. The rear yard building setback is proposed at 35' maintaining more than 15' from the building setback line to the 25' wetland setback line. We are proposing a Conservation easement in the rear of those lots as shown on the plans.
- Allowing the rear of Lot 15 to encroach on the 25' setback of Wetland A by 24'. The rear yard building setback is proposed at 35'. This provides more than 10' from the rear building setback line to the 25' wetland setback line. We are proposing and 10' on the side of lot 15 in addition keeping this 25' wetland buffer outside of the building setback. We are proposing a Conservation easement in the rear and side of this lot as shown on the plans.
- We are requesting a waiver for the stub street to the property to the south. It would be difficult to provide a stub road with the woodlands and wetlands along the southern property line.
- We are requesting a landscape waiver for the Right-of-Way greenbelt berm along entire frontage of Taft Road. The berm would cause major disruption to the existing wetlands and vegetation.
- We are requesting a landscape waiver for the 5 trees along Taft Road due to the lack of space between the walk and the edge of road. There is a great deal of existing vegetation between edge of Taft Road and the nearest buildable lot.
- We are requesting a waiver for the required spacing between the residential driveway south of the proposed development and the between the development and the school drive north of the proposed development. Unfortunately, there was no way to provide the proper distance due to existing wetlands. We would request the waiver due to the low expected traffic of the development due to the small size.


Variances requested (application attached):

- 1. The applicant is requesting a variance from the requirement of putting walks on both sides of Danya's Way due to the additional wetland filling and disruption see plan.
- 2. We are requesting a 1' variance for Lot #14 for the 25' detention pond #2 setback. This maintains 34' from the highest possible water elevation of detention pond #2 to the building setback line as well as 24' to the highest possible water line to the proposed lot line for Lot #14.
- 3. We are requesting a 9' variance for Lot #9 for the 25' detention pond #1 setback. This maintains 26' from the highest possible water elevation to the edge of the building setback line as well 16' from the highest possible water elevation to the edge of proposed Lot #9.
- 4. We are requesting a variance for the 25' detention landscape area for the area of it that overlaps to the property to the South.

Sincerely,

Michelle C. Spencer Project Engineer

File



Komaragiri, Sri

From:

Sent: Tuesday, July 25, 2017 9:18 PM

To: Komaragiri, Sri

Subject: Re: Taft Knolls III-Planner Contact

Follow Up Flag: Follow up Flag Status: Completed

Hi Sri.

Please pass along this message to whoever should be reviewing this matter. Thank you for your assistance.

Re: TAFT KNOLLS III JSP 16-67

Subject Property Parcel ID: 50-22-22-153-013

Dear Planning Commission:

I am writing to state my opinion of the Taft Knolls III development being considered during a coming meeting.

I <u>object to</u> the request to develop the property, because I am concerned with the burden that might be placed on the public at large and the nearby homeowners in Taft Knolls I and II, in particular with respect to 1) Construction traffic, 2) Safety to the kids playing in the subdivisions; 3) Home Security due to construction contractors entering our subdivision; 4) Tree removal, and 5) Timely completion.

1) My first concern relates to construction traffic on the existing portion of Jacob Drive, Danyas Way, and Sedra Ct. In the recent months, vehicles related to preliminary work on the property have accessed the property via Jacob and Danyas Way. The subject property has an established driveway off of Taft Road. Any GPS mapping of the address of the property should lead to this driveway. Therefore those vehicles we have seen must have been specifically instructed to access the property via Jacob Drive and the existing portion Danyas Way rather than via the Taft Road driveway. I object to such improper usage of our existing roads within Taft Knolls I and II.

I object that the proposed site plan has anything related to do with Taft Knolls. JSP16067 must have its own property name that has nothing related with Taft Knolls, and must not access the roads to the two existing and completed subdivisions. The proposed site plan's developer must be required to use the existing driveway off of Taft Road as its construction entrance. I request a "No Construction Traffic" sign be posted at Jacob Drive and that a "No Construction Parking" sign be posted at Danyas Way and Sedra Court respectively. Traffic violation ticket should be issued if construction vehicles access or park within our subdivision.

- 2) We are very concerned that the construction vehicles may put the kids of our neighborhood at risk if they access our existing roads with Taft Knolls I and II.
- 3) Construction vehicles and endless unknown contractors entering the two completed communities (Taft Knolls I and II) also put our properties at risk. In the first four months of 2017, there have been already nine daytime home break-ins occurred within Novi City. Allowing constructions vehicles to enter our neighbors

would give the burglar the opportunity to pretend to be a contractor, and then break into a house when he observes homeowners' schedule and knows when the homeowners are not at home. We do NOT open the door for such risks. In the past, when the subdivision was in the process of being finished for Taft Knolls II, we had already experienced increase traffic to our existing homes by both contractors needing to borrow our water, and others who are interested in checking our homes for model purposes (even when we are not models). This type of activity in addition to the recent home break ins puts us at an unnecessary risk.

- 4) My concern as it relates to the tree removal on the property. This property has many old and developed trees. Many of these trees are spaced closely together which limits their diameter. Thus, the tree survey based on diameter does not effectively capture just how dense and well established the woodlands on this property are. Additionally, the plans do not seem to accurately represent the amount of tree loss on lots 1, 8, and 15. I would request that the tree survey and expected tree loss be verified for lots 1, 8, and 15 to ensure that the city tree fund is being compensated appropriately.
- 5) My final concern relates to the timely completion of this new phase of the neighborhood. The owner of the property is the same one who completed Taft Knolls II, and it has taken him many years with a few times of extensions to complete our subdivision. We all have experienced long time of painful experience in just getting the developer to complete the common areas and sidewalks. We do not want to be back to living in the extended process of a neighborhood that is again in process of construction, when we have already endured this for a number of years. We do not want to deal with this developer any more and we do not feel we should have to experience his build process again inadvertently as he bumbles his way through another development for many more years.

Our families deserve to be left in peace in our neighborhood that has finally been completed. It is quite possible for the builder to continue his work, but do not do in a fashion that connects our homes to his new work. We've been through enough of his efforts, please do not put us through it again.

Sincerely,

Amy Wang Danyas Way

On Tuesday, July 18, 2017 10:28 AM, "Komaragiri, Sri" <skomaragiri@cityofnovi.org> wrote:

Hi Amy,

This is Sri. When the project goes to Planning Commission, the agenda and packet will be posted on this webpage. Planning Commission meets every 2nd and 4th Wednesday. The agendas are posted the Friday before the meeting.

http://www.cityofnovi.org/Agendas-Minutes/Planning-Commission/2017.aspx

You can send an email or drop your comments at our 'Community Development' department located at 45175 Ten Mile Road.

Feel free to contact me if you have any concerns. If you want to look at the plans, please give me a call before you come in so that I can make myself available.

Thank you, Sri

Sri Ravali Komaragiri| Planner

City of Novi | 45175 Ten Mile Road | Novi, MI 48375 USA t: 248.735.5607 f: 248.735.5600

<u>cityofnovi.org</u> | <u>InvestNovi.org</u>
To receive monthly e-news from Novi or follow us on Facebook, <u>click here</u>.

Re: TAFT KNOLLS III JSP 16-67

10 July 2017

Dear Planning Commission: 45175 W. Ten Mile, Novi, Michigan 48375. 248-347-0475 248-735-5633 (Fax)

I am writing to support and echo concerns highlighted by Jeff Gedeon that was sent to the planning commission early this month. A copy is Jeff Gedeon letter is attached.

I also have major concerns with 1) construction traffic, 2) tree removal, and 3) timely completion.

In addition to what Jeff Gedeon highlighted, The property requesting deviation has dense forest with mature trees that are part of the current echo system. The current proposal to build 15 houses will significantly change the landscape. I also believe there is some major flaws in how tree survey was done.

Sincerely,

Finhas Hasan

Finhas Hasan

Owner of property 45293 Sedra Court, Novi MI 48375

Attachment: Jeff Gedeon's letter to Planning Commission.

Dear Planning Commission:

I am writing to state my opinion of the Taft Knolls III development being considered during the Jun. 14, 2017 meeting. Please note that I am writing based on my personal position and not in a representative capacity nor as a member of the Taft Knolls II Condominium Association.

I support the landowner's right to develop the property according to the relevant laws and ordinances. However, I am concerned with the burden that might be placed on the public at large and the nearby homeowners in particular with respect to 1) construction traffic, 2) tree removal, and 3) timely completion.

My first concern relates to construction traffic on the existing portion of Danyas Way. In the recent months, vehicles related to preliminary work on the property have accessed the property via Danyas Way. The property has an established driveway off of Taft Road. Any GPS mapping of the address of the property would lead to this driveway. Thus, these vehicles must have been specifically instructed to access the property via Jacob Drive and the existing portion Danyas Way rather than via the Taft Road driveway. This makes me concerned that additional construction traffic will be directed to access the property via Jacob Drive and the existing portion of Danyas Way.

Given that the plans to not provide for a construction entrance, I kindly request that the developer be required to use the existing driveway off of Taft Road as the initial construction entrance. Additionally, once the extension of Danyas Way is completed, I kindly request that the developer be required to use only this extension of Danyas Way (East-West portion, not the existing North-South portion) for all construction traffic. Construction traffic along the new extension of Danyas Way will burden far fewer residents than traffic along the existing portion of Danyas Way and Jacob Drive. I also kindly request that a temporary "No Construction Traffic" sign be posted at Jacob Drive and that a temporary "No Construction Parking" sign be posted at the southern terminus of the existing portion of Danyas Way.

My second concern relate to the tree removal on the property. This property has many old and developed trees. Many of these trees are spaced closely together which limits their diameter. Thus, the tree survey based on diameter does not effectively capture just how dense and well established the woodlands on this property are. Additionally, the plans do not seem to accurately represent the amount of tree loss on lots 1, 8, and 15. I kindly request that the tree survey and expected tree loss be verified for lots 1, 8, and 15 to ensure that the city tree fund is being compensated appropriately.

My third concern relates to the timely completion of this new phase of the neighborhood. I kindly request that the City impose the maximum allowable completion bond against the developer to ensure that the property can be completed/restored should the developer's plans not reach completion. Additionally, I kindly request that the developer be required to complete common areas and sidewalks at an initial stage of development rather than at the conclusion of the development. Similarly, I kindly request that extensions of time be granted sparingly and be accompanied with completion agreements and/or additional completion bonds.

Sincerely, Jeffrey Gedeon, 25458 Danyas Way, Novi



CITY OF NOVI RESPONSE FORM

TAFT KNOLLS III JSP16-67, FOR PRELIMINARY SITE PLAN WITH OPEN SPACE PRESERVATION OPTION, SITE CONDOMINIUM, WETLAND PERMIT, WOODLAND PERMIT AND STORMWATER MANAGEMENT PLAN APPROVAL. THE SUBJECT PROPERTY IS LOCATED IN SECTION 22, SOUTH OF ELEVEN MILE ROAD AND EAST OF TAFT ROAD AND IS ZONED R-4 (ONE FAMILY RESIDENTIAL).

YOUR COMMENTS:

You are invited to attend the meeting and voice your support or objection. If you are unable to attend, you may use this form to reply by mail or fax. Returning this form by mail or fax has as much validity as verbal comments. Information regarding the project is available the Saturday before the meeting date at

http://cityofnovi.org/Agendas-Minutes/Planning-Commission/2017.aspx

Plans are available for viewing during normal business hours at the Community Development Department and also on the table outside the City Council Chambers approximately one hour prior to the Planning Commission meeting. Signed comments will be added to the record of the meeting. Unsigned or anonymous comments WILL NOT be considered. Please return this form prior to 4:00 PM on the day of the meeting to:

Community Development Department 45175 W. Ten Mile, Novi, Michigan 48375 248-347-0475 (Main) 248-735-5633 (Fax)

TO	
Please of	ce attached letter dated 7/17/2017
100 pa	(49A)
2 /	
	A A
SIGNATURE:	1 the second
PRINT NAME:	Lian Tao, Wen Liu
ADDRESS:	15257 Sedra Ct. NOVI

IN ACCORDANCE WITH MCL 125.3103, THE MANAGER OR OWNER OF A SINGLE STRUCTURE CONTAINING MORE THAN 4 DWELLING UNITS OR OTHER DISTINCT SPATIAL AREAS OWNED OR LEASED BY DIFFERENT PERSONS, IS HEREBY REQUESTED TO POST THE NOTICE AT A PRIMARY ENTRANCE TO THE STRUCTURE(S).

Date: July 17, 2017

Re: TAFT KNOLLS III JSP 16-67

Subject Property Parcel ID: 50-22-22-100-012

Dear Planning Commission:

I am writing to state my opinion of the Taft Knolls III development being considered during an upcoming meeting.

I <u>object to</u> the request to develop the property, because I am concerned with the burden that might be placed on the public at large and the nearby homeowners in Taft Knolls I and II, in particular with respect to 1) Construction traffic, 2) Safety to the children playing in the subdivisions; 3) Home Security due to construction contractors entering our subdivision; 4) Tree removal, and 5) Timely completion.

1) My first concern relates to construction traffic on the existing portion of Jacob Drive, Danyas Way, and Sedra Ct. In the recent months, vehicles related to preliminary work on the property have accessed the property via Jacob and Danyas Way. The subject property has an established driveway off Taft Road. Therefore, there is no reason why construction traffic needs to access the property via our subdivision.

The proposed site plan's developer must be required to use the existing driveway off Taft Road as its construction entrance. I request a "No Construction Traffic" sign be posted at Jacob Drive and that a "No Construction Parking" sign be posted at Danyas Way and Sedra Court respectively. Traffic violation ticket should be issued if construction vehicles access or park within our subdivision.

Furthermore, the weight of construction vehicles will put additional burdens on our streets which will cause unnecessary wear and tear on the road surface.

- 2) The primary reason for our concern regarding the usage of our streets to access the development is that they put the children of our neighborhood at risk unnecessarily. The additional traffic of non-residents will increase the likelihood of accidents of which we cannot accept.
- 3) Constructions vehicles and high volume of unknown contractors entering the two completed communities (Taft Knolls I and II) also put our properties at risk. In the first four months of 2017, there have been already nine daytime home break-ins occurred within the city of Novi. Allowing constructions vehicles to enter our neighbors would give the potential burglars the opportunity to pretend to be a contractor, and then break into a house when he observes homeowners' schedule and knows when the homeowners are not at home. We are NOT open to the possibility of such risks. In the past, when the subdivision was in the process of being finished for Taft Knolls II, we had already experienced increase traffic to our existing homes by both contractors using our water and electricity without asking, and potential buyers walking

12 120

through our yards as if we are model homes. This type of activity in addition to the recent home break-ins puts us at an unnecessary risk.

4) My concern as it relates to the tree removal on the property. This property has many old and developed trees. Many of these trees are spaced closely together which limits their diameter. Thus, the tree survey based on diameter does not effectively capture just how dense and well established the woodlands on this property are. Additionally, the plans do not seem to accurately represent the amount of tree loss on lots 1, 8, and 15. I would request that the tree survey and expected tree loss be verified for lots 1, 8, and 15 to ensure that the city tree fund is being compensated appropriately.

The property also borders a protected wetlands. The ecosystem of the wetlands is dependent upon the woodlands as it is the home of various animals. We fear the destruction of the woodlands would have irreversible adverse impact on the protected wetlands.

5) My final concern relates to the timely completion of this new phase of the neighborhood. The owner of the property is the same person who completed Taft Knolls II, after numerous extensions and broken promises. We all had various painful experience in just getting the developer to complete his obligations: as those range from things within our homes to the completion of common areas and sidewalks. I am confident that you can find numerous examples of issues the city of Novi has had with this developer. As past history indicates, we are sure this developer will have the same issues with this new development. With that being the case, we do not want to have any association to this development or have our community be used in this development.

In addition, I object to the naming of this development. JSP16067 must have its own property name that is not associated or related to Taft Knolls – which are existing and completed subdivisions. This is not the case of a follow-up phase to an existing project.

Our families deserve to be left in peace within our neighborhood that has finally been completed. It is quite possible for the builder to continue his work, but not in a fashion that connects our homes to his new development. The request to utilize our subdivision for construction traffic and to align the new developments to our subdivision is an unnecessary burden and risk that we strongly object.

Sincerely,

Lian Tao & Wen Liu

45257 Sedra Ct, Novi

Taft Knolls II