# NOVI cityofnovi.org

#### CITY of NOVI CITY COUNCIL

Agenda Item 1 November 27, 2017

**SUBJECT:** Approval of the request of ROGVOY Architects for Zoning Map Amendment 18.719 to rezone property in Section 23, located on the southwest corner of Grand River Avenue and Meadowbrook Road, from NCC (Non-Center Commercial) and OS-1 (Office Service) to GE (Gateway East). The subject property is comprised of two parcels totaling approximately 9.48 acres. **FIRST READING** 

SUBMITTING DEPARTMENT: Community Development Department - Planning

CITY MANAGER APPROVAL:

#### **BACKGROUND INFORMATION:**

The petitioner is requesting the rezoning 9.48 acres of vacant property located at the southwest corner of Grand River Avenue and Meadowbrook Road, in Zoning Map Amendment 18.719 and JZ17-47 (see attached location map). The rezoning area is comprised of two parcels. The northern parcel is currently zoned NCC (Non-Center Commercial) and southern parcel is currently zoned OS-1 (Office Service). The property is identified as TC Gateway on the Future Land Use Map. The applicant's request is to rezone the property to GE (Gateway East), which is supported by the Future Land Use Map.

A Pre-Application meeting was held for a proposed development plan on October 3, 2017. At that time, staff recommended the applicant apply for a straight rezoning to accommodate the proposed development plans for a new automobile dealership and a service center for Erhard BMW, which could be considered as a Special Development Option in the GE District if the rezoning is approved. As this is not a PRO (Planned Rezoning Overlay) request, the applicant is <u>not</u> bound to a specific development plan after the rezoning has been approved. If the rezoning is approved, any Special Development Option for the property would be considered by the Planning Commission for recommendation to the City Council on the proposed plan, and would be subject to a number of conditions for approval.

The City's <u>Planning</u> staff reviewed the proposed rezoning request and noted that the subject property is recommended for TC Gateway uses on the Future Land Use Map. Additionally, the property is one of the four properties situated at the "entry" of the area for which the GE District is proposed. If rezoned, the subject property would be eligible for consideration of a Special Development Option (SDO) project, which may include or consist of a non-residential use permitted in the Zoning Ordinance, but is not otherwise permitted in the GE District, and would be subject to the criteria provided in the ordinance. The applicant has indicated that if the rezoning is approved, plans will be submitted to allow consideration for the approval of a BMW Dealership and service building (similar use as the Cadillac Dealership on the NE corner of the intersection). The City's professional planning staff recommends <u>approval</u> of the rezoning request for the reasons stated in the attached report.

The City's <u>Engineering</u> staff prepared a review of the proposed rezoning request and found that the requested rezoning to Gateway East will result in utility demands that are

approximately equal to or less than the utility demand if the property were to be developed under the current zoning. Further, the requested rezoning is consistent with the future land use for this location. Therefore, the rezoning would have negligible impact on utility demands.

The City's <u>Traffic Consultant</u> reviewed the Rezoning Traffic Impact Study provided by the applicant and stated the following:

- As indicated by the trip generation analysis, Erhard BMW is projected to produce 2,638 fewer trips than the existing zoning would allow per day, and 2,378 fewer trips than the proposed zoning would allow per day.
- As indicated by the trip generation analysis, Erhard BMW would produce 11 and 15 additional peak-hour trips, respectively (AM/PM) than the maximum allowable density for land-uses under the existing zoning.


The applicant will perform a full-scale Traffic Impact Study at the time of Preliminary Site Plan Review due to the projected increase in the peak hour trips as noted above.

The <u>Planning Commission</u> met on November 8, 2017 and held a Public Hearing with regard to the rezoning request. The Public Hearing responses are attached. Following a brief discussion of the request, the Planning Commission voted to **recommend approval** to City Council to rezone the subject property from NCC (Non-Center Commercial) and OS-1 (Office Service) to GE (Gateway East) for the reasons provided in the staff report.

**RECOMMENDED ACTION:** Approval of the request of ROGVOY Architects for Zoning Map Amendment 18.719 to rezone property in Section 23, located on the southwest corner of Grand River Avenue and Meadowbrook Road, from NCC (Non-Center Commercial) and OS-1 (Office Service) to GE (Gateway East). The subject property is comprised of two parcels totaling approximately 9.48 acres. **FIRST READING** 

Approval is provided for the following reasons:

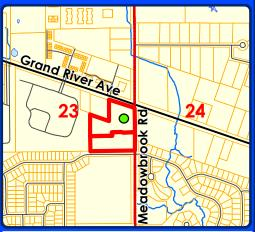
- The rezoning request is consistent with the recommended land use for the subject property in 2016 Master Plan for Land Use, and will be consistent with the existing zoning to the west;
- 2. The rezoning provides an opportunity for developing the subject property in conformance with Master Plan for Land Use recommendations;
- The Master Plan for Land Use objective to foster a favorable business climate is fulfilled by accommodating a rezoning request that will allow a business to make investments in the City of Novi.
- 4. The rezoning would increase combined development potential of two separate parcels which are currently have two different zoning classifications.;
- 5. The rezoning puts a vacant parcel to use and will have no negative impacts on public utilities; and
- 6. The rezoning is the first step in the process; the applicant will still need to seek the required site plan approval for any development project.



## **ERHARD BMW OF NOVI ZONING MAP AMENDMENT 18.719**

Location





#### **LEGEND**





## **City of Novi**

Dept. of Community Development City Hall / Civic Center 45175 W Ten Mile Rd Novi, MI 48375 cityofnovi.org

Map Author: Sri Komaragiri Date: 11/3/17

Project: ERHARD BMW ZONING MAP AMENDMENT 18.719 Version #: 1

Fe 0 30 60 120 18

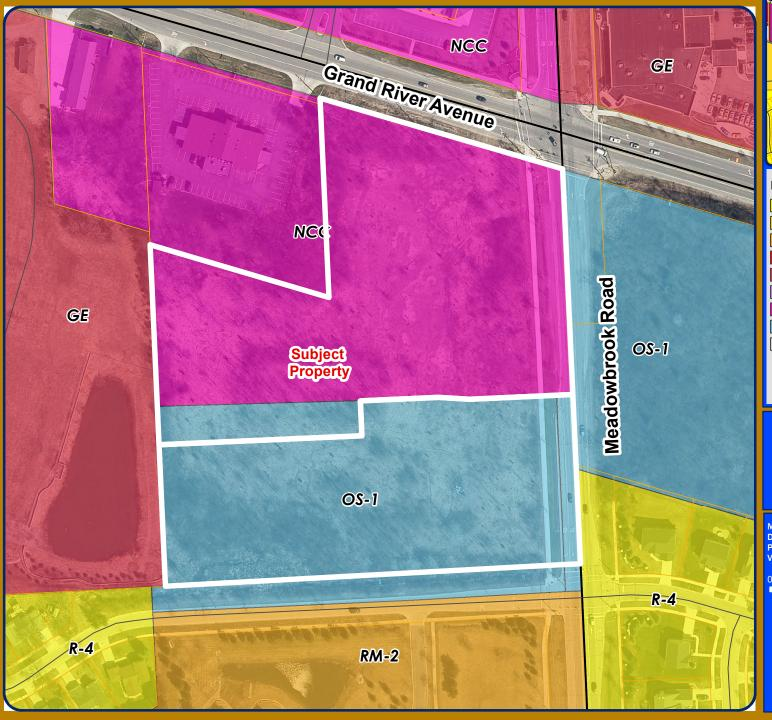


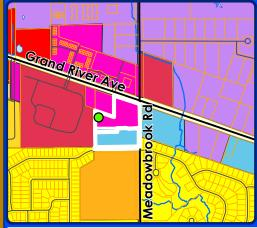
1 inch = 155 fe

#### MAP INTERPRETATION NOTICE

Map information depicted is not intended to replace or substitute for any official or primary source. This map was intended to meet National Map Accuracy Standards and use the most recent, accurate sources available to the people of the City of Novi. Boundary measurements and area calculations are approximate and should not be construed as survey measurements performed by a licensed Michigan Surveyor as defined in Michigan Public Act 132 of 1970 as amended. Please contact the City GIS Manager to confirm source and accuracy information related to this map.

# ERHARD BMW OF NOVI ZONING MAP AMENDMENT 18.719 Zoning





#### **LEGEND**

- R-4: One-Family Residential District
- RM-1: Low-Density Multiple Family
  - RM-2: High-Density Multiple Family
  - B-3: General Business District
  - GE: Gateway East District
    - I-1: Light Industrial District
  - NCC: Non-Center Commercial District
- OS-1: Office Service District
  - P-1: Vehicular Parking District



## **City of Novi**

Dept. of Community Development City Hall / Civic Center 45175 W Ten Mile Rd Novi, MI 48375 cityofnovi.org

Map Author: Sri Komaragiri Date: 11/3/17

Project: ERHARD BMW ZONING MAP AMENDMENT 18.719 Version #: 1

0 30 60 120 180



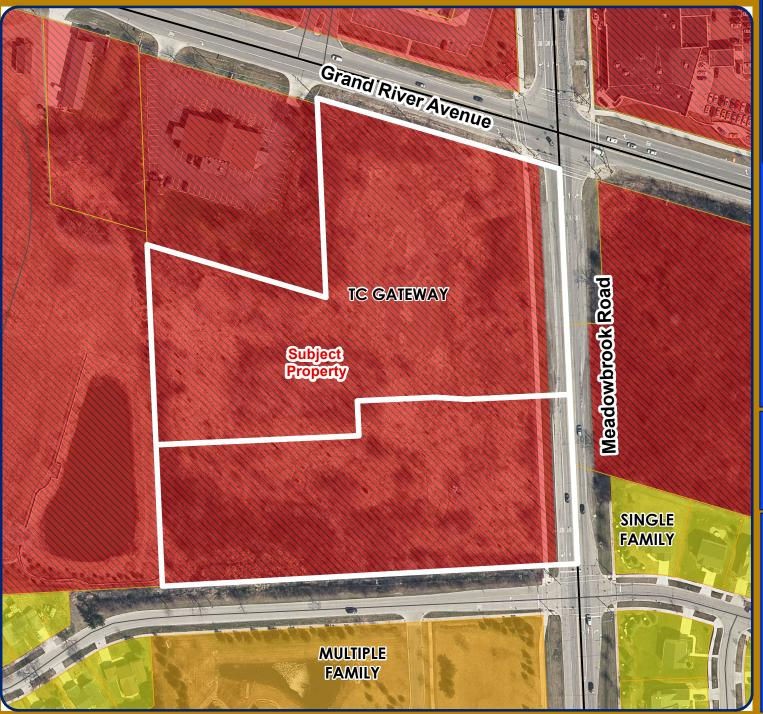
1 inch = 155 feet

#### MAP INTERPRETATION NOTICE

Map information depicted is not intended to replace or substitute for any official or primary source. This map was intended to meet National Map Accuracy Standards and use the most recent, accurate sources available to the people of the City of Novi. Boundary measurements and area calculations are approximate and should not be construed as survey measurements performed by a licensed Michigan Surveyor as defined in Michigan Public Act 132 of 1970 as amended. Please contact the City GIS Manager to confirm source and accuracy information related to this map.

## **ERHARD BMW OF NOVI ZONING MAP AMENDMENT 18.719**

**Future Land Use** 





#### **LEGEND**

**FUTURE LAND USE** 

Single Family

Multiple Family

Community Office
Industrial RD Tech

TC Gateway

Private Park



## **City of Novi**

Dept. of Community Development City Hall / Civic Center 45175 W Ten Mile Rd Novi, MI 48375 cityofnovi.org

Map Author: Sri Komaragiri Date: 11/3/17

Project: ERHARD BMW ZONING MAP AMENDMENT 18.719 Version #: 1

Feet 0 30 60 120 180



1 inch = 155 feet

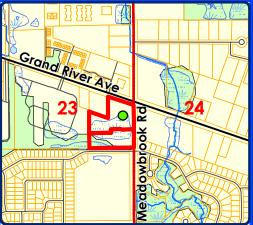
#### MAP INTERPRETATION NOTICE

Map information depicted is not intended to replace or substitute for any official or primary source. This map was intended to meet National Map Accuracy Standards and use the most recent, accurate sources available to the people of the City of Novi. Boundary measurements and area calculations are approximate and should not be construed as survey measurements performed by a licensed Michigan Surveyor as defined in Michigan Public Act 132 of 1970 as amended. Please contact the City GIS Manager to confirm source and accuracy information related to this map.

## **ERHARD BMW OF NOVI ZONING MAP AMENDMENT 18.719**

**Natural Features** 





#### **LEGEND**





**WETLANDS** 



WOODLANDS



## **City of Novi**

Dept. of Community Development City Hall / Civic Center 45175 W Ten Mile Rd Novi, MI 48375 cityofnovi.org

Map Author: Sri Komaragiri Date: 11/3/17

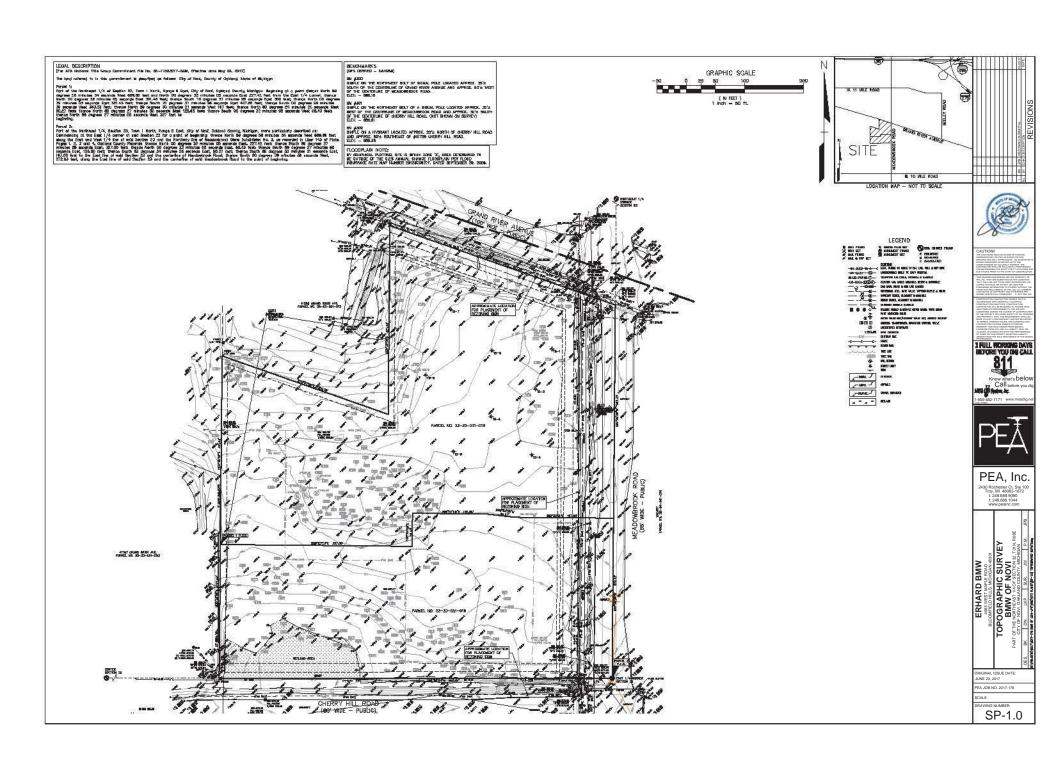
Project: ERHARD BMW ZONING MAP AMENDMENT 18.719




#### MAP INTERPRETATION NOTICE

of 1970 as amended. Please contact the City GIS Manager to confirm source and accuracy information related to this map.

SITE PLAN
(Full plan set available for viewing at the Community Development Department.)







#### PLAN REVIEW CENTER REPORT

October 30, 2017

## **Planning Review**

Erhard BMW of Novi JZ 17-47 with Rezoning 18.719

\_\_\_\_\_\_

#### **Petitioner**

Rogvoy Architect, PC

#### **Review Type**

Rezoning Request from NCC (Non-Center Commercial) and OS-1 (Office Service) to GE (Gateway East).

#### **Property Characteristics**

Fluperty Characteris	tics .					
Section	23	23				
Site Location	Southwest corner of Grand River Avenue and Meadowbrook Road; 50-22-23-251-018 and 22-23-251-019					
Site School District	Novi Comr	munity School District				
Site Zoning	NCC (Non-	Center Commercial) and OS-1 (Office Service)				
Adjoining Zoning	North NCC: Non-Center Commercial					
	East	OS-1: Office Service				
	West GE: Gateway East					
	South	outh RM-2: High-Density Multiple-Family Residential				
Current Site Use	Vacant					
	North	Residential/Commercial (Gateway Village)				
A di a inim m I la a a	East	Vacant				
Adjoining Uses	West	Multi-family Residential (Huntley Manor))				
	South	Senior Living (Meadowbrook Commons)				
Site Size	9.48 Acres					
Plan Date	October 09, 2017					

#### **Project Summary**

The petitioner is requesting a Zoning Map amendment for 9.48 acres of property located at the southwest corner of Grand River Avenue and Meadowbrook Road (Section 23) NCC (Non-Center Commercial) and OS-1 (Office Service) to GE (Gateway East). The applicant states that the rezoning request is necessary for a possible car dealership and service center, which could be considered as a Special Development Option in the GE District once the rezoning is approved.

The applicant met with the planning staff to discuss the process and determined to apply for a straight rezoning as the proposed rezoning category is supported by the Future Land Use map recommendation for the subject property. As this is not a PRO (Planned Rezoning Overlay) rezoning, the applicant is not bound to develop a specific plan after rezoning has been approved.

#### Master Plan for Land Use

The Future Land Use Map of the 2016 City of Novi Master Plan for Land Use identifies this property as Gateway East. The proposal would address the general goal for "Economic Development" listed in Master Plan for Land Use by fulfilling the following objective:

Rezoning: Planning Review

1. <u>Objective:</u> Retain and support the growth of existing businesses and attract new businesses to the City of Novi.

#### **Development Potential**

The subject property is comprised of two parcels. The north parcel is approximately 5.61 acres and is zoned NCC (Non-Center Commercial) and the south parcel is approximately 3.87 acres and is zoned OS-1 Office Service district. Both parcels contain a majority of wetlands in a crucial location that limits the available land for development, if developed individually. OS-1 allows a variety of office service uses such as office buildings, personal service establishments, and daycares etc. Non-Center Commercial permits uses such as retail, offices, instructional centers, and elderly housing. Given the topography, shape and different permitted uses, the parcels have better development potential if combined into one.

#### **Compatibility with Surrounding Land Use**

The following table summarizes the zoning and land use status for the subject property and surrounding properties. The subject property is one of the four properties situated at the "entry" of the area for which GE district permission is provided herein, i.e., the four properties at the intersection of Grand River Avenue and Meadowbrook Road (having frontage on both roads), the City Council following the recommendation of the Planning Commission, shall be authorized to approve an SDO project which includes or consists of a non-residential use permitted elsewhere in this Zoning Ordinance but not otherwise permitted in the GE district, on the condition that such use meets all criteria listed in Section 3.12.2.A.ii

Land Use and Zoning: For Subject Property and Adjacent Properties

		Master Plan	Trioperty and Adja	
	Existing Zoning	Land Use Designation	Existing Land Use	Compatibility
Subject Property (two parcels)	NCC: Non- Center Commercial OS-1: Office Service	TC Gateway	Vacant	More potential when combined together
Northern Parcels (across Grand River Avenue)	NCC: Non- Center Commercial	TC Gateway	Residential/ Commercial (Gateway Village w/ consent judgement)	Existing consent judgement allows for expansion to existing multi-family residential development
North East Corner	GE: Gateway East	GE: Gateway East	Auto-dealership	Similar use as the expected proposed use by the applicant for the subject property
Eastern Parcels (across Meadowbrook Road)	OS-1: Office Service	TC Gateway	Vacant	Can be developed under permitted OS-1 zoning or can be rezoned to GE
Western Parcels	GE: Gateway East	TC Gateway	Multi-family Residential (Huntley Manor)	Under construction
Southern Parcels (across Cherry Hill Road)	RM-2: High- Density Multiple-Family Residential	Multiple Family	Senior Living (Meadowbrook Commons)	Unlikely to change

Rezoning: Planning Review

The surrounding land uses are shown in the above chart. The compatibility of the proposed rezoning with the zoning and uses on the adjacent properties should be considered by the Planning Commission in making the recommendation to City Council on the rezoning request.



**Existing Zoning** 

**Future Land Use** 

#### **Comparison of Zoning Districts**

Related sections of the zoning Ordinance that pertain to the existing zoning (NCC and OS-1) and proposed zoning are attached to this review letter for reference.

	NCC: Non-Center Commercial (Existing)	OS-1: Office Service (Existing)	GE: Gateway East (Proposed)	
Principal Permitted Uses	See attached 3.1.20.	See attached Sec. 3.1.21.	See attached 3.1.16	
Special Land Uses	See attached 3.1.20.	See attached Sec. 3.1.21.	See attached 3.1.16	
Minimum Lot Size	2 acres	Determined by off-street parking, loading, greenbelt	2 acres	
Minimum Lot Width	200 feet	screening, yard setback or usable open space requirements	200 feet	
Building Height	25 ft. or 2 stories whichever is less	30 ft.	35 ft. or 2 stories whichever is less	
Building Setbacks	Front: 40 feet Rear: 20 feet Side: 20 feet	Front: 20 feet Rear: 20 feet Side: 15 feet	See Section 3.11: GE Gateway East District Required Conditions	
Parking Setbacks	Front: 20 feet Rear: 10 feet Side: 10 feet	Front: 20 feet Rear: 10 feet Side: 10 feet		

#### **Engineering**

The Staff Engineer has reviewed the rezoning request and summarized that the requested rezoning to Gateway East will result in utility demands that are approximately equal to or less than the utility

Rezoning: Planning Review

demand if the property were to be developed under the current zoning. The rezoning would have negligible impact on utility demands.

#### **Traffic**

The City's Traffic consultants reviewed the Rezoning Traffic Impact Study provided by the applicant and indicated that the proposed use of an auto dealership is projected to produce 2,638 fewer trips than the existing zoning would allow per day and 2,378 fewer trips than the proposed zoning would allow per day. It also produces 11 and 15 additional peak-hour trips, respectively (AM/PM) than the maximum allowable density for land-uses under the existing zoning. Traffic requested that the applicant should perform a full-scale Traffic Impact Study at the time of Preliminary Site Plan submittal due to the projected increase in peak hour trips under the proposed zoning indicated in the Rezoning Traffic Impact Study.

#### **Natural Features**

Based on our review of the Plan, Novi aerial photos, Novi GIS, and the City of Novi Official Wetlands and Woodlands Maps it appears as if this proposed project site contains both City-Regulated Wetlands and Regulated Woodlands. The on-site wetlands appear to meet one or more of the essentiality criteria and are therefore City regulated. The wetland is associated with a drain that runs from west to east along the south side of the site and appears to drain to Bishop Creek, located east of Meadowbrook Road. The mapped regulated woodlands area is indicated along the southern section of the site.

The applicant is working with the City's staff to determine the boundaries for wetlands and provide an accurate tree survey at the time of Preliminary site plan. A wetland evaluation is not



complete at the time of submittal of the rezoning request. As this is not a PRO (Planned Rezoning Overlay) rezoning, the applicant is not bound to develop a specific plan until after the rezoning request has been approved. Staff is unable to determine the extent of impact on wetlands or woodlands at this time. A more thorough review will be performed at the time of site plan submittal and necessary permits will have to be obtained. The applicant is encouraged to propose minimum or no impacts to the wetlands and wetland buffer areas.

#### **Recommendation**

Approval of the **Rezoning is recommended** because

- The rezoning request fulfills one of the Master Plan for Land Use objectives by fostering a favorable business climate.
- The rezoning is a recommended land use for the subject property by 2016 Master Plan for Land Use and will be consistent with the zoning to the west.
- The rezoning provides an opportunity for developing the subject property in conformance with Master Plan for Land Use recommendations.
- The rezoning would increase combined development potential of two separate parcels which are currently zoned different from each other.
- The rezoning puts to use a vacant parcel and will not have impact on public utilities.

The rezoning is the first step in the process; the applicant will still need to seek the required approvals from Planning Commission for the Preliminary Site Plan, Wetland Permit, Woodland

#### JZ 17-47 with Rezoning 18.719: Erhard BMW of Novi

Rezoning: Planning Review

October 30, 2017 Page 5 of 5

Permit, and Stormwater Management Plan depending on the requirements as determined at the time of site plan review.

#### Next Step: Planning Commission Meeting

This Rezoning request is scheduled to go before the **Planning Commission** on **November 08, 2017** for recommendation to City Council. **Please provide the initial submittal in a PDF format.** 

If the applicant has any questions concerning the above review or the process in general, do not hesitate to contact me at 248.735.5607 or <a href="mailto:skomaragiri@cityofnovi.org">skomaragiri@cityofnovi.org</a>.

Sri Ravali Komaragiri – Planner

### 3.1.20 NCC Non-Center Commercial District

#### INTENT A.

The NCC, Non-Center Commercial district is intended for use along major thoroughfares apart from regional and community shopping centers and local business districts.

The intent of the NCC district is to offer sites for businesses, office services and multiple housing which have low impact on adjacent land uses and which do not involve automotive-type business establishments. Spacious sites are intended which do not require frequent curb cuts on major thoroughfares.

User Note: For uses listed in bold blue, refer to Article 4, or click on use, for use-specific standards

#### PRINCIPAL PERMITTED USES B.

- Retail businesses use i.
- Retail business service uses
- Professional office buildings
- Medical offices, including laboratories and clinics
- Financial institutions, stock brokerages
- Sit-down restaurants § 4.41
- vii. Publicly owned and operated parks, parkways and outside recreational facilities
- viii. Instructional centers § 4.62
- ix. Other uses similar to the above uses
- structures and uses Accessorv customarily incident to the above permitted uses

#### SPECIAL LAND USES

- Day care centers and adult day care centers §4.12.3
- Places of worship § 4.10
- Private clubs, fraternal organizations and lodge halls
- Museums
- Public utility buildings and uses without storage yards § 4.43
- Veterinary hospitals ☐ or clinics ☐ § 4.31

The following uses are regulated according to the standards and regulations in the RM-1 Low-Density, Low Rise Multiple-Family (Section 3.1.7).

- Multiple-family dwellings
- Independent and congregate elderly living facilities § 4.20
- Accessorv buildings and uses §4.19 customarily incident to any of the above uses

The following uses are regulated according to the standards and regulations in the RT Two-Family Residential District (Section 3.1.6).

- ix. Two-family dwellings (site built)
- Shared elderly housing § 4.20
- Accessory buildings and uses §4.19 customarily incident to any of the above uses

The following uses are regulated according to the standards and regulations in the R-4 One-Family Residential District (Section 3.1.5).

- xii. One-family detached dwellings
- xiii. Farms and greenhouses § 4.1
- xiv. Publicly owned and operated parks, parkways and outdoor recreational facilities
- XV. Cemeteries § 4.2
- xvi. Home occupations § 4.4
- xvii. Keeping of horses and ponies § 4.8
- xviii. Family Day Care Homes § 4.5
- xix. Accessory buildings and uses 🛄 customarily incident to any of the above uses







## 3.1.20

## NCC Non-Center Commercial District

#### **DEVELOPMENT STANDARDS**

Lot Size

Minimum lot area<sup>□</sup>: 2 acres Minimum lot width :: 200 ft

**Lot Coverage**<sup>□</sup>

Maximum lot coverage: See Section 3.6.2.D

Setbacks<sup>□</sup>

Minimum front yard setback: 40 ft Minimum rear yard setback: 20 ft Minimum side yard setback: 20 ft

Building Height<sup>□</sup>

Maximum building height: 25 ft or 2 stories,

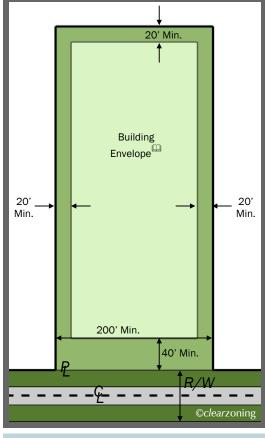
whichever is less

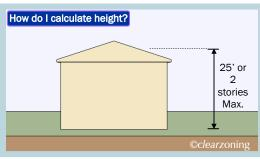
**Parking Setbacks** 

Minimum front yard setback: 20 ft Minimum rear yard setback: 10 ft Minimum side yard setback: 10 ft

#### **NOTES**

- For additions to the above requirements, refer to Section 3.6.2 Notes to District Standards: C, D, E, L, M, P, and Q
- See Selected References below for applicability





The above drawings are not to scale.

#### SELECTED REFERENCES

#### 3. Zoning Districts

■ NCC Required Conditions §3.16

#### 4. Use Standards

- Uses Not Otherwise Included § 4.86
- Unlisted Use Determination § 4.87

#### 5. Site Standards

- **Off-street Parking Requirements**
- § 5.2 Off-street Parking Layout,
- Standards... § 5.3
  Off-street Loading and Unloading
- Landscape Standards § 5.5
- **Signs** § 5.6
- Exterior Lighting § 5.7
- Corner Clearance § 5.9
- Additional Road Design § 5.10
- **Fences** § 5.11
- Frontage on a Public Street § 5.12
- Access to Major Thoroughfares

- Performance Standards § 5.14
- Exterior Building Wall Facade Materials § 5.15
- **Bike Parking Facility Requirements**

#### 6. Development Procedures

- Site Plan Review § 6.1
- Public Hearing § 6.2

#### 7. Admin. and Enforcement

- Nonconformities § 7.1
  Planned Rezoning Overlay § 7.13.2









#### 3.1.21

## OS-1 Office Service District

#### A. INTENT

The OS-1, Office Service District is designed to accommodate uses such as offices, banks, facilities for human care and personal services which can serve as transitional areas between residential and commercial districts and to provide a transition between major thoroughfares and residential districts.

User Note: For uses listed in bold blue, refer to Article 4, or click on use, for use-specific standards

#### B. PRINCIPAL PERMITTED USES

- i. Professional office buildings
- ii. Medical office, including laboratories and clinics
- iii. Facilities for human care §4.64
- iv. Financial institution uses with drive-in facilities as an accessory use only
- v. Personal service establishments
- vi. Off-street parking lots
- vii. Places of worship
- viii. Other uses similar to the above uses
- ix. Accessory structures and uses §4.19 customarily incident to the above permitted uses
- x. Publicly owned and operated parks, parkways and outdoor recreational facilities
- xi. Public or private health and fitness facilities and clubs §4.34

#### C. SPECIAL LAND USES

- i. Mortuary establishments §4.17
- ii. Publicly owned buildings, telephone exchange buildings, and public utility
   ☐ offices, but not including storage yards, transformer stations, or gas regulator stations
- iii. Day Care Centers and Adult Day Care Centers \$4.12.2
- iv. Public or private indoor and private outdoor recreational facilities \$4.38
- v. An **accessory use** §4.19 customarily related to a use authorized by this Section







## OS-1 Office Service District

#### **DEVELOPMENT STANDARDS**

Lot Size

Minimum lot area<sup>□</sup>: See Section 3.6.2.D Minimum lot width :: See Section 3.6.2.D

**Lot Coverage**<sup>□</sup>

Maximum lot coverage: See Section 3.6.2.D

Setbacks<sup>□</sup>

Minimum front yard setback: 20 ft Minimum rear yard setback: 20 ft Minimum side yard setback: 15 ft

Building Height<sup>□</sup>

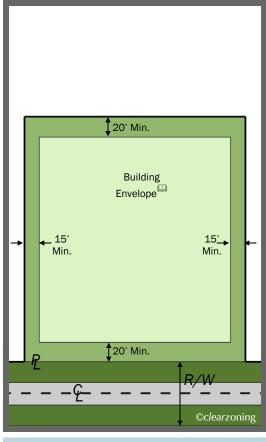
Maximum building height: 30 ft

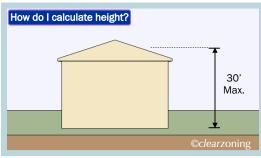
**Parking Setbacks** 

Minimum front yard setback: 20 ft Minimum rear yard setback: 10 ft Minimum side yard setback: 10 ft

#### **NOTES**

- For additions to the above requirements, refer to Section 3.6.2 Notes to District Standards: C, D, E, L, M, P and Q
- See Selected References below for applicability





The above drawings are not to scale.

#### SELECTED REFERENCES

#### 3. Zoning Districts

■ OS-1 Required Conditions §3.17

#### 4. Use Standards

- Uses Not Otherwise Included § 4.86
- Unlisted Use Determination § 4.87

#### 5. Site Standards

- **Off-street Parking Requirements**
- § 5.2 Off-street Parking Layout,
- Standards... § 5.3 Off-street Loading and Unloading
- Landscape Standards § 5.5
- **Signs** § 5.6
- Exterior Lighting § 5.7
- Corner Clearance § 5.9
- Additional Road Design § 5.10
- **Fences** § 5.11
- Frontage on a Public Street § 5.12
- Access to Major Thoroughfares § 5.13

- Performance Standards § 5.14
- **Exterior Building Wall Facade** Materials § 5.15
- **Bike Parking Facility Requirements**

#### 6. Development Procedures

- Site Plan Review § 6.1
- Public Hearing § 6.2

#### 7. Admin. and Enforcement

- Nonconformities § 7.1
  Planned Rezoning Overlay § 7.13.2

# Purpose and Introduction

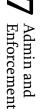


















## 3.1.16

## GE Gateway East District

#### A. INTENT

The intent of the GE, Gateway East district is to encourage high-quality and distinctive development that will complement and support the City's Main Street/Town Center area. The GE district will reflect an inviting and vibrant identity for the easterly gateway to the City's Town Center area while requiring land use planning and development techniques that result in a pleasing, compatible, visual presence. Assembly of small lots and long, narrow lots into larger development parcels is anticipated and encouraged in order to prevent typical and poorly coordinated lot-by-lot development with multiple access points. Minimum lot and frontage thresholds are established to further this objective. Shared parking is strongly encouraged, and vehicular and pedestrian connections between sites may be required. For the Special Development Option, building heights are greater than most traditional commercial districts. Setbacks are reduced commensurate with traditional town development patterns. The GE district also has a significant pedestrian orientation providing sidewalks, lighting and amenities such as plazas, pocket parks and other features that are inviting to pedestrians. The intent of this district is to make provision for uses which have a community orientation, and are less intense than the regional uses permitted in the Main Street and Town Center areas, with the view of providing a mutually supportive transition to such Main Street and Town Center areas.

Quality of life issues inherent in the intent of this Ordinance shall be addressed and demonstrated in development proposals. Quality of life issues may include, but are not limited to, open space, sense of place considerations, land use adjacency, traffic flow and access management, building mass, building placement, siting and compatibility, architectural features, environmental resource protection and landscape design, lighting, and review findings by the Planning Commission and City Council that a development plan creates an environment that adequately considers those impacted by the development; i.e., residents, customers, tenants, landowners, etc., within a context to achieve the gateway transition to the City's Main Street and Town Center areas.

It is the further intent of this Article to create a Special Development Option to provide greater flexibility for the achievement of the objectives of the GE district by authorizing use of Special Development regulations with the view of: permitting quality residential development and facilitated mixed use developments including multiple family residential, office and limited commercial; encouraging the use of land in accordance with its character and adaptability; conserving natural resources and natural features; encouraging innovation in land use planning; providing enhanced housing, cultural, and recreational opportunities for the people of the City; and bringing about a greater compatibility of design and use between and among neighboring properties. Applicants using the Special Development Option shall adequately demonstrate the intent of this district, including the quality of life issues and special design features noted herein.

It is the intent of this Ordinance to include within the GE district properties as depicted and described as the Town Center Gateway area on the City of Novi Master Plan for Land Use, as shown on the Town Center Gateway Area map. It is also the intent of this Ordinance to include within the GE district properties located at the northeast and southeast corners of Meadowbrook Road and Grand River Avenue that have frontage on both streets.

? User Note: For uses listed in bold blue, refer to Article 4, or click on use, for use-specific standards

#### B. PRINCIPAL PERMITTED USES

- Professional office
- ii. Medical office, including laboratories
- Financial institutions, financial advisors, stock brokerage
- iv. Real estate establishments
- v. Restaurants (sit down) § 4.41
- vi. Publicly owned and operated parks.
- vii. Retail business uses 🕮
- viii. Retail business service uses
- ix. Funeral homes

#### B. PRINCIPAL PERMITTED USES (continued)

- x. Post office, mailing center
- xi. Principal uses similar to those listed above as determined by the City Council
- xii. Uses customarily accessory to the above uses, as determined by the City Council

#### C. SPECIAL LAND USES

i. Reserved







## 3.1.16

Purpose and Introduction

Definitions

## GE Gateway East District

#### **DEVELOPMENT STANDARDS**

#### Lot Size

Minimum lot area<sup>□</sup>: 2 Acres Minimum lot width :: 200 ft

**Lot Coverage**<sup>□</sup>

Maximum lot coverage: See Section 3.11

Setbacks<sup>□</sup>

Minimum front yard setback: See Section 3.11 Minimum rear yard setback: See Section 3.11 Minimum side yard setback: See Section 3.11

Building Height<sup>□</sup>

Maximum building height: 35 ft or 2 stories,

whichever is less

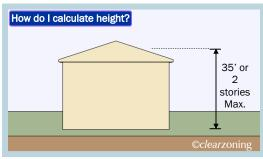
**Parking Setbacks** 

Minimum front yard setback: See Section 3.11 Minimum rear yard setback: See Section 3.11 Minimum side yard setback: See Section 3.11

#### **NOTES**

- For additions to the above requirements, refer to Section 3.6.2 Notes to District Standards: G, I, J, P, and Q
- See Selected References below for applicability

See Section 3.11 **GE Gateway East District Required Conditions** 



The above drawings are not to scale.

#### SELECTED REFERENCES

#### 3. Zoning Districts

- GE Required Conditions §3.11
- Special Development Option (SDO) for the GE District §3.12

#### 4. Use Standards

- Mixed-Use Developments § 4.25
- Uses Not Otherwise Included § 4.86
- Unlisted Use Determination § 4.87

#### 5. Site Standards

- **Off-street Parking Requirements**
- Off-street Parking Layout, Standards... § 5.3
- Off-street Loading and Unloading
- Landscape Standards § 5.5
- **Signs** § 5.6
- Exterior Lighting § 5.7
- Corner Clearance § 5.9
- Additional Road Design § 5.10
- **Fences** § 5.11
- Frontage on a Public Street § 5.12
- Access to Major Thoroughfares

- Performance Standards § 5.14
- **Exterior Building Wall Facade** Materials § 5.15
- **Bike Parking Facility Requirements**

#### 6. Development Procedures

- Site Plan Review § 6.1
- Public Hearing § 6.2


#### 7. Admin. and Enforcement

- Nonconformities § 7.1
- Planned Rezoning Overlay § 7.13.2









#### **MEMORANDUM**



**TO:** BARBARA MCBETH, CITY PLANNER

**FROM:** DARCY RECHTIEN, PLAN REVIEW ENGINEER  $\mathcal{D}\mathcal{NR}$ 

**SUBJECT:** REVIEW OF REZONING IMPACT ON PUBLIC UTILITIES

REZONING 18.719, ERHARD BMW

DATE: OCTOBER 30, 2017

The Engineering Division has reviewed a rezoning request for the 9.48 acres located south of Grand River Avenue, west of Meadowbrook Road. The applicant is requesting to rezone 9.48 acres to Gateway East (GE) from the existing zoning of Non-Center Commercial and Office Service. The Master Plan for Land Use indicates a future land use of Town Center Gateway for this location.

#### **Utility Demands**

A residential equivalent unit (REU) equates to the utility demand from one single family home. If the area were developed under the current zoning, demand on the utilities for the site could be between 1.8 REUs for retail to 4.0 REUs per acre for office development, or as high as 11.0 REUs per acre for sit-down restaurants. The proposed Gateway East zoning permits similar uses with similar utility demands. The applicant intends to propose a retail automobile dealership on the site, which would have an approximate utility demand of 1.8 REUs per acre.

#### Water System

The site is located within the Lower Pressure Water Pressure District. Water service is currently available from a twelve-inch water main in Meadowbrook Road. The proposed rezoning would have minimal impact on available capacity, pressure and flows in the City's water distribution system.


#### Sanitary Sewer

The site is located within the Willowbrook Sewer District. Sanitary service is available by connection to an existing eight-inch sanitary sewer that crosses Grand River Avenue. The proposed rezoning is not anticipated to have an apparent impact on the capacity of the downstream sanitary sewer within the City's infrastructure.

#### Summary

The requested rezoning to Gateway East will result in utility demands that are approximately equal to or less than the utility demand if the property were to be developed under the current zoning. Further, the requested rezoning is consistent with the future land use for this location. Therefore, the rezoning would have negligible impact on utility demands.

cc: George Melistas; Engineering Senior Manager Ben Croy, P.E.; Water & Sewer Senior Manager





To:

Barbara McBeth, AICP City of Novi 45175 10 Mile Road Novi, Michigan 48375

CC:

Sri Komaragiri, George Melistas, Theresa Bridges, Darcy Rechtien

AECOM 27777 Franklin Road Southfield MI, 48034 USA aecom.com

Project name:

JZ17-0047 Erhard BMW Rezoning Traffic Impact Study Review

From: AECOM

Date:

October 26, 2017

## Memo

Subject: Erhard BMW Rezoning Traffic Impact Study (RTIS) Review

The rezoning traffic impact study was reviewed to the level of detail provided and AECOM **recommends approval** for the applicant to move forward with the condition that the comments provided below are adequately addressed to the satisfaction of the City.

## **GENERAL COMMENTS**

- The applicant consulted Fleis and VandenBrink to perform a rezoning traffic impact study for the proposed Erhard BMW car dealership located at the southwest corner of the intersection of Grand River Avenue and Meadowbrook Road in Novi, MI.
- 2. The site is currently undeveloped and under Office Service District (OS-1) and Non-Center Commercial (NCC) zoning. The applicant is proposing to zone the property as Gateway East (GE) zoning.
- Grand River Avenue is under the jurisdiction of the Road Commission for Oakland County (RCOC) with an AADT of 19,100 vehicles per day (SEMCOG).
- Meadowbrook Road is under the jurisdiction of the City of Novi with an AADT of 10,600 vehicles per day (SEMCOG).

## TRIP GENERATION

- 1. The study examines the trip generation under both existing and proposed zoning classifications.
- The City of Novi Zoning Ordinance allows office buildings, medical office buildings, places of worship and other similar uses under OS-1 zoning. Retail, office buildings, medical office buildings, and sit-down restaurants are permitted under NCC zoning.
- 3. The City of Novi Zoning Ordinance allows retail, restaurants, professional office buildings, and medical office buildings under GE zoning.
- 4. The estimated maximum number of trips was calculated for existing zoning (OS-1 & NCC) using the most conservative land uses allowed within an existing zoning (Medical Office & Retail). The maximum allowable density was determined by ROGVOY Architects:
  - a. 4,078 daily trips
  - b. 102 AM peak-hour trips

- c. 185 PM peak-hour trips
- 5. The estimated maximum number of trips was calculated for proposed zoning (GE) using the most conservative land uses allowed within GE zoning (Retail & High-Turnover Restaurant). The maximum allowable density was determined by ROGVOY Architects:
  - a. 3,818 daily trips
  - b. 129 AM peak-hour trips
  - c. 136 PM peak-hour trips
- 6. The estimated number of trips produced by Erhard BMW:
  - a. 1,440 daily trips
  - b. 113 AM peak-hour trips
  - c. 200 PM peak-hour trips

## **CONCLUSIONS AND RECOMMENDATIONS**

- 1. As indicated by the trip generation analysis, Erhard BMW is projected to produce 2,638 fewer trips than the existing zoning would allow per day and 2,378 fewer trips than the proposed zoning would allow per day.
- 2. As indicated by the trip generation analysis, Erhard BMW would produce 11 and 15 additional peak-hour trips, respectively (AM/PM) than the maximum allowable density for land-uses under the existing zoning.
- The applicant should perform a full-scale traffic impact study as stated in the pre-application site plan review letter and also due to the projected increase in peak hour trips under the proposed zoning indicated in the Rezoning Traffic Impact Study.

Should the City or applicant have questions regarding this review, they should contact AECOM for further clarification.


Sincerely,

**AECOM** 

Sterling J. Frazier, E.I.T. Reviewer, Traffic/ITS Engineer

Maurer Leter

Maureen N. Peters, PE Senior Traffic/ITS Engineer





# Memo

**VIA EMAIL** 

To: Mr. Mark Drane, AIA, LEED AP

**Rogvoy Architects** 

Julie M. Kroll, PE, PTOE

From: Steven J. Russo, PE

Fleis & VandenBrink

Date: October 9, 2017

**Erhard BMW** 

Re: City of Novi, Michigan

**Rezoning Traffic Impact Study** 

#### Introduction

This memorandum presents the results of the Rezoning Traffic Impact Study (RTIS) for the proposed Erhard BMW dealership in the City of Novi, Michigan. The project site is located in the southwest quadrant of the Grand River Avenue & Meadowbrook Road intersection and is currently undeveloped. In accordance with the City of Novi Site Plan and Development Manual, a RTIS is required for the proposed rezoning. Included in this RTIS are a description of existing conditions, current traffic data, land use planning and zoning information, and a vehicle trip generation comparison between the existing and proposed zoning classifications.

#### **Existing Road Network**

Grand River Avenue runs generally in the east and west directions along the north side of the subject site with a posted speed limit of 50 miles per hour (mph). The study section of Grand River Avenue is under the jurisdiction of the Road Commission for Oakland County (RCOC) and carries an Annual Average Daily Traffic (AADT) volume of approximately 19,100 vehicles per day. The study section of Grand River Avenue is a typical three lane cross section with one travel lane in each direction and a center lane for left turns.

Meadowbrook Road runs in the north and south directions along the east side of the subject site with a posted speed limit of 40 mph. The study section of Meadowbrook Road is under the jurisdiction of the City of Novi and carries an AADT of approximately 10,600 vehicles per day. The study section of Meadowbrook Road is a typical three lane cross section with one travel lane in each direction and a center lane for left turns. The traffic volume data were obtained from the Southeast Michigan Council of Governments (SEMCOG).

#### **Existing Conditions**

Approximately 3.5 acres of the overall 8.5 acre subject site is currently zoned as Office Service District (OS-1) and approximately 5.0 acres is zoned Non-Center Commercial (NCC). The subject site is proposed for rezoning to the Gateway East (GE) zoning district. The parcel is bound by NCC and GE zoning to the west and is occupied by the existing O'Brien Sullivan Funeral Home and Brooktown Apartments which are currently under construction. To the south of Cherry Hill Road is currently zoned High-Density Multiple-Family (RM-2) which is occupied by the Meadowbrook Commons Senior Living Apartments. To the north of Grand River Avenue is currently zoned NCC and is occupied by a strip commercial center with various retail and fast-food restaurant uses. To the east of Meadowbrook Road is currently zoned OS-1 and is undeveloped. The northeast corner of the Grand River Avenue & Meadowbrook Road intersection is zoned GE and is occupied by the Cadillac dealership.

The City Zoning Ordinance describes the land uses permitted by-right under the existing OS-1 and NCC zoning classifications. In order to determine the maximum site trip generation potential under the existing and proposed zoning classifications, the principal uses permitted under each zoning classification must be matched to the land use categories described by the Institute of Transportation Engineers (ITE) in *Trip Generation*, 10<sup>th</sup> Edition. Furthermore, the maximum allowable building density for each land use scenario must be determined, where trip generation data by site acreage is not available.

The Ordinance definition of uses permitted under OS-1 zoning includes professional office buildings, medical office buildings, places of worship, and other similar uses. Review of the ITE land use descriptions indicates that the General Office (#710) and Medical Office (#720) uses best match the uses defined by Ordinance. Other applicable ITE land uses such as Church (#560) were reviewed but have lesser trip generation rates.

The Ordinance definition of uses permitted under NCC zoning includes retail, office buildings, medical office buildings, and sit-down restaurants. Review of the ITE land use descriptions indicates that the Shopping Center (#820), General Office (#710), and Medical Office (#720) uses best match the uses defined by Ordinance.

#### **Future Conditions**

The 8.5 acre subject parcel is proposed for rezoning to the GE zoning classification. The Ordinance definition of uses permitted under GE zoning includes retail, restaurants, professional office buildings, and medical office buildings. Review of the ITE land use descriptions indicates that Shopping Center (#820) and High Turnover (Sit-Down) Restaurant (#932) uses best match the uses defined by Ordinance.

#### **Trip Generation Analysis**

The maximum trip generation potential of the subject site was forecast for the existing OS-1 / NCC zoning and proposed GE zoning classifications. The number of weekday, AM peak hour, and PM peak hour vehicle trips was calculated based on the rates and equations published by ITE in *Trip Generation*, 10<sup>th</sup> Edition. The trip generation forecasts are shown in Table 1.

**Table 1: Site Trip Generation Comparison** 

Zoning	Land Use	ITE	Amount Units		Amount Units	Amount Units Average		Average	AM Peak Hour			PM Peak Hour		
Zoning	Land Use	Code Amount Unit	Units	Daily Traffic	In	Out	Total	In	Out	Total				
Existing OS-1	Medical Office	720	24,500	SF	854	50	14	64	24	61	85			
			40,000	SF	3,224	24	14	38	73	79	152			
Existing NCC	Retail	820	Pass-By						25	27	52			
			New		3,224	24	14	38	48	52	100			
			Drivew	/ay	4,078	74	28	102	97	140	237			
Max fo	r existing zoning		Pass-	Ву					25	27	52			
			New	1	4,078	74	28	102	72	113	185			
	Retail	820	35,000	SF	2,944	20	13	33	64	69	133			
			Pass-By						22	23	45			
Dranga d OF			New		2,944	20	13	33	42	46	88			
Proposed GE	High-Turnover (Sit-Down) Restaurant	932	200	Seats	874	50	46	96	48	36	84			
			Pass-By						21	15	36			
			New		874	50	46	96	27	21	48			
			Drivew	/ay	3,818	70	59	129	112	105	217			
Max for proposed zoning		Pass-	Ву					43	38	81				
		New		3,818	70	59	129	69	67	136				
Potential change in New Trips		-260	-4	31	27	-3	-46	-49						
Proposed Development	Automobile Sales	841	53,211	SF	1,440	86	27	113	94	106	200			



Relative to the existing and proposed zoning classifications, ITE publishes trip generation data by square feet (SF) for retail, restaurant, and office uses. Therefore, the maximum allowable density for these uses was determined based on information provided by ROGVOY Architects.

As is typical with retail and restaurant land uses, a portion of the site-generated trips are already present on the adjacent road network and are interrupted to visit the site. These trips are known are known as "pass-by" trips and account for a percentage of the total site trip generation. Pass-by trips result in turning movements at the site driveways, but do not increase traffic volumes on the adjacent road network. New trips describe vehicle trips which are made for the specific purpose of visiting the site, and would not be on the adjacent road without the subject land use. The percentage of pass-by trips was obtained from the ITE *Trip Generation Handbook*, 3<sup>rd</sup> Edition.

The results of the trip generation comparison indicate that the proposed rezoning would result in an increase in new trips during the AM peak hour and a decrease in new daily trips and during the PM peak hour. Additionally, the proposed development associated with the rezoning would result in a similar number of new daily and peak hour trips as the uses permitted under the existing zoning classifications.

Any questions related to this memorandum should be addressed to Fleis & VandenBrink.

Attached: SEMCOG Data

SJR:jmk



## **Crash and Road Data**

## **Road Segment Report**

## **Grand River Ave, (PR Number 4104142)**

From:	Town Center Dr 11.689 BMP
To:	Meadowbrook Rd 12.427 EMP
FALINK ID:	17218
Community:	City of Novi
County:	Oakland
Functional Class:	4 - Minor Arterial
Direction:	1 Way
Length:	0.738 miles
Number of Lanes:	3
Posted Speed:	50 (source: TCO)
Route Classification:	Not a route
Annual Crash Average 2012-2016:	<u>29</u>
Traffic Volume (2016)*:	19,100 (Default AADT)
Pavement Type (2016):	Asphalt
Pavement Rating (2016):	Poor
Short Range (TIP) Projects:	No TIP projects for this segment.
Long Range (RTP) Projects:	No long-range projects for this segment.

<sup>\*</sup> AADT values are derived from Traffic Counts

Street View

## **Crash and Road Data**


## **Road Segment Report**

## Meadowbrook Rd, (PR Number 656706)

From:	10 Mile Rd W 1.997 BMP
То:	Grand River Ave 2.629 EMP
FALINK ID:	2081
Community:	City of Novi
County:	Oakland
Functional Class:	4 - Minor Arterial
Direction:	1 Way
Length:	0.632 miles
Number of Lanes:	3
Posted Speed:	40 (source: MSP)
Route Classification:	Not a route
Annual Crash Average 2012-2016:	<u>10</u>
Traffic Volume (2016)*:	10,600 (Default AADT)
Pavement Type (2016):	Asphalt
Pavement Rating (2016):	Poor
Short Range (TIP) Projects:	No TIP projects for this segment.
Long Range (RTP) Projects:	(10589) Capacity Improvement

<sup>\*</sup> AADT values are derived from Traffic Counts

Street View





November 01, 2017

Ms. Sri Ravali Komaragiri Planner City of Novi 45175 10 Mile Road Novi, Michigan 48375

RE: Erhard BMW of Novi - JZ 17-47 with Rezoning 18.719

Dear Ms. Komaragiri:

We have received the Plan Review letter dated October 30, 2017 that recommends Rezoning approval. Also included was Engineering and Traffic reviews that also favored our rezoning request. A full-scale traffic impact study will be submitted for site plan review.

We look forward to meeting with the Planning Commission on November 8th to answer and address any questions or concerns.


Please do not hesitate to contact me with questions.

Sincerely,

**ROGVOY ARCHITECTS, PC** 

Mark Drane, AIA, LEED AP

Principal





RECEIVED

NOV 08 2017

CITY OF NOVI COMMUNITY DEVELOPMENT

## **RESPONSE FORM**

ERHARD BMW OF NOVI ZONING MAP AMENDMENT 18.719 FOR PLANNING COMMISSION'S RECOMMENDATION TO THE CITY COUNCIL FOR A ZONING MAP AMENDMENT, FROM NCC (NON-CENTER COMMERCIAL) AND OS-1 (OFFICE SERVICE) TO GE (GATEWAY EAST). The subject property is comprised of two parcels totaling 9.48 acres. It is located on the southwest corner of Grand River Avenue and Meadowbrook Road (Section 23).

You are invited to attend the meeting and voice your support or objection. If you are unable to attend, you may use this form to reply by mail or fax. Returning this form by mail or fax has as much validity as verbal comments. Information regarding the project is available the Saturday before the meeting date at:

http://cityofnovi.org/Agendas-Minutes/Planning-Commission/2017.aspx

Plans are available for viewing during the City's regular business hours, Monday thru Friday, from 8:00 A.M. to 5:00 P.M., at the Community Development Department and also on the table outside the City Council Chambers approximately one hour prior to the Planning Commission meeting. Signed comments will be added to the record of the meeting. Unsigned or anonymous comments WILL NOT be considered. Please return this form prior to 4:00 PM on the day of the meeting to:

Community Development Department 45175 W. Ten Mile, Novi, Michigan 48375 248-347-0475 (Main) 248-735-5633 (Fax)

I SUPPORT SI OBJECT
TO THE ABOVE REQUEST FOR THE FOLLOWING REASONS:
The proposed location of the dealership will be centered within
5 single family residential communities which indudes the current
construction of Huntley Manor, immediately to the West of the
parcels. A car dealership does Not contorn with the existing
housing developments surrounding the two uses to parcels. Aside
from the de-valuation of housing values, a dealership would disrupt
the trapquil atmospere a Novi resident should expect. How can the
Deighborhoods be buffered from such a business?
SIGNATURE: College
PRINT NAME: I'mmie Cranford, Ir.
ADDRESS: 24963 Bloomfield Ct., Novi 48375 (248-476-6764)
***IN ACCORDANCE WITH MCL 125.3103, THE MANAGER OR OWNER OF A SINGLE STRUCTURE CONTAINING

MORE THAN 4 DWELLING UNITS OR OTHER DISTINCT SPATIAL AREAS OWNED OR LEASED BY DIFFERENT PERSONS, IS HEREBY REQUESTED TO POST THE NOTICE AT A PRIMARY ENTRANCE TO THE STRUCTURE(S).\*\*\*





NOV 08 2017

CITY OF NOVI COMMUNITY DEVELOPMENT

## **RESPONSE FORM**

ERHARD BMW OF NOVI ZONING MAP AMENDMENT 18.719 FOR PLANNING COMMISSION'S RECOMMENDATION TO THE CITY COUNCIL FOR A ZONING MAP AMENDMENT, FROM NCC (NON-CENTER COMMERCIAL) AND OS-1 (OFFICE SERVICE) TO GE (GATEWAY EAST). The subject property is comprised of two parcels totaling 9.48 acres. It is located on the southwest corner of Grand River Avenue and Meadowbrook Road (Section 23).

You are invited to attend the meeting and voice your support or objection. If you are unable to attend, you may use this form to reply by mail or fax. Returning this form by mail or fax has as much validity as verbal comments. Information regarding the project is available the Saturday before the meeting date at:

http://cityofnovi.org/Agendas-Minutes/Planning-Commission/2017.aspx

Plans are available for viewing during the City's regular business hours, Monday thru Friday, from 8:00 A.M. to 5:00 P.M., at the Community Development Department and also on the table outside the City Council Chambers approximately one hour prior to the Planning Commission meeting. Signed comments will be added to the record of the meeting. Unsigned or anonymous comments WILL NOT be considered. Please return this form prior to 4:00 PM on the day of the meeting to:

Community Development Department 45175 W. Ten Mile, Novi, Michigan 48375 248-347-0475 (Main) 248-735-5633 (Fax)

I SUPPORT     I OBJECT
TO THE ABOVE REQUEST FOR THE FOLLOWING REASONS:
I a dacob Commen Completely Object to the recommendation of an
ammendment to rezone the OS-1 lot to build a cur dealership inside this
quiet neighborhood. The Os- 1 lot serves to transition the commercial buildings
Vot Grand River from our quiet neighborhood. To rezone this space is a
Complete infringement of our rights as provd Novi citizens mindle
of our own living space. Rezoning this starp completely gues against the Dest
interests of this regulatorhood and is completely and offerly innapropriate.
- Jan
SIGNATURE:
PRINT NAME: JACOB C. COMMEN
ADDRESS: 41336 Clermont Avenue Movi MI 48375
***IN ACCORDANCE WITH MCL 125.3103, THE MANAGER OR OWNER OF A SINGLE STRUCTURE CONTAINING

PERSONS, IS HEREBY REQUESTED TO POST THE NOTICE AT A PRIMARY ENTRANCE TO THE STRUCTURE(S).\*\*\*



## RECEIVED

NOV 0 8 2017

RESPONSE FORM COMMUNITY DEVELOPMENT

ERHARD BMW OF NOVI ZONING MAP AMENDMENT 18.719 FOR PLANNING COMMISSION'S RECOMMENDATION TO THE CITY COUNCIL FOR A ZONING MAP AMENDMENT, FROM NCC (NON-CENTER COMMERCIAL) AND OS-1 (OFFICE SERVICE) TO GE (GATEWAY EAST). The subject property is comprised of two parcels totaling 9.48 acres. It is located on the southwest corner of Grand River Avenue and Meadowbrook Road (Section 23).

You are invited to attend the meeting and voice your support or objection. If you are unable to attend, you may use this form to reply by mail or fax. Returning this form by mail or fax has as much validity as verbal comments. Information regarding the project is available the Saturday before the meeting date at:

http://cityofnovi.org/Agendas-Minutes/Planning-Commission/2017.aspx

Plans are available for viewing during the City's regular business hours, Monday thru Friday, from 8:00 A.M. to 5:00 P.M., at the Community Development Department and also on the table outside the City Council Chambers approximately one hour prior to the Planning Commission meeting. Signed comments will be added to the record of the meeting. Unsigned or anonymous comments **WILL NOT** be considered. Please return this form prior to 4:00 PM on the day of the meeting to:

> Community Development Department 45175 W. Ten Mile, Novi, Michigan 48375 248-347-0475 (Main) 248-735-5633 (Fax)

I SUPPORT     I OBJECT
TO THE ABOVE REQUEST FOR THE FOLLOWING REASONS:
Not good for the surrounding NEIGHBORS, NOR FOR THE COMNECTION
SENIA CENTER. Extra truffic that a dealership would being
Fin A 2 Lane Rd that is already Congested.
DLUS THE LIGHT THE PARTIES would Sking NOT
GOOD FOR SOMEOUNDING AREA, THE DERP OFF OF
CARS NOT BOOD.
SIGNATURE: MUTA SOM
PRINT NAME: Krishers. Block
ADDRESS: 41252 cleanont Ave., Nov. MI 48375
***IN ACCORDANCE WITH MCL 125.3103, THE MANAGER OR OWNER OF A SINGLE STRUCTURE CONTAINING

MORE THAN 4 DWELLING UNITS OR OTHER DISTINCT SPATIAL AREAS OWNED OR LEASED BY DIFFERENT PERSONS, IS HEREBY REQUESTED TO POST THE NOTICE AT A PRIMARY ENTRANCE TO THE STRUCTURE(S).\*\*\*



## RECEIVED

## **RESPONSE FORM**

OCT 3 0 2017

CITY OF NOVI

ERHARD BMW OF NOVI ZONING MAP AMENDMENT 18.719 FOR PUANNING LOPMENT COMMISSION'S RECOMMENDATION TO THE CITY COUNCIL FOR A ZONING MAP AMENDMENT, FROM NCC (NON-CENTER COMMERCIAL) AND OS-1 (OFFICE SERVICE) TO GE (GATEWAY EAST). The subject property is comprised of two parcels totaling 9.48 acres. It is located on the southwest corner of Grand River Avenue and Meadowbrook Road (Section 23).

You are invited to attend the meeting and voice your support or objection. If you are unable to attend, you may use this form to reply by mail or fax. Returning this form by mail or fax has as much validity as verbal comments. Information regarding the project is available the Saturday before the meeting date at:

http://cityofnovi.org/Agendas-Minutes/Planning-Commission/2017.aspx

Plans are available for viewing during the City's regular business hours, Monday thru Friday, from 8:00 A.M. to 5:00 P.M., at the Community Development Department and also on the table outside the City Council Chambers approximately one hour prior to the Planning Commission meeting. Signed comments will be added to the record of the meeting. Unsigned or anonymous comments <u>WILL NOT</u> be considered. Please return this form prior to 4:00 PM on the day of the meeting to:

Community Development Department 45175 W. Ten Mile, Novi, Michigan 48375 248-347-0475 (Main) 248-735-5633 (Fax)

I SUPPORT | I OBJECT
TO THE ABOVE REQUEST FOR THE FOLLOWING REASONS:

City of Novi 15 developing and large
Business like BMW should be supported
to develop traffic, Money flow and pos
within the city. Good for All
Small Bussiness's like my self, yes I
Support 190% At
SIGNATURE:
PRINT NAME: Joe Haddad
ADDRESS: Metro PCS NOVI 41490 Grand River Ave 48375

\*\*\*IN ACCORDANCE WITH MCL 125.3103, THE MANAGER OR OWNER OF A SINGLE STRUCTURE CONTAINING MORE THAN 4 DWELLING UNITS OR OTHER DISTINCT SPATIAL AREAS OWNED OR LEASED BY DIFFERENT PERSONS, IS HEREBY REQUESTED TO POST THE NOTICE AT A PRIMARY ENTRANCE TO THE STRUCTURE(S).\*\*\*