

### Huntley Manor JSP14-56

### **Huntley Manor JSP14-56**

Public Hearing at the request of GR Meadowbrook LLC for Planning Commission's recommendation to City Council for consideration of a Special Development Option Concept Plan. The subject property is 26.62 acres in Section 23 of the City of Novi and located on the south side of Grand River Avenue, west of Meadowbrook Road in the GE, Gateway East District. The applicant is proposing a 210 unit multiple-family gated community.

### **REQUIRED ACTION**

Recommend to City Council approval or denial of the Special Development Option Concept Plan

REVIEW	RESULT	DATE	COMMENTS
Planning	Approval recommended	12/30/14	<ul> <li>Ordinance deviations and waivers required for the deficient loading area (940 sq. ft. required, 480 sq. ft. provided), lighting fixtures that are not full cut-off, decorative fence</li> </ul>
			along Grand River in lieu of the required berm, evergreen trees in place of canopy trees, the lack of large shrubs around the existing detention basin and the overage of Asphalt shingles and underage of brick as outlined in review letters  Items to be addressed on the Preliminary Site Plan submittal
Engineering	Approval recommended	01/05/15 Updated: 01/30/15	Items to be addressed on the Preliminary Site Plan submittal
Traffic	Approval recommended	01/14/15	Items to be addressed on the Preliminary Site Plan submittal
Landscaping	Approval recommended	12/30/14	<ul> <li>Waiver to allow a decorative fence along Grand River in lieu of the required berm(Staff supports)</li> <li>Waiver to allow evergreen trees in place of canopy trees for residential units (Staff supports)</li> <li>Waiver for the lack of large shrubs around the existing detention basin (Staff supports)</li> <li>Items to be addressed on the Preliminary Site Plan submittal</li> </ul>
Wetlands	Approval recommended	01/06/15	Authorization to Encroach into the 25 Foot Natural Features Setback

			required
			• Items to be addressed on the
			Preliminary Site Plan submittal
Woodlands	Approval	01/06/15	Woodland Permit required
	recommended		• Items to be addressed on the
			Preliminary Site Plan submittal
Façade	Approval	12/30/14	Section 9 waiver required for the
	recommended	Updated:	overage of Asphalt Shingles and
		02/17/15	underage of Brick (Staff supports)
Fire	Approval	12/16/14	Items to be addressed on the
	recommended		Preliminary Site Plan submittal

### **Motion sheet**

### **Approval**

In the matter of the request of GR Meadowbrook LLC for Huntley Manor JSP14-56 motion to **recommend approval** to the City Council of the Special Development Option Concept Plan. The recommendation shall include the following ordinance deviations:

- a. Deviation for the deficient loading area (940 sq. ft. required, 480 sq. ft. provided);
- b. Waiver to permit a decorative fence in lieu of the required berm along Grand River Avenue;
- c. Waiver to permit the use of evergreen trees in lieu of the required canopy trees as required building foundation landscaping;
- d. Waiver for the installation of large shrubs around the existing detention basin;
- e. Section 9 façade waiver for the overage of Asphalt shingles and underage of brick:

If the City Council approves the request, the Planning Commission recommends the Applicant be required to comply with the conditions and items listed in the staff and consultant review letters as a requirement noted in the Special Development Option Agreement.

This motion is made based on the following findings:


- a. The project results in a recognizable and substantial benefit to the ultimate users of the project and to the community, where such benefit would otherwise be unfeasible or unlikely to be achieved by a traditional development;
- b. In relation to a development otherwise permissible as a Principal Permitted Use under Section 3.1.16.B the proposed type and density of development does not result in an unreasonable increase in the use of public services, facilities and utilities, and does not place an unreasonable burden upon the subject and/or surrounding land and/or property owners and occupants and/or the natural environment;
- c. Based upon proposed uses, layout and design of the overall project, the proposed building facade treatment, the proposed landscaping treatment and the proposed signage, the Special Development Option project will result in a material enhancement to the area of the City in which it is situated;
- d. The proposed development does not have a materially adverse impact upon the Master Plan for Land Use of the City, and is consistent with the intent and spirit of this Section;
- e. In relation to a development otherwise permissible as a Principal Permitted Use under Section 3.1.16.B, the proposed development does not result in an unreasonable negative economic impact upon surrounding properties;
- f. The proposed development contains at least as much useable open space as would be required in this Ordinance in relation to the most dominant use in the development;
- g. Each particular proposed use in the development, as well as the size and location of such use, results in and contributes to a reasonable and mutually supportive mix of uses on the site, and a compatibility of uses in harmony with the surrounding area and other downtown areas of the City;
- h. The proposed development is under single ownership and/or control such that there is a single person or entity having responsibility for completing the project in conformity with this Ordinance;
- i. Relative to other feasible uses of the site, the proposed use will not cause any detrimental impact on existing thoroughfares in terms of overall volumes, capacity, safety, vehicular turning patterns, intersections, view obstructions, line of sight, ingress and egress, acceleration/deceleration lanes, off-street parking, off-street loading/unloading, travel times and thoroughfare level of service;

- j. Relative to other feasible uses of the site, the proposed use will not cause any detrimental impact on the capabilities of public services and facilities, including water service, sanitary sewer service, storm water disposal and police and fire protection to service existing and planned uses in the area;
- k. Relative to other feasible uses of the site, the proposed use is compatible with the natural features and characteristics of the land, including existing woodlands, wetlands, watercourses and wildlife habitats;
- I. Relative to other feasible uses of the site, the proposed use is compatible with adjacent uses of land in terms of location, size, character, and impact on adjacent property or the surrounding neighborhood;
- m. Relative to other feasible uses of the site, the proposed use is consistent with the goals, objectives and recommendations of the City's Master Plan for Land Use.
- n. Relative to other feasible uses of the site, the proposed use will promote the use of land in a socially and economically desirable manner; and
- o. Relative to other feasible uses of the site, the proposed use is (1) listed among the provision of uses requiring special land use review as set forth in the various zoning districts of this Ordinance, and (2) is in harmony with the purposes and conforms to the applicable site design regulations of the zoning district in which it is located.

-OR-

### Denial

In the matter of the request of GR Meadowbrook LLC for Huntley Manor JSP14-56 motion to **recommend denial** to the City Council of the Special Development Option Concept Plan...because the proposed Special Development Option Concept Plan would not satisfy the findings and conditions listed in Section 3.12 of the Zoning Ordinance.



### Huntley Manor JSP14-56 -Grand-River-Avenue-Meadowbrook-Road

Map Legend
Subject Property







### City of Novi

Planning Division
Community Development Dept.
45175 W Ten Mile Rd
Novi, MI 48375
cityofnovi.org

Map Author: Kristen Kapelanski Date: 02-19-15 Project: Huntley Manor JSP14-56 Version #: 1.0

### MAP INTERPRETATION NOTICE

Map information depicted is not intended to replace or substitute for any official or primary source. This map was intended to meet National Map Accuracy Standards and use the most recent, accurate sources available to the people of the City of Novi. Boundary measurements and area calculations are approximate nd should not be construed as survey measurements performed by a licensed Michigan Surveyor as defined in Michigan Public Act 132 of 1970 as amended. Please contact the City GIS Manager to confirm source and accuracy information related to this map.

# Huntley Manor JSP14-56 Grand\_River\_Avenue\_ Meadowbrook-Road

### Map Legend perty

- Subject Property
- R-4: One-Family Residential District
- RM-1: Low-Density Multiple Family
- RM-2: High-Density Multiple Family
- B-3: General Business District
- GE: Gateway East District
  I-1: Light Industrial District
- NCC: Non-Center Commercial District
- OS-1: Office Service District
- P-1: Vehicular Parking District







### City of Novi

Planning Division Community Development Dept. 45175 W Ten Mile Rd Novi, MI 48375 cityofnovi.org

Map Author: Kristen Kapelanski Date: 02-19-15 Project: Huntley Manor JSP14-56 Version #: 1.0

### **MAP INTERPRETATION NOTICE**

Map information depicted is not intended to replace or substitute for any official or primary source. This map was intended to meet National Map Accuracy Standards and use the most recent, accurate sources available to the people of the City of Novi. Boundary measurements and area calculations are approximate nd should not be construed as survey measurements performed by a licensed Michigan Surveyor as defined in Michigan Public Act 132 of 1970 as amended. Please contact the City GIS Manager to confirm source and accuracy information related to this map.

# Huntley Manor JSP14-56 Future Land Use -Grand-River-Avenue-Meadowbrook Road

### Map Legend Subject Property Single Family Multiple Family Industrial RD Tech TC Gateway Private Park







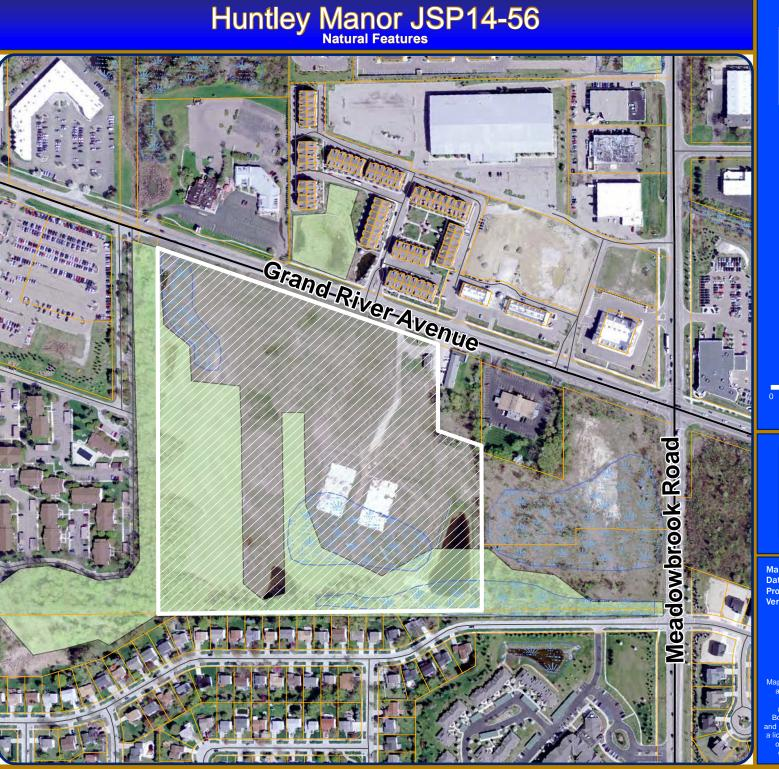
### City of Novi

Planning Division Community Development Dept. 45175 W Ten Mile Rd Novi, MI 48375 cityofnovi.org

Map Author: Kristen Kapelanski Date: 02-19-15 Project: Huntley Manor JSP14-56 Version #: 1.0

### MAP INTERPRETATION NOTICE

Map information depicted is not intended to replace or substitute for any official or primary source. This map was intended to meet National Map Accuracy Standards and use the most recent, accurate sources available to the people of the City of Novi. Boundary measurements and area calculations are approximate and should not be construed as survey measurements performed by a licensed Michigan Surveyor as defined in Michigan Public Act 132 of 1970 as amended. Please contact the City GIS Manager to confirm source and accuracy information related to this map.



Map Legend
Subject Property
Wetlands
Woodlands







### City of Novi

Planning Division Community Development Dept. 45175 W Ten Mile Rd Novi, MI 48375 cityofnovi.org

Map Author: Kristen Kapelanski Date: 02-19-15 Project: Huntley Manor JSP14-56 Version #: 1.0

### MAP INTERPRETATION NOTICE

Map information depicted is not intended to replace or substitute for any official or primary source. This map was intended to meet National Map Accuracy Standards and use the most recent, accurate sources available to the people of the City of Novi. Boundary measurements and area calculations are approximate nd should not be construed as survey measurements performed by a licensed Michigan Surveyor as defined in Michigan Public Act 132 of 1970 as amended. Please contact the City GIS Manager to confirm source and accuracy information related to this map.

Concept Plan (Full plan set available for viewing at the Community Development Department.)



JOB NUMBER: 12-019

PROPOSED IMPROVEMENTS MUNICIPAL SANTARY SEVER TO BE PROVIDED BY CONNECTING TO DISTING MANIOLE ON THE SOUTH SATE OF CHERRY HILL ROAD AT THE SOUTH EAST CORNER OF THE DEVICEMENT. SEVER SHALL BE SEX 29, PMC, IF DAY

- 1	DECRET TOTAL	100 077	
	TOTALSE	CLUBHOUSE K,249	í.
1	TOTAL[GAR, N.I.]	588,779	i.
1	SBECHOOM (2) C UNIT (2): 2,300 SF TOTAL (2) SBEUNITS	TOTAL SE (21 BLDGS) 96,600	TOTAL UNITS (21 BLDGS
1	TOTAL (8) 2 BR UNITS	90,362	16
	B UNIT (2): 1,627 SF D UNIT (2): 1,723 SF	71,94	\$
	A UNIT (2): 1,861 SF	78,162	K.
- 1	ZEEDROOM	APARTMENTS (10 UNIT III TOTAL SE (21 BLDGS)	TOTAL UNITS (21 BLDGS.

NOTES: SUBJECT PROPERTY ZONNO: GE

TOTAL SITE AVEA (NET OF R.O.M.) 28.62 ACRES 7.00 UNITS/ACRE

2/UNIT + QUEST

BUILDING TYPICAL - (6) 2 CAR UNIT (2) 1 CAR UNIT

CURB SIDE PICKUP INCLUDING CLUBHOUSE

THES TO BE REMOVED OUTSIDE OF REQUIRED AREA 12 REGISLATED TREES REMOVED 3; (6°, 10° & 14°) TOTAL REPLACEMENT TREES REQUIRED: 4

METLAND ENVIRONMENTAL SETBACK DISTURBANCE: 0.13 AC.

### BROOKTOWN

SECTION RS, TOWN 1 NORTH, RANGE S EAST CITY OF NOVI, GARLAND COUNTY, MICHIGAN

SITE PLAN AERIAL OVERLAY




SEIBER, KEAST ENGINEERING, L.L.C.

CONSULTING ENGINEERS

100 MAINCENINE + SAIRE 10 + HORTHWILE, MICHIGAN + 48167
PHONE: 246.208.2321 FAX: 246.208.2328

SHEET





### PLAN REVIEW CENTER REPORT

December 30, 2014

### Planning Review

Brooktown JSP14-56

### Petitioner

GR Meadowbrook LLC

### **Review Type**

Gateway East Special Development Option Concept Plan

### **Property Characteristics**

• Site Location: South side of Grand River Avenue, west of Meadowbrook Road (Section

23)

Site Zoning: GE, Gateway East

Adjoining Zoning: North (across Grand River): B-3, General Business and NCC, Non-Center

Commercial; East: NCC and RM-1, Multiple-Family; West: NCC and OS,

Office Service; South: R-4, One-Family Residential

Current Site Use: Vacant

• Adjoining Uses: North: commercial; East: Fountain Park Apartments; West: vacant; South:

Meadowbrook Glens Subdivision

School District: Novi Community School District

Site Size: 26.62 acresPlan Date: 11-21-14

### **Project Summary**

The applicant is proposing a 210 unit multiple-family gated community on a 26.62 acre parcel on the south side of Grand River Avenue west of Meadowbrook Road using the Special Development Option (SDO) under the Gateway East (GE) District. The applicant has a mix of two and three bedroom units resulting in a density of 7.89 units per acre. Landscape amenities are proposed along with a clubhouse and pool. The site was previously approved for development and cleared. Wetland mitigation has also been constructed. That approval has expired although there is still an SDO Agreement recorded for the property. A new owner has acquired the property. The applicant is seeking to revoke and/or revise the previous SDO approval for the property.

In general, the Special Development Option is intended to "...provide greater flexibility for the achievement of the objectives of the GE District by authorizing use of Special Development regulations with the view of: permitting quality residential development and facilitated mixed use developments including multiple family residential, office and limited commercial; encouraging the use of land in accordance with its character and adaptability; conserving natural resources and natural features; encouraging innovation in land use planning; providing enhanced housing, cultural, and recreational opportunities for the people of the City; and bringing about a greater compatibility of design and use between and among neighboring properties."

Multiple-family developments are a permitted use in the GE District under the SDO provisions listed in Section 904A of the Zoning Ordinance. An applicant must demonstrate that the conditions listed in Section 904D.2 of the Zoning Ordinance have been met.

### Recommendation

Staff generally recommends approval of the Special Development Option Concept Plan to allow for the development of the subject property. However, there a number of items noted in this and other review letters that must be addressed with a revised plan submittal before staff would recommend the plan should proceed to the Planning Commission for consideration. The concept plan and related

Planning ReviewDecember 30, 2014BrooktownPage 2 of 5

JSP14-56

SDO Agreement will need to be approved by the City Council after a recommendation from the Planning Commission. If the Concept Plan and SDO Agreement are approved by the City Council, the Preliminary Site Plan, Woodland Permit, Wetland Permit and Stormwater Management Plan will be considered by the Planning Commission.

### **SDO Eligibility**

The Planning Commission and City Council are asked to consider the following when evaluating the proposed SDO concept plan. Staff comments are underlined and bracketed. Items for the applicant to address are highlighted in bold text.

- a) The project will result in a recognizable and substantial benefit to the ultimate users of the project and to the community, where such benefit would otherwise be unfeasible or unlikely to be achieved by a traditional development. [Amenities have been provided for the residents of the proposed community including landscape features, a clubhouse, pool and open space. The applicant should provide additional information on how the proposed project will benefit the community as a whole.]
- b) In relation to a development otherwise permissible as a Principal Permitted Use under Section 902A, the proposed type and density of development shall not result in an unreasonable increase in the use of public services, facilities and utilities, and shall not place an unreasonable burden upon the subject and/or surrounding land and/or property owners and occupants and/or the natural environment. [The proposed density is well within the allowable density for the site and the applicant has proposed preservation of the existing natural features as well as a substantial buffer from the adjacent properties.]
- c) Based upon proposed uses, layout and design of the overall project, the proposed building facade treatment, the proposed landscaping treatment and the proposed signage, the Special Development Option project will result in a material enhancement to the area of the City in which it is situated. [See the façade and landscape review letters for additional information.]
- d) The proposed development shall not have a materially adverse impact upon the Master Plan for Land Use of the City, and shall be consistent with the intent and spirit of this Section. [The plan is consistent with the Master Plan recommendations for the subject property.]
- e) In relation to a development otherwise permissible as a Principal Permitted Use under Section 902A, the proposed development shall not result in an unreasonable negative economic impact upon surrounding properties. [The proposed multiple-family development will pair well with the existing retail uses in the area and provide a different type of housing product that will complement the other residential properties in the immediate area.]
- f) The proposed development shall contain at least as much useable open space as would be required in this Ordinance in relation to the most dominant use in the development. [The applicant has proposed 33.6% open space where a minimum of 25% is required.]
- g) Each particular proposed use in the development, as well as the size and location of such use, shall result in and contribute to a reasonable and mutually supportive mix of uses on the site, and a compatibility of uses in harmony with the surrounding area and other downtown areas of the City.
- h) The proposed development shall be under single ownership and/or control such that there is a single person or entity having responsibility for completing the project in conformity with this Ordinance. [A single entity currently owns the site.]

In addition to the provisions noted above, the Planning Commission and City Council should also consider the Special Land Use conditions noted in Section 2516.2.c of the Zoning Ordinance:

• Whether, relative to other feasible uses of the site, the proposed use will cause any detrimental impact on existing thoroughfares in terms of overall volumes, capacity, safety, vehicular turning patterns, intersections, view obstructions, line of sight, ingress and egress,

- acceleration/deceleration lanes, off-street parking, off-street loading/unloading, travel times and thoroughfare level of service.
- Whether, relative to other feasible uses of the site, the proposed use will cause any detrimental
  impact on the capabilities of public services and facilities, including water service, sanitary
  sewer service, storm water disposal and police and fire protection to service existing and
  planned uses in the area.
- Whether, relative to other feasible uses of the site, the proposed use is compatible with the natural features and characteristics of the land, including existing woodlands, wetlands, watercourses and wildlife habitats.
- Whether, relative to other feasible uses of the site, the proposed use is compatible with adjacent uses of land in terms of location, size, character, and impact on adjacent property or the surrounding neighborhood.
- Whether, relative to other feasible uses of the site, the proposed use is consistent with the goals, objectives and recommendations of the City's Master Plan for Land Use.
- Whether, relative to other feasible uses of the site, the proposed use will promote the use of land in a socially and economically desirable manner.
- Whether, relative to other feasible uses of the site, the proposed use is (1) listed among the provision of uses requiring special land use review as set forth in the various zoning districts of this Ordinance, and (2) is in harmony with the purposes and conforms to the applicable site design regulations of the zoning district in which it is located.

### **Project Design Standards**

Section 904E of the Zoning Ordinance includes both general project design standards and design standards for residential developments in the Gateway East District as listed below. See the planning review chart for a detailed review of these standards.

- 1. Residential Design Standards
  - a. Innovative planning and design excellence, taking into consideration the review and recommendation of the City's professional staff and/or consultants;
  - b. Relationship to adjacent land uses;
  - c. Pedestrian and/or vehicular safety provisions;
  - d. Aesthetic quality in terms of design, exterior materials and landscaping, including internal compatibility within the development as well as its relationship to surrounding properties; and
  - e. Provisions for the users of the project.
- 2. General Design Standards
  - a. There shall be a perimeter setback and berming, as found to be necessary by the City Council, for the purpose of buffering the development in relation to surrounding properties.
  - b. There shall be underground installation of utilities, including electricity and telecommunications facilities, as found necessary or appropriate by the City.
  - c. The design of pedestrian walkways shall be reviewed with the view of achieving safety, and also considering the objectives and intent of this District.
  - d. Signage, lighting, streetscape, landscaping, building materials for the exterior of all structures, and other features of the project, shall be designed and completed with the objective of achieving an integrated and controlled development, consistent with the character of the community, surrounding development or developments, and natural features of the area.
  - e. In order to provide efficient circulation and reduce driveways and curb cuts along Grand River Avenue, all development sites fronting on Grand River Avenue shall be constructed to maximize traffic safety and convenience.

### **Ordinance Requirements**

**Planning Review** December 30, 2014 Brooktown Page 4 of 5

JSP14-56

This project was reviewed for conformance with Article 9A (Gateway East District), Article 24 (Schedule of Regulations), Article 25 (General Provisions) and any other applicable provisions of the Zoning Ordinance. Items in **bold** below must be addressed by the applicant and or Planning Commission/City Council.

- 1. Sidewalks and Pathways: The applicant should add the sidewalks and pathways as noted in the engineering review letter.
- 2. Landscape Amenities: A number of landscape amenities including additional plantings, pavement treatments, etc. have been proposed. The applicant should provide a narrative detailing all proposed amenities.
- 3. Maximum Rooms Permitted: The total number of rooms (excluding kitchen, dining and sanitary facilities)based on ordinance provisions is 725. The applicant should provide the maximum total number of bedrooms, living rooms and offices within the entire development. The plan appears to meet this standard.
- 4. Loading Space: A total of 940 sq. ft. of loading space is required for the proposed clubhouse and 480 sq. ft. is proposed. The applicant has indicated that a small delivery truck is the largest vehicle is anticipated at the clubhouse and staff would support a deviation from this requirement.
- 5. Wetland and Woodland Review Letters: There are a number of outstanding issues noted in the wetland and woodland review letters that should be addressed before the plan proceeds to the Planning Commission.
- 6. Master Deed and By-laws: The Master Deed and By-laws must be submitted for review with the Final Site Plan submittal.
- 7. Lighting: The hours of operation should be added to the photometric plan. The applicant should also add additional lighting around the clubhouse entrances and loading area to comply with the minimum illumination standards detailed in the lighting review chart. Light fixtures adjacent to residential districts must be full cut-off. The applicant has proposed decorative lighting throughout the site that will complement the site design and provided amenities. Staff would support a deviation from the ordinance requirements since a united lighting theme is provided throughout the development.
- 8. Signage: Exterior Signage is not regulated by the Planning Division or Planning Commission. Please contact Jeannie Niland (248.347.0438) for information regarding sign permits.

### Ordinance Deviations

Per Section 904G.1, consistent with the Special Development Option concept, and toward encouraging flexibility and creativity in development, departures from compliance with the standards provided for an SDO project, may be granted in the discretion of the City Council as part of the approval of a SDO project in a GE District. Such departures may be authorized on the condition that there are recognized and specific features or planning mechanisms deemed adequate by the City Council designed into the project for the purpose of achieving the objectives intended to be accomplished with respect to each of the regulations from which a departure is sought.

The following are deviations from the Zoning Ordinance and other applicable ordinances shown on the concept plan:

- 1. A deviation for the deficient loading area for the proposed clubhouse (940 sq. ft. required, 480 sq. ft. provided):
- 2. A deviation to permit lighting fixtures that are not full cut-off adjacent to residential zoning;
- 3. Landscape waivers for the following items:
  - a. A decorative fence along the Grand River Avenue frontage has been provided in lieu of the required berm;
  - b. Evergreen trees have been proposed in place of canopy trees required for each residential unit: and
  - c. The applicant has elected to request a waiver for the lack of large shurbs around the

Procktown

Brooktown JSP14-56

existing detention basin.

### Site Addressing

The applicant should contact the Building Division for an address prior to applying for a building permit. Building permit applications cannot be processed without a correct address. The address application can be found on the Internet at <a href="https://www.cityofnovi.org">www.cityofnovi.org</a> under the forms page of the Community Development Department.

December 30, 2014

Page 5 of 5

Please contact Jeannie Niland [248.347.0438] in the Community Development Department with any specific questions regarding addressing of sites.

### Street and Project Name

Staff understands a new project name will be proposed. Street names and the project name have not been considered and approved by the Street and Project Naming Committee. The applicant should contact Richelle Leskun at <a href="mailto:rleskun@cityofnovi.org">rleskun@cityofnovi.org</a> or 248-347-0579 to arrange an application to the Street and Project Naming Committee.

### **Pre-Construction Meeting**

Prior to the start of any work on the site, Pre-Construction (Pre-Con) meetings must be held with the applicant's contractor and the City's consulting engineer. Pre-Con meetings are generally held after Stamping Sets have been issued and prior to the start of any work on the site. There are a variety of requirements, fees and permits that must be issued before a Pre-Con can be scheduled. If you have questions regarding the checklist or the Pre-Con itself, please contact Sarah Marchioni [248.347.0430 or smarchioni@cityofnovi.org] in the Community Development Department.

### Chapter 26.5

Chapter 26.5 of the City of Novi Code of Ordinances generally requires all projects be completed within two years of the issuance of any starting permit. Please contact Sarah Marchioni at 248-347-0430 for additional information on starting permits. The applicant should review and be aware of the requirements of Chapter 26.5 before starting construction.

### Response Letter

A letter from either the applicant or the applicant's representative addressing comments in this and other review letters is required prior to consideration by the Planning Commission and with the next plan submittal.

If the applicant has any questions concerning the above review or the process in general, do not hesitate to contact me at 248.347.0586 or <a href="mailto:kapelanski@cityofnovi.org">kkapelanski@cityofnovi.org</a>.

Kristen Kapelanski, AICP, Planner

Attachments: planning and lighting review chart

### Planning Review Summary Chart

JSP14-56 Brooktown

Gateway SDO Concept Plan Review Plan Date: 11-21-14

### Bolded items must be addressed

			Meets	
Item	Required	Proposed	Require- ments?	Comments
Master Plan	Town Center Gateway (recommended)	No change	Yes	
Zoning (Article 9A)	GE, Gateway East	GE, Gateway East	Yes	
Use (Section 902A and 904A)	Office Uses, Restaurants, Publicly Owned Parks, Retail Business Uses, Retail Business Service Uses, Funeral Homes, Post Office, Uses determined to be similar, or customarily incident to above uses.  Section 904A Special Development Option (SDO) Uses: Multiple	Multiple-family	Yes	Revision to approved SDO Agreement required  The plan shall be evaluated per the criteria noted in Section 904D.2 and Section 904G.2.a(2)
Floor Area	Family Uses, Non- Residential Use not otherwise allowed Maximum Floor Area	0.34 FAR	Yes	
Ratio (Section 903A.2.a)	Ratio (ratio of gross square feet of building area to gross land area of site less existing ROW) shall be 0.275. With the SDO option the FAR can be increased to .50			
Building Height (Sec. 903A.2.b and c, footnotes (k) and (o) of the Schedule of Regulations)	35' maximum (50' for SDO) 2 stories maximum (3 stories maximum for SDO) Any structure within 300 feet of a one-family residential district shall be limited to a maximum height of 35 feet	Approximately 28'	Yes	
Maximum floor area (Section	No individual retail sales or personal service	NA	Yes	

	T	I	T	<u> </u>
			Meets	
Itom	Doguirod	Dranged	Require-	Comments
Item	Required	Proposed	ments?	Comments
903.A.2.d)	establishment shall			
	exceed 20,000 sq ft of total GFA			
Ruilding Sethack	(Section 903A.6.a)			
Front Yard	Maximum: 90 feet from	Buildings are	Yes	
abutting a	centerline of major	located 90 feet	103	
major	thoroughfare. City	from the		
thoroughfare	Council may alter &	<u>centerline</u> of		
(North)	approve variance with	Grand River.		
	approval of the SDO Plan			
	Minimum: 70 feet from			
	centerline of major			
	thoroughfare		1	
Interior Side	0 feet minimum	69 feet +\-	Yes	
Yard (East)			1	
Interior Side	0 feet minimum	55 feet +\-	Yes	
Yard (West)	20 fo at paining up	01 foot .\	Voc	
Rear Yard (South)	30 feet minimum	81 feet +\-	Yes	
· · · · · · · · · · · · · · · · · · ·	n Private Drives (Section 903)	163)		
Front	10 feet minimum	All buildings	Yes	
Hont	10 rect minimum	appear to meet	103	
		this standard		
Side	0 feet minimum	All buildings	Yes	
		appear to meet		
		this standard		
Rear	0 feet minimum	All buildings	Yes	
		appear to meet		
		this standard		
Parking Setback		I s.	1,,	
Front Yard	No front yard parking is	None proposed	Yes	
(North)	permitted.			
Side yard	Side yard parking	No side yard	N/A	
parking	adjacent to a front yard	parking lots		
adjacent to	shall be setback from the	proposed		
a front yard	front building façade line			
(South)	by a minimum of 5 feet.		<u> </u>	
Side Yard	10 feet minimum	More than 10 ft	Yes	
(West)				
Side Yard	10 feet minimum	11 feet	Yes	
(East)			1	
Rear Yard	10 feet minimum	More than 10	Yes	
(North)	Double at late the U.	feet	\/	
Parking lot	Parking lots shall be	Decorative	Yes	
screening from	screened from all major	fence with brick		
all major	thoroughfares. Screening	piers and		
thoroughfares	may be accomplished	supplemental		

	T	ı		
			Meets	
lt a ma	Do avviro d	Dramanad	Require-	Commonto
Item	Required	Proposed	ments?	Comments
(Section	through the provision of	plantings		
903A.7.b)	any combination of the following:	proposed		
	1. 2.5 foot high			
	ornamental brick or			
	stone wall with			
	landscape breaks.			
	2. Plantings with certain			
	opacity standards.			
	Existing natural			
	vegetation augmented			
	to achieve opacity			
Number of	standards.	75.6 spaces	Yes	
Parking	2 bed.units - 2 spaces per unit req. (168 units * 2 =	756 spaces provided for	162	
Spaces	336 spaces required)	living units		
(Section	3 bed.units - 2.5 spaces			
2505.14.d.(2)	per unit req. (42 units * 2.5	Community		
and 2505.14.	= 105 spaces required)	building and		
c.(17)		pool - 12 spaces		
	441 spaces required for			
	living units	Mailbox station		
	Pool and community	(near Bldg. 4) – 7 spaces		
	building (private swim	spaces		
	club)	Add' parking		
	1 space for each 4	(near Bldg. 14) -		
	member families	9 spaces		
	210/4 = 53 spaces			
		Add' parking		
	Total spaces required for	(near Bldg. 19) –		
	Residential uses – 494	4 spaces		
Off street	spaces Off-street parking shall be	Parking	Yes	
parking	provided within the	proposed in off-	103	
(Section	building, with a parking	street parking		
903A.3)	structure physically	lots within 300		
	attached to the building,	feet of the		
	or in a designated off-	buildings, in		
	street parking area within	residential		
	300 feet of the building.	garages and in		
		residential driveways		
Parking space,	9' x 19' parking space	9' x 19' parking	Yes	
lane	dimensions for 90 degree	space	103	
dimensions	spaces	dimensions for 90		
(Sect. 2506.2	<u> </u>	degree spaces		
and 2514.1.B)		adjacent to		
		private drive		

	I		Meets	
			Require-	
Item	Required	Proposed	ments?	Comments
		Driveway spaces 9' x 19'  Garage spaces appear adequate		
Barrier Free Spaces (Barrier Free Code)	1 van accessible barrier free space required at clubhouse	3 barrier free spaces proposed all van accessible	Yes	Provide barrier free signage for each barrier free space
Open Space (Section 903A.8)	A minimum of 25% of the gross area of each development site shall be comprised of open space, such as permanently landscaped open spaces, plazas, pocket parks, internal walkways and similar features accessible to non-residential occupants.	33.6% open space	Yes	
Sidewalks and Bicycle Paths (Section 903A.10, City Code Section 11-278 and Barrier Free Code)	Sidewalks and/or bike paths required along streets. Sidewalks along Grand River shall be 8' wide  5' wide internal pedestrian connections	8' wide path along Grand River.  3' to 5' internal sidewalks and entrance paths in some areas	No	See engineering review letter for additional information
	Sidewalks shall be provided between parking areas and pedestrian entrances  Cross walks should be placed at 90 degrees	Sidewalks provided from all pedestrian entrances to sidewalks or parking areas  Crosswalks and ramps provided on site		
Adjacency (Section 903A.16)	Council may impose conditions to ensure compatibility with/between adjacent			Conditions may be considered as part of the revised SDO Agreement

	T		_	
			Meets	
			Require-	
Item	Required	Proposed	ments?	Comments
Conoral	properties: a. The establishment of landscaping, berm or wall if there is a demonstrated need, applying accepted planning and noise attenuation principles. b. The use of compatible site improvements, such as signage, lighting, etc.	Dorimator	Vos	Conditions moules
General Design Standards: Perimeter setback and berming (Section 904E.3. (a))	There shall be a perimeter setback and berming, as found to be necessary by Council to buffer the development from surrounding properties. Items to be taken into consideration are the uses adjacent to the development, the relative topography of the land, the height of the structures.	Perimeter setbacks meet or exceed ordinance standards  Existing topography shown plan	Yes	Conditions may be considered as part of the revised SDO Agreement
General Design Standards: Underground utilities (Section 904E.3. (b))	Underground installation of utilities required, including electricity & telecommunications facilities, as found necessary/ appropriate by the City.	Underground utilities proposed	Yes	
General Design Standards: exterior consistent with character of the community (Section 904E.3. (d))	Signage, lighting, streetscape, landscaping, building materials for the exterior of all structures, and other features of the project, shall be designed and completed with the objective of achieving an integrated and controlled development, consistent with the character of the community, surrounding development or developments, and natural features of the area. The Grand River Corridor Plan design features shall be	Grand River Landscape wall, light fixtures, plant material, and building façade details provided.  Narrative details not provided for proposed landscape amenities	Yes	Applicant should provide a narrative description of landscape amenities (i.e. decorative paving, tree grates, benches, bike racks, planters, pathway signs, etc.)

			Meets	
			Require-	
Item	Required	Proposed	ments?	Comments
	incorporated, as is			
	reasonable.		.,	
General Design	Efficient traffic circulation and reduction of	Boulevard access drive on	Yes	
Standards:	driveways is encouraged.	Grand River		
Traffic	Specific standards	Avenue. Access		
circulation	provided in this section for	drives are		
(Sec 904E.3.	shared <u>rear access drives</u>	located in front		
(f))		and behind		
	Drives encouraged to be	buildings,		
	located <u>behind</u> the	Front access		
	buildings. Minimum of 300 feet, and maximum	drive is approx.		
	of 650 feet from	225 feet from		
	centerline of Grand River.	centerline of		
		Grand River.		
Do ou de a al	Minimourno	Cito des la 07 70	Vo-	
Required conditions for	Minimum acreage for a project is 5 acres unless	Site size is 26.62 acres	Yes	
SDO:	varied by City Council.	acies		
minimum	varied by only courien.			
acreage (Sec.				
904F.2)				
Required	Minimum public road	Grand River	Yes	
conditions for	frontage is 300 feet along	Avenue: over		
SDO: road	a single thoroughfare	500 feet		
frontage (Sec. 904F.3)	unless varied by City Council.			
Maximum	The total number of	Total rooms	Yes?	Applicant should
Rooms	rooms (not including	proposed		provide total number of
Permitted	kitchen, dining and	unknown		bedrooms, living rooms
(Sec. 904F.5	sanitary facilities) shall not			and offices in entire
(a))	be more than the area of			development
	the parcel in square feet,			
	divided by 1,600.			
	Permitted rooms = <b>725</b>			
	((26.62 ac X 43,560 sq.			
	ft.)/1600)			
Required	All trash receptacles and	Waste removal	Yes	Provide draft language
conditions for	trash collection areas	plan for curb side		in the Master Deed
SDO: <u>Trash</u>	shall be screened from view and shall not be	pick up of containers from		restricting the storage of waste to inside of
receptacles (Section 904F.5	placed within 10 feet of	individual		buildings except for
(b))	any wall of a dwelling	residential units		trash pick-up days and
	structure which contains	and clubhouse		prohibiting the
	openings involving living			placement of

	1	1		
			Meets	
			Require-	
Item	Required	Proposed	ments?	Comments
	Additional dumpster locations throughout the property (particularly in the residential areas), or a residential waste removal plan acceptable to the City Council, shall be determined by the City Council at the time of Site Plan approval.			containers in driveways, sidewalks and streets
Loading Spaces (Section 2507.2)	Within the GE Districts, loading space shall be provided in the rear yard at a ratio of 10 sq ft for each front foot of building. In the case of a double frontage lot, loading-unloading, as well as trash receptacles may be located in an interior side yard beyond the minimum side yard setback requirement of the district.  940 sq. ft. of loading space required	480 sq. ft. loading zone proposed west of clubhouse	No	Consistent with the Special Development Option concept, and toward encouraging flexibility and creativity in development, departures from compliance with the standards provided for an SDO project, may be granted in the discretion of the City Council as part of the approval of a SDO project in a GE District. Such departures may be authorized on the condition that there are recognized and specific features or planning mechanisms deemed adequate by the City Council designed into the project for the purpose of achieving the objectives intended to be accomplished with respect to each of the regulations from which a departure is sought.  Staff would support a deviation for the deficient size of the loading area given the nature of the clubhouse

			Meets	
			Require-	
Item	Required	Proposed	ments?	Comments
				use
Dumpster (Section 16-20 of City Code)	Screen wall or fence required for all dumpsters, must be at least five feet in height, and provided on three sides.	No dumpsters proposed	N/A	
Dumpster Enclosure (Sections 2503.2.F and 2520.1)	Dumpster enclosure to be located in rear yard, and set back from property line a distance equivalent to the parking lot setback. It is to be located as far from barrier free spaces as possible.			
	Enclosure to match building materials and include internal bumpers to protect the enclosure Gate should be nontransparent wood or metal matching the building			
Exterior Lighting (Sect. 2511)	Photometric plan and exterior lighting details needed at time of Preliminary Site Plan Review	Plan submitted	See lighting review chart	
	A residential development entrance light must be provided at the entrance to the development off of Grand River Ave.			
Residential Density (Section 904F.5 (f) footnote 6)	For all residential development, residential density shall be calculated for the net site area of the development	7.89 units per acre proposed	Yes	
	2 bedroom units/net site acre – 9.07 units/acre permitted 3 bedroom units/net site acre – 6.81 units/acre			
	permitted			

			Meets	
			Require-	
Item	Required	Proposed	ments?	Comments
Residential Density (Section 904F.5 (f) footnote 7)	For interior buildings within a site, buildings with a front-to front relationship shall have a minimum separation of 30 feet. All other interior buildings shall have a minimum separation of 15 feet (30 feet for buildings 30 feet or more in height).	All buildings separated by at least 30 feet	Yes	
Phasing of construction (Section 904G.1.c)	Upon completion, each phase, considered together with other completed phases, shall be capable of standing on its own in terms of the presence of services, facilities, and open space, and shall contain the necessary components to insure protection of natural resources and the health, safety, and welfare of the users of the planned gateway development and the residents and property in the surrounding area.	21 phases proposed  Phase 1: roadways, infrastructure, clubhouse & pool and Building 1  Subsequent phases to occur one building with related driveways and landscaping	Yes	
Bicycle Parking Facilities (Sec. 2526)	1 space for each 5 dwelling units=42 spaces required  Located along the building approach line & easily accessible from the building entrance  Max. 120 ft. from entrance being served or the nearest auto parking space to that entrance  Be accessible via a paved 6 ft. route & separated from auto facilities  4 ft. maneuvering lane	44 bicycle parking spaces distributed throughout site	Yes	

Item	Required	Proposed	Meets Require- ments?	Comments
	with a 6 ft. parking space width & a depth of 2 ft. for single spaces & 2.5 ft. for double spaces			
Economic impact	Total cost of the proposed building & site improvements  Expected sales price of new homes  Number of jobs created (during construction, and if known, after a building is occupied)	Estimated project value \$17,000,000 with estimated tax revenue of \$447,830  Est. 320 jobs created during construction with 12 jobs to provide continued employment upon completion		
Residential Entryway Signs (Chpt. 28)	Signs are not regulated by the Planning Division or Planning Commission	Signage appears to be indicated	If a residential entryway sign is proposed, contact Jeannie Niland at 248.347.0438 or iniland@cityofnovi.org for information	
Legal Documents	Conservation easement revisions may be required  Master Deed must be submitted with Final Site Plan review			nd and woodland review arding conservation t(s)

### **Lighting Review Summary Chart** Brooktown JSP14-56

Brooktown JSP14-56 Concept Plan Review Plan Date: 12-01-14


n Date: 12-01-14	1	T	T
		Meets	
Item	Required	Requirements?	Comments
Intent (Section 2511.1)	Establish appropriate minimum levels, prevent unnecessary glare, reduce spillover onto adjacent properties, reduce unnecessary transmission of light into the night sky	Yes	
Lighting plan (Section 2511.2.a.1)	Site plan showing location of all existing and proposed buildings, landscaping, streets, drives, parking areas and exterior lighting fixtures	Yes	
Lighting Plan (Section 2511.2.a.2)	Specifications for all proposed and existing lighting fixtures including:  Photometric data Fixture height Mounting & design Glare control devices Type and color rendition of lamps Hours of operation Photometric plan	No	Hours of operation should be indicated
Required conditions (Section 2511.3.a)	Height not to exceed maximum height of zoning district (30 feet) or 25 feet where adjacent to residential districts or uses.	Yes	
Required Notes (Section 2511.3.b)	- Electrical service to light fixtures shall be placed underground - No flashing light shall be permitted - Only necessary lighting for security purposes and limited operations shall be permitted after a site's hours of operation.	Yes	

		Meets	
Item	Required	Requirements?	Comments
Required conditions (Section 2511.3.e)	Average light level of the surface being lit to the lowest light of the surface being lit shall not exceed 4:1.	Yes	Comments
Required conditions (Section 2511.3.f)	Use of true color rendering lamps such as metal halide is preferred over high and low pressure sodium lamps.	Yes	
Minimum Illumination (Section 2511.3.k)	- Parking areas- 0.2 min - Loading and unloading areas- 0.4 min - Walkways- 0.2 min - Building entrances, frequent use- 1.0 min - Building entrances, infrequent use- 0.2 min	No	Additional lighting appears to be needed at the clubhouse entrances and loading areas
Maximum Illumination adjacent to Non- Residential (Section 2511.3.k)	When site abuts a residential district, maximum illumination at the property line shall not exceed 0.5 foot candle	Yes	
Cut off Angles (Section 2511.3.1(2))	All cut off angles of fixtures must be 90 degrees when adjacent to residential districts	Decorative lighting without full cut-off proposed	Consistent with the Special Development Option concept, and toward encouraging flexibility and creativity in development, departures from compliance with the standards provided for an SDO project, may be granted in the discretion of the City Council as part of the approval of a SDO project in a GE District. Such departures may be authorized on the condition that there are recognized and specific features or planning mechanisms deemed adequate by the City Council designed into the project for the purpose of achieving the objectives intended to be accomplished with respect to each of the regulations

Item	Required	Meets Requirements?	Comments
			from which a departure is sought.
			Staff would support a deviation for lack of full cut-off fixtures given the nature and design of the use

Prepared by Kristen Kapelanski, *AICP* kkapelanski@cityofnovi.org

(248) 347-0586



### **MEMORANDUM**



TO: BARBARA MCBETH; COMMUNITY DEVELOPMENT

FROM: JEREMY MILLER, E.I.T.; STAFF ENGINEER

SUBJECT: JSP14-0056 HUNTLEY MANOR CONCEPT PLAN UPDATES

**DATE:** JANUARY 30, 2015

This memo is to provide an updated review of the concept plan for Huntley manor. Engineering issued a concept plan review letter on January 5, 2015 that reviewed the plan that was submitted for this site and did not recommend approval of the concept plan. There were two comments in the letter that identify the reason for staff's recommendation for denial. The applicant has provided additional information to address those comments. We are issuing this memo to update our recommendation as detailed below.

### Comment 1—Sidewalks on Private streets

The applicant has revised the plans to show the required sidewalk on both sides of the proposed private street.

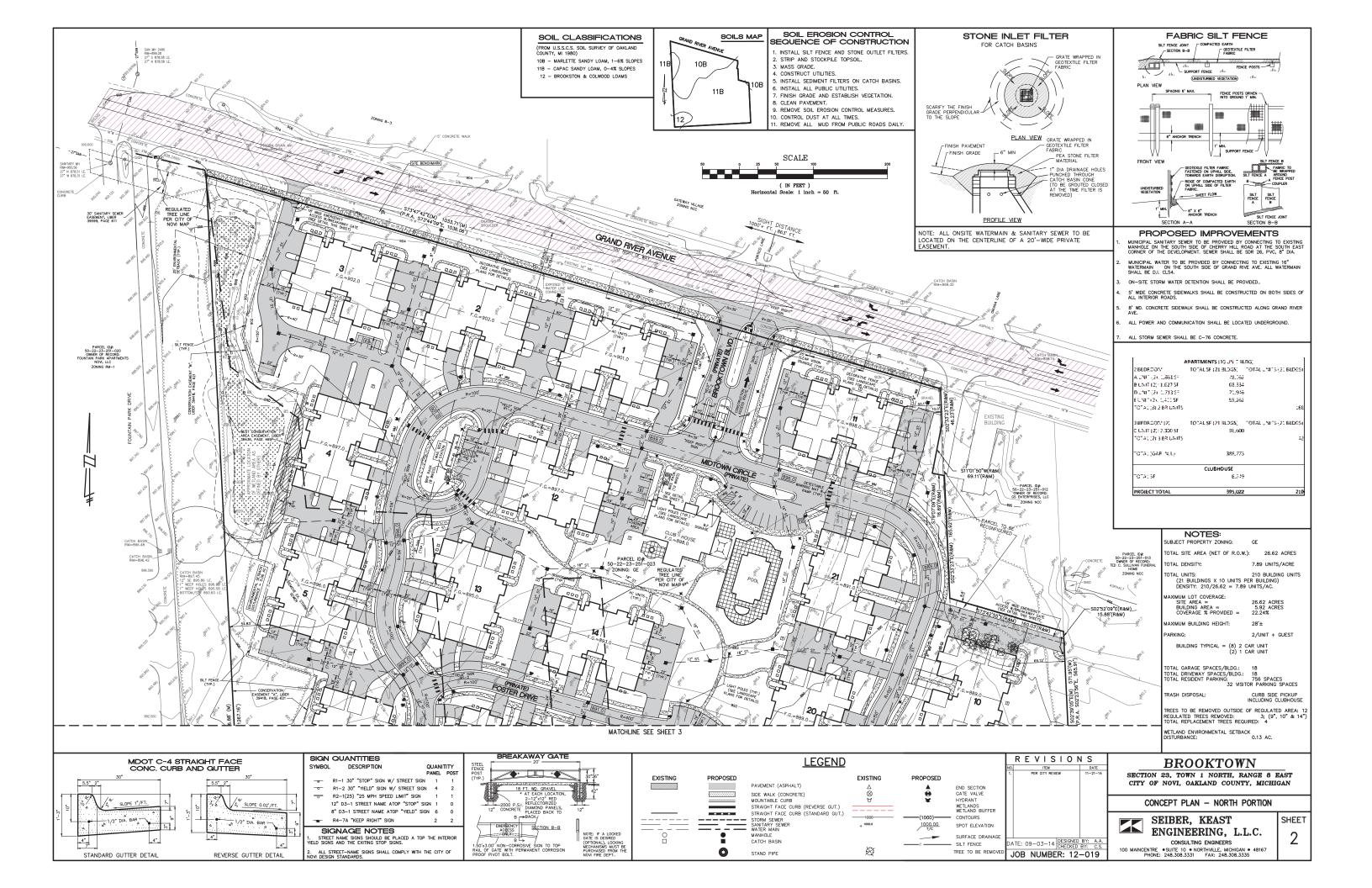
### Comment 2—Pathway Connections

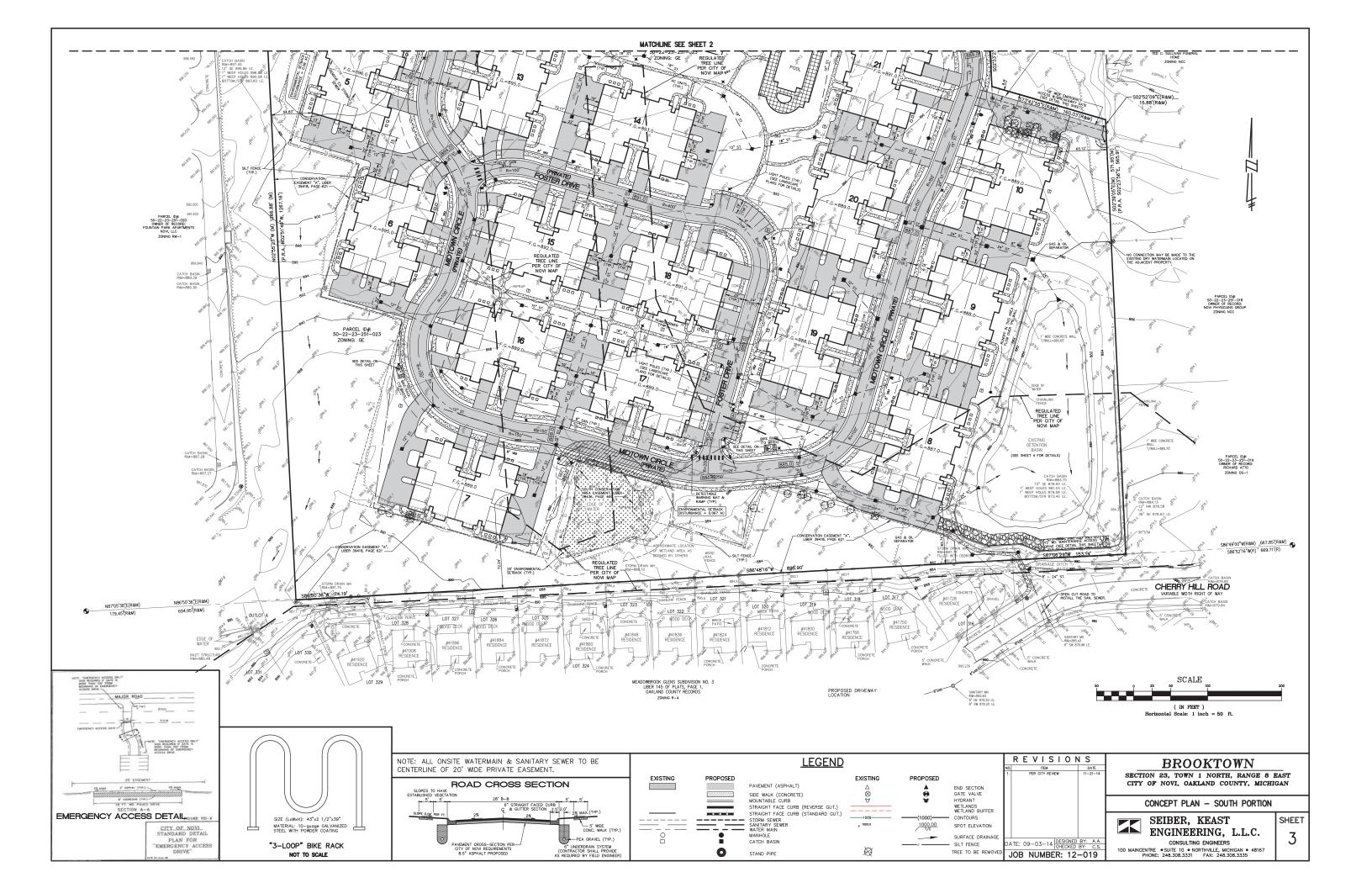
The applicant has revised the plans to show the required pathway connections to Grand River, Cherry Hill Road and to the parcel to the east.

Engineering can recommend approval of the revised concept plan subject to the conditions listed above.

cc: Brian Coburn, Engineering Manager

Kristen Kapelanski, Planner







### PLAN REVIEW CENTER REPORT

January 5, 2015

### **Engineering Review**

Brooktown JSP14-0056

### **Applicant**

GR MEADOWBROOK LLC

### Review Type

Concept Plan

### **Property Characteristics**

Site Location:

S. of Grand River Ave. and W. of Meadowbrook Road

Site Size:

26,62 acres

Plan Date:

11/21/14

### **Project Summary**

- Construction of an approximately 21 building multi-family development and associated roads and parking. Site access would be provided by private roadways off of Grand River Avenue.
- Water service would be provided by an 8-inch extension from the existing 16-inch water main along the south side of Grand River Ave., along with 9 additional hydrants.
- Sanitary sewer service would be provided an 8-inch extension from the existing 8inch sanitary sewer to the south east connecting on the south side of Cherry Hill Road.
- Storm water would be collected by a single storm sewer collection system and detained in an existing on site basin.

### Recommendation

Approval of the Concept Plan is NOT recommended.

### Comments:

The Preliminary Site Plan does not meet the general requirements of Chapter 11 of the Code of Ordinances, the Storm Water Management Ordinance and/or the Engineering Design Manual. The following items must be addressed prior to resubmittal:

- 1. In accordance with the new pathway ordinance, a sidewalk shall be provided on both sides of the proposed private streets.
- 2. Additionally pathway connections shall be made between this development and the adjacent properties. Pathway connection should be provided to Cherry Hill and to the vacant parcel to the east.

### Additional Comments (to be addressed prior to the Final Site Plan submittal):

### <u>General</u>

- 3. A full engineering review of the plans was not completed based on the limited information provided in this conceptual plan. The Engineering Division reserves the right to add comments to future plans when additional information is provided for review.
- 4. Provide a traffic control sign table listing the quantities of each sign type proposed for the development. Provide a note along with the table stating all traffic signage will comply with the current MMUTCD standards.
- 5. Provide a traffic control plan for the proposed road work activity (City roads).
- 6. Provide a construction materials table on the Utility Plan listing the quantity and material type for each utility (water, sanitary and storm) being proposed.
- 7. Provide a utility crossing table indicating that at least 18-inch vertical clearance will be provided, or that additional bedding measures will be utilized at points of conflict where adequate clearance cannot be maintained.
- 8. Soil borings shall be provided for a preliminary review of the constructability of the proposed development (roads, basin, etc.). Borings identifying soil types, and groundwater elevation should be provided at the time of Preliminary Site plan.
- 9. A letter from either the applicant or the applicant's engineer must be submitted with the Preliminary Site Plan submittal highlighting the changes made to the plans addressing each of the comments in this review.

### Water Main

- 10. Note that a tapping sleeve, valve and well will be provided at the connection to the existing water main.
- 11. Provide a profile for all proposed water main 8-inch and larger.
- 12. Provide a water main stub for future connection to the east.
- 13. Three (3) sealed sets of revised utility plans along with the MDEQ permit application (1/07 rev.) for water main construction and the Streamlined Water Main Permit Checklist should be submitted to the Engineering Department for review, assuming no further design changes are anticipated. Utility plan sets shall include only the cover sheet, any applicable utility sheets and the standard detail sheets.

# Sanitary Sewer

- 14. An open cut of Cherry Hill Road will not be permitted. The applicant must use bore and jack instead.
- 15. Provide a sanitary sewer basis of design for the development on the utility plan sheet.
- 16. The Oakland County Water Resource Commission IWC form for non-domestic sites must be submitted prior to Final Stamping Set approval.
- 17. Provide a sanitary sewer basis of design for the development on the utility plan sheet.
- 18. Note on the construction materials table that 6-inch sanitary leads shall be a minimum SDR 23.5, and mains shall be SDR 26.
- 19. Provide a note on the Utility Plan and sanitary profile stating the sanitary lead will be buried at least 5 feet deep where under the influence of pavement.
- 20. For 8-inch and larger extensions Provide a testing bulkhead immediately upstream of the sanitary connection point. Additionally, provide a temporary 1-foot deep sump in the first sanitary structure proposed upstream of the connection point, and provide a secondary watertight bulkhead in the downstream side of this structure.
- 21. Seven (7) sealed sets of revised utility plans along with the MDEQ permit application (11/07 rev.) for sanitary sewer construction and the Streamlined Sanitary Sewer Permit Certification Checklist should be submitted to the Engineering Department for review, assuming no further design changes are anticipated. Utility plan sets shall include only the cover sheet, any applicable utility sheets and the standard detail sheets. Also, the MDEQ can be contacted for an expedited review by their office.

# Storm Sewer

- 22. Provide a 0.1-foot drop in the downstream invert of all storm structures where a change in direction of 30 degrees or greater occurs.
- 23. Match the 0.80 diameter depth above invert for pipe size increases.
- 24. Storm manholes with differences in invert elevations exceeding two feet shall contain a 2-foot deep plunge pool.
- 25. Provide a four-foot deep sump and an oil/gas separator in the last storm structure prior to discharge to the storm water basin.
- 26. Label the 10-year HGL on the storm sewer profiles, and ensure the HGL remains at least 1-foot below the rim of each structure.
- 27. Provide a schedule listing the casting type and other relevant information for each proposed storm structure on the utility plan. Round castings shall be provided on all catch basins except curb inlet structures.
- 28. Show and label all roof conductors, and show where they tie into the storm sewer.

# Storm Water Management Plan

- 29. The Storm Water Management Plan for this development shall be designed in accordance with the Storm Water Ordinance and Chapter 5 of the new Engineering Design Manual.
- 30. Provide release rate calculations for the three design storm events (first flush, bank full, 100-year).
- 31. Provide a soil boring in the vicinity of the storm water basin to determine soil conditions and to establish the high water elevation of the groundwater table.

# Paving & Grading


- 32. Provide more direct pathway connections between buildings 1, 2, 3, and 11 and the existing pathway along Grand River Avenue.
- 33. The right-of-way sidewalk shall continue through the drive approach. If like materials are used for each, the sidewalk shall be striped through the approach. The sidewalk shall be increased to 6/8-inches thick along the crossing or match the proposed cross-section if the approach is concrete. The thickness of the sidewalk shall be increased to 6/8 inches across the drive approach. Provide additional spot grades as necessary to verify the maximum 2-percent cross-slope is maintained along the walk.
- 34. Provide top of curb/walk and pavement/gutter grades to indicate height of curb adjacent to parking stalls or drive areas.

Please contact Jeremy Miller at (248) 735-5694 with any questions.

cc:

Brian Coburn, Engineering

Kristen Kapelanski, Community Development Department





January 14, 2015

Barbara McBeth, AICP Deputy Director of Community Development City of Novi 45175 W. 10 Mile Road Novi, MI 48375

SUBJECT: BROOKTOWN, Traffic Review for Conceptual Plan

JSP#14-0056

Dear Ms. McBeth,

URS has completed our review of the conceptual site plan submitted for the above referenced development. Our comments are as follows:

#### 1. General Comments

- a. The applicant, GR Meadowbrook, LLC, is proposing the development of a 26.62 acre parcel on the south side of Grand River Avenue, approximately 1/4 mile west of Meadowbrook Road.
- b. The proposed development is a 210-unit (21 building) multi-family apartment complex.

#### 2. Potential Traffic Impacts

- a. The development is expected to generate more than 100 vehicles per peak hour and more than 750 trips per day; therefore, a Traffic Impact Assessment (TIA) is required. Fleis & VandenBrink completed a TIA in November 2014, which indicated that:
  - i. The Brooktown Boulevard and Portico Lane approaches would operate at a Level of Service E or F during the peak periods, but the 95th percentile queue will only be 3 or 4 vehicles.
  - ii. A right turn taper only is required on Grand River Avenue at the Brooktown Boulevard approach. The right turn taper shown on the concept plan is in compliance with the City of Novi Code of Ordinances.
- 3. **External Site Access and Operations** The site access, provided along Grand River Avenue is in general compliance with the City of Novi Code of Ordinances. URS offers the following comments.
  - a. Driveway spacing is in compliance.
  - b. The applicant should provide additional details regarding the placement and design of the island at the entrance to the development, specifically the location and length, so that URS can review compliance with Figure IX.3 of the City of Novi Design and Construction Standards.
  - c. The applicant should consider providing further analysis of the left-turning interactions to and from the site along Grand River Avenue and the



potential for left-turn locking with those vehicles entering/existing Portico Lane on the north side of Grand River Avenue.

# 4. Internal Site Access and Operations –

- a. Throughout the site, there are parking stall locations where the depth of the space is only 17'. The applicant should provide further details regarding the curb and sidewalk design at these locations to review compliance with Section 2509.3c(2)(c) of the City of Novi Code of Ordinances.
- b. The Notes section on sheet 2 calls for 32 visitor parking spaces and after counting the parking spaces labeled on the site, there are 42 visitor spaces with three (3) of those marked for handicap parking. The applicant should revise the Notes section.
- c. While bicycle parking is provided throughout the site and the quantity provided is in compliance with the City of Novi Code of Ordinances Section 2526.2a, details regarding space depth and width are not provided. The applicant should provide such details prior to URS conducting a thorough review.
- d. Section 5.10.1.B.iv of the City of Novi Zoning Ordinance states that "for major and minor private drives, the minimum centerline radii shall be onehundred (100) feet;" however, adjacent and on-street parking shall be limited near curves with less than two-hundred thirty (230) feet of centerline radius. The applicant should consider providing details to indicate where on-street parking will and will not be permitted throughout the site, specifically near those curves with less than two-hundred thirty (230) feet of centerline radius.

# 5. Signing and Pavement Marking

- a. The applicant should provide details regarding the barrier free parking signing proposed.
- b. The applicant should provide details as to why a yield sign would be necessary at the gated entrance.
- c. The applicant should provide details regarding the crosswalk markings proposed.
- d. The thru arrow shown at the exit of Brooktown Boulevard should be hollow if it is to demonstrate traffic flow and not a pavement marking.

#### 6. Bicycle and Pedestrian Master Plan

- a. The applicant should provide more details for the sidewalk stub and ramp designs.
- b. While the applicant is proposing to add sidewalk along the south side of Grand River Avenue, within the site boundaries, sidewalk does not exist to the east of the site along the south side of Grand River.
  - i. On the north side of Grand River Avenue, just east of Portico Lane, exists a small commercial development that may draw pedestrian traffic from the Brooktown development.
  - ii. Because no sidewalk exists to connect the pedestrians from the site to a safe crossing at Meadowbrook Road, the applicant could consider the pedestrian interactions that may occur at Grand River Avenue and Brooktown Boulevard and the potential for unsafe crossing of Grand River Avenue.




The concept plan was reviewed to the level of detail provided and additional information may be required to complete the review of traffic-related elements. URS **recommends approval** of the concept plan as submitted, with the condition that the applicant provides additional detail and/or a narrative to address the aforementioned comments included in this review letter.

Sincerely,

**URS Corporation Great Lakes** 

Matthew G. Klawon, PE

Manager, Traffic Engineering and ITS Engineering Services





# PLAN REVIEW CENTER REPORT

December 30, 2014

# **Concept Plan Review**

Brooktown

### Petitioner

GR Meadowbrook LLC

#### **Review Type**

Gateway East Special Development Option Concept Plan

### Property Characteristics

Site Location: South side of Grand River Avenue, west of Meadowbrook Road

(Section 23)

Site Zoning: GE, Gateway East

Adjoining Zoning: North (across Grand River): B-3, General Business and NCC, Non-

Center Commercial; East: NCC and RM-1, Multiple-Family; West: NCC and OS, Office Service; South: R-4, One-Family Residential

Current Site Use: Vacant

Adjoining Uses: North: commercial; East: Fountain Park Apartments; West: vacant;

South: Meadowbrook Glens Subdivision

Site Size: 26.62 acresPlan Date: 11-21-14

The proposed use is a multifamily residential development. This review is based upon requirements of multifamily developments, as well as Ordinance requirements for the Gateway East District.

### **Recommendation**

Approval of the Concept Plan for Brooktown is recommended.

# **Ordinance Considerations**

### Adjacent to Public Rights-of-Way - Berm (Wall) & Buffer (Sec. 2509.3.b.)

- 1. The project area is adjacent to Grand River Avenue. A 34' wide greenbelt is required. No parking or buildings are within this greenbelt. Please depict the greenbelt on the plan. One canopy tree or large evergreen per 35 L.F. is required within the buffer. This requirement has been met.
- 2. One sub-canopy tree per 25 l.f. is required. This requirement has been met.
- 3. A 4' high berm with a 4' wide crest is typically required. The Applicant has proposed a decorative fence instead. This will require a waiver from the Ordinance provisions. Staff would support this waiver.

### Street Tree Requirements (Sec. 2509.3.b.)

- 1. One street tree is required per 35 L.F. of Grand River frontage. This requirement has been met.
- 2. One street tree is required per 35 L.F. of interior road frontages. This requirement has been met.

### Parking Landscape (Sec. 2509.3.c.)

1. Parking lot islands are required such that no parking area has more than 15 contiguous parking spaces. No large parking areas are proposed. This requirement has been met.

# Parking Lot Perimeter Canopy Trees (Sec. 2509.3.c.(3))

1. No major parking areas are proposed. Small guest/visitor parking areas are landscaped with canopy trees required under the street and unit count requirements and have been adequately landscaped. This requirement has been met.

## Building Foundation Landscape (Sec. 2509.3.d.)

- 1. A 4' wide landscape bed is required at the foundations of the proposed buildings. This requirement has been met.
- 2. Three (3) canopy trees are required for each proposed unit. Two hundred fifty two (252) trees are required. This required count has been met. However, the Applicant is proposing the use of evergreens to reach the required count. The Ordinance only allows canopy trees and the applicant has requested a waiver to permit the use of evergreen trees.
- 3. Typical building foundation plantings have been provided for each of 4 different residential building exposures.
- 4. The proposed clubhouse has been landscaped per Ordinance requirements.
- 5. Please also note that the Entry Drive has been landscaped appropriately and that 5' decorative screen walls are proposed.
- 6. Exterior utility equipment must be screened with landscape. This requirement appears to have been met.

### Plant List (LDM)

1. The Plant List as provided meets the requirements of the Ordinance and the Landscape Design Manual.

#### Planting Notations and Details (LDM)

1. Planting Details and Notations meet the requirements of the Ordinance and the Landscape Design Manual.

# Storm Basin Landscape (LDM)

1. A storm basin exists that will be utilized for the proposed development. The Applicant has proposed adding canopy trees above the high water line. This will be a good addition as there are no trees in this area at this time. Please also note that this basin is sunken low and is behind a large retaining wall to the west. It is fenced and well screened from the majority of the site. Typically large shrubs would be required. These were not installed with the original construction of the plan. Due to the fact that this basin must be indefinitely maintained, and because it has a single point of access, installation of large shrubs is not practical. Access must be maintained around the basin. The purpose of planting large shrubs around a basin is geese control. Because the basin is sunken and fenced, no problem currently exists with geese occupying the pond. The Applicant has chosen to seek a waiver for the installation of large shrubs around the basin.


# <u>Irrigation (Sec. 2509 3.f.(6)(b))</u>

1. An Irrigation Plan and Cost Estimate have been provided.

Please follow guidelines of the Zoning Ordinance and Landscape Design Guidelines. This review is a summary and not intended to substitute for any Ordinance. For the landscape

requirements, see the Zoning Ordinance landscape section on 2509, Landscape Design Manual and the appropriate items in the applicable zoning classification.

Reviewed by: Kristen Kapelanski





January 6, 2015

Ms. Barbara McBeth
Deputy Director of Community Development
City of Novi
45175 W. Ten Mile Road
Novi, Michigan 48375

Re: Brooktown (JSP14-0056)

Wetland Review of the Concept Plan (PSP14-0209)

Dear Ms. McBeth:

Environmental Consulting & Technology, Inc. (ECT) has reviewed the Concept Plan for the proposed Brooktown project prepared by Seiber, Keast Engineering, L.L.C. dated November 21, 2014. The Plan was reviewed for conformance with the City of Novi Wetland and Watercourse Protection Ordinance and the natural features setback provisions in the Zoning Ordinance. ECT most recently visited the site on October 29, 2014 for the purpose of a woodland and wetland verification.

The proposed development is located on approximately 26.62 acres (Parcel ID# 50-22-23-251-023) south of Grand River Avenue and west of Meadowbrook Road in Section 23. The Plan appears to propose the construction of 21 multi-family residential buildings (with 10 units per building), associated roads and utilities, pool, clubhouse as well as a storm water detention basin (existing). The proposed project site contains several areas of City-Regulated Wetlands (see Figure 1).

Development of the property has so far been limited to two (2) building pads, a storm water detention basin and two (2) wetland mitigation areas.

### **Onsite Wetland Evaluation**

As noted above, the proposed development site contains two (2) wetland mitigation areas. Previously, impacts to 0.39-acre of wetland were authorized by permits issued by the City of Novi and the Michigan Department of Environmental Quality (MDEQ). As compensation, 0.57-acre of new wetland was to be constructed (a ratio of 1.5 to 1). Half of the mitigation acreage was designed to be emergent wetland, and half scrub-shrub wetland. The permits required that the new wetland be monitored annually for five (5) years, and that a report summarizing the status of the wetlands be submitted no later than January 31 of the following year. The Applicant submitted the 4<sup>th</sup> of 5 wetland mitigation monitoring reports in 2014.

The wetland mitigation areas were constructed and planted in 2008, along the southern and western property boundaries. The western wetland mitigation area is elongate, with its northern and southern areas connected by a narrow channel. The southern wetland mitigation area is somewhat triangular in shape and located along the southern property boundary. After construction, the margins of the wetlands were planted with five species of shrubs.

2200 Commonwealth Blvd., Suite 300 Ann Arbor, MI 48105

> (734) 769-3004

FAX (734) 769-3164 Brooktown (JSP14-0056) Wetland Review of the Concept Plan (PSP14-0209) January 6, 2015 Page 2 of 6

Environmental Consulting & Technology, Inc. visited this site on October 29, 2014 in order to observe the progress of the wetland mitigation. ECT has also received and reviewed the latest wetland mitigation monitoring report (2013 Wetland Mitigation Monitoring Report) prepared by King & MacGregor Environmental, Inc (KME). The wetland mitigation areas appear to have been built according to plan and wetland hydrology is clearly established. Vegetative cover appears to have established to an acceptable level. ECT has confirmed that adequate wildlife habitat structures and organic soils are evidently in place. Mallard ducks were observed in the South wetland mitigation area at the time of our site visit. Conservation Easement signs have been installed. All of the wetland mitigation area is of moderate quality. ECT has verified that the wetland boundaries appear to be accurately depicted on the Plan.

What follows is a summary of the wetland and wetland buffer impacts associated with the proposed site design.

# Wetland & Wetland Buffer Impact Review

While no direct impacts to wetland areas are proposed as part of the Plan, a total wetland buffer disturbance of 0.13-acre has been proposed. A section of the 25-foot buffer/setback associated with both the western and the southern wetland mitigation areas are proposed to be impacted. A portion of the west mitigation area buffer (0.06-acre), adjacent to proposed Buildings 4 and 5 will be impacted as a result of site construction. Approximately 0.07-acre of wetland buffer associated with the southern wetland mitigation area will be impacted for the construction of Midtown Circle (adjacent to proposed Building 7 and 17).

The following table summarizes the existing wetland setbacks and the proposed wetland setback impacts as listed on the *Planned Rezoning Overlay Plan*):

**Table1.** Proposed Wetland Buffer Impacts

Wetland Setback/Buffer Area	Wetland Buffer Area (acres)	Impact Area (acre)
Southern	Not	0.067
Mitigation Area	Provided	0.007
Western	Not	0.06
Mitigation Area	Provided	0.06
TOTAL		0.127

### **Permits & Regulatory Status**

All of the wetlands (i.e., wetland mitigation areas) on the project site appear to be considered essential and regulated by the City of Novi and any impacts to wetlands or wetland buffers would require approval and authorization from the City of Novi. All of the wetlands appear to be considered essential by the City as they appear to meet one or more of the essentiality criteria set



Brooktown (JSP14-0056) Wetland Review of the Concept Plan (PSP14-0209) January 6, 2015 Page 3 of 6

forth in the City's Wetland and Watercourse Protection Ordinance (i.e., storm water storage/flood control, wildlife habitat, etc.).

Each of the wetland mitigation areas are regulated by the MDEQ as they were a requirement of the wetland permit previously issued by the Agency. Impacts to 0.39-acre of wetland were authorized by permits issued by the City of Novi and the Michigan Department of Environmental Quality (MDEQ). As compensation, 0.57-acre of new wetland was to be constructed (a ratio of 1.5 to 1). While the 25-foot wetland setback is not specifically regulated by the MDEQ, this buffer area is regulated by the City of Novi.

The City of Novi regulates wetland buffers/setbacks. Article 24, Schedule of Regulations, of the Zoning Ordinance states that:

"There shall be maintained in all districts a wetland and watercourse setback, as provided herein, unless and to the extent, it is determined to be in the public interest not to maintain such a setback. The intent of this provision is to require a minimum setback from wetlands and watercourses".

The project as proposed will require an *Authorization to Encroach the 25-Foot Natural Features Setback*. This authorization is required for the proposed impacts to regulated wetland setbacks.

### **Comments**

ECT recommends that the Applicant address the items noted below in subsequent site plan submittals:

- As noted above, The City of Novi regulates wetland buffers/setbacks ECT encourages the Applicant to avoid impacts to on-site wetlands and wetland setbacks. As such, the Applicant should consider modification of the proposed limits of disturbance in order to preserve all existing wetland mitigation buffer areas.
- 2. The Applicant should demonstrate that alternative site layouts that would avoid impacts to wetlands and wetland setbacks have been reviewed and considered.
- 3. The Applicant is encouraged to provide wetland conservation easements for any areas of remaining wetland or 25-foot wetland buffer, if not already in place. It appears as if the applicant may be currently proposing permanent wetland impacts to the 25-foot wetland buffers that are located within the existing Conservation Easement Areas for wetland mitigation.
- 4. The overall areas of the existing wetland buffers should be indicated on the Plan. The Plan indicates the acreage of proposed permanent disturbance to the wetland buffers but does not list the acreage of the existing wetland buffer areas themselves. The Plan should be reviewed and revised as necessary.



Brooktown (JSP14-0056) Wetland Review of the Concept Plan (PSP14-0209) January 6, 2015 Page 4 of 6

5. As noted in Item No. 1 above, the City of Novi regulates 25-foot wetland buffers/setbacks. A plan to replace or mitigate for any permanent impacts to existing wetland buffers should be provided by the Applicant. In addition, the Plan should address how any temporary impacts to wetland buffers shall be restored, if applicable.

#### Recommendation

The Conceptual Plan is **Approved as Noted** for Wetlands. ECT recommends that the Applicant address the concerns noted in the *Comments* sections above in subsequent plan submittals.

If you have any questions regarding the contents of this letter, please contact us.

Respectfully submitted,

**ENVIRONMENTAL CONSULTING & TECHNOLOGY, INC.** 

Pete Hill, P.E.

Senior Associate Engineer

cc: Kristen Kapelanski, AICP, City of Novi Planner

Sri Komaragiri, City of Novi Planner

Valentina Memcevic, City of Novi Customer Service

Attachments: Figure 1 & Site Photos





**Figure 1**. City of Novi Regulated Wetland & Woodland Map (approximate property boundary shown in red). Regulated Woodland areas are shown in green and regulated Wetland areas are shown in blue).


# Site Photos



**Photo 1.** Looking east at south wetland mitigation area (ECT, October 2014).



**Photo 2.** Looking northwest at west wetland mitigation area (ECT, October 2014).





January 6, 2015

Ms. Barbara McBeth Deputy Director of Community Development City of Novi 45175 West Ten Mile Road Novi, MI 48375

Re: Brooktown (JSP14-0056)

Woodland Review of the Concept Plan (PSP14-0209)

Dear Ms. McBeth:

Environmental Consulting & Technology, Inc. (ECT) has reviewed the Concept Plan for the proposed Brooktown project prepared by Seiber, Keast Engineering, L.L.C. dated November 21, 2014. The Plan was reviewed for conformance with the City of Novi Woodland Protection Ordinance Chapter 37. ECT most recently visited the site on October 29, 2014 for the purpose of a woodland and wetland verification. The purpose of the Woodlands Protection Ordinance is to:

- 1) Provide for the protection, preservation, replacement, proper maintenance and use of trees and woodlands located in the city in order to minimize disturbance to them and to prevent damage from erosion and siltation, a loss of wildlife and vegetation, and/or from the destruction of the natural habitat. In this regard, it is the intent of this chapter to protect the integrity of woodland areas as a whole, in recognition that woodlands serve as part of an ecosystem, and to place priority on the preservation of woodlands, trees, similar woody vegetation, and related natural resources over development when there are no location alternatives;
- 2) Protect the woodlands, including trees and other forms of vegetation, of the city for their economic support of local property values when allowed to remain uncleared and/or unharvested and for their natural beauty, wilderness character of geological, ecological, or historical significance; and
- 3) Provide for the paramount public concern for these natural resources in the interest of health, safety and general welfare of the residents of the city.

The proposed development is located on approximately 26.62 acres (Parcel ID# 50-22-23-251-023) south of Grand River Avenue and west of Meadowbrook Road in Section 23. The Plan appears to propose the construction of 21 multi-family residential buildings (with 10 units per building), associated roads and utilities, pool, clubhouse as well as a storm water detention basin (existing).

Development of the property has so far been limited to two (2) building pads, a storm water detention basin and two (2) wetland mitigation areas.

2200 Commonwealth Blvd., Suite 300 Ann Arbor, MI 48105

> (734) 769-3004

FAX (734) 769-3164 Brooktown (JSP14-0056) Woodland Review of the Concept Plan (PSP14-0209) January 6, 2015 Page 2 of 10

#### **Onsite Woodland Evaluation**

ECT has reviewed the City of Novi Official Woodlands Map and completed an onsite Woodland Evaluation on October 29, 2014. An existing tree list does not appear to have been included with this concept plan. Sheets 2 and 3 (Concept Plan – North Portion and Concept Plan – South Portion, respectively) appear to indicate the location of the Regulated Woodland Boundary as shown on the City of Novi Regulated Woodland Map (see Figure 1). It appears as if the Plan indicates the location and the diameter of several of the existing trees along the south side of the proposed development/Regulated Woodland Boundary.

Per the City of Novi Woodland Ordinance (Section 37.28), the applicant shall provide the locations based upon actual field survey of all existing trees by tag number, size, condition and species. For all woodland areas in which development is proposed, the woodland survey plan shall be accompanied by a separate key identifying by location all trees eight (8) inches diameter-at-breast-height (DBH) and greater, by size, common name, genus/species names and condition. This information shall be provided by a registered landscape architect, certified arborist, or registered forester. For all trees proposed to remain, a topographic elevation at the base of the trunk shall be indicated. The dripline of the affected trees shall be clearly indicated on the plan. All such trees shall be identified in the field by the painting of the identifying numbers in nontoxic paint of a white, yellow, or orange color, or by a tree identification tag affixed loosely with a single nail. This will allow ECT to compare the existing tree diameters in the field with those provided on the Plan.

The entire site is approximately 27 acres with regulated woodland mapped across a portion of the property, generally located along the western and southern property boundaries (see Figure 1). The majority of the site contains disturbed/cleared land associated with previous development efforts on the property. The majority of the site has been cleared for development.

In terms of habitat quality and diversity of tree species, the remaining woodland areas on the project site are of good quality. The majority of the remaining woodland areas consist of relatively-mature growth trees of good health. This wooded area provides a relatively high level environmental benefit, however the subject property is surrounded by existing residential and commercial use. In terms of a scenic asset, wind block, noise buffer or other environmental asset, the woodland areas proposed for impact are considered to be of good quality. The current plan does not propose to significantly impact the existing trees that remain on this site.

As the Plan does not appear to include a Tree List, it is not clear if the proposed site contains trees that meet the minimum caliper size for designation as a specimen tree. As the Plan appears to propose the removal of fifteen (15) existing trees, the Applicant should be aware of the City's Specimen Tree Designation as outlined in Section 37-6.5 of the Woodland Ordinance. This section states that:

"A person may nominate a tree within the city for designation as a historic or specimen tree based upon documented historical or cultural associations. Such a nomination shall be made upon that form provided by the community development department. A person may nominate a tree within the city as a specimen tree based upon its size and good health. Any



Brooktown (JSP14-0056) Woodland Review of the Concept Plan (PSP14-0209) January 6, 2015 Page 3 of 10

species may be nominated as a specimen tree for consideration by the planning commission. Typical tree species by caliper size that are eligible for nomination as specimen trees must meet the minimum size qualifications as shown below:

### Specimen Trees Minimum Caliper Size

Common Name	Species	DBH
Arborvitae	Thuja occidentalis	16"
Ash	Fraxinus spp.	24"
American basswood	Tilia Americana	24"
American beech	Fagus grandifolia	24"
American elm	Ulmus americana	24"
Birch	Betula spp.	18"
Black alder	Alnus glutinosa	12"
Black tupelo	Nyssa sylvatica	12"
Black walnut	Juglans nigra	24"
White walnut	Juglans cinerea	20"
Buckeye	Aesculus spp.	18"
Cedar, red	Juniperus spp.	14"
Crabapple	Malus spp.	12"
Douglas fir	Pseudotsuga menziesii	18"
Eastern hemlock	Tsuga Canadensis	14"
Flowering dogwood	Cornus florida	10"
Ginkgo	Ginkgo biloba	24"
Hickory	Carya spp.	24"
Kentucky coffee tree	Gymnocladus dioicus	24"
Larch/tamarack	Larix laricina (eastern)	14"
Locust	Gleditsia triacanthos/Robinia pseudoacacia	24"
Sycamore	Platanus spp.	24"
Maple	Acer spp. (except negundo)	24"
Oak	Quercus spp.	24"
Pine	Pinus spp.	24"
Sassafras	Sassafras albidum	16"
Spruce	Picea spp.	24"
Tulip tree	Liriodendron tulipifera	24"
Wild cherry	Prunus spp.	24"

A nomination for designation of a historic or specimen tree shall be brought on for consideration by the planning commission. Where the nomination is not made by the owner of the property where the tree is located, the owner shall be notified in writing at least fifteen (15) days in advance of the time, date and place that the planning commission will



Brooktown (JSP14-0056) Woodland Review of the Concept Plan (PSP14-0209) January 6, 2015 Page 4 of 10

consider the designation. The notice shall advise the owner that the designation of the tree as a historic or specimen tree will make it unlawful to remove, damage or destroy the tree absent the granting of a woodland use permit by the city. The notice shall further advise the owner that if he objects to the tree designation the planning commission shall refuse to so designate the tree.

Absent objection by the owner, the planning commission may designate a tree as an historic tree upon a finding that because of one (1) or more of the following unique characteristics the tree should be preserved as a historic tree: The tree is associated with a notable person or historic figure;

- The tree is associated with the history or development of the nation, the state or the city;
- The tree is associated with an eminent educator or education institution;
- The tree is associated with art, literature, law, music, science or cultural life;
- The tree is associated with early forestry or conservation;
- The tree is associated with American Indian history, legend or lore.

Absent objection by the owner, the planning commission may designate a tree as a specimen tree upon a finding that because of one (1) or more of the following unique characteristics the tree should be preserved as a specimen tree:

- The tree is the predominant tree within a distinct scenic or aesthetically-valued setting;
- The tree is of unusual age or size. Examples include those trees listed on the American Association Social Register of Big Trees, or by the Michigan Botanical Club as a Michigan Big Tree, or by nature of meeting the minimum size standards for the species as shown in the "Specimen Trees Minimum Caliper Size" chart, above;
- The tree has gained prominence due to unusual form or botanical characteristics.

Any tree designated by the planning commission as an historical or specimen tree shall be so depicted on an historic and specimen tree map to be maintained by the community development department. The removal of any designated specimen or historic tree will require prior approval by the planning commission. Replacement of the removed tree on an inch for inch basis may be required as part of the approval".

### **Proposed Woodland Impacts and Replacements**

As shown on Sheet 2 (Concept Plan – North Portion), the Plan appears include the removal of fifteen (15) trees. Of these, three (3) of the trees are considered regulated by the City of Novi. The three (3) regulated trees proposed for removal are located along the southern side of the proposed development and include a 9", 10" and 14" diameter tree. Although the proposed site development will cover the majority of the site, the majority of the site has been previously cleared for development.



Brooktown (JSP14-0056) Woodland Review of the Concept Plan (PSP14-0209) January 6, 2015 Page 5 of 10

The proposed tree removals appear to require a total of four (4) Woodland Replacement Credits. The applicant's engineer (Seiber, Keast Engineering, L.L.C.) has stated in a response letter dated December 4, 2014, that four (4) replacement tree locations and tree types will be provided at the time of Preliminary Site Plan submittal. The trees will be planted in the existing conservation easement.

# <u>City of Novi Woodland Review Standards and Woodland Permit Requirements</u>

Based on Section 37-29 (*Application Review Standards*) of the City of Novi Woodland Ordinance, the following standards shall govern the grant or denial of an application for a use permit required by this article:

No application shall be denied solely on the basis that some trees are growing on the property under consideration. However, the protection and conservation of irreplaceable natural resources from pollution, impairment, or destruction is of paramount concern. Therefore, the preservation of woodlands, trees, similar woody vegetation, and related natural resources shall have priority over development when there are location alternatives.

In addition, "The removal or relocation of trees shall be limited to those instances when necessary for the location of a structure or site improvements and when no feasible and prudent alternative location for the structure or improvements can be had without causing undue hardship".

The three (3) regulated trees proposed for removal are all located within close proximity to the limits of project disturbance. It seems feasible that the site design could be modified in order to preserve these regulated trees. However, the applicant appears to be prepared to provide the required Woodland Replacement Credits through on-site tree plantings within the existing conservation easements.

Proposed woodland impacts will require a Woodland Permit from the City of Novi that allows for the removal of trees eight (8)-inch diameter-at-breast-height (d.b.h.) or greater. Such trees shall be relocated or replaced by the permit grantee. All replacement trees shall be two and one-half (2 ½) inches caliper or greater.

#### **Comments**

ECT recommends that the Applicant address the items noted below in subsequent site Plan submittals:

1. Per the City of Novi Woodland Ordinance (Section 37.28), the applicant shall provide the locations based upon actual field survey of all existing trees by tag number, size, condition and species. For all woodland areas in which development is proposed, the woodland survey plan shall be accompanied by a separate key identifying by location all trees eight (8) inches diameter-at-breast-height (DBH) and greater, by size, common name, genus/species names and condition.



Brooktown (JSP14-0056) Woodland Review of the Concept Plan (PSP14-0209) January 6, 2015 Page 6 of 10

- 2. All trees eight (8) inches DBH and greater shall be identified in the field by the painting of the identifying numbers in nontoxic paint of a white, yellow, or orange color, or by a tree identification tag affixed loosely with a single nail.
- 3. The Applicant is encouraged to provide preservation/conservation easements for any areas of remaining woodland.
- 4. The Applicant is encouraged to provide woodland conservation easements for any areas containing woodland replacement trees, if applicable.
- 5. A Woodland Permit from the City of Novi would be required for proposed impacts to any trees 8-inch d.b.h. or greater. Such trees shall be relocated or replaced by the permit grantee. All replacement trees shall be two and one-half (2 ½) inches caliper or greater.
- 6. A Woodland Replacement financial guarantee for the planting of replacement trees will be required, if applicable. This financial guarantee will be based on the number of on-site woodland replacement trees (credits) being provided at a per tree value of \$400.
  - Based on a successful inspection of the installed on-site Woodland Replacement trees, seventy-five percent (75%) of the original Woodland Financial Guarantee shall be returned to the Applicant. Twenty-five percent (25%) of the original Woodland Replacement financial guarantee will be kept for a period of 2-years after the successful inspection of the tree replacement installation as a *Woodland Maintenance and Guarantee Bond*.
- 7. The Applicant will be required to pay the City of Novi Tree Fund at a value of \$400/credit for any Woodland Replacement tree credits that cannot be placed on-site.
- 8. Replacement material should not be located 1) within 10' of built structures or the edges of utility easements and 2) over underground structures/utilities or within their associated easements. In addition, replacement tree spacing should follow the *Plant Material Spacing Relationship Chart for Landscape Purposes* found in the City of Novi *Landscape Design Manual*.



Brooktown (JSP14-0056) Woodland Review of the Concept Plan (PSP14-0209) January 6, 2015 Page 7 of 10

### Recommendation

The Conceptual Plan is **Approved as Noted** for Woodlands. ECT recommends that the Applicant address the concerns noted in the *Comments* sections above in subsequent plan submittals.

If you have any questions regarding the contents of this letter, please contact us.

Respectfully submitted,

# **ENVIRONMENTAL CONSULTING & TECHNOLOGY, INC.**

Pete Hill, P.E.

Senior Associate Engineer

cc: Kristen Kapelanski, AICP, City of Novi Planner

Sri Komaragiri, City of Novi Planner

Valentina Memcevic, City of Novi Customer Service

Attachments: Figure 1 & Site Photos



**Figure 1**. City of Novi Regulated Wetland & Woodland Map (approximate property boundary shown in red). Regulated Woodland areas are shown in green and regulated Wetland areas are shown in blue).

# Site Photos



**Photo 1.** Looking southeast towards south lot boundary, wetland mitigation area and area of existing City-Regulated Woodlands (ECT, October 2014).



**Photo 2.** Looking east near south lot boundary, wetland mitigation area and area of existing City-Regulated Woodlands (ECT, October 2014).




**Photo 3.** Looking northwest near northern wetland mitigation area. City-Regulated Woodlands located along the western lot boundary (ECT, October 2014).



**Photo 4.** Looking north from southern wetland mitigation area. In general, development areas of project site have been previously cleared of existing trees (ECT, October 2014).







February 17, 2014

City of Novi Planning Department 45175 W. 10 Mile Rd. Novi, MI 48375-3024

Attn: Ms. Barb McBeth – Director of Community Development

Re: FACADE ORDINANCE REVIEW – Conceptual

Huntley Manor, FKA Brooktown Multifamily Development, PSP14-0209

Façade Region: 1, Zoning District: GE

# Dear Ms. McBeth:

The following is our updated Facade Review based on the conceptual drawings dated 2/12/15, prepared by Alexandre V Bogaerts, Architects. The applicant has provided additional elevations indicating the proposed materials on the side and rear facades, which were missing from the prior review. The percentages of materials proposed for each model are as shown in the tables below. The maximum (and minimum) percentages allowed by the <u>Schedule Regulating Façade Materials</u> of Ordinance Section 2520 are shown in the bottom row. Materials that are in non-compliance with the Facade Schedule are highlighted in bold.

Model A (Sheet A-4)	Front	Rear	Right Side	Left Side	Ordinance Maximum (Minimum)
Brick	20%	20%	25%	25%	100% (30% Min)
Horizontal Siding	30%	30%	35%	35%	50% (Note 11)
Asphalt Shingles	40%	40%	30%	30%	25%
Wood Trim	10%	10%	10%	10%	15%

Model B (Sheet A-5)	Front	Rear	Right Side	Left Side	Ordinance Maximum (Minimum)
Brick or Stone	20%	20%	20%	20%	100% (30% Min)
Horizontal Siding	30%	30%	30%	30%	50% (Note 11)
Asphalt Shingles	40%	40%	40%	40%	25%
Wood Trim	10%	10%	10%	10%	15%

Model C (Sheet A-5)	Front	Rear	Right Side	Left Side	Ordinance Maximum (Minimum)
Brick or Stone	20%	20%	20%	20%	100% (30% Min)
Horizontal Siding	30%	30%	30%	30%	50% (Note 11)
Asphalt Shingles	40%	40%	40%	40%	25%
Wood Trim	10%	10%	10%	10%	15%

Clubhouse (Sheet A-6)	Front	Rear	Right Side	Left Side	Ordinance Maximum (Minimum)
Brick	20%	30%	30%	30%	100% (30% Min)
Stone	15%	10%	0%	15%	100%
Shake Siding	5%	10%	0%	0%	50% (Note 11)
Horizontal Siding	10%	5%	15%	15%	50% (Note 11)
Asphalt Shingles	40%	35%	35%	30%	25%
Wood Trim, Columns, etc.	10%	10%	20%	10%	15%

As shown above the percentage of Brick is below the minimum amount required by the Ordinance on several models. It is noted that all models have brick or stone extending up to the second floor beltline on all four sides. In this case the minor underage of brick does not significantly reduce the aesthetic value of the facades. The percentage of Asphalt Shingles exceeds the maximum amount allowed by the Ordinance on all models. A Section 9 Waiver would be required for these deviations. The design exhibits well-proportioned massing with strongly delineated and well balanced roof lines. The color samples depicted on sheet A-7 (from prior submittal) indicate carefully coordinated colors and textures of all materials. The applicant has deleted the word "optional" from the features located at the entrance courts including brick piers, walls and gates. It is understood that features will be incorporated on all models.

**Recommendation:** It is our recommendation that the design is consistent with the intent and purpose of the Zoning Ordinance Section 5.15, the Façade Ordinance, and that a Section 9 Waiver be granted for the overage of Asphalt Shingles and underage of Brick.

If you have any questions regarding this matter, please do not hesitate to call.

Sincerely,

DRN & Associates, Architects PC

Douglas R. Necci, AIA





December 30, 2014

City of Novi Planning Department 45175 W. 10 Mile Rd. Novi, MI 48375-3024

Attn: Ms. Barb McBeth – Director of Community Development

Re: FACADE ORDINANCE REVIEW – Conceptual Brooktown Multifamily Development, PSP14-0209

Façade Region: 1, Zoning District: GE

# Dear Ms. McBeth:

The following is the Facade Review of the above referenced project. Our review is based on the conceptual drawings dated 11/21/14 by Alexandre V Bogaerts, Architects. The percentages of materials proposed for each model are as shown in the tables below. The maximum (and minimum) percentages allowed by the <u>Schedule Regulating Façade Materials</u> of Ordinance Section 2520 are shown in the bottom row. Materials that are in non-compliance with the Facade Schedule are highlighted in bold. At the time of this review the drawings lacked precise delineation of materials and the side and rear elevations for certain models were not provided (N.P.). Therefore the percentages listed below are approximate.

Model A (Sheet A-4)	Front	Rear	Right Side	Left Side	Ordinance Maximum (Minimum)
Brick	20%	20%	25%	25%	100% (30% Min)
Horizontal Siding	30%	30%	35%	35%	50% (Note 11)
Asphalt Shingles	40%	40%	30%	30%	25%
Wood Trim	10%	10%	10%	10%	15%

					Ordinance
Model B (Sheet A-5)	Front	Rear	Right Side	Left Side	Maximum
					(Minimum)
Brick	20%	N.P.	N.P.	N.P.	100% (30% Min)
Horizontal Siding	30%	N.P.	N.P.	N.P.	50% (Note 11)
Asphalt Shingles	40%	N.P.	N.P.	N.P.	25%
Wood Trim	10%	N.P.	N.P.	N.P.	15%

					Ordinance
Model C (Sheet A-5)	Front	Rear	Right Side	Left Side	Maximum
					(Minimum)
Brick	20%	N.P.	N.P.	N.P.	100% (30% Min)
Horizontal Siding	30%	N.P.	N.P.	N.P.	50% (Note 11)
Asphalt Shingles	40%	N.P.	N.P.	N.P.	25%
Wood Trim	10%	N.P.	N.P.	N.P.	15%

Clubhouse (Sheet A-6)	Front	Rear	Right Side	Left Side	Ordinance Maximum (Minimum)
Brick	20%	N.P.	N.P.	N.P.	100% (30% Min)
Stone	15%	N.P.	N.P.	N.P.	100%
Shake Siding	5%	N.P.	N.P.	N.P.	50% (Note 11)
Horizontal Siding	10%	N.P.	N.P.	N.P.	50% (Note 11)
Asphalt Shingles	40%	N.P.	N.P.	N.P.	25%
Wood Trim, Columns, etc.	10%	N.P.	N.P.	N.P.	15%

As shown above the minimum percentage of Brick is not provided on Models A, B and C. The combined percentage of Brick and Stone on the clubhouse (35%) meets the minimum requirement for Brick. The Brick typically extends to the second floor belt line oh front elevations resulting in a minor deviation from the Ordinance (10%). The percentage of Asphalt Shingles exceeds the maximum amount allowed by the Ordinance on all models. A Section 9 Waiver would be required for these deviations. I general, all facades exhibit well-proportioned massing and roof lines and well balanced composition of materials. The color samples depicted on sheet A-7 indicate carefully coordinated colors and textures of all materials. The applicant should clarify whether certain features labeled as "optional" such as the brick piers and wrought iron gates at the entrance courts will be included. We believe that these elements add interest and character to the overall project and the elimination of these features would increase the deviation from the minimum brick requirement. For this reason the inclusion of these features is highly recommended.


**Recommendation:** At this time we are unable to make a final recommendation due to the conceptual nature of the drawings. The applicant should provide to-scale drawings including the front, sides and rear elevations of all structures. It is anticipated that brick or stone will extend to the second floor belt line on the side and rear elevations to more closely match the Ordinance requirements. We also recommend that the "optional" designation be removed from the aforementioned entrance court features.

If you have any questions regarding this matter, please do not hesitate to call.

Sincerely,

DRN & Associates, Architects PC

Douglas R. Necci, AIA





**CITY COUNCIL** 

Mayor Bob Gatt

Mayor Pro Tem Dave Staudt

Gwen Markham

Andrew Mutch

Wayne Wrobel

Laura Marie Casey

**Doreen Poulard** 

**City Manager** Pete Auger

Director of Public Safety Chief of Police

David E. Molloy

**Director of EMS/Fire Operations**Jeffery R. Johnson

**Assistant Chief of Police** 

Victor C.M. Lauria

**Assistant Chief of Police** 

Jerrod S. Hart

September 16, 2014

December 16, 2014

TO: Barbara McBeth- Deputy Director of Community Development Kristen Kapelanski- Plan Review Center Sri Komaragiri- Plan Review Center

RE: Brooktown (Huntley Manor)

PSP#14-0157 **PSP#14-0209** 

**<u>Project Description</u>**: 21 multi-family buildings on Grand River

# Comments:

- 1) For interior fire protection systems a separate fire protection line shall be provided in addition to a domestic service for each building. Individual shutoff valves for interior fire protection shall be by post indicator valve (P.I.V.) or by valve in well and shall be provided within a public water main easement. Show all water mains and fire protection supply lines on plans. (D.C.S. Sec.11-68(a)(9))
- 2) Fire department connections shall be located on the street side of buildings, fully visible and recognizable from the street or nearest point of fire department vehicle access, the connection shall be unobstructed and within 100' of a hydrant. Provide location of FDC on all buildings so hydrant locations can be evaluated. (International Fire Code)
- 3) Fire hydrant spacing shall be measured as "hose laying distance" from fire apparatus. Hose laying distance is the distance the fire apparatus travels along improved access routes between hydrants or from a hydrant to a structure.
- 4) Hydrants shall be spaced approximately three hundred (300) feet apart on line in commercial, industrial, and multiple-residential areas. In cases where the buildings within developments are fully fire suppressed, hydrants shall be no more than five hundred (500) feet apart. (D.C.S. Sec. 11-68 (f)(1)c)

Novi Public Safety Administration 45125 W. Ten Mile Road Novi, Michigan 48375 248.348.7100 248.347.0590 fax


- 5) Fire apparatus access drives to and from buildings through parking lots shall have a minimum fifty (50) feet outside turning radius and an inside turning radius of 30 feet maximum. Turning radius to all driveways needs to be improved.
- 6) Driveway to the west of Bld. #3 exceeds the 150' maximum allowed without an approved turn-around. Provide an approved turn-around for this drive. 12/16/14 Item Corrected
- 7) Fire lanes will be designated by the Fire Chief or his designee when it is deemed necessary and shall comply with the Fire Prevention Ordinances adopted by the City of Novi. The location of all "fire lane no parking" signs are to be shown on the site plans. (Fire Prevention Ord.)
- 8) Entry Gates do not meet the minimum width requirements; The minimum width of a posted fire lane is 20 feet. The minimum height of a posted fire lane is 14 feet. (Fire Prevention Ord.) 12/16/14/ Item Corrected

<u>Recommendation</u>: Approval pending correction of the above items.

Sincerely,

Joseph Shelton- Fire Marshal City of Novi – Fire Dept.

cc: file



# SEIBER KEAST ENGINEERING, LLC ENGINEERING CONSULTANTS

Clif Seiber, P.E. Patrick G. Keast, P.E. Azad W. Awad 100 MainCentre, Suite 10 Northville, MI 48167 Phone No. 248.231.9036 E-mail: cs@seibereng.com

January 26, 2015

Ms. Kristin Kapelanski, AICP, Planner City of Novi 45175 W. Ten Mile Road Novi, MI 48375

Re: Huntley Manor (Formerly Brooktown), City of Novi Project Number JSP 14-0056 Concept Plan Review

Dear Ms. Kapelanski:

In accordance with your consultants and staff review letters issued under your cover letter dated December 30, 2014, the following responses are made to those letters. The comment number shown below corresponds to the comments contained in the consultant or staff review letters where applicable.

### PLANNING REVIEW

- 1. SDO Eligibility See attached statement regarding community benefit.
- 2. See attached letter from the architect related to the total room count including offices.
- 3. A waiver is requested for the loading area size at the clubhouse.
- 4. There will be no Master Deed prepared for the project since it will be rental units, not ownership.
- 5. It is noted that the staff will support a deviation from the lighting requirements.
- 6. Barrier free signage will be provided for each barrier free parking space.
- 7. See the landscape architects letter regarding landscape amenities.
- 8. The hours of operation will be indicated on the photometric plan.
- 9. Lighting at the loading area and clubhouse will be reviewed and revised as necessary.
- 10. A deviation for the lack of full cut-off fixtures is requested.

### **ENGINEERING REVIEW**

### Sidewalks

- 1. Sidewalks are now proposed as shown on the attached 8-1/2"x11" sketches
- 2. Pathway connections are now shown to Cherry Hill Road as well as next to the secondary emergency access driveways.

Ms. Kristin Kapelanski, AICP, Planner January 26, 2015 Page 2

### TRAFFIC REVIEW

1. The note revisions and additional information requested by the traffic engineer will be provided at the time of Preliminary Site Plan review.

### LANDSCAPE REVIEW

- 1. See the attached letter from the landscape architect regarding landscape amenities.
- 2. Applicant will seek a waiver for the decorative fence rather than a berm along Grand River Avenue.
- 3. Applicant will seek a waiver to use evergreen trees to achieve the required tree count.
- 4. Applicant will seek a waiver to use large shrubs around the storm water detention basin.

### WETLAND REVIEW

- 1. No wetland impacts are proposed. The wetland buffer disturbance of 0.13 acres has been identified.
- 2. Please note that due to the addition of required sidewalks on both sides of the street, some encroachment into the preservation easement will be required in addition to a small amount of wetland fill for the placement of the walkway.
- 3. A table showing the size of the existing wetland buffers will be provided at the time of Preliminary Site Plan submittal.
- 4. No wetland buffer mitigation is proposed.

### WOODLAND REVIEW

 Applicant does not intend to conduct a tree survey of all the trees located within the conservation easement. A table will be provided of the three regulated trees proposed for removal and any trees nearby the area of disturbance.

### FAÇADE ORDINANCE REVIEW

1. See the attached letter from the architect regarding the building façade review.

### FIRE DEPARTMENT REVIEW

- 1. Separate fire line and domestic services will be provided for each building. PVI's will be located within the water main easements.
- 2. Fire line and FDC locations will be provided at the time of Preliminary Site Plan submittal.
- 3. Hydrant spacing meets maximum hose laying distances.
- 4. All buildings will be fully fire suppressed.
- 5. Turning radii at all of the multi-use driveways will be provided.

Ms. Kristin Kapelanski, AICP, Planner January 26, 2015 Page 3

- 6. The driveway located to the west of Building 3 has been provided with a turn-around area.
- 7. Fire lane signage will be provided per Fire Code requirements.
- 8. The entry lane width has been revised to meet the requirement and approved by the Fire Marshall.

Please place this matter on the February 25, 2015, Planning Commission agenda.

Sincerely,

SEIBER KEAST ENGINEERING, LLC

Clif Seiber, P.E.

Enclosures

Cc: Mark Kassab



ALEXANDER V. BOGAERTS & ASSOCIATES, P.C.

Architecture
Planning
Interior Design

2445 Franklin Rd. Bloomfield Hills, MI 48302 248/ 334-5000 fax: 248/ 334-0092

January 21, 2015

City of Novi Planning Department 45175 W. 10 Mile Rd. Novi, MI 48375-3024

Re: Huntley Manor (formerly Brooktown) Multifamily Development

Dear Ms Barb McBeth:

AVB is writing this response to DRN & Associates, Architects, PC Review letter dated December 30, 2014 (Facade Ordinance Review)

DRN Associates review letter states that we do not meet the ordinance requirements for material percentages. Just to clarify, we did not intend to have the shingle roof considered a façade; the main front to rear roof pitch will be less than 6/12 on the final construction documents. With the roof excluded our intention was that all of the materials will meet the city's façade ordinance percentage requirements.

The design intent for the project was to create a comprehensive architectural theme, using three different elevations styles for the units and a complementary style for the clubhouse; we've incorporated a variety of materials to add architectural interest to the project. The project as designed will be harmonious with the existing surrounding developments. We believe Huntley Manor will be a wonderful addition to the City of Novi.

We look forward to presenting the project to the Planning Commission.

Sincerely
Mark Abanatha

Mark Abanatha, Architect



ALEXANDER V. BOGAERTS & ASSOCIATES, P.C.

Architecture Planning Interior Design

2445 Franklin Rd. Bloomfield Hills, MI 48302 248/ 334-5000 fax: 248/ 334-0092

January 26, 2015

City of Novi Planning Department 45175 W. 10 Mile Rd. Novi, MI 48375-3024

Re: Huntley Manor (formerly Brooktown) Multifamily Development

### Dear Ms Barb McBeth:

- AVB is writing this response to DRN & Associates, Architects, PC Review letter dated December 30, 2014 (Facade Ordinance Review)
- Allowable maximum rooms permitted

DRN Associates review letter states that we do not meet the ordinance requirements for material percentages. Just to clarify, we did not intend to have the shingle roof considered a façade; the main front to rear roof pitch will be less than 6/12 on the final construction documents. With the roof excluded our intention was that all of the materials will meet the city's façade ordinance percentage requirements.

The design intent for the project was to create a comprehensive architectural theme, using three different elevations styles for the units and a complementary style for the clubhouse; we've incorporated a variety of materials to add architectural interest to the project. The project as designed will be harmonious with the existing surrounding developments. We believe Huntley Manor will be a wonderful addition to the City of Novi.

Unit A	Unit B	Unit C	Unit D	Unit E	Total (21 BLDG)
LR (1)	LR (1)	LR (1)	LR(I)	LR (1)	LR (210)
BR (2)	BR (2)	BR (3)	BR (2)	BR (2)	BR (462)

Allowable max rooms: 725 (26.62 ac x 43,560 sq.ft.)/ 1600 Proposed total rooms: 672 (based on two unit types per bldg.) & (Article 2 - definitions - room at least 80 sq ft)

Sincerely
Mark Abanatha

Mark Abanatha, Architect



January 21, 2015

Kristen Kapelanski Planning and Community Development City of Novi 45175 Ten Mile Road Novi, Michigan 48375

RE: Pre-Application Landscape Review

GR Meadowbrook L.L.C. Huntley Manor JSP14-56

Grand River at Meadowbrook - Novi, Michigan

Dear Ms. Kapelanski,

The following responses address the comments in your letter of 12/30/2014.

Landscape Amenities will be as follows:

- a. Grand River Avenue the frontage includes brick piers, ornamental metal fencing and street trees.
- b. Project Entrance this area is lined with decorative brick landscape walls, ornamental street lighting, a gate house and project sign.
- c. Club House Area includes a swimming pool with extensive pool deck, ornamental pool fencing, terraces off of the club house, a fire pit and covered patio adjacent to the building.
- d. Site Amenities include a mail station, bike racks, generous open space, walking paths that are "pet-friendly" and that connect the residents in the community for harmonious living
- e. Woodland Conservation Easements span the entire west and south property lines
- f. Southeast Detention Pond includes extensive naturalistic plantings and a fountain water feature to be enjoyed by the residents.

Please contact me with questions.

Sincerely,

KENNETH WEIKAL LANDSCAPE ARCHITECTURE

Kenneth S. Weikal - Principal

# SEIBER KEAST ENGINEERING, LLC

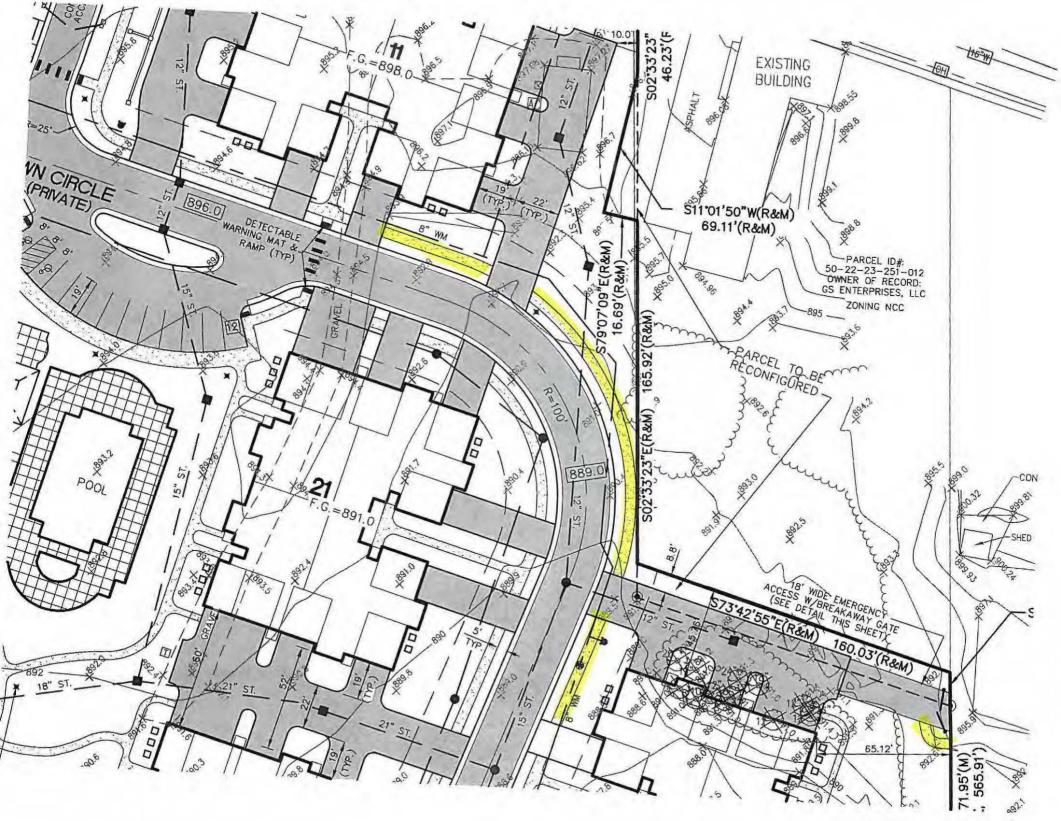
ENGINEERING CONSULTANTS

Clif Seiber, P.E. Patrick G. Keast, P.E. Azad W. Awad 100 MainCentre, Suite 10 Northville, MI 48167 Phone No. 248.231.9036 E-mail: cs@seibereng.com

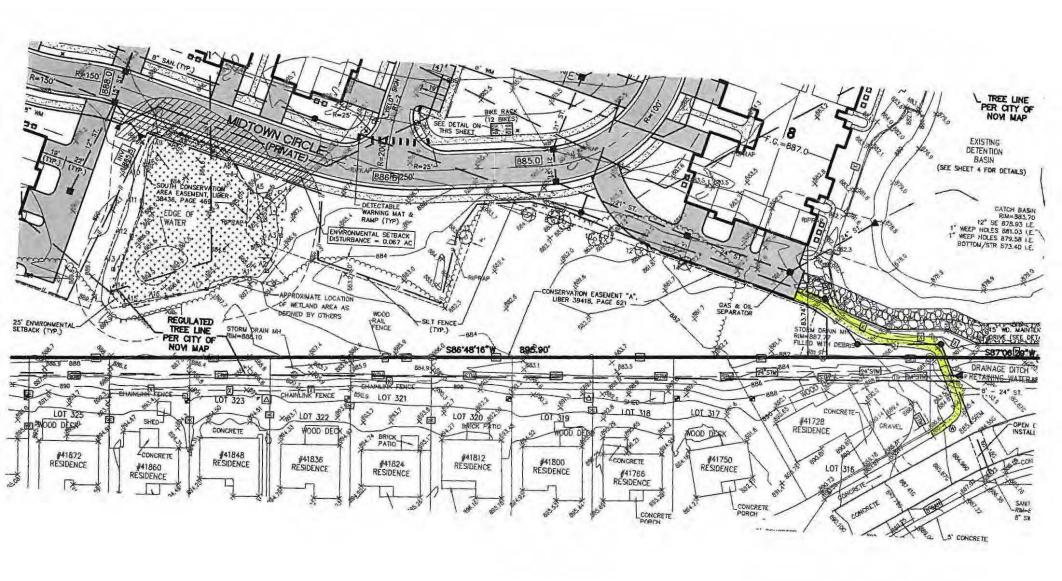
## Huntley Manor Statement of Public Benefit


January 26, 2015

- The Huntley Manor (formerly Brooktown) multi-family residential development will
  result in a recognizable benefit to the public due to the upscale nature of the design and
  the enhancement of adjacent property values, similar to the effect of Bellagio and
  Tuscany Reserve. This gated community will contain amenities such as a clubhouse and
  pool for recreation and meetings. The proposed open space area greatly exceeds the
  ordinance requirements by 34 percent.
- 2. Natural features such as woodland and wetland areas will be permanently preserved and dedicated to the public through conservation easements.
- A sidewalk along Grand River Avenue will be provided that connects to the internal walk network. This network will connect to Cherry Hill Road to the south and to the vacant property located to the east.
- 4. The municipal water system will be stubbed to the vacant property located to the east of the site in order to enable future looping of the water system.
- Large natural buffer areas are provided to the adjacent neighbors located to the south and west. These buffers will benefit the neighboring land owners.
- The development of Huntley Manor will enhance the viability of the commercial uses located directly across the street on the north side of Grand River by providing an increase in customer base.













**FRONT ELEVATION - A** 

SCALE: 1/8" = 1'-0"

lanning • Interior Design 7 2445 Franklin Road Bloomfield Hills, MI 48302 Planning **Architecture** ELEVATIONS - A OLIVER MET AND OWNER TO THE ADDRESS OF THE ADDRESS Associates, P.C. + Bogaerts REVISIONS SPA 11-21-14 SPA REV. 02-12-15 7. Alexander 3228 A4

NOVI, MICHIGAN

PRELIMINARY





Bloomfield Hills, MI 48302 248.334.5000 Planning **Architecture** ELEVATIONS - B Associates, P.C. + Bogaerts 7. Alexander

CONTRACTOR OF THE ADOMER OF TH NOVI, MICHIGAN

PRELIMINARY

SPA 11-21-14 SPA REV. 02-12-15

3228

A5

SCALE: 1/8" = 1'-0"





SCALE: 1/8" = 1'-0"

**FRONT ELEVATION - C** 

Bloomfield Hills, MI 48302 248.334.5000 Planning **Architecture** ELEVATIONS - C PRELIMINARY CONTRACTOR OF THE ADOMER OF TH Associates, P.C. NOVI, MICHIGAN + Bogaerts SPA 11-21-14 SPA REV. 02-12-15 Alexander 3228

A6



MAIN SPACES MAINTENANCE GARAGE ± 1358 SF MAINT. OFFICE, REPAIR POOL EQUIP. COVERED TERRACE ± 672 SF TOTAL ± 6249 SF

FIRST FLOOR PLAN - CLUBHOUSE

09.04.14

M. SHAPIRO - NOVI GRAND RIVER MULTI-FAMILY ALEXANDER V. BOGAERTS & ASSOCIATES

SCALE: 1/8" = 1'-0"

lanning • Interior Design 7 2445 Franklin Road Bloomfield Hills, MI 48302 Planning CLUBHOUSE FLOOR PLAN **Architecture** GR. MEADOWBROOK BROOKTOWN Associates, P.C. Bogaerts Alexander 3228

PRELIMINARY

NOVI, MICHIGAN


+

@ PREUMINARY 5-15-14

SPA 11-21-14 SPA REV. 02-12-15

A7

Previously Approved Special Development Option Agreement					



45407
LIBER 37242 PAGE 313
\$166.00 MISC RECORDING
\$4.00 REMONUMENTATION
03/14/2006 10:24:21 A.M. RECEIPT# 29678

PAID RECORDED - DAKLAND COUNTY RUTH JOHNSON, CLERK/REGISTER OF DEEDS

### STATE OF MICHIGAN

### COUNTY OF OAKLAND

CITY OF NOVI Proposed (F) BROOKTOWN

### SPECIAL DEVELOPMENT OPTION (SDO) AGREEMENT

AGREEMENT, dated January 18th, 2006, by and between the City of Novi, whose address is 45175 West Ten Mile Road, Novi, MI, 48375 (the "City") and Brooktown Village Venture, LLC, whose address is 21600 Novi Road, Suite 700, Novi, MI 48375 (the "Owner") and ADCO Group, LLC, whose address is 21600 Novi Road, Suite 700, Novi, MI 48375 (the "Developer").

### **RECITALS:**

- A. "Owner" is the owner of a parcel of real property (the "Property") within the City proposed for development as a mixed use development to be known as "Brooktown" (generally referred to hereafter as the "Project"). The legal description of the Property is attached as Exhibit A. The Developer will develop the property and construct the buildings. For purposes of the remainder of this Agreement, "Owner" shall mean both Owners and Developer.
- B. Owner is pursuing approval of the Project as a Gateway East District Special Development Option ("SDO") pursuant to Article 9A of the City of Novi Zoning Ordinance (the "Zoning Ordinance"). Conceptual Approval of Owner's SDO Plan has been granted pursuant to Article 9A, Section 904G, subject to certain terms and conditions, by the Novi City Council.

O.K.AM

- C. Following Conceptual Approval of an SDO Plan, Article 9A, Section 904G contemplates the preparation of an Agreement setting forth the conditions upon which the approval has been granted, which in turn serves as the basis for Site Plan approval, and thereafter the development, use, and maintenance of the Project. City Council approval of the SDO Agreement is required, and following that City Council review and approval of the Site Plan is required.
- D. As part of the application process, Owner has offered and agreed to make the improvements and to proceed with undertakings as described in this Agreement, which Owner and the City agree are necessary and roughly proportional to the burden imposed in order to (i) ensure that public services and facilities affected by the Project will be capable of accommodating increased service and facility loads caused by the Project; (ii) protect the natural environment and conserve natural resources; (iii) ensure compatibility with adjacent uses of land; (iv) promote use of the Property in a socially and economically desirable manner; and (v) achieve other legitimate objectives authorized under the City and Village Zoning Act, MCL 125.381, et seq.
- E. Set forth below are the terms and conditions of the **SDO Agreement** for the Project, which is to be recorded with the Register of Deeds for the County of Oakland following execution by the parties.

### NOW, THEREFORE, IT IS AGREED AS FOLLOWS:

### I. GENERAL PROJECT DESCRIPTION

The Project is to be located on the south side of Grand River Avenue and west of Meadowbrook Road. The site is 26.54 net-acres and is currently zoned Gateway East (GE) District. The project includes a mixture of residential office, retail, and restaurant uses, and includes two 18-unit "live-work" townhouse buildings with units that include a work/retail area on the main floor and residential dwelling(s) on the two top floors. The Project overall comprises 225 multiple family units; 24,771 square feet of gross leasable area for retail use; 4,965 square feet of gross leasable area of restaurant use; and 40,692 square feet of gross leasable area for office use. The architecture and design layout are to meet the exterior material requirements of the Gateway East District ordinance, except as specifically depicted on Exhibits B, pages A1 to A19.

Owner intends to and shall seek, obtain approval for, and use best management practices and efforts with respect to, all wetland, storm water, and soil erosion requirements and measures throughout the Property during the design and construction phases, and subsequent use of the Property and development contemplated in the Conceptual Plan and Site Plan. In conjunction with the approval of the Site Plan, a conservation easement shall be executed and delivered to the City for recording providing for the preservation of the woodlands as reflected on Conceptual Plan and the approved Site Plan.

Owner agrees to develop and use the Property solely for the approved uses shown on the Conceptual Plan, including residential units, retail use, restaurant use, and office use, subject to and in accordance with all of the specifications in the approved Site Plan. Owner will forebear from developing and/or using the Property in any manner other than as approved as part of the Conceptual Plan and approved Site Plan, with the understanding that, to the extent the requirements therein are more restrictive than City regulations, they supersede any and all inconsistent City regulations.

### II. EFFECT OF SDO AGREEMENT

- A. The SDO Documents shall consist of the text of and exhibits to this Agreement, along with the "Conceptual Plan" attached and incorporated as Exhibit B (full-sized original of the Plan on file in the City Clerk's office), including sheets C-1 through T-3, which together shall serve as the contract contemplated under Article 904G of the Zoning Ordinance. This Agreement establishes the fundamental terms and provisions of subsequent building reviews and approvals, and all construction, use, and maintenance of the Project. The other relevant and incorporated SDO Documents include City of Novi City Code, including the Zoning Ordinance, the approved Site Plan, and all conditions appended to the Site Plan approval by the City Council.
- B. Approval of this Agreement, together with the attached and incorporated Conceptual Plan (and any conditions thereon) entitles Owner to seek appropriate permits and approvals for construction of the Project in accordance with the SDO Documents and all applicable provisions of the Zoning Ordinance, as amended, and any and all other applicable laws, ordinances, and regulations.
- C. This Agreement is binding upon and benefits the City and Owner, as well as their respective successors, assigns, and transferees, and shall run with the land.
- D. Physical development of the Project shall be in accordance with the attached and incorporated Conceptual Plan and the Site Plan to be approved by the City Council, together with any conditions thereon.
- E. The City shall require Owner to provide reasonable performance and financial guarantees for the completion of improvements, including without limitation, right-of-way improvements, water mains, sanitary

sewers, storm drains, and landscaping activities. Such financial guarantees may include cash deposits, letters of credit, or surety bonds, as determined by the City. Owner acknowledges the need for such performance and financial guarantees given the prominent location of the project and its impact upon the City's Gateway East District.

- F. The City has approved the Conceptual Plan for this Development on the basis that it meets the criteria in Section 904C.l.b of the ordinance for the following reasons:
  - 1) That in compliance with the intent of the Special Development Option, the project assembled several small long narrow lots, that the proposal provides shared parking, local commercial and residential uses to provide a mutually supportive transition to Main Street and Town Center.
  - 2) That the project includes a residential component, mixed uses, live/work buildings, and innovative planning techniques.
  - 3) That the project is generally compatible with the neighboring properties.
  - 4) The revised Conceptual Plan adequately considers adjacent land uses, external traffic flow, and access management.
  - 5) That the project provides a public facility by virtue of the pathway along Grand River Avenue.
  - 6) That the project does not place any substantial burden on the City utilities or services that would not occur using a standard development.
  - 7) That an adequate financial impact statement was provided.
  - 8) That the Conceptual Plan establishes a material enhancement of the area.
  - 9) That the proposal would not have an adverse impact upon the Master Plan.
  - 10) That the Plan exceeds the minimum requirements for open space.
  - 11) That the project is proposed to be developed by one developer as a condominium project.
  - 12) That the density as proposed in the Conceptual Plan is acceptable.
  - 13) That the proposed development is less intense and of less mass than Main Street or the Town Center area.
  - 14) That the limited amount of local commercial and office uses should provide goods and services to a smaller market area than is served by Main Street or Town Center.
  - That the setbacks depicted from the residential uses, including the 75' setback along the south property line, provide adequate protection to those adjacent uses.
  - 16) That all utilities are proposed to be underground.

- 17) That the non-residential uses on the site are not adjacent to neighboring residential uses.
- 18) That adequate noise reduction and visual screening provisions have been applied along the southern property line, adjacent to existing single-family residential.
- 19) That shared parking as proposed in the Conceptual Plan meets the intent of the off-street parking provisions of the zoning ordinance.
- 20) That the frontage treatment along Grand River provides "exceptional aesthetic quality" and meets the intent of the district.

These findings are made in reliance upon development in compliance with the Conceptual Plan.

### III. USES PERMITTED

The uses permitted within the Project shall consist of multiple-family units, live/work units as further described herein, retail uses, restaurant uses, and office uses as shown on the Conceptual Plan, subject to the terms of this Agreement, and further subject to any modifications required by the City Council at the time of approval of the Site Plan.

The improvements shall be designed and constructed in accordance with the regulations in the Zoning Ordinance, as amended, for the Gateway East District. The parties agree and acknowledge that the proposed uses are authorized under Article 9A of the Zoning Ordinance, as amended. No deviations from the requirements of that Article shall be permitted unless depicted on the Conceptual Plan set forth in this Agreement. All development and use shall be in accordance with this Agreement, and all applicable laws, regulations, and ordinances not inconsistent with this Agreement.

### IV. DEVIATIONS FROM ORDINANCE STANDARDS

Pursuant to Sections 904G and 904F, the City Council, as part of its approval of the Conceptual Plan, grants the following departures or deviations from the requirements of the Gateway East District, having determined that such departures or deviations achieve the objectives intended with respect to each of the regulations from which the departure or deviation is sought:

- (1) Variance for front yard parking, which is not permitted in the Gateway East District (Section 903A.7.a);
- (2) Variance for excessive building setback (along Grand River Avenue) (110 feet proposed, maximum of 90 feet permitted);
- (3) Variance for reduced setback along Grand River Avenue (20 feet required, 10 feet proposed);
- (4) Waiver for 2'9" masonry wall along Grand River Avenue, in lieu of required three-foot high berm;

# HBFR37242 P0318

- (5) Waiver to eliminate a six-foot high landscaped berm along the southern property line adjacent to existing single-family residential (subject to additional plantings as described herein);
- (6) Variance from requirement that sidewalks be five (5) feet back from the curb, in the residential areas.

### V. LIVE/WORK UNITS

With regard to the live/work units, Owner acknowledges and agrees that the intent of that use, and the requirement of this Agreement and the Conceptual Plan, is to allow residential occupancy of the top two floors of such units, while requiring the ground floor portion to be used solely for non-residential office/commercial purposes, which may include, but are not limited to, professional offices, service industry offices, personal service businesses, and art type studios, local retail, and similar uses; provided that this shall not preclude an office use of the ground floor by the residential user/occupant of the attached residential unit where there are no regular visitors to the office and the office functions as a full-time facility for the provision of office or professional services, with the useable ground floor area dedicated solely to the office (non-residential) use. Owner acknowledges that the ground floor office area shall not be eligible for the principal residence (homestead) exemption. Owner acknowledges that the construction of the units shall comply with the more restrictive requirements of the appropriate non-residential use classification for the entire building, as reasonably determined by the Building Official. Owner further agrees that, in order to promote the appearance and understanding of these units as live/work units, with a non-residential ground floor, a sign designating the non-residential use and including relevant information such as the name of the business entity and hours of operation shall appear in connection with such use and in a location and manner as approved by the City in accordance with applicable ordinances, such signs being both permitted by the ordinance and required by this Agreement.

### VI. BUILDING LOCATION

The area, location, and setbacks of the buildings shall be substantially as shown on the Conceptual Plan attached as **Exhibit B**. Setbacks from road rights-of-way and adjacent parcels (together referenced as "perimeter setbacks") shall be as shown on the Conceptual Plan, with the understanding that Owner has offered to, and shall, dedicate to the City the rights-of-way on Grand River Avenue as depicted on the City of Novi Master Plan.

### VII. PHASING/CONDOMINIUM LAYOUT

This is a single-phase development. Pursuant to the Conceptual Plan, all public and private infrastructure as set forth on the Conceptual Plan and on the approved site plan shall be constructed in one phase. Any phase line(s) depicted on the Conceptual Plan shall be for purposes of the order of construction of buildings only.

It is assumed that all or a portion of the property will be owned in a condominium form of ownership. The Owner shall propose, and the City Council shall determine, the boundaries of any individual condominium within the Project at the time of Site Plan approval.

### VIII. LANDSCAPING AND SCREENING

The minimum landscaping requirements for the Property shall be as provided in the landscaping provisions of the Zoning Ordinance, but shall include as a minimum all landscaping and screening depicted on the attached Exhibit B, sheets L-1 through L-5. As part of the City's Conceptual Plan approval, Owner agrees and acknowledges that the condominium trees for the Project shall be spread throughout the Property, and are not required to be place adjacent to related units. Additional parking lot/canopy trees will also be provided. The natural features of the buffer area as shown on Exhibit B, sheets L-2 through L-4 on the south side(s) of the Property shall be enhanced to meet the opacity requirements of the zoning ordinance (80% in winter and 90% in summer within two (2) years after planting). All of these items shall be determined at the time of Site Plan approval.

### IX. PARKING AND VEHICLE STORAGE; DUMPSTERS

The minimum parking requirements shall be those as set forth in the Conceptual Plan and as shall be further depicted on the Approved Site Plan.

Additional dumpster locations throughout the property (particularly in the residential areas), or a residential waste removal plan acceptable to the City Council, shall be determined by the City Council at the time of Site Plan approval.

### X. OPEN SPACE

Open space shall be as depicted in the Conceptual Plan, which shows approximately 29 percent open space as defined in Section 903A.8. No pathway shall be constructed in the buffer area adjacent to Cherry Hill Road.

### XI. WETLAND MITIGATION

Owner shall apply for and secure appropriate wetland permit(s) in connection with Site Plan approval. The parties contemplate that substantial mitigation of wetlands will be required, based upon the improvements shown in the Conceptual Plan. Mitigation of locally-regulated wetlands is to be performed at the ratio of 2 to 1, and shall be accomplished onsite to the extent feasible as determined by the City Council at the time of Site Plan/wetland permit approval. Required mitigation of such wetlands that cannot be completed on site shall be accomplished through a contribution to the City, for its general and unrestricted use relating to wetlands protection, development, or maintenance or for storm water control, maintenance, or improvement purposes, as determined by the City, in an amount based upon a typical mitigation "cost" of \$75,000 per acre, which Owner acknowledges to be a reasonable estimate of the cost of mitigation on this property.

### XII. ARCHITECTURE/FACADE

The minimum facade, building material requirements, and architectural elevations for the building proposed for the Property shall be as set forth on attached Exhibit B, sheets A-1 through A-19. In the event of an ambiguity, the City Council shall determine whether an alternative proposal fails to meet the "minimum" requirements under this provision.

### XIII. BEST MANAGEMENT PRACTICES/CONSERVATION EASEMENT

Owner shall seek, obtain approval for, and use best management practices and efforts with respect to, all wetland, storm water and soil erosion requirements and measures throughout the Property during the design and construction phases, and subsequent use of the Property and development contemplated herein. In conjunction with the approval of the Site Plan, a conservation easement shall be executed and delivered to the City for recording, providing for the preservation of the wetlands and woodlands as determined by Council and reflected on the approved Site Plan.

### XIV. ON-SITE AND OFF-SITE IMPROVEMENTS

All on-site and off-site improvements of the Project, including without limitation all roads, drives, entranceways, parking lots, sanitary sewer service system, water service system, storm water drainage system, detention and retention facilities, gas and electric utilities, lighting, signage, landscaping, public safety path, internal private pedestrian walkways with related amenities and improvements, barrier or screening walls, sidewalks, retaining walls, soil erosion and sedimentation controls and any other improvements within or for the Project shall be completely constructed and provided to all buildings within the Project as required and as set forth in the SDO Documents, including the Conceptual Plan and Approved Site Plan, any other approvals or permits granted by the City, and all applicable ordinances, laws, standards and regulations. If Owner proceeds with development of the

Property, the Owner shall be obligated to design and completely construct all such improvements as provided for, and in the order specified, in the SDO. During the construction of the development, Owner shall be obligated to maintain such improvements. At the City's request, Owner shall provide financial assurances satisfactory to the City for completion, preservation and maintenance of such improvements. Such financial assurances shall be in the form of cash, irrevocable letter of credit (with the first \$250,000 in cash or letter of credit, as required under Novi Code of Ordinances, Ch. 26.5) approved by the City and issued by an institution doing business in Oakland County, in an amount equal to 125% of the cost of completing the improvements designated by the City, together with an agreement with the City, approved by the City Attorney, authorizing the City at its option, to complete and maintain such improvements using the funds from the performance bond, letter of credit or cash posted by the Owner, if Owner has failed to complete and/or maintain the improvements within the time specified therein. There shall be no obligation on the part of the City to construct, and the City has made no guarantees, assurances, or representations that it will construct, any such improvements, nor has the City made any guarantee, assurance, or representation with regard to the viability of such improvements.

The streets internal to the development are private. Both the City and the Owner expressly disclaim any intention for such internal streets to be public at any point in the future. The streets shall be built to City of Novi public road standards as determined in the approved final site plan. Owner agrees, on its behalf and on behalf of its successors and assigns, including the successor owners of individual units within the Project and any condominium association(s) hereafter established as part of the Project, to maintain the streets within the Project in good condition and repair and fit for travel in a manner consistent with the standards and requirements for public streets within the City of Novi. At a minimum, "good condition and repair and fit for travel" shall mean assuring the continued structural integrity of the traveled portion of the roadway, repairing pot holes and cracks, assuring adequate drainage for the streets once constructed, undertaking the regular removal of snow, debris, and other obstacles, and undertaking any and all such other activities as are required to ensure that the condition and repair or the streets is comparable to the condition and repair of typical, well-maintained public streets within the City of Novi.

In the event the Owner (or its successors and assigns) fails or refuses to perform or undertake the necessary maintenance of the streets as described in the immediately preceding paragraph, the City may (but shall have no obligation or duty whatsoever to do so) enter upon the property for the purposes of bringing the streets into compliance with the obligations of this Section XIV. Before such entry, the City shall give thirty (30) days notice to Owner (or any known successors or assigns) of its intention to conduct a hearing at which the Owner (or any known successors/assigns) may be heard as to why the City should not proceed with the maintenance not undertaken in accordance with the foregoing.

If following the hearing the City determines that maintenance described herein has not been undertaken, or the obligations of the Owner and its successors and assigns have not been complied with, the City shall have the power and authority (but not the duty or obligation) to enter upon the property, and/or to cause its agents or contractors to enter upon the property, and to perform such maintenance and repair activities as the City deems to be appropriate. The cost and expense of such maintenance and repair activities incurred by the City, plus an administrative fee equal to twenty-five (25%) percent of all such costs and expenses incurred, shall be assessed proportionately to each unit within the Project. If any such assessment is not paid within thirty (30) days of a billing by the City the assessment shall be deemed to be delinquent and shall become and constitute a lien upon each such unit. Such lien may be recorded with the Oakland County Register of Deeds. From the date of delinquency of any such assessment, interest at the highest lawful rate per annum shall be added to the delinquent balance.

The City may bring an action in the Oakland County Circuit Court to collect the assessment and/or indebtedness and/or to foreclose the lien. All costs of such legal action, including actual attorney fees, shall be added to any judgment in favor of the City. Alternatively, the City may, in its discretion, place any delinquent assessment and/or indebtedness upon the City's delinquent tax roll and collect the assessment and/or indebtedness as part of, and as if the indebtedness constituted, a delinquent tax assessment, in which case all interest and penalties applicable to such delinquent tax assessment shall apply in lieu of other interest.

### XV. STORM WATER MANAGEMENT

Storm water shall be released from the Project in a manner to be approved by the City as part of final engineering plan review as part of the final Approved Site Plan. It is acknowledged that, in order to control the rate, quantity, and quality of a storm water outlet from the Property, on-site storm water facilities to be constructed by the Owner may be required. In general, the storm water collection, pre-treatment, storage, and transportation facilities shall be included as part of the final engineering plan approved for the Project. The Project shall be constructed to achieve a storm water management system by which the Owner, and the successors of the Owner, and shall assure that the quality and the quantity of storm water shall be in accordance with all applicable ordinances, regulations, and laws.

Any storm water basins and facilities serving the Property shall be designed and constructed by the Owner, and subject to approvals and inspection by the City, in accordance with all applicable City, County of Oakland, and State of Michigan ordinances, codes, regulations, and laws. The drainage conveyance facilities, which shall constitute a part of the overall storm water management system on the Property, shall conform with all applicable City, County of Oakland, and State of Michigan ordinances, codes, regulations, and laws.

### XVI. WATER AND SANITARY SEWER

Sanitary sewer and water are available to the Property. Owner shall, at its sole expense, construct and install improvements and/or connections tying into the municipal water and sewage systems. Such improvements shall be designed and constructed in accordance with the Site Plan and all applicable City, State and County standards, codes, regulations, ordinances and laws. Such water and sanitary sewer service facilities, including any on-site and off-site facilities, extensions, and easements to reach the area to be served, shall be provided by and at the sole expense of Owner, and shall be completed, approved, and dedicated to (as required by the City in its discretion) the City to the extent necessary to fully service all proposed and existing facilities, structures, and uses within the Development to be served thereby, prior to issuance of any building permits for the building in of the Development.

# XVII. MECHANISM FOR PRESERVATION, REGULATION, MAINTENANCE AND FINANCE OF OPEN SPACE AND LANDSCAPED AREAS

As part of final engineering plan review and approval, Owner shall submit to the City proposed covenants and restrictions (which may be contained in condominium documents to be approved by the City) to be recorded for The Project (together referred to as "Deed Restriction Documents"). The Deed Restriction Documents shall be subject to review and approval by the City Attorney as part of final engineering approval, and shall be included in or made a part of appropriate documentation (e.g., easements) as determined by the City in its discretion.

As part of such Deed Restriction Documents, there shall be provisions obligating Owner and all future successor owners to maintain, repair, and preserve all open areas, including landscaping, signage, drives, detention and drainage facilities, and any other open elements and improvements in and for the Project. Such maintenance, repair, and preservation shall be to a high standard of care.

The Deed Restriction Documents shall additionally provide that, in the event Owner or successor owners of the Property shall at any time fail to carry out one or more responsibilities or obligations relative to maintenance, repair and/or preservation, the City shall have the right to serve written notice upon Owner or successor owners, setting forth the deficiencies in maintenance, repair, and/or preservation. The notice may also set forth a demand that such deficiencies be cured within a stated reasonable period of time, and further state a date, time, and place of hearing before the City Council, for the purpose of allowing Owner or successor owners to be heard as to why the City should not proceed with the maintenance, repairs, and/or preservation which had not been undertaken.

At the hearing, the City may take action to extend the time for curing deficiencies, and the date of the hearing may itself be extended and/or continued to a date certain. If, following the hearing, the City shall determine that the maintenance, repairs, and/or preservation have not been completed within the time specified in the notice, as such time may have been extended by the City, the City shall thereupon have the power and authority, but not the obligation, to enter upon the Property, and perform such maintenance, repairs, and/or preservation as found by the City to be appropriate. The cost and expense of making and financing such maintenance, repairs, and/or preservation, including the cost of all notices and hearings, including reasonable attorney's fees, plus a reasonable administrative fee, shall be paid by the Owner or successor owners, and such amounts shall constitute a lien on all taxable portions of the Property. The City may require the payment of such monies prior to the commencement of any work.

If such costs and expenses have not been paid within thirty (30) days of a billing to Owner or successor owners, all unpaid amounts may be placed on the delinquent tax roll of the City as regards the taxable portions of the Property, and shall accrue interest and penalties, and shall be collected in the manner made and provided for the collection of delinquent real property taxes in the City. In the discretion of the City, such costs and expenses may also be collected by suit initiated against Owner and/or successor owners, and in such event, Owner or the successor owners, as the case may be, shall pay all Court costs and reasonable attorney fees incurred by the City in connection with such suit if he City obtains relief in such action.

Any failure or delay by the City to enforce any provision of the Covenant and Restrictions shall in no event be deemed or construed, or otherwise relied upon, as a waiver or estoppel of the right to eventually pursue and insist upon strict enforcement.

In all instances in which the City is authorized to pursue maintenance, repairs and/or preservation, as provided above, the City, and its agents and contractors, shall be permitted, and are hereby granted authority, to enter upon all portions of the Property reasonably necessary or appropriate for the purpose of inspecting and/or completing the respective work.

### XVIII. SINGLE OWNERSHIP AND/OR CONTROL OF PROPERTY

The undersigned Owner and Developer have represented, and hereby reassert and acknowledge that, for all purposes required under Section 904D.2.h. of the City's Zoning Ordinance, "sole control" of the Property has been and is vested in Brooktown Village Venture, LLC, one of the undersigned parties, and that Brooktown Village Venture, LLC, is fully authorized and empowered to develop the Property in accordance with and pursuant to the SDO Documents, and that Brooktown Village Venture, LLC, is fully authorized and empowered to execute all applications, agreements, and recordings applicable to the Project, as any such documents may become necessary or required from time to time. As evidence of the foregoing, the undersigned parties have submitted to

the City certain deeds, dated effective December 21, 2005 representing that by way of said documents Brooktown Village, LLC, has obtained the above authorities and powers. This provision and the deeds may be relied upon and enforced by the City of Novi.

### XIX. GENERAL PROVISIONS

- A. The terms of this Agreement represent the product of negotiations between Owner and the City, and shall be interpreted as a jointly-drafted agreement.
- B. Except as specifically modified by this Agreement, the Code and Regulations of the City shall apply to the Property. Any substantial violation of the City Code by Owner with respect to the Property shall be deemed a breach of this Agreement.
- C. The Zoning Board of Appeals (ZBA) shall have no jurisdiction over the Property or the application of this Agreement.
- In the event there is a failure to timely perform any obligation or undertaking required under or in accordance with the SDO Documents, the City shall serve written notice upon Owner setting forth such deficiencies and a demand that the deficiencies be cured within a stated reasonable time period, and the date, time and place for a hearing before the City Council, or such other board, body, or official delegated by the City Council, for the purpose of allowing Owner an opportunity to be heard as to why the City should not proceed with the correction of the deficiency or obligation which has not been undertaken or property unfilled. At any such hearing, the time for curing and the hearing itself may be extended and/or continued to a date certain. The foregoing notice and hearing requirements shall not be necessary in the event the City determines in its discretion that an emergency situation exists requiring immediate action. If, following the hearing described above, the City Council, or the other board, body, or official designated to conduct the hearing, shall determine that the obligation has not been fulfilled or failure corrected within the time specified in the notice, or if an emergency circumstance exists as determined by the City in its discretion, the City shall thereupon have the power and authority, but not the obligation, to take any or all of the following actions, in addition to ay actions authorized under City ordinances and/or state laws:
  - (1) Enter upon the Property, or cause its agents or contractors to enter the Property, and perform such obligation or take such corrective measures as reasonably found by the City to be appropriate. The cost and expense of making and financing such actions by the City, including notices by the City and legal fees incurred by the City, plus an administrative fee in an amount equivalent to twenty-five (25%) percent of the total of all such costs and expenses incurred, shall be paid by Owner within thirty (30) days of a billing to Owner. The payment obligation under this paragraph shall be secured by a lien against the Property as of the date of the initial written

notice of deficiency provided to Owner pursuant to this paragraph, or in emergency circumstances, the date at which the City incurred its first cost or expense in taking corrective action. Such security shall be realized by placing a billing which has been unpaid by Owner for more than thirty (30) days on the delinquent tax rolls of the City relative to such Property, to accumulate interest and penalties, and to be deemed and collected, as and in the same manner as made and provided for collection of delinquent real property taxes. In the discretion of the City, such costs and expenses may be collected by suit initiated against Owner, and, in such event, Owner shall pay all court costs and attorney fees incurred by the City in connection with such suit if the City prevails in collecting funds thereby.

- (2) Initial legal action for the enforcement of any of the provisions, requirements or obligations set forth in the SDO Documents. Except in emergency circumstances, Owner shall be provided notice of the deficiencies form the City and shall be afforded an opportunity to timely correct. In the event the City obtains any relief as a result of such litigation, Owner shall pay all court costs and attorney fees incurred by the City in connection with such suit.
- (3) The City may issue a stop work order as to any or all aspects of the Project, may deny the issuance of any requested building permit or certificate of occupancy within any part or all of the Project regardless of whether the Owner is the named applicant for such permit or certificate of occupancy, and may suspend further inspections of any or all aspects of the Project.
- E. This Agreement may not be amended except in writing signed by the parties and recorded in the same manner as this Agreement. In the event Owner desires to propose an amendment, an application shall be made to the City Planning Department, who shall process the application in the same manner called for in the Zoning Ordinance for an original application, with any required public hearings, and notification of the public to follow then-existing City procedures.
- F. It is understood and agreed by the parties that if any part, term, or provision of this Agreement is finally held by the courts to be illegal or in conflict with any law of the State of Michigan or the United States, the validity of the remaining portions or provisions shall not be affected, and the rights and obligations of the parties shall be construed and enforced as if this Agreement did not contain the particular part, term or provision held to be invalid; provided, however, that if the provision, part, or term invalidated is so fundamental to the entire Agreement that the purpose of the Agreement is frustrated, the Agreement is voidable at the option of either party.

- G. This Agreement shall be governed by the laws of the State of Michigan, both as to interpretation and performance. Any and all suits for any and every breach of this Agreement may be instituted and maintained in any court of competent jurisdiction in the County of Oakland, State of Michigan.
- H. No waiver of any breach of this Agreement shall be held to be a waiver of any other or subsequent breach. All remedies afforded in this Agreement shall be taken and construed as cumulative; that is, in addition to every other remedy provided by law. Each provision and obligation contained herein shall be considered to be an independent and separate covenant and agreement, and in the event one or more of the provisions and/or obligations shall for any reason be held to be invalid or unenforceable by a court of competent jurisdiction, all remaining provisions and/or obligations shall nevertheless remain in full force and effect.
- I. The signers of this Agreement warrant and represent that they have the authority to sign this Agreement on behalf of their respective principals and the authority to bind each party to this Agreement according to its terms. Further, each of the parties represents that the execution of this Agreement has been duly authorized and is binding on such party.
- J. This Agreement shall run with the land and bind the parties, their heirs, successors, and assigns. This Agreement shall be recorded in the Oakland County Records by the City and a recorded copy thereof shall be delivered to Developer forthwith. It is understood that the Property is subject to changes in ownership and/or control at any time, but that successors shall take their interest subject to the terms of this Agreement.
- K. In all instances in which the City utilizes the proceeds of a financial assurance given to ensure completion or maintenance of improvements, and at any time throughout the period of development and construction of any part of the Project, the City, and its contractors, representatives, consultants and agents, shall be permitted, and are hereby granted authority, to enter upon all or any portion of the Property for the purpose of inspecting and/or completing the respective improvements, and for purposes of inspecting for compliance with and enforcing the SDO Documents.
- L. It is understood that the members of the City Council and/or the City Administration and/or its departments may change, but the City shall nonetheless remain bound by this Agreement.
- M. It is agreed that the final terms, conditions, requirements, and obligations of this Agreement represent the mutual understanding and agreement of the parties, and Owner fully accepts and agrees to the terms, conditions, requirements, and obligations contained herein, and shall not be permitted in the future to claim that their effect results in an unreasonable limitation upon the use of all or any portion of the Property, or to claim that enforcement of the terms and provisions of this Agreement cause an inverse

condemnation, due process violation, or taking of all or any portion of the Property. Moreover, it is agreed that the improvements and undertakings described in this Agreement are necessary and roughly proportionate to the burdens created by the Development, and are necessary in order to ensure that public services and facilities necessary for and affected by the Project will be capable of accommodating the Development on the Property and the increased service and facility loads caused by the Project; to protect the natural environment and conserve natural resources; to ensure compatibility with adjacent uses of land; to promote the use of the Property in a socially, environmentally, and economically desirable manner; and to achieve legitimate objectives authorized under the City and Village Zoning Enabling Act, MCL 125.581, et seq.

It is further agreed and acknowledged that all improvements required to be constructed and/or financed by Owner, both on-site and off-site, are clearly and substantially related to the burdens to be created by the Project and/or use of the Property, and all such improvements without exception are clearly and substantially related to the City's legitimate interest in protecting the public health, and general welfare, and are roughly proportionate to such burdens created by the Project. It is further agreed that all fees to be imposed, as contemplated in this Agreement, do not constitute "taxes."

WITNESSES:	OWNER:			
STOVEN W. Cross Smule Dail Jenniter Vail	Brooktown Village Venture, LLC  By: Adorno Piccinini, Member  For parcel numbers 22-23-251-003, 004, 005, 006, 007, 008, and 011			
STATE OF MICHIGAN )	004, 003, 000, 007, 000, and 011			
COUNTY OF OAKLAND )				
On this \( \) day of \( \) day of \( \) day of Brooktown Village Venture, LLC, who states that he has signed this document of his own free will on behalf of Owner.				
YVONNE M. CANGEMI				

IISSION EXPIRES Oct 10, 2011

Notary Public

COUNTY OF OAKL

ACTING IN COUNTY OF COUNTY

WITNESSES:	DEVELOPER:	
STEVEN V. Crown Senover Vail	ADCO GROUP, LLC  BY: Adorno Piccinini ITS: Member	
STATE OF MICHIGAN ) )ss.  COUNTY OF OAKLAND )  On this k day of lancary Piccinini, who states that he has signed this doc ADCO Group, LLC.		
YVONNE M. CANGENI NOTARY PUBLIC, STATE OF MI COUNTY OF OAKLAND MY COMMISSION EXPIRES OC! 10, 2011 ACTING IN COUNTY OF	Notary Public	
WITNESSES:  Debra Ann Blashfield  Debra Ann Blashfield  Debra Ann Blashfield  Debra Ann Blashfield	BY David B Landry, Mayor  Muyan Cornelius  BY: Maryange Cornelius, City Clerk	
STATE OF MICHIGAN ) )ss.  COUNTY OF OAKLAND )  On this 23 rd day of Qamary Landry, Mayor and Maryanne Cornelius, City City of Novi, who states that they have signed behalf of Owner.		
DEBRA ANN BLASHFIELD Notary Public, Oakland County, MI My Commission Expires Feb 21, 2012 Acting in the County of Dakland	<u>Debra Arn Blashfiell</u> Notary Public	

17

When Recorded, Return To: Maryanne Cornelius, City Clerk 45175 W. 10 Mile Rd.

Novi, MI 48375

Drafted By: Thomas R. Schultz, Secrest Wardle

30903 Northwestern Highway

Farmington Hills, MI 48333

P.O. Box 3040

### **EXHIBIT A**

PART OF THE NORTHEAST '4-OF SECTION 23, TOWN 1 NORTH, RANGE 8 EAST, CITY OF NOVI, OAKLAND COUNTY, MICHIGAN AND BEING MORE PARTICULARLY DESCRIBED AS FOLLOWS:

BEGINNING AT A POINT ON THE EAST-WEST ¼ LINE OF SECTION 23 AND THE NORTH LINE OF "MEADOWBROOK GLENS SUBDIVISION NO. 3" AS RECORDED IN LIBER 145 OF PLATS, PAGE 1, OAKLAND COUNTY RECORDS, SAID POINT BEING S86°52'13" W 669.16 FEET FROM THE EAST ¼ CORNER OF SAID SECTION 23; THENCE CONTINUING ALONG SAID LINE S86°52'13" W 1121.62 FEET; THENCE N02°50'52" W 1266.57 FEET TO A POINT ON THE SOUTH RIGHT-OF-WAY LINE OF GRAND RIVER AVENUE (100' WIDE) THENCE ALONG SAID SOUTH LINE S73°45'16" E 1033.65 FEET; THENCE S01°54'50" E 300.00 FEET; THENCE S73°45'16" E 160.00 FEET; THENCE S02°41'55" E 570.64 FEET TO THE POINT OF BEGINNING. CONTAINING 26.54 ACRES OF LAND AND BEING SUBJECT TO ALL EASEMENTS AND RIGHTS-OF-WAY OF RECORD.

PARCEL NUMBERS 22-23-251-003, 22-23-251-004 22-23-251-005, 22-23-251-006, 21-23-251-007, 21-23-251-008 and 22-23-251-011

754971

PROPERTY DESCRIPTION

PART OF THE NORTHEAST 1/4 OF SECTION 22, TOWN 1 NORTH, RANGE B EAST, CITY OF NOVL, OAKLAND COUNTY, MICHIGAN AND BEING MORE PARTICULARLY DESCRIBED AS FOLLOWS:

BEGINNING AT A POINT ON THE BAST-WEST 1/4 LINE OF SECTION 23 AND THE NORTH LINE OF THEADOWSROOK GLENS
SUBDIMISION NO. 5" AS RECORDED IN LIBER 145 OF PLATS, PAGE 1, CAALAND COUNTY RECORDS, BAID POINT BEING S88\*52\*13"W 699.16 FEET FROM THE EAST 1/4 CORNER OF SAID SECTION 2.3, THENCE CONTINUING ALONG SAID LINE S88\*52\*13"W 1121.62 FEET. THENCE MIZ\*50\*52\*W 1286.57 FEET TO A POINT ON THE SOUTH THE SOUTH ON THE SOUTH SIGNATORY LINE OF GRAND RIVER TO THE SOUTH ON THE SOUTH SIGNATORY LINE OF GRAND RIVER AVENUE (100° WINDE)

THENCE ALONG SAID SOUTH LINE 573\*4518°E 1033.65 FEET; THENCE 501\*4510°E 300.00 FEET; THENCE 573\*4518°E 100.00 FEET; THENCE 502\*4155°E 570.84 FEET TO THE POINT OF BEGINNING. CONTAINING 26.54 ACRES OF LAND AND BEING SUBJECT TO ALL EASEMENTS AND RIGHTS-OF-WAY OF RECORD.

# Proposed BROOKTOWN

# A GATEWAY COMMUNITY CONCEPT PLAN

NORTHEAST 1/4 SECTION 23 TOWN 1 NORTH, RANGE 8 EAST CITY OF NOVI OAKLAND COUNTY, MICHIGAN

# PROJECT SITE

### DEVELOPER/OWNER

THE ADCO GROUP L.L.C. 21600 NOVI ROAD SUITE 700 NOVI, MICHIGAN 48375 PHONE NO. (248) 305-8980

### ENGINEER:

JCK & ASSOCIATES, INC. 45650 GRAND RIVER AVENUE NDVI, MICHIGAN 48374 PHONE NO. (248) 348-2680 JAMES K. MORTIMORE

### **ARCHITECT**

ALEXANDER V. BOGAERTS & ASSOCIATES, P.C. 2445 FRANKLIN ROAD BLODMFIELD HILLS, MICHIGAN 48302 PHONE NO. (248) 334-5000

### LANDSCAPE ARCHITECT

RUSSELL DESIGN 108 NORTH CENTER STREET SUITE 204 NORTHVILLE, MICHIGAN 48167 PHONE NO. (248) 374-3222

### SHEET NOW

DESCRIPTION
COVER SHEET
TOPOGRAPHIC / TREE SURVEY
TREE LIST
OVERALL ENGINEERING SITE PLAN
STORM WATER MANAGEMENT
UTILITY PLAN
PHASING PLAN
MULTIFAMILY
14 PLEX FIRST FLOOR PLAN
14 PLEX SECOND FLOOR PLAN
100A FRONT ELEVATION "A"
100A SIDE AND REAR ELEVATION "A"
100B FRONT ELEVATION *B*
100B SIDE AND REAR ELEVATION "B"
100C FRONT ELEVATION *C*
100C SIDE AND REAR ELEVATION "C"
100D 7 PLEX-1 ST. AND 2 ND FLOOR PLANS
100D 7 PLEX - FRONT ELEVATIONS
100D 7 PLEX - SIDES AND READ ELEVATIONS
LIVE / WORK BUILDING
200 FLOOR PLANS
200 FRONT ELEVATION
200 SIDE AND REAR ELEVATION
200 01027107121107
RETAIL / OFFICE
300 FRONT AND FRONT ELEVATIONS
300 SIDE AND REAR ELVEATION
RESTAURANT / RETAIL
400 FLOOR PLAN AND FRONT ELEVATIONS
400 SIDE AND REAR ELEVATIONS
COMMUNITY BUILDING FIRST FLOOR PLAN / ELEVATION
LANDSCAPE PLANS
TREE REPLACEMENT PLANS

SHEET C 1 MARCH 30, 2005





TAG# SIZE

TYPE SECTION OF SECTIO

 TYPE

BASEWOOD

 · TOP HEAD AND THE STATE OF TH

。 1. 在我也是是一种,我们是我们是我们的,我们是我们的,我们的是我们的,我们的是我们的,我们的是我们的,我们的是我们的,我们的是我们的,我们的是我们的,我们的是我们的,我们的是我们的,我们的是我们的,我们就是我们的,我们 TYPE

MANUEL

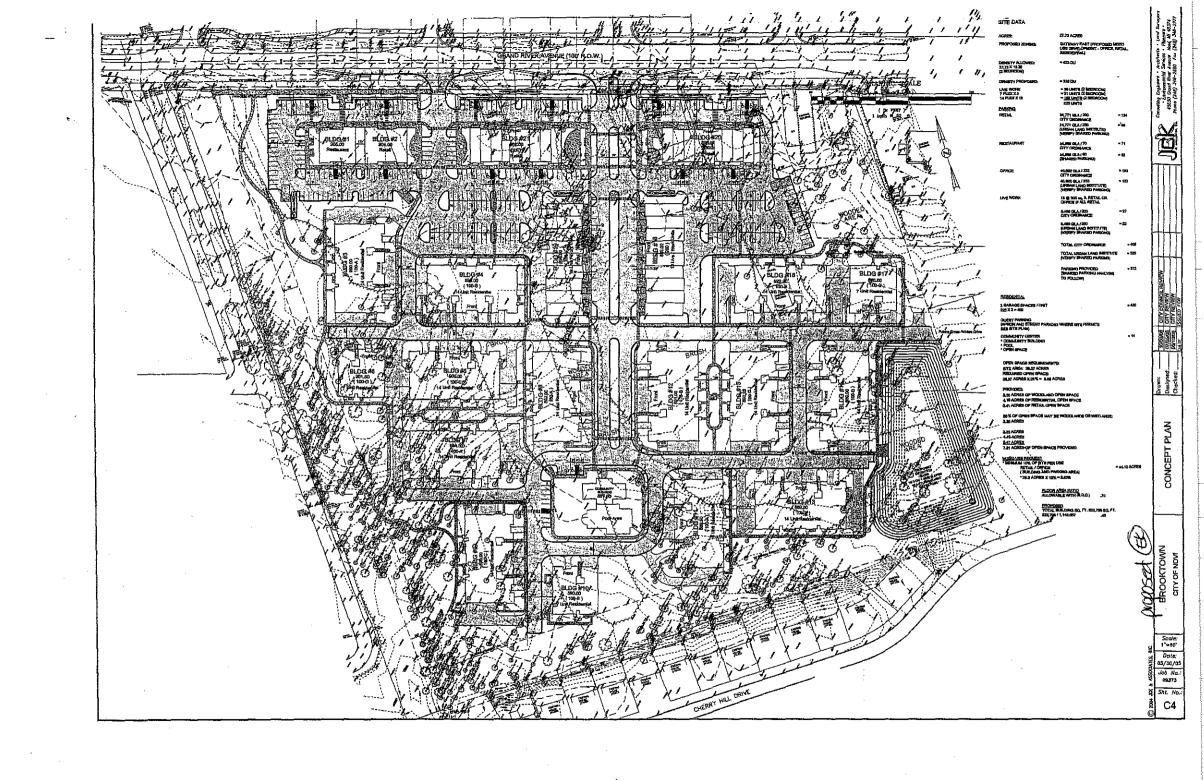
A 학생기부터 중요하다 나는 나는 나는 사람들은 한 학생들은 한

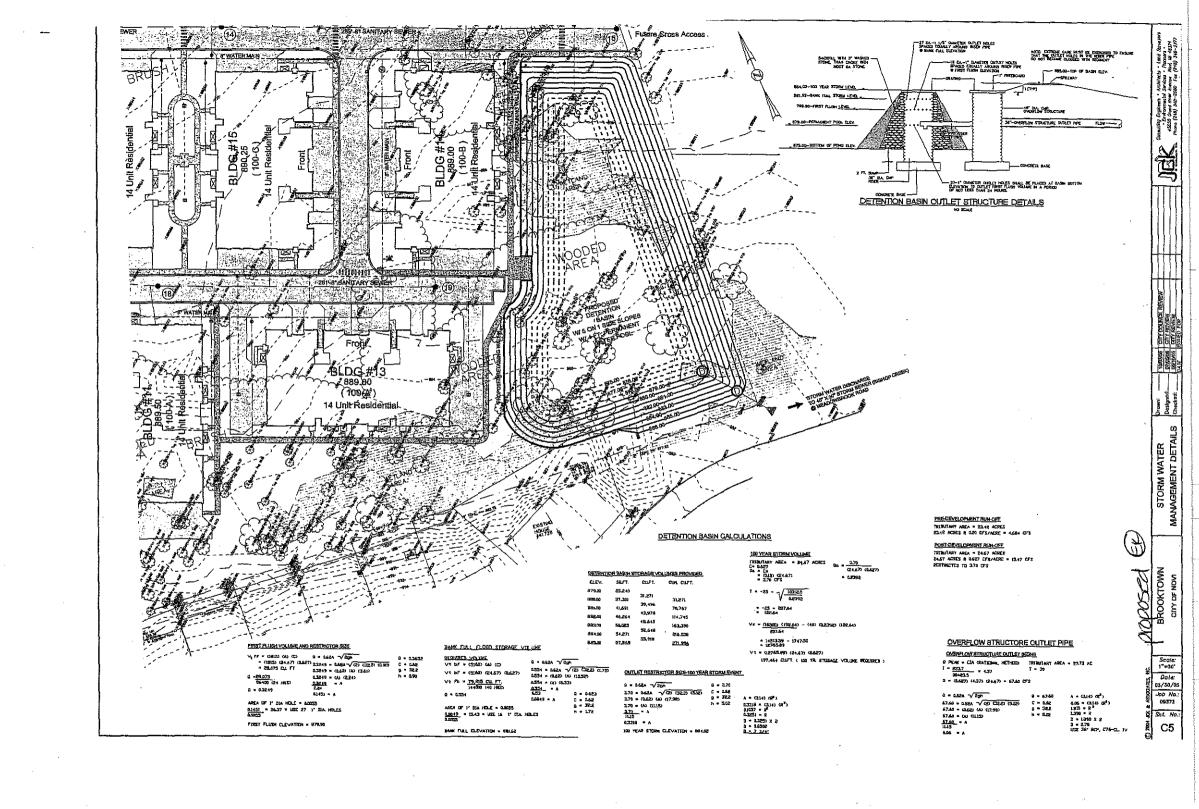
APREATION OF THE PROPERTY OF T

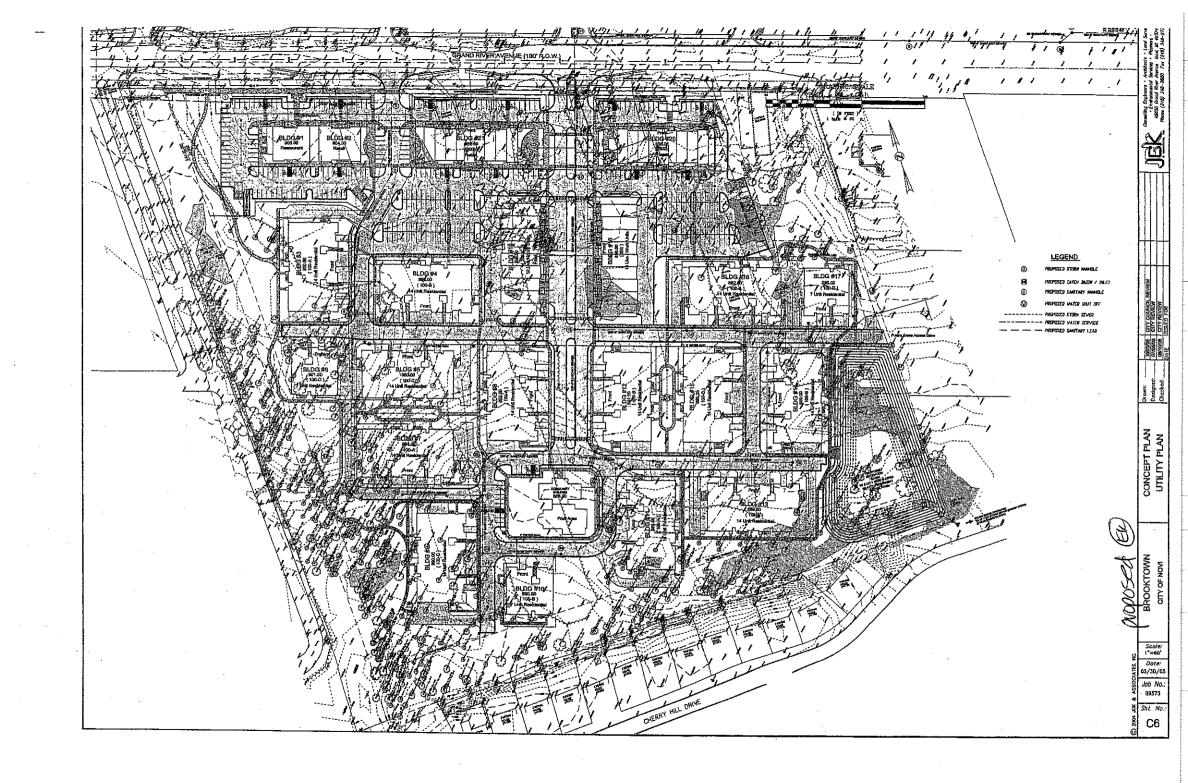
TYPE

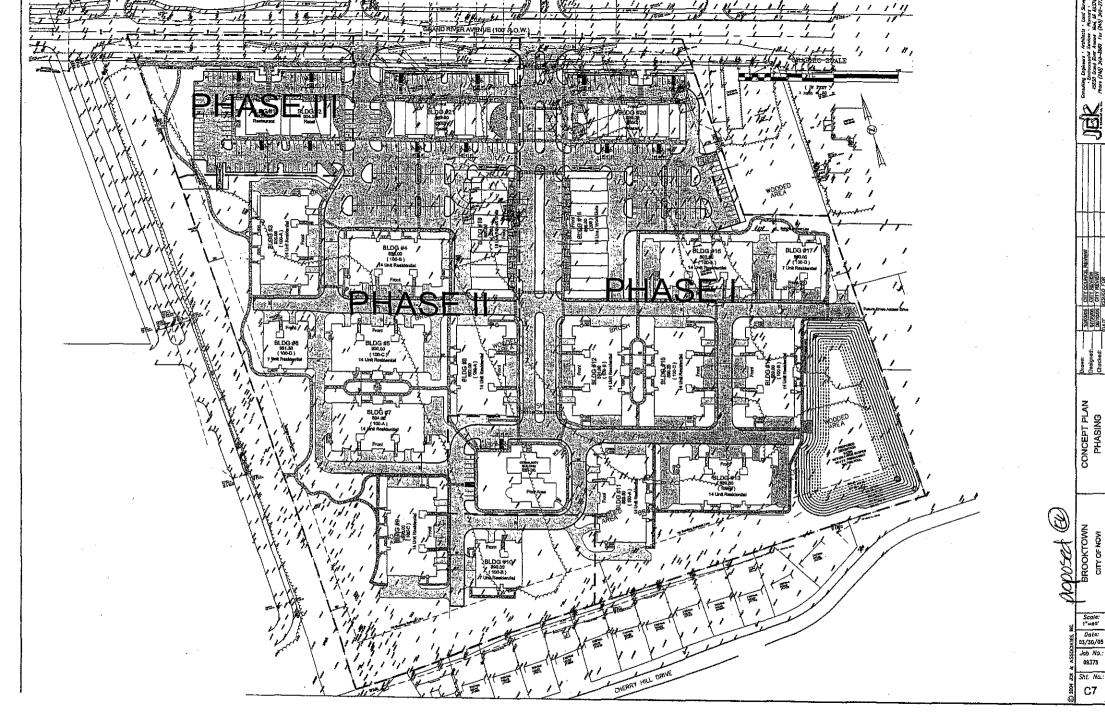
FIRM ASSESSED A

。 《《《《《《《《《》》》》,《《《《《》》,《《《》》,《《《》》,《《《》》,《《《》》,《《》 Josephing Engineers - Architects - Lond Survey, - Endinemental Services - Proness 45650 Devid Hope Amilio Mori, 16: 4379 Phone (248) 346-8460 Fox (248) 349-277

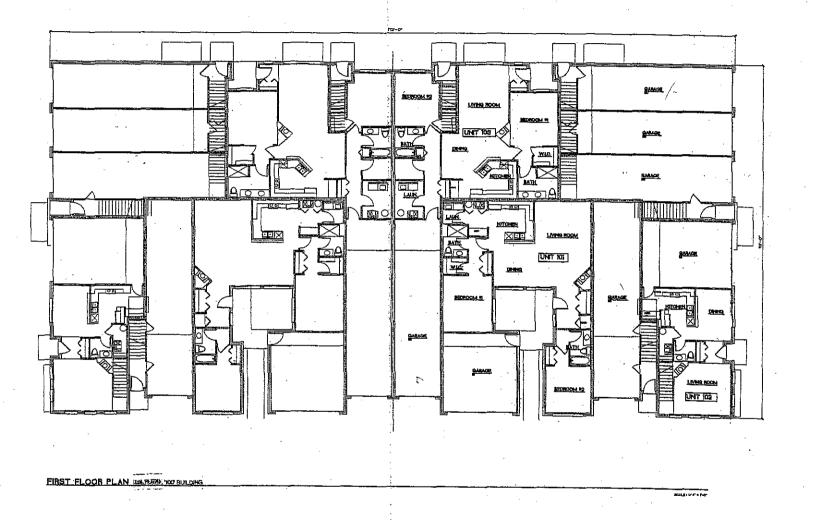








Scale: 1"=80' 24 Date: 03/30/05 Jab No.: 09375



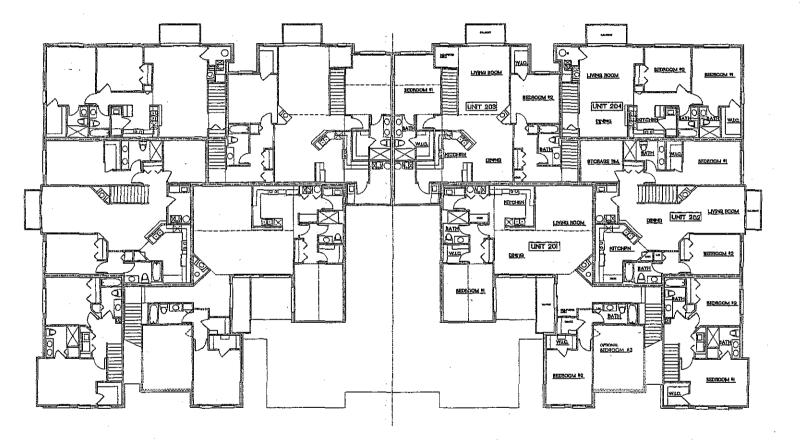


740 80 FT 872 10 FT 500 80 FT UNIT ICS
ST PLOOP
TOTAL
LEST 104
SET PLOOP
TOTAL
UNIT ICS
SET PLOOP
TOTAL
UNIT ICS
SET PLOOP
TOTAL
UNIT ICS
SET PLOOP 1442 80 FT 1442 80 FT 740 80 PT 672 80 PT 1492 80 PT

Bloomfield Hills, MI 48302 248-334-5000 Architecture · Planning Associates, P.C. + V. Bogaerts **4lexander** 

ADCO GROUP

**a** - 1



UST PLOOF	90 8C FT
2ND PL008	1855 SQ FT
TOTAL	
CNST 202	
IST PLOCE	90 841 FT
IND FLOOR	DE/SOFT
TOTAL	HEI BO FT
UNIT 203	
19T PLOGR	III SO PT
24D FLOOR	1628 SO PT
TOTAL	773 PB 9571
UNIT 204	
ST FLOXIF	83 80 FT
28-ID FLOCA	HI to FT
TOTAL	1204 BQ FT
UNIT 205	
ST 75.000	90 BD 97
2ND FL008	1853 RC FT
TOTAL	1743 BQ FT
ਪਿਆ 20 <b>8</b>	-
AT PLOCA	90.00 FT
2ND FLOOR	1997 SC FT
TOTAL	1467 SE2 PT
UNIT 20T	
SET FLOOR	FE SQ FT
2HD FL008	1628 SQ FT
TOTAL	1799 SQ FT
UNIT 208	
NOON THE	62 8C FT
2ND PLOOR	* 1617 (BC) FT
TOTAL	17.04 BQ FT

SECOND FLOOR PLAN (45 PAS) 100 BUILDING

BCALE : 1/4' = 1-0"



 Interior Design 2445 Franklin Road Planning Architecture Associates, P.C. Alexander V. Bogaerts

FRONT ELEVATION "100-A 1"
INTERCLORS AND PRELIMINARY SCIENTISY
COLDR SCHEME #1

lanning Interior Design Planning **4rchitecture** Associates, P.C.





Chitecture Planning Interior Design Flex Annual Poad Reak And Side Reak And Side Annual Mills, Mi 48302 Annual Sooo Design Control Miles M **Architecture** Associates, P.C. 17. Bogaerts **Alexander** i - 4

RENOUNCE TO SERVICE TO

FRONT ELEVATION - 100-B1\*
NOTE COLORS ARE PREJUDICATE.

COLOR SCHEME #3

Planning Architecture • Plan PC Bogaerts E-B

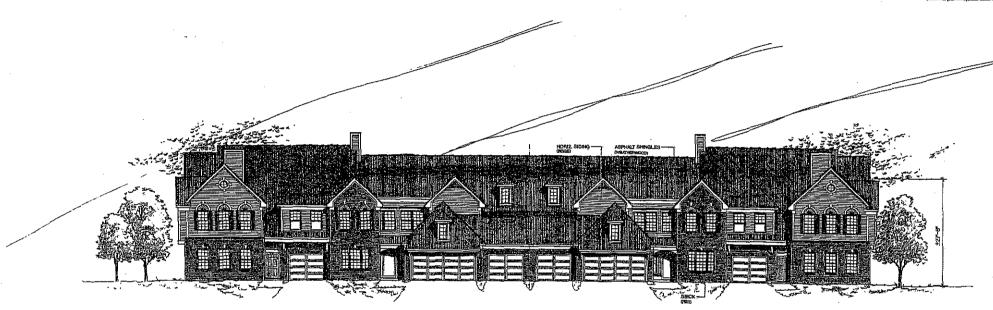




Architecture • Planning • Interior Design Bogaerts + Associates, P.C.

POS-08

exchoder in the second of the



FRONT ELEVATION - 100-C1

NOTE COLORS ARE PRELIMINARY, FINAL COLORS MAY VARY SUGHTLY.

Planning **Architecture** P.C. Bogaerts 4lexander R 2

HELEVATION 'CT

Planning • Interior Design | 2445 Franklin Road | Bicomniela Hills, M. 40002

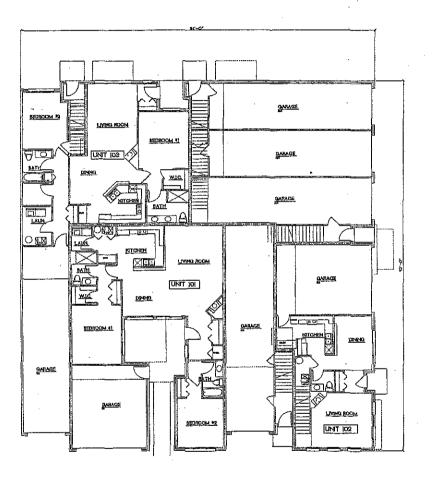


Planning Interior Design Sead Bloomfield Hills, MI 48302 Planning -Architecture . Associates, P.C. V. Bogaerts 4 exander

A ~ ®

UNIT 10) FIRST PLOOR TOTAL

UNIT 102
FIRST FLOOR 740 SQ FT
SECOND FLOOR 672 SQ FT
TOTAL (392 SQ FT




LIVING ROOM DEDROOM IT UNIT 203 DRENG UNIT 202 2\* MOORGE

SECOND FLOOR PLAN - 100-D'

UNIT 203 FIRST FLOOR 90 SQ FT SECOND FLOOR 1853 SQ FT TOTAL 1743 SO FT

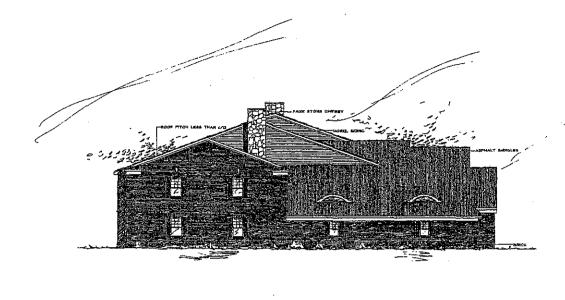
UNIT 202 FIRST FLOOR 90 SQ FT SECOND FLOOR 1397 SQ FT TOTAL 1487 SQ FT

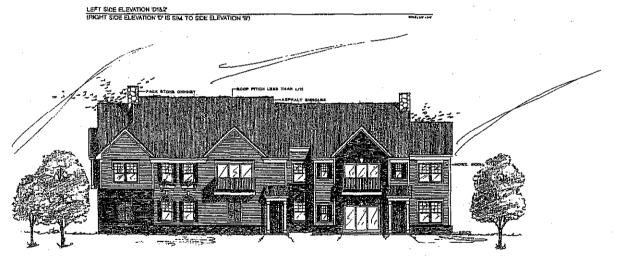


FRONT ELEVATION - 100-D1'

HOTE COLORS ARE PRELIMINARY FRAL COLORS MAY VARY SLIGHTLY COLOR SCHEME #8

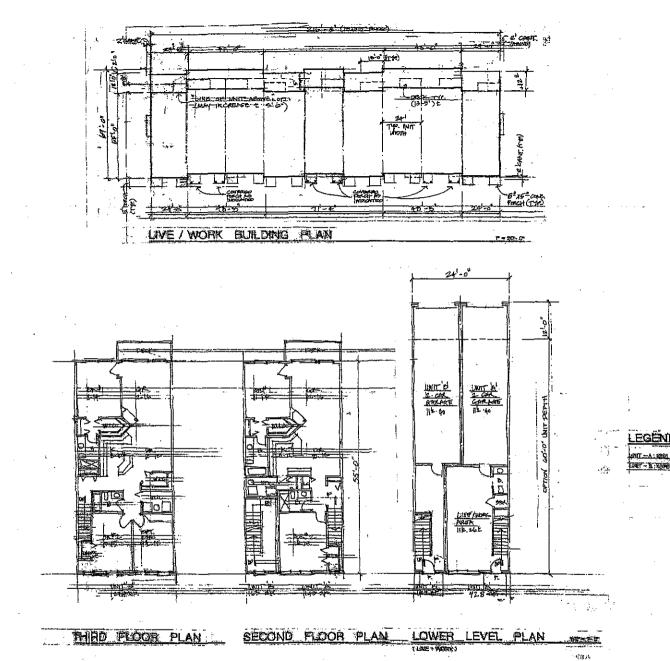
Bloomfield Hills, N.11 48302 248-334-5000 Interior Planning Architecture • P.O. Associates, V. Bogaerts 4lexandėr





ELEVATION 100 'DIB2" 2445 Franklin Road stavenow or 1830 | Bloomfield Hills, N. 18302 Planning Associates, P.C. Bogaerts

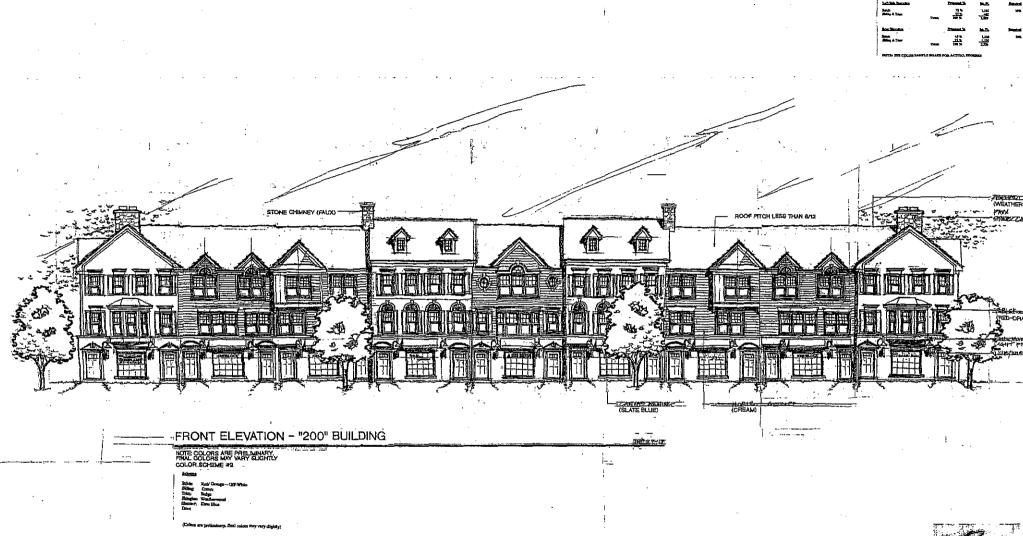
4 exand





Bloomfield Hills, MI 48302 Planning **Architecture** PLANS BLDG. AND UNIT P 4ssociates, P.C. Bogaerts Alexander Lines

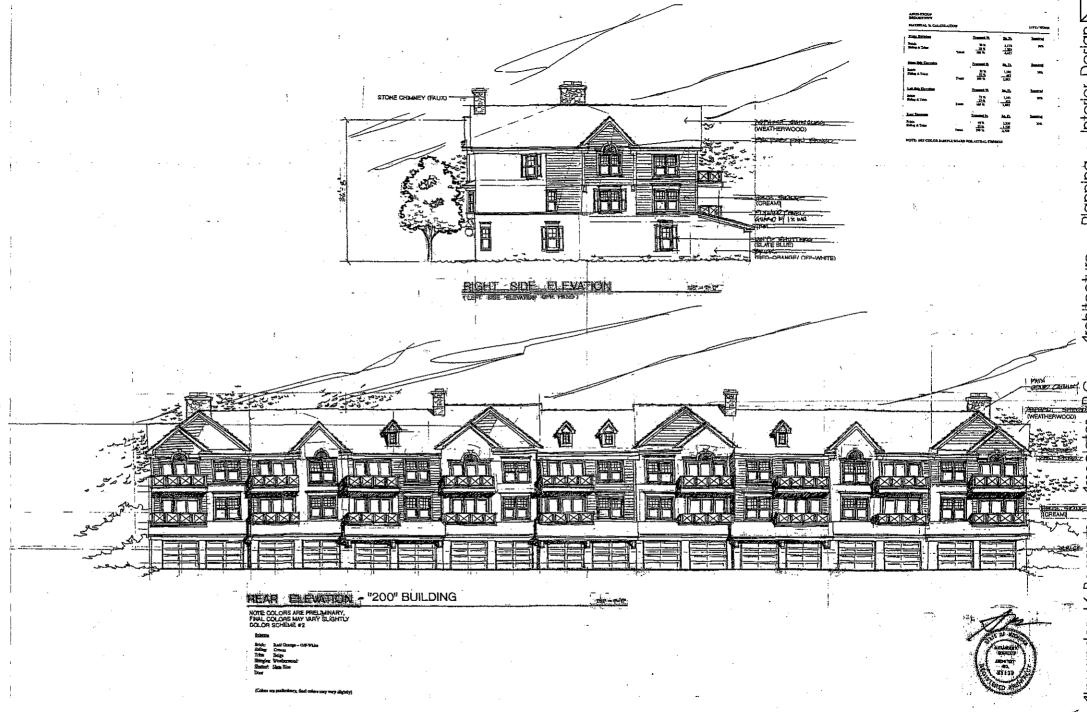
D MONTH OF THE PROOF TO SECURE OF THE PROOF T



ianning • Interior Design 2445 Franklin Road | Bloomfleid Hills, MI 483O2 Bogaerts

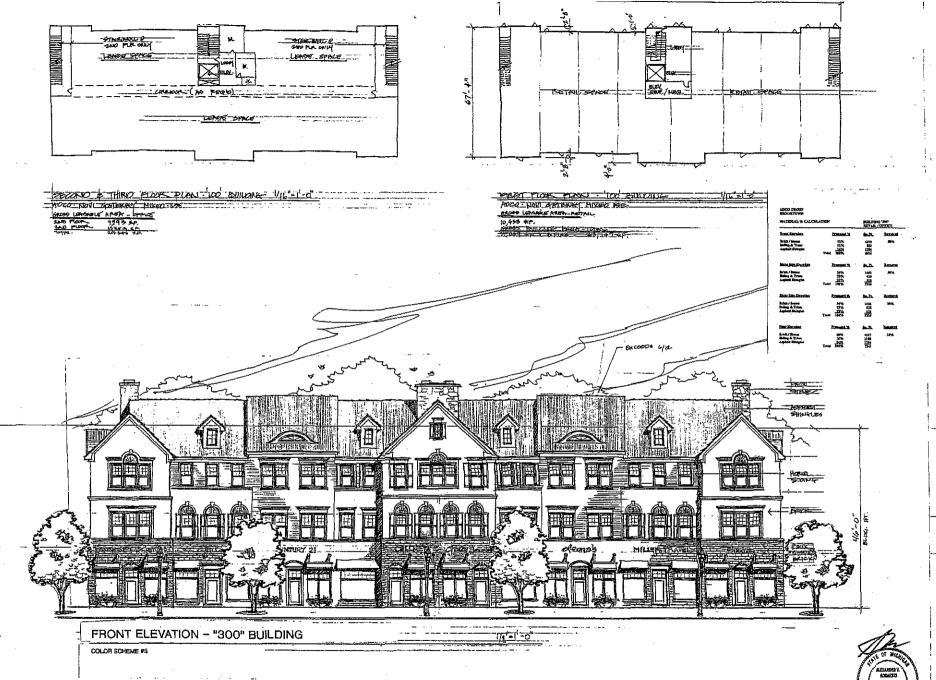
MANOUS DESCRIPTION OF THE PROPERTY OF THE PROP

Alexander Services



unning Interior Design 2445 Franklin Road Bloomfield Hills, MI 48302 Planning **1rchitecture** Bogaerts 4 exander <u>U</u>-

CONTRACTOR CROUP



Architecture • Planning • Interlor Design 2445 Franklin Road P.C. erts + Associates, P.C Bogaerts Alexander



RIGHT SIDE ELEVATION - "300" BUILDING (LEFT SIM.)

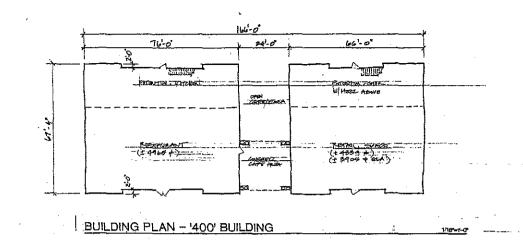
COLOR SCHEME #3



Chitecture • Planning • Interior Design ELEVATIONS | Bloomfield Hills, MI 48302 Planning Associates, V. Bogaerts

D SON DE LEMENT DE CONTROL DE CON

Alexander

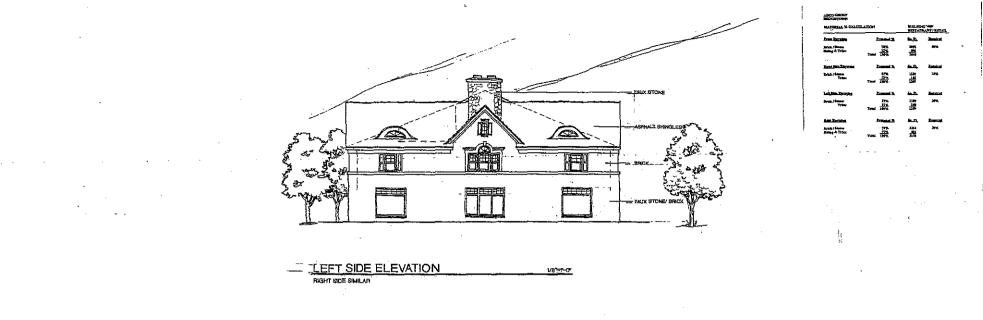




FRONT ELEVATION - '400' BUILDING



rchitecture • Planning • Interior Design 2445 Franklin Road Planning **Architecture** Associates, P.C. ADCO GROUP Alexander V. Bogaerts







Planning • Interior Design 2445 Franklin Road 4rchitecture ELEVATIONS + Associates, P.C. ADCO GROUP

THE STATE OF THE ST 

17. Bogaerts





FRONT/ REAR ELEVATION+(COMMUNITY BEREDING)
KOTE COLORS ARE PRELIMINARY.
FINAL COLORS MAY VARY SLIGHTLY.

78-0 PD DD	
STORAGE DO MOMEN PAYRLION MEN CI DO MOMEN PAYRLION	
SQUARE FOOTAGE  PROCESS AGOS TO STORE T	

MATERIAL & COLOR	TTAN	CONOCA	MALA SECTIONS
her Carrie	hampi	ba.B.	Name of Street
John James Licher & Trins Arphail Entryis	37% 31% <u>57%</u> 7mm 100%	22 23 28 28	. 19%
Birlet Bala Tirration	Present %	59.EL	lering.
Brick/Eleve Bring & Trim	5574 4774 3-42 18974	165 365	374
Divis Die Zierries	Present N	to.TL	Zamini
Leich / Brens Lucing & Trium	20% 240% 240%	뼕	366
Beer Microbin	Domail St.	11.7	Territori
Brisk / Stanu Britag A Triar Asphalt Bringin	27% 21% 51%	74 20 53 50	31%



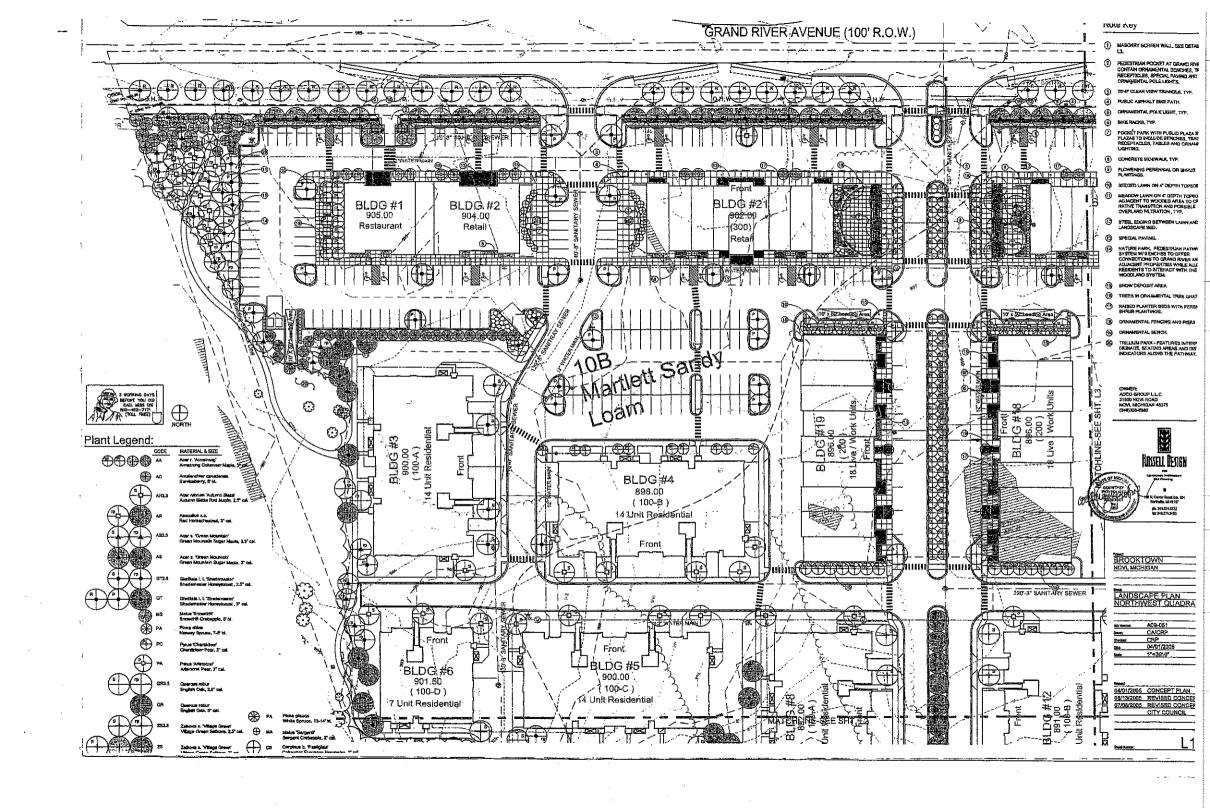
SCALE: VE - [-f

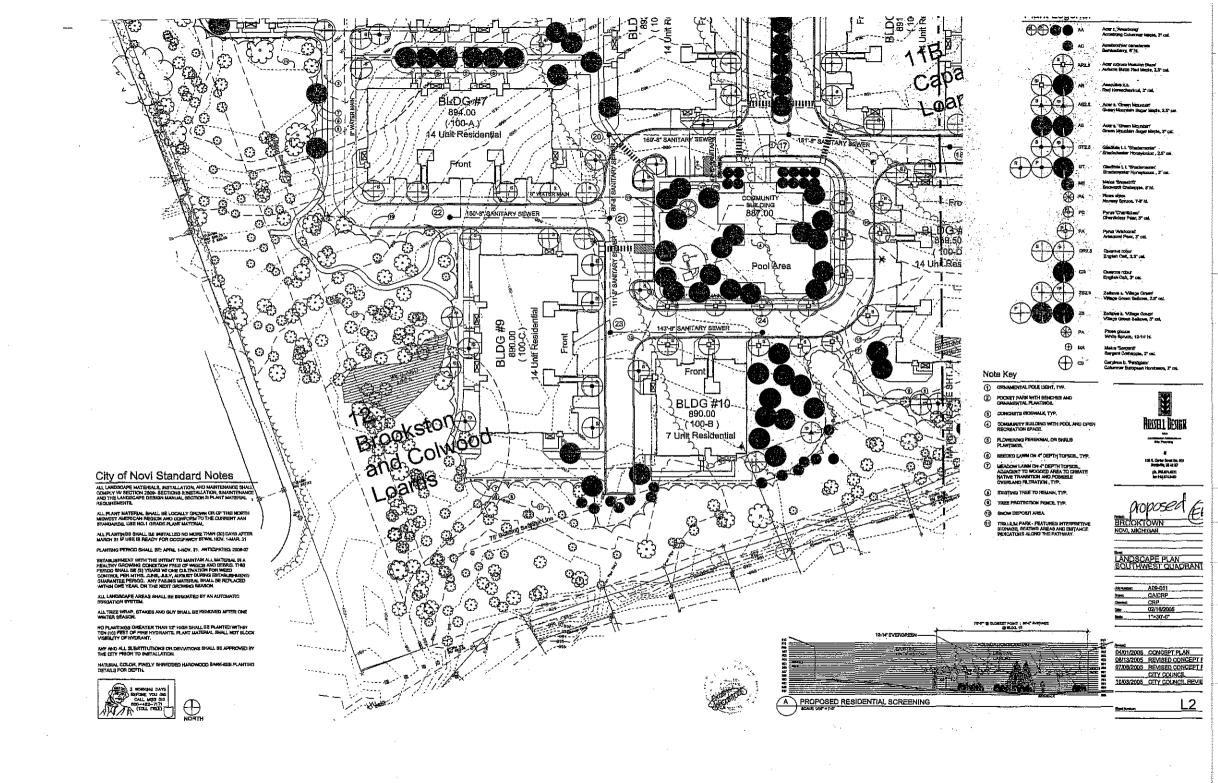
rchitecture Planning Interior Design **Architecture** Associates, P.C.

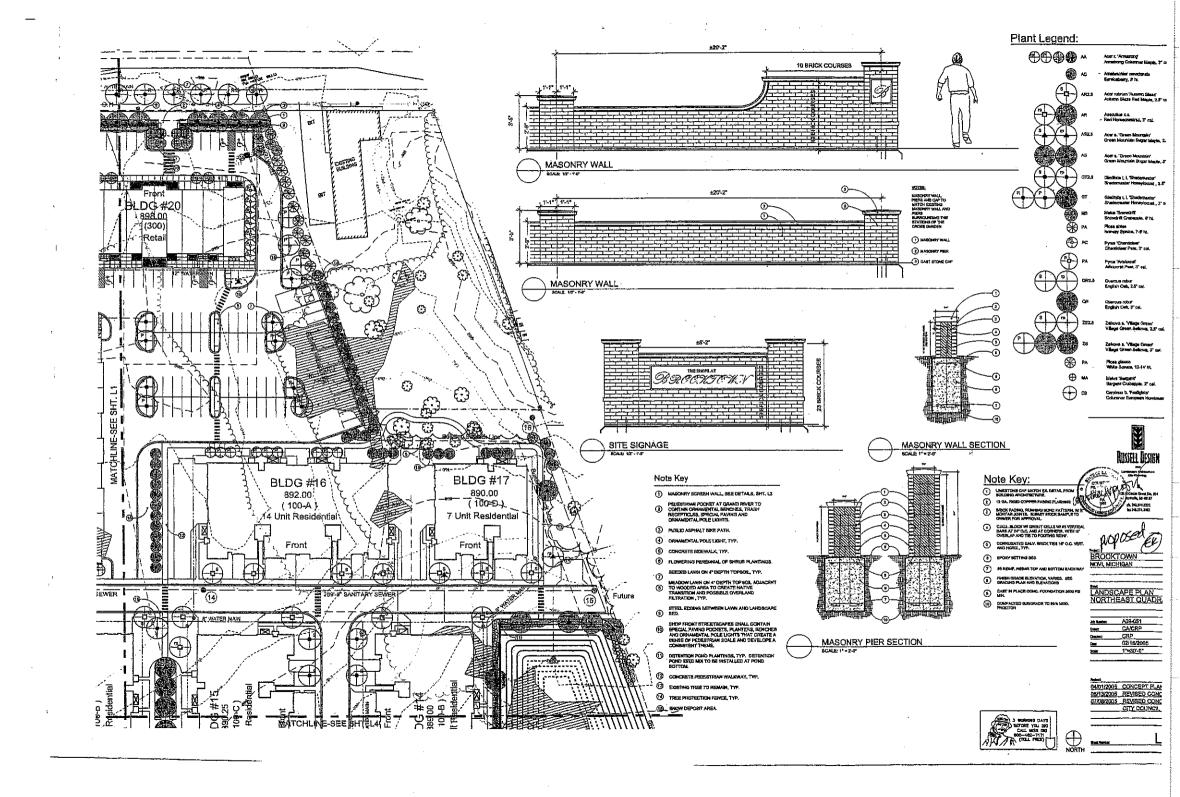
PROPERTY OF CAPOLINA

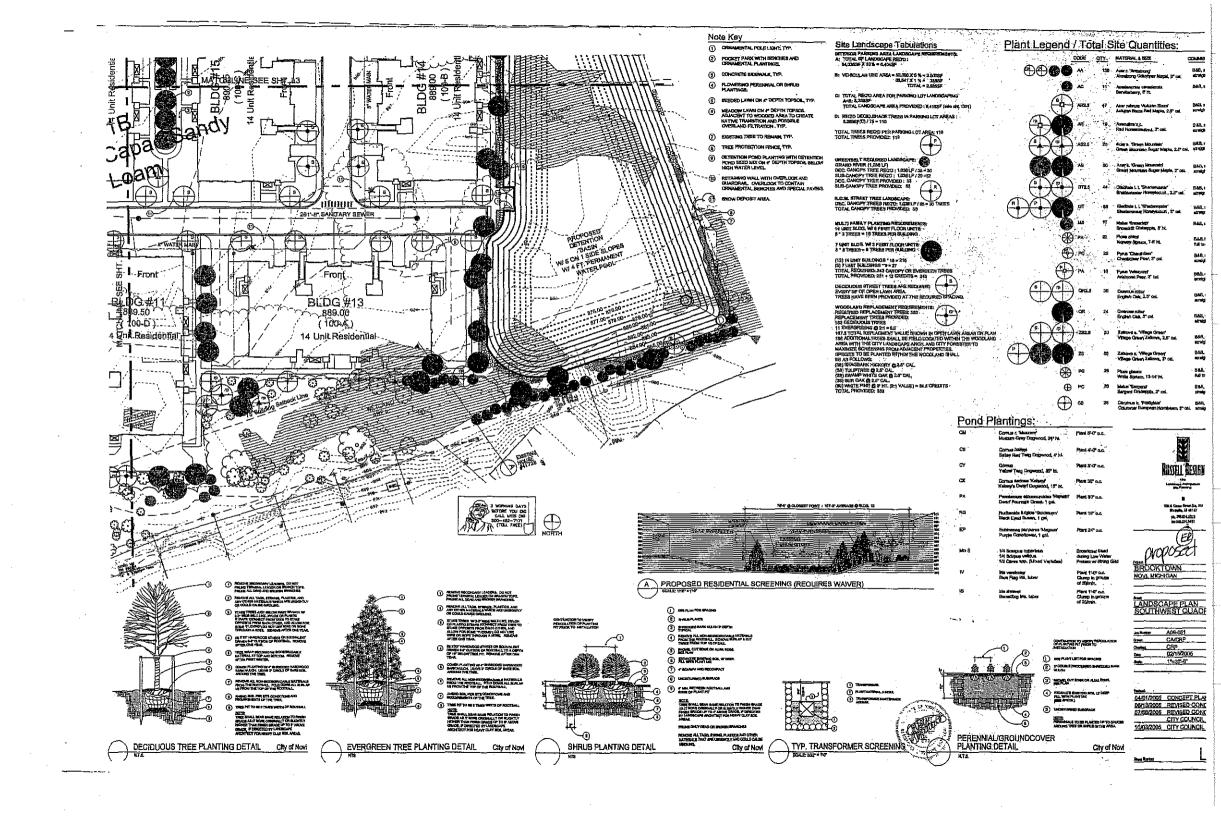
Alexander V. ON NAMES—

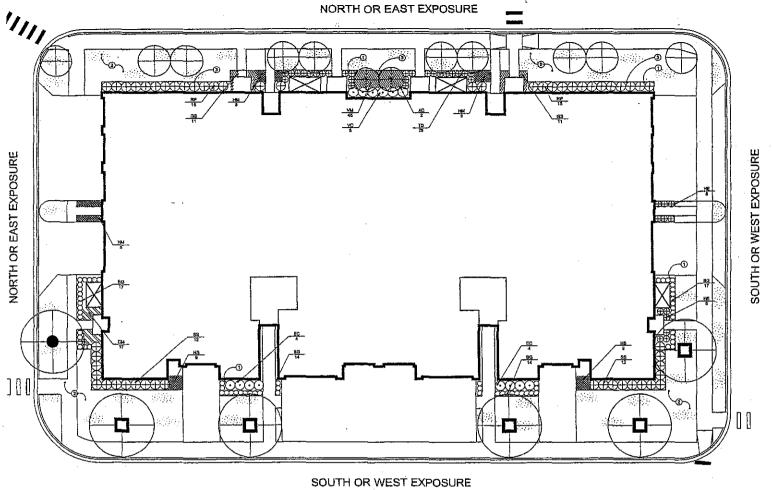
V. Bogaerts











3" DEPTH SHREDDED BARK MALCH IN

(2) RESERVED LAWN ON 4" DEPTH TOPSON

3 STEEL EDGING BETWEEN LAWN

COOP	<u> </u>	MATERIAL & RIZE	COMMENTS
AE	2	Amelianchiar caracterists Brackton Benicoberry, 5-5' N.	BAB, mutterem å trunk mir.
CN	17	Corecpsis Moorsbeam' Moorbeam Corecpsis, 1 gal.	Plant 15" u.u.
ВО	62	Buttum 'Grant' Geor' Green Gent Bossoud, 15-18" In.	Plant 15° n.c.
BC	å	Econymus a. "Compagner" Dumit Burning Bush, 30-50" ht.	Pint 39" c.c.
<b>G9</b>	22	Geranium sengumium Blandy-Crentainii, 1 gal,	74mi 18° 0.2.
HE	12	Heliciphichen auroproteurs Base Out Green, 2 gal.	Plant 25" u.e.
HM	24	Hossa 'Minutagran' Minutagran' Hossa. 1 gal.	Plant 15" a.c.
HS	18	Hemorocelle State d'ord Buile d'ord Drylly, 1 gal.	Plant 15" a.a.
<b>?₹</b> *	30	Rhododendron P.DJ. P.BJ Rhododenstron, 24-30" Int.	Plant 36" c.c.
6.9	24	Spires p. Tennermant Securement Spires, 24-30" M.	Plant 35" a.c.
TD	25	Taxas 'Denellamis' Conec Yew, 24" ts.	Para 24°a.s. Trim to Hedge
VC		Viberum o. Companier Companier Burge Combony, 34-30° ht	Part 30° c.c.
W	50	Vince minor Myrtis, 1 gal.	Plant 15" o.s.



proposed of

OVI, MICHIGAN

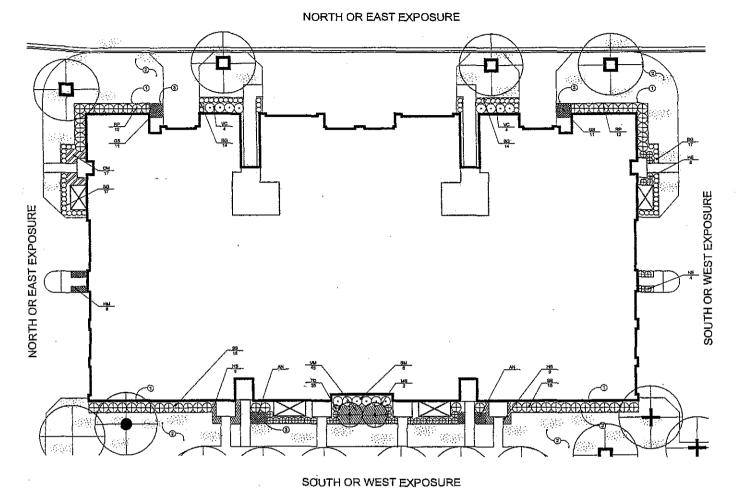
BUILDING LANDSCAPE

A09-051 CRP CRP CRP M2/18/2006

NORTH

GHO10203 CONCEPT PLAN
GHO2005 REVISED CONCEPT
O7082005 REVISED CONCEPT
CITY COUNCIL





## Note Key

- FORTH SHREDGED BARK MAJON N
  FLANTING DECIS AND EVERTISED TRE
- (2) PERSONAL PROPERTY AND ADDRESS OF THE PARTY OF THE PAR
- (3) BITEEL SEXUNG BETWEEN LAWN AN

Plant List:
-------------

CODE	OTY.	MATERIAL & SIZE	COMMENTS
MS	2	Maker Bergeri' Sergeri Crebuppio, 2.6° cel.	BAB, single straight truck
CM	17	Correspon Woorbeard Monthetra Coreopela, † pel.	Plant 16" b.c.
<b>B</b> /3	62	Busser 'Green Gear' Orsen Gean Bussecool, 18-18" ht.	Plant 15" 0.C.
CAB	22	Gerantum sangumbum Bioody Cranceton, 1 gart.	Part 15, c.c.
HE	4	Helicotriction compoundants Shee Carl Gymm, 2 gail.	Plant 24" p.c.
HM	a	Honia Winsomer Minsterite Honia, 1 gal.	Plant 18" c.c.
нз	18	Hemeroculis Shefts d'ard State d'ora Deylly, 3 gal.	Plant 16" p.c.
AP	24	Rhydodendron P.Jy. P.M. Rhydodendron, 24-30" N.	Plant St. O.C.
544	٥	Syringa Wine Kitor Nine kito Liter, 24-30° N.	Plant 35" c.c.
SS	50	Brime n. 'Snowmound' Browncond Boins, 24-30' h.	Plant 35" O.C.
TD	26	Tange Denedershir David Yere, 24" N.	Plant &Co.s. Tring to Heriga
VC	8	Viburium D. Compectum' Compent Surop. Cremberry, 24-30" N	Plant 36" o.c.
VM	50	Vince minor Mythe, 1 gal.	Plant 15" d.c.
44		Aproval Said Prop Cody	Armush by Owner



paposat El

BUILDING LANDSCAPE P

BUILDING LANDSCAPE P

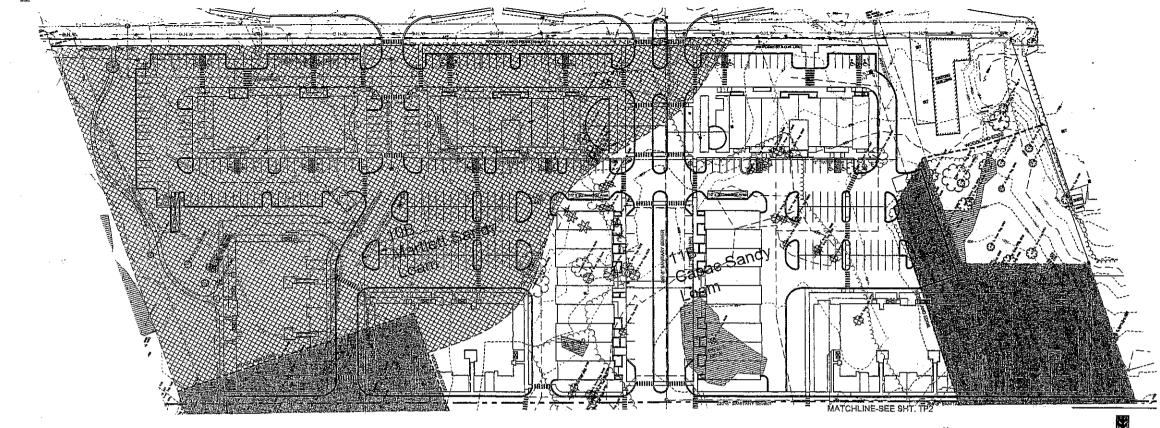
20-8 CRP
Carine CRP




04/01/2005 CONCEPT PLAN 08/13/2005 REVISED CONCEPTI 07/08/2005 REVISED CONCEPTI CITY COUNCIL



L6







Woodland Calculations:

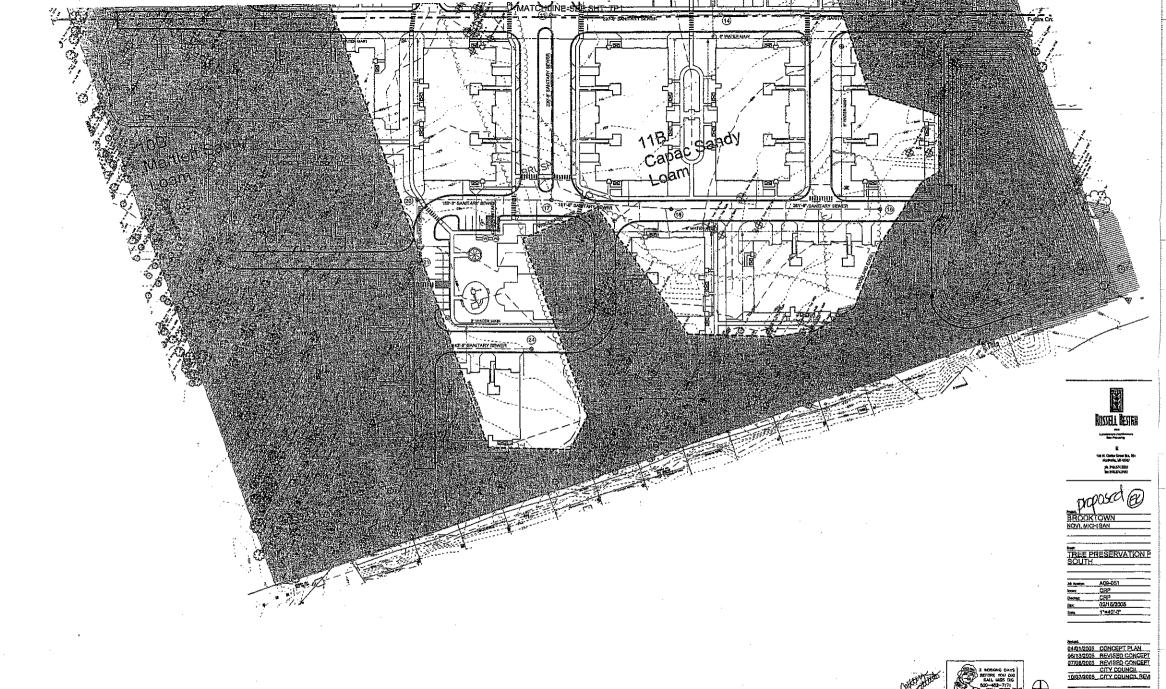
EXISTING WOODLANDS: 10.77 ACRES
WOODLAND BOURDARIES ARE
TO BE PELLO DEPENHANCE OF
SITE WITH THE CITY POASSTER.
PROPOSED WOODLAND BY DO BE REMOVED:
7.75 ACRES

TREEF	RESERVATIO
NORTH	<u> </u>
Job Hambers	A09-051
Oranes .	CA
Chechad	CRP
	02/18/2005
	1">40'-0"

OMDT/2005 CONCEPT PLAN 08/13/2005 REVISED CONCEP 07/88/2005 REVISED CONCEP CITY COUNCIL







TAG# SIZE TYPE	STATUS VALUE	TAGA SIZE TYPE STATUS			STATUS VALUE	TAG# SIZE TYPE STATUS VALUE	TAGE SIZE TYPE
1 2F WALRET 2 17 WALRET 3 12 WALRET	REMOVE 3 REMOVE 2	NATE REMOVE HIST CHEPRY REMOVE HIST CHEPRY REMOVE HIST CHEPRY REMOVE S 6" ASH UNDERFT FF 6" CHEPRY REMOVE	1 135 10" SABSWOOD 2 156 16" DAK	277 (0" HAPLE 278 12" HAPLE		371 12' MAPLE 372 12' MAPLE 373 8' MAPLE 374 13' THAN MAPLE	481 12" POPLAR 482 10" POPLAR 463 10" POPLAR
1 12 WALRUT	REMOVE 2 REMOVE 2	DA 18" CHEFRRY REMOVE BS 14" CHEFRRY REMOVE BS 5" ASH 12XDAPT	187 F HAPLE 188 F HAPLE	273 10" MAPLE 280 12" MAPLE 281 12" MAPLE		373 8° HAPLE 374 72° TWINIAPLE	ABA 10° POPLAR
5 10" ASH	EXEMPT 0	97 8" CHERRY REMOVE 98 10" TRI ASH EXEMPT	165 F MAPLE	281 12° JAPLE		375 ST MAPLE 376 ST MARKE	465 6° BOX FLDER
7 F BOX ELDER	REMOVE 1	SE TO TRY ASH EXEMPT SE 12" TRI CHERRY REMOVE 100 6" ELM REMOVE	191 IF HAPLE 192 12" HAPLE	282 10" MAPLE 263 12" TWN MAPLE 284 10" MAPLE		377 10" MAPLE 378 10" BM	488 10" BOX ELOSER 467 10" MAPLE 488 12" POPLAR
a 6° BOX ELDER 3 10° AMH	EXEMPT 0	101 10" MAPLE HELIOVE	193 14" MAPLE	285 12" MAPLE 286 12" MAPLE		170 16" MASS E	488 10" BOX ELDER 467 10" MAPLE 488 17" POPLAR 460 17" W 470 16" POPLAR 411 12" POPLAR
15 10" ASH 11 I" TWN ELM	REMOVE 1	183 ST THAN HAPLE REMOVE	105 N° ASH	727 12 MAPLE 788 12 MAPLE 269 12 MAPLE		380 S MAPLE 382 S' ELM	470 16" POPLAR
12 & ASH 13 10" TRIAPPLE 14 18" CAX	EXEMPT 0 REMEMB 1	104 5" TRIMAPLE REMOVE 105 14" ELM REMOVE 105 5" DUAD MAPLE REMOVE	196 IF HAPLE 197 6" MAPLE	268 12" MAPLE 269 12" MAPLE		362 10" ELU 363 14" MAPLS	472 EF CHAPRY 473 14" THIN BOXELDE
14 tir CAX 15 16" CAX		107 I CHERRY DEMOK	108 F MAPLE	265 12* MARIE 186 12* MARIE 187 12* MARIE 268 12* MARIE 269 14* MARIE 260 14* MARIE 270 12* MARIE 270 12* MARIE		384 UT MAPLE 385 12" ELM	477 14" TWN BOXELDE 474 16" POPLAR 475 14" TRI BOXELDER 476 8" BOX BLORR
ta by mare		TO IT WAPLE REMOVE TOO IT ELM REMOVE	200 6" MAPLE 201 8" TWN GAK	243 TO TWN MAPLE		358 10" MAPLE 367 17" MAPLE	477 10° ASN
17 10" CAK 18 10" CAK 18 12" CAR		110 10" ELM REMOVE 111 10" TVIN MAPLE REMOVE	201 t. IMATE	294 14" MAPLE 296 14" MAPLE		021 10" ELM 331 14" MAPLE 333 10" MAPLE 334 10" MAPLE 335 10" MAPLE 336 12" MAPLE 336 12" MAPLE	478 8" ASH
NO F MARIE		113 F SIM KENOVÉ 113 10° ELM RESOUE	ZM I WAME	286 ICP SLM 297 12° E.M 298 14° MAPLE		301 (6" MAPLE 301 10" MAPLE	460 B" ASH 481 B" DAX 482 B" CAR
22 tar WALMUT 21 Er CAK		114 14" DAK REMOVE	2 200 F THE OAK 1 201 F THE OAK 1 201 S TAPLE 1 201 S TAPLE 1 201 S TAPLE 2 201 F MARLE 3 300 F MARLE 4 300 F MARLE 5 5 5 5 5 5 5 5 5 5 5 5 5 5 5 5 5 5 5	298 12" E.M		392 14" MAPLE 393 16" MAPLE	483 ff CHERRY
Z4 18" CMK		118 8" MAPLE REMOVE 117 8" ASH EXEMPT	208 15" ASH 209 8" MAPLE	300 10° ELM 301 20° MAPLE		304 TT TWN MAPLE 308 10" TWN MAPLE	485 ET ASH
25 8° TWH MUPLE 26 10° SEAPLE 27 18° DAK 28 10° DAK		115 18" - CAX DELETIE	2 210 10" MAPLE 2 211 18" MAPLE	909 10° MARIE	REMOVE. 1	302 14 MAPLE 303 18 MAPLE 304 17 TWH MAPLE 305 10 TWH MAPLE 305 14 MAPLE 307 14 MAPLE	486 14" TWH ELM 487 15" ASH 488 12" TWN BASSWOOD
25 10" CAK 29 24' CAK		120 to STM BEHOVE	2 210 10" MAPLE 2 211 18" MAPLE 2 212 14" DAK 1 213 12" QAK	300 107 OAK 104 127 ELM 305 127 MAPLE 306 127 ELM 307 167 ELM	REMOVE 2 REMOVE 2	308 12 TAN MAPLE 395 12 - MAPLE	425 12" TRI BARSWOOD 490 12" WALNUT
20 8" DAX	CRETIC +2	122 12" - ELM REMOVE 123 12" CHERRY REMOVE	2 214 2F BASSWOOD .	305 12 5.34	REMOVE 2 REMOVE 2	398 12 TANK MAPLE 392 12 - MAPLE 400 F MAPLE 401 8' BLM	485 12" TRI BABSWAXXXX 490 12" WALHUT 491 12" TWN BASSWAXXX 482 14" BASSWAXXX
32 10" ROX FLDER	CREDIT +2	124 S. EYN KEPICAE	219 10" MAPLE 217 8" MAPLE 218 8" MAPLE		REMOVE 1	402 TO MAPLE	495 8" ASH 494 10" DAK 495 8" ASH
34 10° BOX BLOCK	CREDIT +2 CREDIT +2	126 10" MAPLE RENOVE	218 P MAPLE 219 to MAPLE		REMOVE 1 REMOVE 2 REMOVE 1	ADA 17" WICHTERY	495 & ASH
35 10" BTOX ELDER 36 10" DAK	GREDIT +2 CREDIT +2	127 M ASH EXEMPT 128 M ASH EXEMPT 129 8" NAPLE REMOVE	A 220 1F MAPLE	312 18" 048	REMOVE 2	405 10" MAPLE 406 10" MAPLE 407 10" MAPLE 408 2" BASSWOOD	496 24" TWN MAPLE 467 8" BASSWICCO 488 8" MAPLE
37 0° TRI MAPLE 38 18° MAPLE	REMOVE 2	136 12" ASH EXCEAPT	1 221 14" MAPLE 0 222 16" MAPLE 0 221 17" TWH MAPLE	314 for ANH	REMOVE 2 EXEMPT 0	407 10" MAPLE 408 2" BASSWOOD	499 12" CHERRY
35 16" A3H 40 6" ELM	EXEMPT 0 REMOVE 1	131 18" ASH EXEMPT 132 8" MAPLE REMOVE 133 8" ELM REMOVE	0 221 17 TWH MAPLE 1 224 6' MAPLE	318 12° CHERRY	REMOVE 1	409 18" MAPLE 410 14" MLM	SED LOST TAG BD1 (F HICKORY
41 8" MAPLE 42 14" MAPLE	REMOVE 1 REMOVE 2	123 8° £LM RENOVE 134 18° MAPLE	1 224 6" MAPLE 1 225 10" FLM 226 10" ASH	317 F MAPLE 318 10" CHERRY	REMOVE 1	411 E MAPLE 412 14" MAPLE	602 B" HICKORY BC3 B" HICKORY
43 17 MAPLE 44 6" CEDAR	REMOVE 2	134 15" MAPLE REMOVE 135 12" MAPLE REMOVE 136 10" MAPLE REMOVE 137 15" MAPLE REMOVE 138 10" MAPLE	C 22: 15" MAPLE D 221 17 TOWN MAPLE 1 224 5' MAPLE 1 225 10" ELM 225 10" ASH 2 227 15" AMPLE REMOVE 1 225 10" MAPLE REMOVE 1 225 5" MAPLE REMOVE 1 225 5" ASH DESERT	1 320 10° MAPLE	REMOVE 2	4G S HAPLE	602 B" HOCKORY 803 B" HOCKORY 804 B" ASH 805 12" CHERRY 806 B" BASSWOOD 807 B" BASSWOOD 808 B" BASSWOOD
45 12" MAPLE 48 20" CHERRY	REMOVE 2	137 15 MAPLE REMOVE	ZZO F ASH EXEMPT ZSO 12" MAPLE REMOVE	7 922 127 MARIE	REMOVE 2	*15 #* MAPLE 416 12* MAPLE	525 12" CHERRY 526 8" BASSWOOD 507 6" BASSWOOD
47 12' CHERRY 48 10' ASK 49 8' MAPLE	REMOVE 2 EXEMPT 0	139 5" NAPLE	251 F BASSWOOD REMOVE 252 FF TRI MAPLE	1 321 8" HECKORY 324 10" MAPLE		417 F HAPLE 418 F MAPLE	BEN 5" MAPLE 609 12" POPLAR
49 8" MAPLE 50 30 CHERRY		140 10" MAPLE 141 15" HARLE 142 15" MAPLS	250 10" ASH EXEMPT EN 10" TWIN BOX ELLIER REHOVE	1 322 6" HSDOOPT  0 301 10" MAPLE  1 328 10" MAPLE  1 328 10" HSDOOPT  1 328 10" HSDOOPT  1 328 10" HSDOOPT  1 328 10" HSDOOPT  1 328 10" MAPLE  1 321 17" MAPLE  0 323 12" MAPLE  0 323 10" MAPLE  1 321 17" MAPLE		419 for MAPLE 420 10" MAPLE	810 104 BOOL 10
20 30 CHEERY 61 16' CAK CAK	REMOVE 2	142 15 MAPLE 143 25 DAK 144 16 DAK	235 12" (5) MAPLE REMOVE 235 10" CHERRY REMOVE 237 10" LAPLE REMOVE 238 10" ELM REMOVE 238 10" ELM REMOVE 239 10" ELM REMOVE 249 10" MAPLE REMOVE	0 235 16" MAPLE 2 325 10" MAPLE 1 327 10" MCCOMP 1 320 11" MCCOMP 1 320 11" MCCOMP 1 320 11" MCCOMP 1 320 12" MAPLE 1 321 12" MAPLE 1 322 12" MAPLE 1 323 12" MAPLE 1 323 12" MAPLE 1 323 12" MAPLE 1 323 12" MAPLE 323 13" MAPLE 323 13" MAPLE 323 13" MAPLE 324 13" MAPLE 325 13" MAPLE		421 5" MAPLE 422 12" NAPLE	512 6" BOX ELDER
61 10" CAR 62 18" CAR 53 14" CAR 64 14" TWH DAK	REMOVE 2 REMOVE 2	145 F DAY	237 TO MAPLE REMOVE	329 8" >SEXCORY		423 14" MAPLE REMONE 2 424 10" MAPLE	814 8" ASH
45 ZG APPLE	REMOVE 3	947 6° MAPLE	ZIS 10" CHERRY REMOVE NO 10" MAPLE REMOVE	331 12 MAPLE	REMOVE 2 REMOVE 1	425 IF MAPLE	616 12 MAPLE 616 12 MAPLE 617 12 ASH
57 12° CH€RRY	EXEMPT D	149 S* MAPLE	241 10" ASH EXSUPT 242 10" MAPLE REMOVE	332 12" MAPLE 333 12" MAPLE	REMOVE 1 REMOVE 2	477 141 4664	BIA SIF TWH ASH
50 14" AER 59 12" ASH	EXEMPT &	151 ET DAK	243 12" THI MAPLE	1 334 10° MAPLE 335 12° MAPLE	REMOVE 2	429 18" MAPLE 429 10" MAPLE	618 12" POPLAR 620 14" POPLAR 821 8" POPLAR
80 10 <sup>+</sup>	REMOVE 1 REMOVE 2	552 85" OAK 153 14" CHERRY	244 12" MAPLE 245 16" MAPLE	237 12° #1M	REMOVE 2 EXEMPT 0 REMOVE 2	428 18" PAGE 5 430 10" MAPLE 430 12" MAPLE 431 8" MAPLE 432 14 MAPLE 432 14 MAPLE 432 14 MAPLE 5	821 8" POPUAR 622 12" ASH
80 10" Dak 81 15" ELM 62 12" CAK ES 12" CAK 64 6" CAK		154 16" DAK 155 16" DAK 156 10" DAK 157 10" DAK	240 IF THIMMER 244 IF MAPLE 254 IF MAPLE 254 IF MAPLE 254 IF MAPLE 255 IF MAPLE 255 IF MAPLE 255 IF MAPLE 256 IF MAPLE 257 IF MAPLE 258 IF MAPLE		ESSAPT 0 RESIDNE 1	435 12° MAPLE	ESI 10" POPLUR
ET 12" CAX H B" CAX IS 12" CAX		156 10" CAK 157 10" CAK 168 12" CAK 168 12" BASSWOOD 160 8" BASSWOOD 161 10" CAK	249 10" MAPLE 249 10" ELM	100 MANUE 100 EM 101 121 MANUE 102 102 MANUE 103 127 MANUE 104 107 MANUE 105 147 MANUE 106 127 MANUE 107 F EAM 108 MANUE 107 F EAM 108 MANUE 109 M		424 27 MAPLE 425 17 MAPLE 426 17 MAPLE	625 8" ELM 828 14" POPLAR
85 12" OVE 56 8" BASSWOOD 57 14" OAK		169 12" CIAK 169 12" BASSWOOD	250 for 85.04 251 fr MAPLE	343 12" MAPLE 343 12" 100/LE			828 14" POPLAR 627 14" POPLAR 629 8" ASH 530 8" POPLAR 531 8" POPLAR 531 8" POPLAR
69 20° DAK		165 6" 8A95WCCG 161 10" CAK		344 18" NAPLE 345 14" NAPLE		438 12" KMPER 438 10" KMPER	629 S" ASH 530 M" POPLAR
71 10" MAPLE 72 12" CAK		183 10" MAPLE 183 12" MAPLE	259 10" MAPLE 255 15" OAK 246 10" MAPLE	345 14" MAPLE 346 12" MAPLE 347 8" ELM		440 12" THRE RUNDER 441 16" CEDAR	530 P POPLAR 531 B POPLAR 532 F POPLAR
70 10" CIAK 71 10" MUPLE 72 12" CIAK 73 32" CIAK 74 14" CIAK 75 8" CIAK		SS ST MAPLE	26 10" MAPLE 257 12" MAPLE	345 to MAPLE 349 to MAPLE	REMOVE 2	442 18" JUNEPER 443 26 KBAPER REMOVE 0	532 F POPLAR 633 6" POPLAR 534 8" ASH
75 BT CARE 76 14" CARE		185 10" CHERRY 167 to" MAPLE	75x 6" MAPLE 259 10" MAPLE	350 10" 50.M 351 24" MAPLE	REMOVE !	444 14" MAPLE PERCHE D 445 36" BOX ELDER REMOVE 3	ELS ET ASH ESS ET POPLAR
77 10 CAK 78 12 BASSWOOD		166 10° CHERRY 167 10° MARLE 168 8° MARLE 168 12° CAX 170 25° CAX	254 10" MARLE 256 15" CAX 266 15" MARLE 257 17" MARLE 258 1 MARLE 259 10" MARLE 260 10" MARLE 260 17" MARLE 261 17" MARLE 261 17" MARLE 261 17" MARLE	345 16" MAPLE 349 12" MAPLE 350 10" ELM 351 14" MAPLE 352 10" MAPLE 353 15" MAPLE 354 12" ASH 355 12" RIM	REMOVE (	445 18" TIMH REX FLOERREMOVE 3	525 8" ASH 538 6" POPLAR 537 8" POPLAR 538 6" POPLAR 539 36 WILLOW 540 14" WILLOW 541 18" WILLOW
79 12" CAK		170 25 OAK 171 14" BASSWOOD		354 & ASH 368 & PLM		448 10" TYNN BOX SLIDER REMOVE 0 449 12" BOX SLIDER REMOVE 0	835 35 WILLOW 640 14" WILLOW
BD 10" HAPLE 81 6" MAPLE		172 10° CAK 173 10° MAPLE	264 ST MARIE	356 8" FLM 358 8" ELM 317 8" ELM		AND IT CHERRY REMOVE & 451 10 CHERRY REMOVE 0	855 55 WELLOW 640 18" WELLOW 641 18" WELLOW 642 18" WELLOW 643 10" BOX GLDER
62 S" CLAX 50 12" HAPLE 64 16" CLAX		174 10" MAPLE	235 12" MAPLE 260 12" TWN MAPLE 267 8" ELM	SEEL E. BI'M		487 12° BOX FLORE SEMOVE 0	B42 18" WELDW 645 10" BOX BLOER 644 20" WELLOW
ST ST MAPLE SZ ST CIAK SC 12T MAPLE SM 15T CIAK SS ST CIAK	REMOVE ;	176 12" MAPLE 178 12" MAPLE 177 12" MAPLE 118 2" MAPLE	233 12" MAPLE 269 12" TWN MAPLE 269 10" MAPLE 269 10" MAPLE 270 10" MAPLE 270 10" MAPLE	250 G. MV-TT 226 S. ETPI 226, E. ETPI	•	454 12" BUTK ELDER PENKINA 9	644 20" WILLOW B45 10" MAPLE
82 54, CYK	REMOVE 1	177 12" MAPLE 118 0" HAPLE	170 10" MAPLE	556 6" ELM 559 6" ELM 550 0" MAPLE 350 0" MAPLE 362 16" CHESERY " 360 8" MAPLE 364 8" ELM		ANA JP CHAD SOX STOPS MESSOVE 9	546 B" MAPLE 647 B" POPLAR
AN 20° DAK	REMOVE 2	179 E" MAPLE 180 12" MAPLE 18: 12" MAPLE	27t 15" THE MAPLE 272 8" ELM 273 8" WAPLE	384 S. ETM 343 S. WYS/TE		450 18" ELE REMOVE 2	BIS 10" MAPLE BIS 8" MAPLE 847 8" POPLAR BIS 14" POPLAR 649 8" TWN SASSWOOD
90 12" CHERRY 91 14" CHERRY	REMOVE 2 REMOVE 2	162 14" CHERRY .	274 107 MAPS #	355 12" CHERRY 388 14" MAPLE 367 12" MAPLE 368 14" MAPLE 368 16" MAPLE 369 10" BASSMOOD		459 10" ASH EXEMPT 0	TST IT BOX PLOER
92 to ASH	EXEMPT 0	183 B" MAPLE 184 10" MAPLE	775 10° MAPLE 270 10° MAPLE	367 12" ≥APLE 368 14" ≥APLE			852 12" BASSWOOD 853 38 HAPLE
				368 14" MAPLE 365 10" HICKORY 370 10" BASSHOOD			854 10" TWH MEDICALY 858 16" THE BOX SLOGS
							SSS 38 MAPILE SSS 10° TWM HILDORY SSS 16° TWM BOX SLOST SSS 76° POPLAR LET 18° POPLAR
							650 14" POPLAR 630 14" TRI POPLAR
						¥	DES 17 POPLAR
							661 (12" POPLAR 662 (14" POPLAR 663 (4" POPLAR
							- DELAN

12 CREDITS TO APPLY TO MULTI-FAMILY TREE REQUIREMENT. NOTE:
ASH TREES HAVE BEEN NOTED AS
EXEMPT DUE TO THE INFESTATION OF
THE EMERALD ASH SORER IN
SOUTHEASTERN MICHIGAM AND THE
TERMINAL NATURE OF THE INFESTATION. MOSELL DESIGN

TAGE SIZE TYPE

PRI ST PROPURE

TO S

T POPLAR
T P

REPLACEMENT TREES REQUIRED: 353

STATUS VALUE

THE APPLIES TO SHAPE TO SHAPE

General Notes:

nventory by 2014 & Association 48880 Grand River Ave. P.O. Box 769 Mort, Michigan 48578

REMOVE REMOVER REMOVE REMOVE REMOVE REMOVE REMOVE REMOVER REM

EXEMPT REMOVE REMOVE EXEMPT REMOVE

REMOVE REMOVE REMOVE REMOVE

TREE REPLACEMENT

02/18/2005

MOTROS CONCEPT PLAN
04/01/2005 REVISED CONCEPT
07/08/2005 REVISED CONCEPT
CITY COUNCE