

## CITY of NOVI CITY COUNCIL

Agenda Item L April 18, 2016

C74

**SUBJECT:** Approval of a Resolution of Support authorizing submission of a Transportation Alternatives Program grant application for the portion of the ITC Regional Pathway within ITC Community Sports Park between Eight Mile Road and the ITC Corridor.

SUBMITTING DEPARTMENT: Department of Public Services, Engineering Division BTC

Parks, Recreation, and Cultural Services Department

CITY MANAGER APPROVAL:

#### **BACKGROUND INFORMATION:**

The goal of the Parks, Recreation and Cultural Services (PRCS) Grant Committee is to assist the PRCS Department in identifying potential land acquisition and park development opportunities for the City Novi which may be good candidates for grant applications and funding. Availability of land, development status, population density, operating budget impact, permanent use, intensity of use, economic impact, availability of funds, and public support are considered as factors when determining potential park projects. The PRCS Grant Committee has recommended submission of a TAP grant for the portion of the ITC Regional Pathway within ITC Community Sports Park between Eight Mile Road and the ITC Corridor, as shown on the attached figure.

The Engineering Division has been assisting PRCS to apply for a Transportation Alternatives Program (TAP) grant for the ITC Community Sports Park Pathway, which would connect to ITC Pathway Phase 1A (currently under construction) and the Eight Mile Pathway project which is proposed in the FY16-17 budget. The TAP program offers funding opportunities for a number of transportation improvements, including pedestrian and bicycle infrastructure among other types. The City was successful in obtaining a TAP grant in the amount of \$1,286,000 for the Metro Connector Trail between I-96 and 12 Mile Road along the west side of Meadowbrook in 2014.

The ITC Corridor Trail was identified in the 2011 Non-Motorized Master Plan as a potential regional north-south corridor in the western portion of the City to connect Maybury State Park and points south in Northville Township with Providence Hospital and eventually Lakeshore Park. The pathway would also connect to the "The Link" Pathway along Eight Mile connecting with the City of Northville. The attached map shows that various phases of the ITC Corridor Trail along with the current status of each. The construction of Phase 1A between ITC Community Sports Park and Nine Mile Road is currently under construction, as well as the section of Eight Mile Pathway between Garfield and Beck Roads.

The construction of the pathway is shown in the proposed Capital Improvement Program for FY19-20 with a construction cost of \$439,637. If the grant is awarded to the City, the project would need to move forward for construction in FY17-18, however only 30% of the construction costs would be the City's responsibility.

Grant applications are due in May 2016 and decision will be made in July 2016.

**RECOMMENDED ACTION:** Approval of a Resolution of Support authorizing submission of a Transportation Alternatives Program grant application for the portion of the ITC Regional Pathway within ITC Community Sports Park between Eight Mile Road and the ITC Corridor.

	1	2	Y	N
Mayor Gatt				
Mayor Pro Tem Staudt				
Council Member Burke				
Council Member Casey				

	1	2	Υ	N
Council Member Markham				
Council Member Mutch				
Council Member Wrobel				

#### **CITY OF NOVI**

#### **COUNTY OF OAKLAND, MICHIGAN**

# RESOLUTION OF SUPPORT AUTHORIZING SUBMISSION OF A TRANSPORTATION ALTERNATIVES GRANT APPLICATION

Minutes of a Meeting of the City Council of the City of Novi, County of Oakland
Michigan, held in the City Hall of said City on,, ato'clock P.M
Prevailing Eastern Time.
PRESENT: Councilmembers
ABSENT: Councilmembers
The following preamble and Resolution were offered by Councilmember
and supported by Councilmember

**WHEREAS**; the Novi City Council has developed and adopted a Non-Motorized Master Plan and has establish a goal to fund completion of sidewalks and pathway gaps using budgeted dollars and possible grant funding; and,

**WHEREAS**; the City of Novi identified the ITC Corridor Pathway project as a regional connection between Maybury State Park and Lakeshore Park to provide a regional trail connection between Northville and the Walled Lake/Wixom area; and,

**WHEREAS**; the City of Novi has worked with a private developer to complete two sections of the ITC Regional Pathway and has budgeted for design and construction of two additional phases of said pathway; and,

**WHEREAS**; the Transportation Alternatives Program (TAP) has grant monies available for the construction of pathways; and,

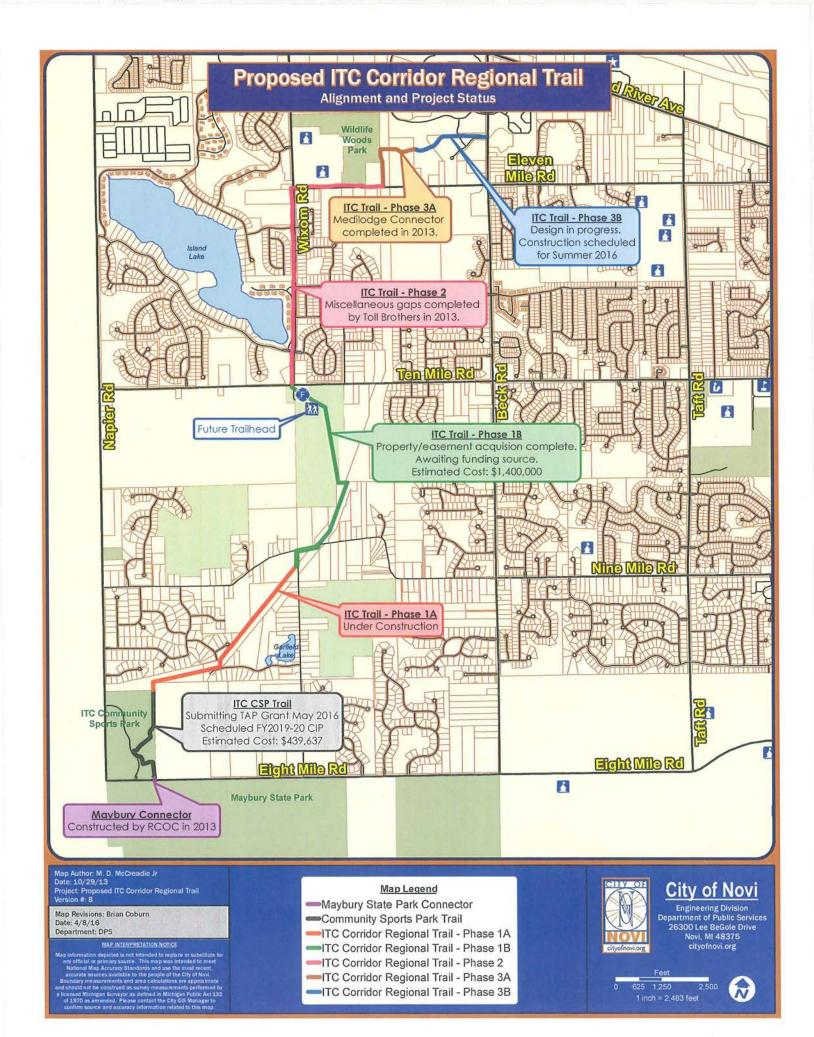
**WHEREAS**; the Novi City Council believes it would be appropriate to submit an application for a TAP grant in the amount of 70 percent of the total construction cost, with a City match of 30 percent of the total construction costs; and,

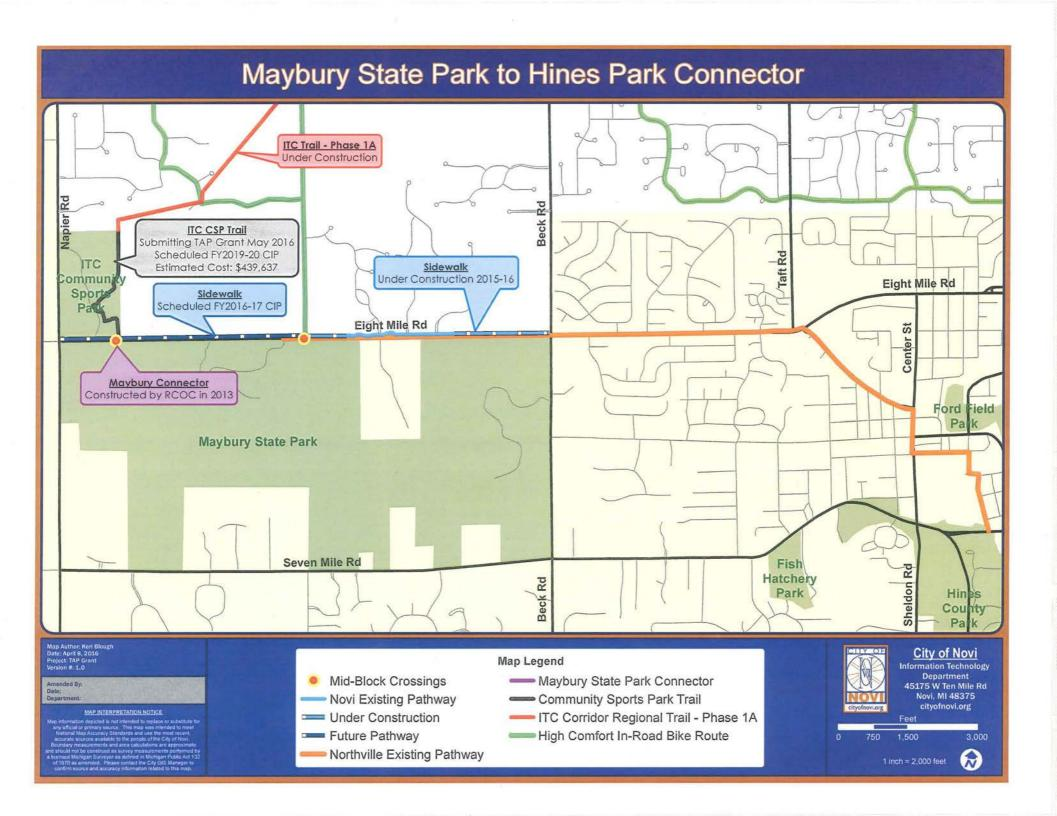
**WHEREAS**; the Novi City Council commits to provide the 30 percent local match, which is estimated to be \$114,510, should the grant be awarded to the City of Novi.

City of Novi support and authorize submission grant application and commits to provide the 3 be \$114,510 should the grant be awarded to the	30 percent matching funds, estimated to
AYES:	
NAYS:	
RESOLUTION DECLARED ADOPTED.	
	Maryanne Cornelius, City Clerk
CERTIFICAT	TION
I hereby certify that the foregoing is a true and by the City Council of the City of Novi, County regular meeting held this day of meeting was given pursuant to and in full commichigan, 1976, and that the minutes of said available to the public as required by said Act.	of Oakland, and State of Michigan, at a , 2016, and that public notice of said apliance with Act No. 267, Public Acts of
	Maryanne Cornelius, City Clerk City of Novi

NOW THEREFORE, IT IS THEREFORE RESOLVED that the Mayor and Council of the

· (GAS)







Date: 04/08/2016

Page: 1 of 1

#### **Applicant Information**

Application Number:

2016037

Section:

01

Applicant Agency:

City/Village

Grant Applicant:

Novi

### **Project Description**

Project Name:

ITC Community Sports Park Pathway Extension

Type of Work:

Non-Motorized Pathway

Length (miles):

0.7

#### **Project Location**

County:

Oakland

Region:

Metro

Prosperity Region:

**Detroit Metro Prosperity Region** 

City/Village or Township:

Novi

Zip Code:

48375

Route/Street Name/Facility Name:

ITC Community Sports Park

Project Limits (use nearest cross streets):

8 Mile Road and Napier Road (northeast quadrant)

Physical Reference:

MPO (Metropolitan Plannning Organization):

Southeast Michigan Council of Governments

TMA (Transportation Management Area):

Not in TMA area

#### Legislative Information

State Senator:

Mike Kowall (15)

State Representative:

Kathy Crawford (38)

U.S. Representative:

Dave Trott (11)

#### **Project Category**

Facilities for pedestrians and bicyclists, including traffic calming and other safety improvements



**Date:** 04/08/2016

Page: 1 of 1

# Application Details - TA 2016037.01, Novi, ITC Community Sports Park Pathway Extension, Open

# Contacts

Prefix Contact Type	Name Title	Phone Cell Organization	Email
Ms	Kimberly Klieber	(734) 466-4591	kim.klieber@ohm-advisors. com
Application Preparer	Engineer	OHM Advisors	
Mr Contact Person	Adam Wayne Civil Engineer	(248) 735-5648 City of Novi	awayne@cityofnovi.org
Mr Chief Administrative Official	Brian Coburn, P.E. Engineering Manager	(248) 735-5632 City of Novi	bcoburn@cityofnovi.org



**Date:** 04/11/2016

Page: 1 of 1

Application Details - TA 2016037.01, Novi, ITC Community Sports Park Pathway Extension, Open

#### **Narrative**

#### 1. In a brief narrative, describe the proposed work and how the project will benefit the affected community(ies):

The City of Novi has had a focus on encouraging active, healthy lifestyles through pathway connectivity for a number of years now. The City currently has a system of over 250 miles of pedestrian and bicycle facilities within their community. These efforts are led by a dedicated group of elected officials, appointed committees, public employees, and residents.

This proposed extension of the ITC Community Sports Park Pathway will provide a separate route for bicycle traffic throughout the park, separate from the other internal pathway networks utilized for general circulation of park users. Currently the park services walking pedestrians, bicyclists, and athletes/spectators for the variety of sporting events held within the park. A dedicate non-motorized pathway for pass through users would allow a greater number of community members to enjoy the park simultaneously and more safely. This portion of pathway will also complete a route for the major corridor development as part of Novi's Non-Motorized Master Plan that currently does not exist. This portion of pathway will connect the ITC Phase 1A Pathway portion along the north of the park and the proposed 8 Mile Link Pathway shown on the overall plan sheet attached to this application. The 8 Mile Link Pathway will then connect the City of Novi's Regional trail to Northville Township.

#### 2. Describe how this project is competitive for funding:

The proposed ITC Community Sports Park Pathway extension is identified in the City of Novi's Non-motorized master plan as a portion of pathway vital in completing a major regional corridor connection. The completion of this project would not only serve the Novi residents, but the entire metro region as it creates a link that does not currently exist between major pathway segments. This pathway system will provide recreational and alternative transportation options for the greater surrounding area. In addition this proposed pathway extension provides a scenic route for users to enjoy as they walk or ride past a nature filled wetland.

The ITC Trail is an important and integral element in the Novi Non-motorized Master Plan and is also shown in the Northville Township Regional Trail Plan. It is anticipated that it will be included in the next update of the Oakland County Regional Trail Master Plan and is compatible with the County's plans and the overall Trail plans for southeast Michigan.

The trail will be constructed to current standards and all required permits and approvals will be obtained. The trail is expected to draw residents and visitors for jogging, walking and biking. Because the trail connects business areas with recreational and residential areas, nearby businesses should receive increased business from trail users, resulting in an economic benefit to the community.

As part of connection between the Hines Park Trails in Wayne County and the Kensington Metropark Trails, the ITC Trail will provide regional and statewide benefits.

The City of Novi is committed to providing a first class pathway and trail system as demonstrated by the adoption and implementation of it's Complete Streets Policy and it's Non-motorized Master Plan. The City has allocated funding for non-motorized improvements consistently and at an accelerated pace in recent years. The citizens of Novi have demonstrated their support for projects such as this by increasing the roadway and pathway millage to provide needed funds.

The Walkable Novi Committee meets regularly and continually receives public input regarding the non-motorized network in Novi. The Committee then recommends policies, and prioritizes projects and funding levels for approval by the Novi City Council, including the establishment of the ITC Trail.

The City of Novi will a provide 30% match of participating project costs for Phase 1B of the Project and will also pay for the required engineering costs to design and construct the project. The City has already committed to constructing a Pathway along 8 Mile Road and Phase 1A of the ITC Trail using 100% City funding.



**Date:** 04/11/2016

Page: 1 of 1

# Application Details - TA 2016037.01, Novi, ITC Community Sports Park Pathway Extension, Open

## **Documents**

Document Doc	ument Type	Description	User	Date
1 Res	olution	Resolution for Adoption of the Non- Motorized Master Plan	klieberk1369	03/18/2016
2 Res	olution	Resolution Adopting Complete Streets for the City of Novi	klieberk1369	03/18/2016
3 Мар	)	Sidewalk and Pathway Inventory for the City of Novi (Jan. 2016)	klieberk1369	03/18/2016
4 Oth	er	Non-Motorized Master Plan: Four Year Implementation Status	klieberk1369	03/18/2016
5 Mar	)	Master Plan Excerpt for Regional Trails	klieberk1369	03/18/2016
6 Mar	)	Master Plan Excerpt for Major Corridor Development	klieberk1369	03/18/2016
7 Oth	er	Annual Non-Motorized Prioritization 2015-16 Update	klieberk1369	03/18/2016
8 Oth	er	Proposed Preliminary Pathway and Cross Section Plan	klieberk1369	04/11/2016
9 Mar	)	Maybury State Park to Hines Park	klieberk1369	04/11/2016



Date: 04/11/2016

Page: 1 of 1

## Application Details - TA 2016037.01, Novi, ITC Community Sports Park Pathway Extension, Open

### **Budget**

### Participating Items of Work

Item of Work	Quantity	Unit	Unit Cost	Item Cost
Total Project Estimated Cost (See uploaded budget)	1.00	LS	\$381,700.00	\$381,700.00
Total:	,			\$381,700.00

### Non-Participating Items of Work:

Item of Work	Quantity	Unit	Unit Cost	Item Cost
Design and Construction Engineering	1.00	LS	\$85,000.00	\$85,000.00
Total:				\$85,000.00

#### **Participating Match Details:**

Source	Туре	Amount	Match Percentage
City of Novi	City/Village	\$114,510.00	30.00%
Total:		\$114,510.00	30.00%

## Source of Non-Participating Funds:

Project Summary Request Summary

 Participating Items:
 \$381,700.00
 Grant Funds:
 \$267,190.00
 70.00%

 Non-Participating Items:
 \$85,000.00
 Match:
 \$114,510.00
 30.00%

 Project Total:
 \$466,700.00
 Participating Costs:
 \$381,700.00
 100.00%



Date: 04/11/2016

Page: 1 of 1

## Application Details - TA 2016037.01, Novi, ITC Community Sports Park Pathway Extension, Open

#### Schedule

Project Type: Construction

Milestones	<u>Date</u>
1. Plans and Estimate Complete:	10/07/2016
2. Grade Inspection Package submitted to MDOT:	10/07/2016
3. Right of Way Certified:	10/31/2016
4. Matching Funds Certified:	10/31/2016
5. Project Listed on Approved TIP/STIP:	
6. Advertisement Start Date:	02/01/2017
7. Construction Letting Date:	03/01/2017
8. Construction Start Date:	05/29/2017
9. Construction End Date:	08/30/2017

Will this project be paired with any future construction projects? No

### Additional comments about the project schedule:

This project is not within an MOP boundary; therefore Milestone 5 does not apply.



**Date:** 04/11/2016

Page: 1 of 2

Application Details - TA 2016037.01, Novi, ITC Community Sports Park Pathway Extension, Open

Envi	ronment/Community						
1. Ch	eck all that apply:						
	ROW/Construction Access Perm	t $\square$	Recreational Lands		State H	istoric Preservation Office	e Clearance
	Inland Lakes or Streams Permit	Х	Tree Removal		Contam	inated Sites	
	x Wetlands Permit		Endangered Species	<b>X</b>	Other	Soil Erosion Permit	
	Floodplains Permit		Coastal Zone		Other		
	Please describe:						
	Adverse environmental impacts are oppossible park access disruptions, and			n constr	uction im	pacts, such as temporary	<sup>,</sup> noise, dust
	Tree Removal Permit: Tree removal compliant with City and State regulat		ly occur if absolutely n	ecessa	ry. All imp	pacts and disturbances w	ill be
	Wetland Permit: Surface water and gwetland buffer impact for the propose be taken to protect the wetland from State regulations.	d rou	te. If temporary wetlan	d buffer	impact is	not avoidable, the prope	er steps will
	Soil Erosion Permit: Soil erosion and State regulations. Silt fence, inlet filte project.						
	Archaeological, historical or cultural Describe the anticipated impact of to project, and responses to these effort	he pr	•		-		em of the
ŀ	The immediate area surrounding the poall fields and play-structures. The Citer that certain portions of the park may be	y will s	send notifications out t	o the co	mmunity	regarding the construction	the on-site on schedule
2b. l	s property acquisition necessary?	No					
(	Select all that apply and describe I	elow	.)				
[	Donation	] '	Willing Seller		Apprai	sal Completed	
	Purchase Option	]	Purchase Agreement				
	Please describe:						
	low did you facilitate stakeholder over the stakeholder over the stakeholders were invloved?	engag	ement in the develor	ment o	of this pro	oject concept and	
	As previously mentioned this portion of	of prop	oosed pathway extensi	on is pa	irt of a ma	ajor corridor development	. When

3b. Describe the stakeholder input you received. How did this input help shape this project concept?

to provide upcoming project updates from the planning stages through the construction of these projects.

developing the Non-Motorized path plan the City of Novi community was involved and provided input throughout the process. City Staff actively manages community input and maintains contact with project updates through their website



Date: 04/11/2016

Page: 2 of 2

#### Application Details - TA 2016037.01, Novi, ITC Community Sports Park Pathway Extension, Open

This project is part of the City of Novi Non-Motorized Master Plan, as adopted by the City Council in February 2011. Public input was received through a web-based survey, two-public workshops, and at the annual homeowner's association leadership meeting.

The walkable Novi Committee develops the City's Pathway and Sidewalk Prioritization Analysis Process. The Prioritization report is published annually and acts as a working documents for the City's capital improvement plan that first began in November of 2006. This document was the result of collaboration from public input, City knowledge, and various public reviews; most recently updated October 2015.

4. If this project is identified in an adopted community, county, and/or region-wide plan, please describe (such as master plan, comprehensive plan, trail plan, downtown development plan, etc.):

This project is identified as a priority for major corridor development within the City of Novi's Non-Motorized Master Plan as adopted by the City Council in February 2011. and has been included with this application. The memorandum from the Non-Motorized Master Plan Four Year Implementation Status (Completed in March, 2015) has also been included with this application. The memorandum includes information on the proposed ITC pathway extension and other routes that are proposed to connect with the proposed section.

5. Has your community adopted a Complete Streets policy?

`	,		
١,	,	Ω	c

a. What type of document is your policy? (Select all that apply.)							
X	Policy		Ordinance	X	Capital Improvement Program		
X	Resolution	X	Master Plan		Other		

#### b. How does this project support this policy?

The City's complete streets policy recognizes that streets serve multiple purposes and should be designed as such to balance the needs of all transportation users. The City's policy incorporates safe and convenient walking and bicycling facilities by improving conditions for these transportation alternatives.

Recent projects that directly add value to the addition of this proposed pathway extension include the addition of a bike lane along the South side of 8-mile Road, completing a cross walk just east of the ITC Community Sports Park 8-mile entrance for safe crossing, and the planned summer 2016 construction of a pathway portion that runs along the north of ITC Community Sports Park (named the Maybury-ITC Connector).

c. Describe what investment your community has made and/or activities you conducted to support your complete Streets policy.

The City of Novi has adopted a non-motorized master plan and provides an annual update on recommendations that have been implemented from the plan. Additionally, the City has revised ordinances to encourage non-motorized transportation as part of the private development site plan review process. The City has also implemented a policy of adding on-road and off-road non-motorized facilities are part of the project. For example, Eight Mile Road was recently reconstructed with paved shoulders at the City's expense to accommodate on-street bicyclists.



Date: 04/11/2016

Page: 1 of 1

Application Details - TA 2016037.01, Novi, ITC Community Sports Park Pathway Extension, Open

#### Maintenance

1. What agency is responsible for operation and maintenance of the completed project and what source of funds will be used?

The City of Novi will own and maintain this and future sections of the ITC Trail within the City limits. Novi currently has over 200 miles of pathways and sidewalks that it maintains. General funds and Park fund are used for maintenance of existing infrastructure within City owned parks.

2. Describe anticipated maintenance needs by task. (Indicate frequency of maintenance and estimated annual cost.)

The City of Novi uses an asset management approach for maintaining it's infrastructure and develops annual budgets which include needed repair, rehabilitation and reconstruction of pathways, sidewalks, and roadways. The annual pavement management budget varies by year and not all facilities require attention every year.

Additional funds are allocated to construct new sidewalks and pathways with priority given to completing pathway gaps in the existing non-motorized network, in accordance with the Non-motorized Master Plan.

For this portion of the ITC Trail, it is anticipated that overband crack sealing will be done (by City maintenance crews or as part of a city-wide crack sealing contract) every four to six years. This preventative maintenance measure has proven to be cost effective in keeping good pavements in good condition and extending the design life of pavements.

An asphalt overlay of the existing trail will likely be needed after about fifteen years and complete reconstruction will likely be needed in twenty five years.

Estimated annual cost of maintenance tasks is: \$XXXX



# **Application Summary**

**Date:** 4/11/16

Page: 1 of 1

Grant Number: 2016037

Grant Type:

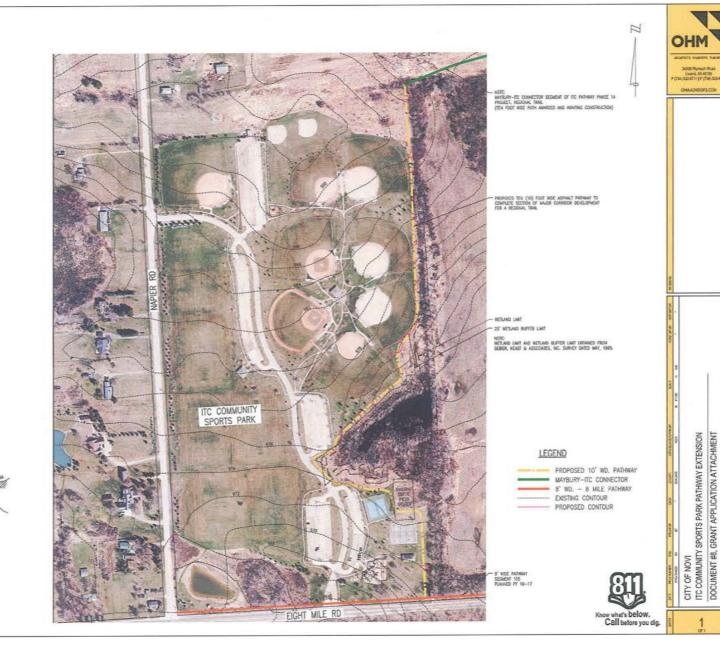
TΑ

# Description

Section	Applicant	Project Name	MPO	Let Date
01	Novi	ITC Community Sports Park Pathway Extension	Southeast Michigan Council of Governments	03/01/2017

# Budget

Match								
Section	Grant Funds	Match Amount	Percentage	Total	Match Source			
01	\$267,190.00	\$114,510.00	30.00%	\$381,700.00	City of Novi - \$114,510.00			
Total:	\$267,190.00	\$114,510.00	30.00%	\$381,700.00				



PATHERY, HAA, 3.5" 1.5" HAA, 5ET OVER 2" HAA, 3C ACCRECATE BASE, 21MA LINESTONE, 6" PLACE J' TOPSOIL, SEED AND WALCH-CECCRIO RENFORCEMENT -TYPICAL PATHWAY CROSS-SECTION

NOTE
DESI-DRO RENFORCHENT PLACED AT SUBGRICE AND
GLASS PAVE RENFORCHENT BETWEEN ARPHAT LIFTS SHALL
BE IMPLIMENTED AT THE ENGINEERS DISCRETION LIPON
MESTIGATION OF THE ENSITING SOIL PROPERTIES.