cityofnovi.org

CITY of NOVI CITY COUNCIL

Agenda Item M May 9, 2016

Approval of the First Amendment to the Storm Drainage Facility Maintenance SUBJECT: Easement Agreement with Novi Real Estate, LLC for the Wellbridge of Novi (f/k/a Medilodge) Additional Parking project located at 48300 11 Mile Road on the north side of Eleven Mile Road, west of Beck Road (parcel 22-17-400-002).

SUBMITTING DEPARTMENT: Department of Public Services, Engineering Division

CITY MANAGER APPROVAL:

BACKGROUND INFORMATION:

The owner for the Wellbridge of Novi (f/k/a Medilodge) site, Novi Real Estate, LLC, requests approval of the First Amendment to the Storm Drainage Facility Maintenance Easement Agreement for the parking lot expansion project, located at 48300 11 Mile Road on the north side of Eleven Mile Road, west of Beck Road (parcel 22-17-400-0002).

The Storm Drainage Facility Maintenance Easement Agreement is a requirement of the Storm Water Management Ordinance and details the responsibilities of the property owner to properly maintain their privately owned on-site storm water system. The agreement also contains a provision that permits the City to perform maintenance on the privately owned on-site storm water system should the property owner fail to do so at the expense of the property owner.

In this particular case, a Storm Drainage Facility Maintenance Easement Agreement for the site was recorded pursuant to the development of Medilodge of Novi. Recently, the property owner expanded the storm detention pond to accommodate the increased impervious parking area. The amendment modifies the storm water maintenance easement description. The terms of the original Storm Drainage Facility Maintenance Easement Agreement remain unchanged.

The enclosed amendment to the agreement has been favorably reviewed by City Staff and the City Attorney (Beth Saarela's letter, dated April 11, 2016, attached) and is recommended for approval.

RECOMMENDED ACTION: Approval of the First Amendment to the Storm Drainage Facility Maintenance Easement Agreement with Novi Real Estate, LLC, for the Wellbridge of Novi (f/k/a Medilodge) Parking Lot Expansion project located at 48300 11 Mile Road on the north side of Eleven Mile Road, west of Beck Road (parcel 22-17-400-002).

	1	2	Y	N
Mayor Gatt				
Mayor Pro Tem Staudt				
Council Member Burke				
Council Member Casey				

	1	2	Y	N
Council Member Markham				
Council Member Mutch				
Council Member Wrobel				



Amended By: Date:

MAP INTERPRETATION NOTICE



City of Novi

26300 Lee BeGole Drive Novi, MI 48375

		F	eet	
)	145	290	580	870
		inch = 7	700 feet	





JOHNSON ROSATI SCHULTZ JOPPICH PC

27555 Executive Drive Suite 250 ~ Farmington Hills, Michigan 48331 Phone: 248.489.4100 | Fax: 248.489.1726

Elizabeth Kudla Saarela esaarela@jrsjlaw.com

www.johnsonrosati.com

April 11, 2016

Rob Hayes, Public Services Director City of Novi, Department of Public Services Field Services Complex 26300 Lee BeGole Drive Novi, MI 48375

Re: Medilodge SP10-05D

First Amendment to Storm Drainage Facility Maintenance Easement

Agreement

Dear Mr. Hayes:

We have received and reviewed, and enclosed please find, the First Amendment to Storm Drainage Facility Maintenance Easement Agreement for storm water drainage and detention facilities serving the Medilodge Development. The First Amendment modifies the Storm Water Maintenance Easement Description for the site to include the expanded parking area. The remaining terms of the original Storm Drainage Facility Maintenance Easement Agreement, recorded at Liber 46829, Page 127, Oakland County Records, will remain unchanged. Subject to review and approval of the attached by the City's Consulting Engineer, the Agreement appears to be in order and may be placed on an upcoming City Council Agenda for approval. Once approved and executed by the City, the Agreement should be recorded with Oakland County Records by the City Clerk's Office.

Please feel free to contact me with any questions or concerns in regard to this matter.

Very truly yours,

ELIZABETH K. SAARELA

EKS

Enclosures

cc: Maryanne Cornelius, Clerk (w/Original Enclosures)

Rob Hayes, Public Services Director April 11, 2016 Page 2

Charles Boulard, Community Development Director (w/Enclosures)
Barb McBeth, City Planner (w/Enclosures)
Sheila Weber, Treasurer's Office (w/Enclosures)
Kristin Pace, Treasurer's Office (w/Enclosures)
Theresa Bridges, Construction Engineer (w/Enclosures)
Aaron Staup, Construction Engineering Coordinator (w/Enclosures)
Sarah Marchioni, Building Permit Coordinator (w/Enclosures)
Sue Troutman, City Clerk's Office (w/Enclosures)
Brittany Allen, Spalding DeDecker (w/Enclosures)
Matt Brown, JW Design (w/Enclosures)
Thomas R. Schultz, Esquire (w/Enclosures)

FIRST AMENDMENT TO STORM DRAINAGE FACILITY MAINTENANCE EASEMENT AGREEMENT

THIS FIRST AMENDMENT TO STORM DRAINAGE FACILITY AND MAINTENANCE EASEMENT AGREEMENT (this "Amendment") is made this ____ day of _____, 2015, by and between Novi Real Estate, LLC, a Michigan limited liability company, whose address is 10503 Citation Drive, P.O. Box 2215, Brighton, Michigan 48116 (hereinafter referred to as "Owner"), and the City of Novi, its successors, assigns, or transferees, whose address is 45175 W. Ten Mile Road, Novi, MI 48375 (hereinafter referred to as the "City").

RECITALS:

- A. Owner is the owner and developer of a certain parcel of land situated in Section 17 of the City of Novi, Oakland County, Michigan, as described on the attached Exhibit A (the "Property").
- B. Owner and the City are parties to that certain Storm Drainage Facility Maintenance Agreement, dated February 3, 2014 (the "Agreement"), and recorded March 3, 2014, in Liber 46829, Page 127, Oakland County Records, with respect to the preservation and maintenance of certain storm drainage, detention and/or retention facilities located on the Property.
 - C. Owner and the City now desire to amend the Agreement, as set forth herein.

NOW THEREFORE, for good and valuable consideration, the receipt and sufficiency of which are hereby acknowledged, Owner and the City agree as follows:

- 1. Exhibit C attached to the Agreement is hereby deleted in its entirety and replaced with Exhibit C attached hereto.
- 2. Exhibit D attached to the Agreement is hereby deleted in its entirety and replaced with Exhibit D attached hereto.
- 3. This Amendment shall be binding upon and inure to the benefit of Owner, the City and their respective successors, assigns and transferees.

4. Except as expressly amended by this Amendment, the Agreement remain in full force and effect.

IN WITNESS WHEREOF, Owner and the City have executed this Amendment as of the day and year first set forth above.

(Remainder of page left blank intentionally)

OWNER:

NOVI REAL ESTATE, LLC, a Michigan

limited liability company

	By: Frank M. Wronski, President
STATE OF MICHIGAN))ss. COUNTY OF OAKLAND)	
capacity as President of Novi Real Estate, LLC,	ne, personally appeared Frank M. Wronski, in his a Michigan limited liability company, who states ee will, duly authorized on behalf of Novi Rea
LYNNEA C. KOERBER NOTARY PUBLIC, STATE OF MI COUNTY OF MACOMB MY COMMISSION EXPIRES NOV 19, 2019 COUNTY OF OCELAND	Hymno C, Koerler Notary Public County, Michigan My Commission Expires: Acting in County

CITY:

CITY OF NOVI, a Michigan municipal corporation Ву:_____ Bob Gatt, Mayor Maryanne Cornelius, Clerk STATE OF MICHIGAN) ss. COUNTY OF OAKLAND) On this day of , 2015, before me appeared Bob Gatt, Mayor, and Maryanne Cornelius, Clerk, who stated that they have signed this document of their own free will on behalf of the City of Novi in their respective official capacities. Notary Public County, Michigan My Commission Expires: Acting in County Drafted by: Alan J. Schwartz, Esq. 25800 Northwestern Highway Suite 500 Southfield, MI 48075 And when recorded return to: Maryanne Cornelius, City Clerk City of Novi

(Owner signature page to First Amendment To Storm Drainage Facility And Maintenance Easement Agreement)

45175 W. Ten Mile Novi, MI 48375

EXHIBIT A

LEGAL DESCRIPTION OF THE PROPERTY

Real property situated in the City of Novi, Oakland County, Michigan, described as follows:

The West 1/2 of the Southwest 1/4 of the Southeast 1/4 of Section 17, Town 1 North, Range 8 East.

Commonly known as: 48300 Eleven Mile Road Novi, Michigan 48374

Tax Identification Number: 50-22-17-400-002

EXHIBIT A

LEGAL DESCRIPTION:

The West $\frac{1}{2}$ of the Southwest $\frac{1}{4}$ of the Southeast $\frac{1}{4}$ of Section 17, Town 1 North Range 8 East, City of Novi, County of Oakland, State of Michigan. DESCRIPTION OF PARCEL AS SURVEYED:

Part of the West $\frac{1}{2}$ of the Southwest $\frac{1}{4}$ of the Southeast $\frac{1}{4}$ of Section 17, T1N-R8E, City of Novi, Oakland County Michigan, more particularly described as follows: Beginning at the South $\frac{1}{4}$ Corner of said Section 17; thence along the North-South $\frac{1}{4}$ line of said Section 17, N 02'21'26" W, 1317.63 feet; thence along the North line of the West $\frac{1}{2}$ of the Southwest $\frac{1}{4}$ of said Section 17, S02'05'30" E, 1318.04 feet; thence along the South line of said Section 17 and the centerline of Eleven Mile Road, (66 foot wide Right of Way), S 87'24'47" W, 659.93 feet to the POINT OF BEGINNING. Together with a Reciprocal Sanitary Sewer line Easement Agreement as recorded in Liber 42489, Pages 776-782 of the Oakland County Records.

Tax Identification No. 50-22-17-400-002

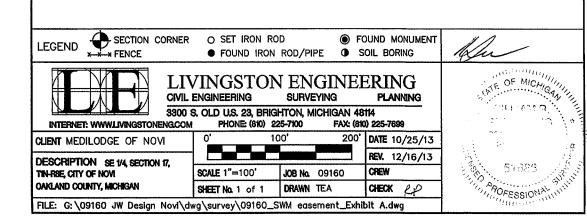


EXHIBIT B

(1 OF 2)

	Components	<u> </u>				ТТ			
	Streets	Storm Sewer System	Catch Basin Sumps	Catch Basin Inlet Casings	Ditches & Swales	Outflow Control Structures	Rip -Rap	Filtration Basins	
Tasks									Schedule
Inspect for sediment accumulation		X	Х		Χ	X		x	Annually
Removal of sediment accumulation		Х	Х		Х	Х		Х	Every 2 years as needed
Inspection of floatables & debris				x	Χ	X		Х	Annually
Cleaning of floatables and debris			•	Х	X	X		Х	Annually
Inspection for erosion					Х	X		Х	Annually
Re-establish permanent vegetation on eroded slopes					Х			Х	As needed
Replacement of stone						X			Every 3-5 years as needed
Clean Streets	X								Semi-annually
Mowing					Х			Х	0-2 times/year
Inspect storm water system components during wet weather and compare to as-built plans		×	X		x	×	X	x	Annually
Make adjustment or replacements as determined by annual wet weather inspection.		x	х		х	х	Х	х	As Needed

^{***} Note: The Owner and/or Association shall maintain a log of all inspection and maintenance activities and make the log available to City personnel as needed.

EXHIBIT B

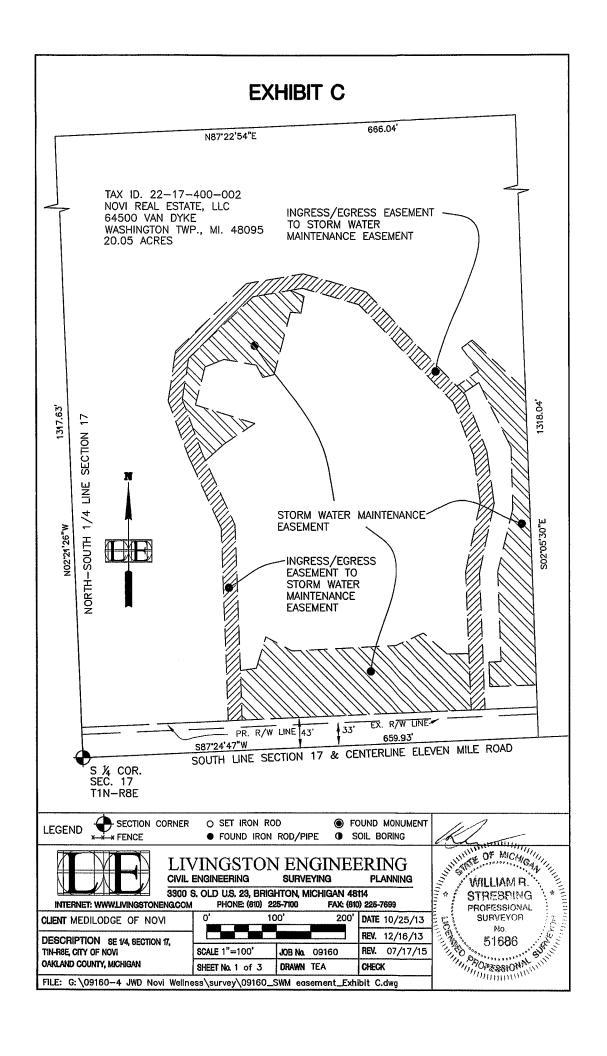
(2 OF 2)

Item	Budget Amount		
Annual Inspect for sediment accumulation	\$150.00		
Removal of sediment accumulation every 2 years as needed	\$750.00		
Inspection of floatables & debris annually & after major storms	\$150.00		
Removal of floatables and debris annually & after major storms	\$200.00		
Inspect system for erosion annually & after major storms	\$150.00		
Re-establish permanent vegetation on eroded slopes as needed	\$250.00		
Replacement of stone	\$200.00		
Mowing 0-2 times per year	\$300.00		
Inspect structural elements during wet weather and compare to as-built plan every 2 years	\$250.00		
Make structural adjustments or replacements as determined by inspection, as needed	\$500.00		
Have professional engineer carry out emergency inspections upon identification of severe problems.	\$400.00		
Total Annual Budget	\$3,300.00		

EXHIBIT C

INGRESS/EGRESS EASEMENT AREA

See attached.



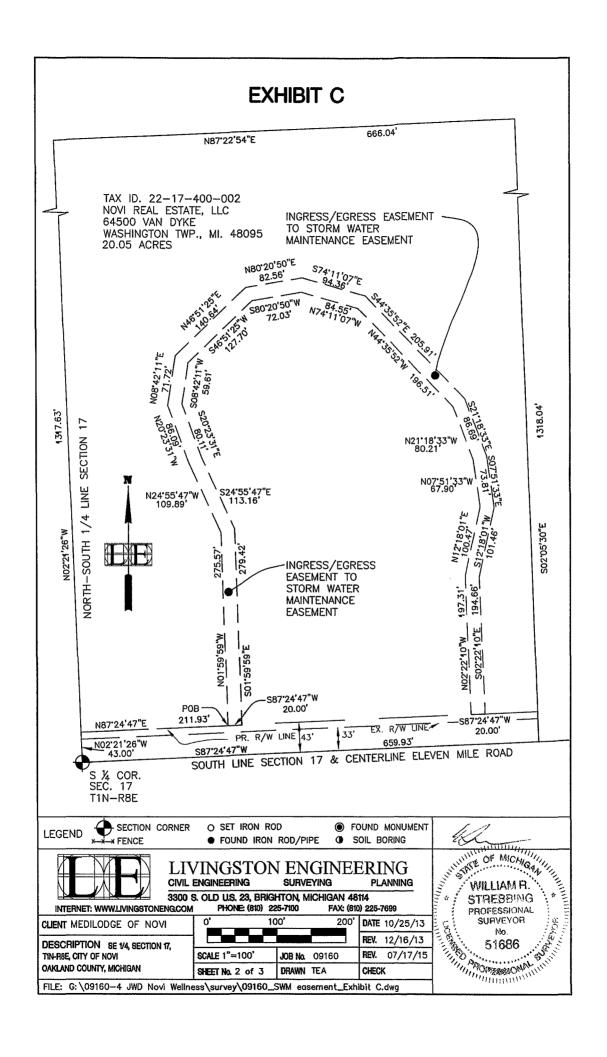


EXHIBIT C

20 FOOT WIDE INGRESS-EGRESS EASEMENT DESCRIPTION:

Part of the West 1/2 of the Southwest 1/4 of the Southeast 1/4 of Section 17, T1N-R8E, City of Novi, Oakland County, Michigan, more particularly described as follows: Commencing at the South 1/4 corner of said Section 17; thence along the North-South 1/4 line of said Section 17, N 02°21'26" W, 43.00 feet to a point on the proposed 43 foot half right-of-way line of Eleven Mile Road, thence along said right-of-way line N 87°24'47" E, 211.93 feet to the POINT OF BEGINNING of a 20 foot wide Ingress-Egress Easement to be described; thence N 01°59'59" W, 275.57 feet; thence N 24°55'47" W, 109.89 feet; thence N 20°23'31" W, 86.09 feet; thence N 08°42'11" E, 71.72 feet; thence N 46°51'25" E, 140.64 feet; thence N 80°20'50" E, 82.56 feet; thence S 74°11'07" E, 94.36 feet; thence S 44°35'52" E, 205.91 feet; thence S 21°18'33" E, 86.69 feet; thence S 07°51'33" E, 73.81 feet; thence S 12°18'01" W, 101.46 feet; thence S 02°22'10" E, 194.66 to a point on the proposed 43 foot half right-of-way line of Eleven Mile Road; thence along said right-of-way line the following course: S 87°24'47" W, 20.00 feet; thence N 02°22'10" W, 197.31 feet; thence N 12°18'01" E, 100.47 feet; thence N 07°51'33" W, 67.90 feet; thence N 21°18'33" W, 80.21 feet; thence N 44°35'52" W, 196.51 feet; thence N 74°11'07" W, 84.55 feet; thence S 80°20'50" W, 72.03 feet; thence S 46°51'25" W, 127.70 feet; thence S 08°42'11" W, 59.61 feet; thence S 20°23'31" E, 80.11 feet; thence S 24°55'47" E, 113.16 feet; thence S 01°59'59" E, 279.42 feet; thence S 87°24'47" W, 20.00 feet to the POINT OF BEGINNING.

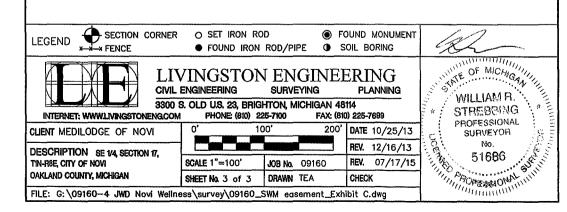


EXHIBIT D

DETENTION/SEDIMENTATION BASIN EASEMENT AREA

See attached.

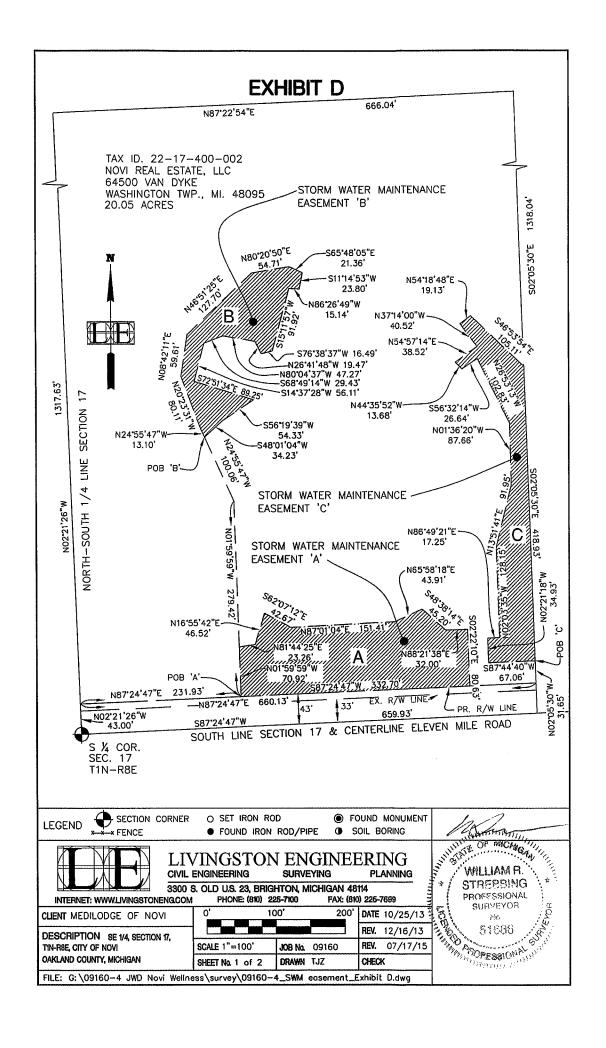


EXHIBIT D

STORM WATER MAINTENANCE EASEMENT 'A' DESCRIPTION:

Part of the West ½ of the Southwest ¼ of the Southeast ¼ of Section 17, T1N-R8E, City of Novi, Oakland County, Michigan, more particularly described as follows: Commencing at the South ¼ corner of said Section 17; thence along the North-South ¼ line of said Section 17, N 02°21'26" W, 43.00 feet to a point on the proposed 43 foot half right-of-way line of Eleven Mile Road; thence along said right-of-way line N 87°24'47" E, 231.93 feet to the POINT OF BEGINNING of Storm Water Maintenance Easement 'A' to be described; thence N 01°59'59" W, 70.92 feet; thence N 81°44'25" E, 23.26 feet; thence N 16°55'42" E, 46.52 feet; thence S 62°07'12" E, 42.67 feet; thence N 87°01'04" E, 151.41 feet; thence N 65°58'18" E, 43.91 feet; thence S 48°38'14" E, 45.20 feet; thence N 88°21'38" E, 32.00 feet; thence S 02°22'10" E, 80.63 feet to a point on the proposed 43 foot half right-of-way line of Eleven Mile Road; thence along said proposed right-of-way line S 87°24'47" W, 332.70 feet to the POINT OF BEGINNING.

STORM WATER MAINTENANCE EASEMENT 'B' DESCRIPTION:

Part of the West ½ of the Southwest ¼ of the Southeast ¼ of Section 17, T1N-R8E, City of Novi, Oakland County, Michigan, more particularly described as follows: Commencing at the South ¼ corner of said Section 17; thence along the North-South ¼ line of said Section 17, N 02°21'26" W, 43.00 feet to a point on the proposed 43 foot half right-of-way line of Eleven Mile Road; thence along said right-of-way line N 87°24'47" E, 231.93 feet; thence N 01°59'59" W, 279.42 feet; thence N 24°55'47" W, 100.06 feet to the POINT OF BEGINNING of Storm Water Maintenance Easement 'B' to be described; thence N 24°55'47" W, 13.10 feet; thence N 20°23'31" W, 80.11 feet; thence N 08°42'11" E, 59.61 feet; thence N 46°51'25" E, 127.70 feet; thence N 80°20'50" E, 54.71 feet; thence S65°48'05"E, 21.36 feet; thence S11°14'53"W, 23.80 feet; thence N86°26'49"W, 15.14 feet; thence S15°11'57"W, 91.92 feet; thence S76°38'37"W, 16.49 feet; thence N26°41'48"W, 19.47 feet; thence N 80°04'37" W, 47.27 feet; thence S 68°49'14" W, 29.43 feet; thence S 14°37'28" W, 56.11 feet; thence S 72°51'34" E, 89.25 feet; thence S 56°19'39" W, 54.33 feet; thence S 48°01'04" W, 34.23 feet to the POINT OF BEGINNING.

STORM WATER MAINTENANCE EASEMENT 'C' DESCRIPTION:

Part of the West ½ of the Southwest ¼ of the Southeast ¼ of Section 17, T1N-R8E, City of Novi, Oakland County, Michigan, more particularly described as follows: Commencing at the South ¼ corner of said Section 17; thence along the North-South ¼ line of said Section 17, N 02°21'26" W, 43.00 feet to a point on the proposed 43 foot half right-of-way line of Eleven Mile Road; thence along said right-of-way line N 87°24'47" E, 660.13 feet; thence N 02°05'30" W, 31.65 feet to the POINT OF BEGINNING of Storm Water Maintenance Easement 'C' to be described; thence S 87°44'40" W, 67.06 feet; thence N 02°21'18" W, 34.93 feet; thence N 86°49'21" E, 17.25 feet; thence N 02°03'35" W, 128.15 feet; thence N 13°51'41" E, 91.95 feet; thence N 01°36'20" W, 87.66 feet; thence N 26°53'13" W, 102.83 feet; thence S 56°32'14" W, 26.64 feet; thence N 44°35'52" W, 13.68 feet thence N 54°57'14" E, 38.52 feet; thence N 37°14'00" W, 40.52 feet; thence N 54°18'48" E, 19.13 feet; thence S 46°53'54" E, 105.11 feet; thence S 02°05'30" E, 418.93 feet to the POINT OF BEGINNING.

