

ZONING BOARD OF APPEALS

CITY OF NOVI

Community Development Department (248) 347-0415

Case No. PZ14-0063 Providence Hospital Campus and Kidney Centers of Michigan

Location: 47601 Grand River Ave.

Zoning District: OSC, Office Service Commercial

The applicant is requesting variances from the CITY OF NOVI, CODE OF ORDINANCES, a dimensional/non-use variance from the requirement of Section 2517 of the Zoning ordinance that a lot or parcel to front on a public street unless specifically provided by ordinance, for all parcels, whether existing or to be established in the future as approved by the City, remaining to be developed adjacent to and utilizing the so-called Providence Ring Road as their primary access, as depicted on the attached drawing and currently part of Parcel 22-17-400-039. The property is located on the south of Grand River, west of Beck Road, west side Novi Road, and south of 12 Mile Road.

Ordinance Sections:

CITY OF NOVI, CODE OF ORDINANCES; Section 2517, "Frontage on a Public Street", states that no lot or parcel of land shall be used for any purpose permitted by this Ordinance unless said lot or parcel shall front directly upon a public street, unless otherwise provided for in this Ordinance..

City of Novi Staff Comments:

The applicant is requesting a dimensional/non-use variance from the requirement of Section 2517 of the Zoning ordinance that a lot or parcel to front on a public street unless specifically provided by ordinance, for all parcels, whether existing or to be established in the future as approved by the City, remaining to be developed adjacent to and utilizing the so-called Providence Ring Road as their primary access.

The Campus currently front directly on a private road "Providence Parkway", a permanent ring road establish for the use of all owners and occupants of Providence Park Campus. Previously, variances were filed by Providence Hospital and Medical Centers Inc to allow for three separate developments to front on a "private ring road" established for the use of all owners and occupants of the development, rather than a public road. These developments were: the Novi Orthopedic Center properties, LLC (ZBA 06-086), Staybridge (JW Hotels) (ZBA 06-087) and Providence Medical Office Building Development (ZBA 06-088). A public hearing was held in November of 2006 and the variances were approved. Staff is in support of this variance, as the private road serves to provide access to developments on the Providence Park Campus, and the declaration will insure that the access to the site from the public street is maintained.

• TI n	ce may be granted if a practical difficulty exists due to all of the following: here are unique circumstances or physical conditions of the property such as narrowness, shallowness, shape, water, topography or similar physical conditions and the need for the variance is not due to the applicant's personal or economic difficulty because.
	he need is not self-created
• S b	trict compliance with regulations governing area, setback, frontage, height, bulk, density or other dimensional requirements will unreasonably prevent the property owner from using the property for a permitted purpose, or will render conformity with those regulations unnecessarily burdensome because.
ju	he requested variance is the minimum variance necessary to do substantial ustice to the applicant as well as to other property owners in the district because
p n	he requested variance will not cause an adverse impact on surrounding property, property values or the use and enjoyment of the property in the neighborhood or zoning district because

Petitioner has **<u>not</u>** established a practical difficulty because:

þ								cumstoreason			. ,					
								ner is a					mic d	iffic	ulty	only
T	he nee	ed for	r the v	varia	ınce	is self-c	create	ed bec	ause I	Peti	tioner					
C	0	be ui	nnec asono	essai ably	rily bu pre	urdens event	ome peti	ot (eith becaus tioner , beca	se from	າ ເ	using	the	e pr	ope	erty	for
S		er v ntial	variar justi	ce ce	cor	sisting	of	and						_wo	uld	
Ţ		pose			ce v	ould	have	adver	se im	pac	ct on	surro	 oundir	ng I	orop	erty



45175 Ten Mile Road Novi, MI 48375 (248) 347-0415 Phone (248) 735-5600 Facsimile www.cityofnovi.org

ZONING BOARD OF APPEALS APPLICATION



APPLICATION MUST BE FILLED OUT COMPLETELY

I. PROPERTY INFORMATION (Address of subject ZBA Case)					Application Fee:				
PROJECT NAME / SUBDIVISION						a hat			
St. John Providence Park Novi ADDRESS LOT/SiUTE/SPACE #						Meeting Date:	<u> </u>		
ADDRESS 47601 Grand River Ave. (refer to attached legal description)					LOI/SIGIE/S	SFACE#	,	11/2000 2	
SIDWELL #				May be a	obtoin from A	ssessing	ZBA Case #: PZ	14-0002	
	50-22-17 - 400 - 039 Department (248) 347-0485								
CROSS ROADS	OF PROPERTY	(
IS THE PROPERTY	WITHIN A HON	MEOWNER'S A	SSOCIATION J	IURISDICTION?	REQUEST IS	FOR:			
☐ YES	¥	Ø NO			RESIDE	NTIAL 🛛 CO	OMMERCIAL 🗆 VACANT P	roperty 🗆 signage	
	חסכאו סכפוווי	T EDOL 4 NI	OTICE OF VIII	21 A TION I OD			YES 🗹 NO	· · · · · · · · · · · · · · · · · · ·	
DOES YOUR AI	mpagara dalah da kabupatan	SZAGOOMORNO OLONO OLONO	JIICE OF VIC	JEATION OR	CHAHON 1330	ובטין בי	TES BEING		
II. APPLICAT	AI IIALOKIV	IAIIUN	EMAIL AD	DRESS		Script Strongers A	CELL PHONE NO.		
A. APPLICA	.NT		1		nsionhealth.or	9	CELE PHONE NO.		
NAME						<u> </u>	TELEPHONE NO.		
John Yagerlen	er						(248) 798-8919		
ORGANIZATION/							FAX NO.		
Providence Hos	pital & Medical	Centers, Inc.	**************************************		0.50			1 zin coor	
ADDRESS 47601 Grand Riv	ver Ave			ĺ	CITY Novi		STATE Mi.	ZIP CODE 48374	
		[Z]						10011	
	Y OWNER				THE PROPER	TY OWNER	Local picovicuo		
Identify the pe					censionhealth	ora	CELL PHONE NO.		
NAME	sci property.	•	jonnaya	genenologas	CONSIONNICABL	.org	TELEPHONE NO.		
John Yagerlen	er						(248) 789-8919		
ORGANIZATION/							FAX NO.		
Providence Hos	pital & Medica	l Centers, Inc	•						
ADDRESS 47601 Grand River Ave.					CITY		STATE	2IP CODE 48374	
		TION			Novi		Mi.	403/4	
III. ZONING A. ZONING	and a final family and a family and a second	IIUN							
	_		□ R-3	☐ R-4					
□ R-A	□ R-1	□ R-2			□ RM-1	☐ RM-2	□ MH		
□ 1-1	☐ I-2	□ RC	□ TC	□ TC-1	□ OTHER	OSC			
B. VARIANO	CE REQUES	STED							
INDICATE ORD	INANCE SEC	TION (S) AN	D VARIANCE	REQUESTED:					
1. Section	_{on} 2517		Variance	requested	A dimensional/no	n-use variance from	n the requirement of Section 2517 (re	fer to attachment)	
2 Section	on								
				· ·					
3. Section	on	···	. Variance	requested					
4. Section	วก		Variance	requested					
IV. FEES ANI	U DKAWNI	M@2							
A. FEES	matter De 11	atable to	1 #000 F	Tanana ve v	altant doco	□ c! =	matha mark to other Asia is the	toro	
	•	•		_ '	• •	_	mily Residential (New) \$	•	
☑ Multiple/	Commerci	al/Industria	I \$300 🗆] (With Viole	ation) \$400	Signs \$3	00 🔲 (With Violation) 🥄	\$400	
☐ House M	oves \$300		Г	Special M	eetings (At a	discretion of	Board) \$600		
B. DRAWING	-	OPY & 1 DIG		Y SUBMITTED			, ,		
Dimension						ng & propos	ed distance to adjacer	nt property lines	
 Site/Plot Plot 	an				• Loca	ation of existi	ng & proposed signs, if		
						plans & ele			
	• Existing or proposed buildings or addition on the property • Floor plans & elevations • Number & location of all on-site parking, if applicable • Any other information relevant to the Variance application								



ZONING BOARD OF APPEALS APPLICATION



V. VARIANCE					
A. VARIANCE (S) REQUESTED					
☑ DIMENSIONAL ☐ USE ☐ SIGN					
There is a five-(5) hold period before work/action can be taken on variance approvals.					
B. SIGN CASES (ONLY) Your signature on this application indicates that you agree to install a Mock-Up SIgn ten-(1) meeting. Failure to install a mock-up sign may result in your case not being heard by the Bound schedule ZBA meeting, or cancelled. A mock-up sign is NOT to be actual sign. Upon approximately within five-(5) days of the meeting. If the case is denied, the applicant is responsion removal of the mock-up or actual sign (if erected under violation) within five-(5) days of the	oard, postponed to the next eval, the mock-up sign must be ble for all costs involved in the				
C. ORDINANCE					
City of Novi Ordinance, Section 3107 – Miscellaneous					
No order of the Board permitting the erection of a building shall be valid for a period longe building permit for such erection or alteration is obtained within such period and such erection proceeds to completion in accordance with the terms of such permit.					
No order of the Board permitting a use of a building or premises shall be valid for a period longer than one-hundred and eighty-(180) days unless such use is establish within such a period; provided, however, where such use permitted is dependent upon the erection or alteration or a building such order shall continue in force and effect if a building permit for such erection or alteration is obtained within one-(1) year and such erection or alteration is started and proceeds to completion in accordance with the terms of such permit.					
D. APPEAL THE DETERMINATION OF THE BUILDING OFFICIAL					
PLEASE TAKE NOTICE:					
The undersigned hereby appeals the determination of the Building Official / Inspector or C CONSTRUCT NEW HOME/BUILDING ADDITION TO EXISTING HOME/BUILDING SIG ACCESSORY BUILDING USE OTHER					
VI. APPLICANT & PROPERTY SIGNATURES					
A. APPLICANT					
Much Yeyhlen Applicant Signature	1-8- 015				
Applicant Signature	Dale				
B. PROPERTY OWNER If the applicant is not the owner, the property owner must read and sign below: The undersigned affirms and acknowledges that he, she or they are the owner(s) of the property owner must read and sign below: The undersigned affirms and acknowledges that he, she or they are the owner(s) of the property owner must read and sign below: The undersigned affirms and acknowledges that he, she or they are the owner(s) of the property owner must read and sign below:					
Property Owner Signature	7 - 8 - 3 - 015 - Date				
	DGIO				
VII. FOR OFFICIAL USE ONLY					
DECISION ON APPEAL: GRANTED DENIED The Building Inspector is hereby directed to issue a permit to the Applicant upon the follow	ring and conditions:				
Chairperson, Zoning Board of Appeals	Date				

PROVIDENCE HOSPITAL AND MEDICAL CENTERS, INC. & GSJV-Novi II, LLC Sidwell #5022-17-400-039 Novi Zoning Board of Appeals Application



Variance Requested

1. <u>Background.</u> The Subject Property is a 176 acre parcel of land zoned OSC (refer to attached legal description) that comprises the entire St. John Providence Park Development (the "Parent Parcel"). The requested variance would apply to all the parcels that rely upon access from Providence Parkway as illustrated on the color coded drawing attached herewith.

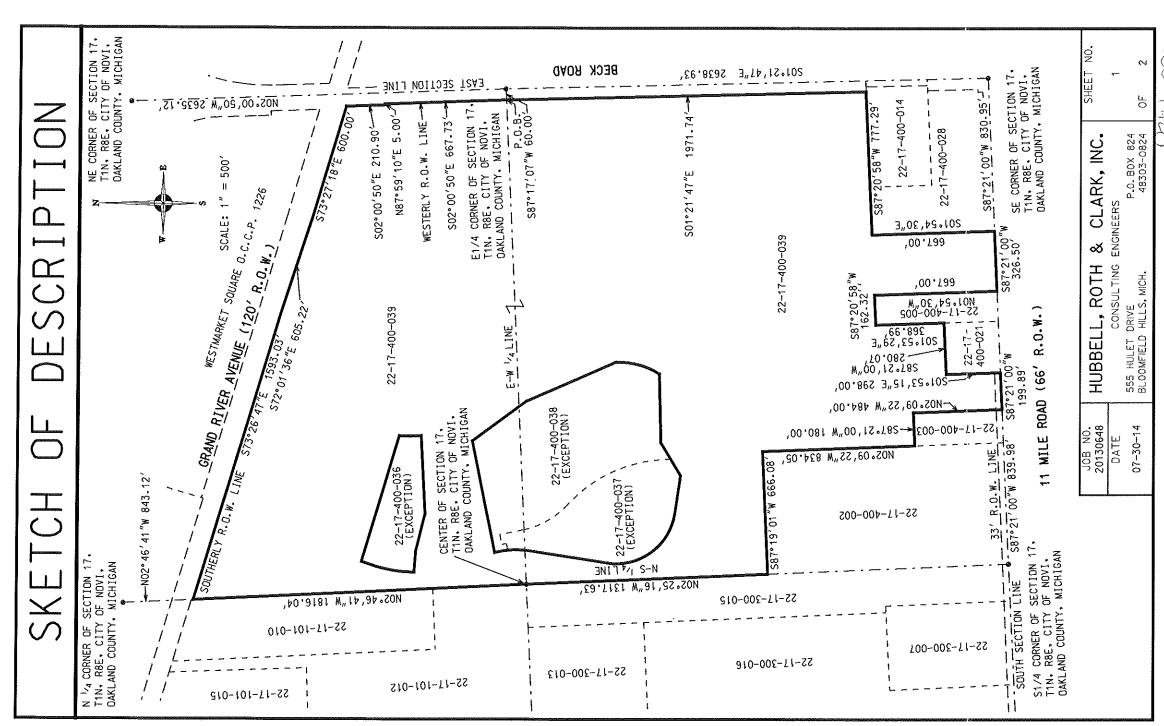
Separately, the owner of the Parent Parcel, Providence Hospital and Medical Centers, Inc., a Michigan nonprofit corporation ("Providence"), will file an Application for Land Division with the Novi Assessor's office requesting that the proposed Kidney Centers of Michigan, LLC/ Total Renal Care, Inc project be designated as a separate parcel of land with its own Sidwell number. GSJV-Novi II, LLC (GSJV) is the tenant of the Subject Property pursuant to a long-term Ground Lease executed by the parties. Providence intends to continue to own the Subject Property after the land division is administered.

2. <u>Variance Requested</u>. A dimensional/non-use variance from the requirement of Section 2517 of the Zoning ordinance that a lot or parcel to front a public street unless specifically provided by ordinance, for all parcels, whether existing or to be established in the future as approved by the City, remaining to be developed adjacent to and utilizing the so-called Providence Ring Road as their primary access, as depicted on the attached drawing and currently part of Parcel 22-17-400-039.

Sec 2517. Frontage on a Public Street.

No lot or parcel shall be used for any purpose permitted by this Ordinance unless said lot or parcel shall front directly upon a public street, unless otherwise provided for in this Ordinance.

The Subject Properties do not currently front directly on a public road. However, the Subject Properties do front directly on "Providence Parkway", a permanent ring road established for the use of all owners and occupants of the St. John Providence Park Development. Providence Parkway will provide all the properties within the Parent Parcel, with access to all public roads in the vicinity of the St. John Providence Park Development. Providence Parkway was engineered and designed in accordance with Novi's engineering and design standards as well as standards established by the American Association of Highway and Transportation Officials ("AASHTO"). Providence Parkway will meet all applicable standards and specifications for public roads in Novi. A survey and legal description for Providence Parkway is attached hereto. Providence Parkway was established pursuant to a Declaration recorded with the Oakland County Register of Deeds on October 12, 2006.





DESCRIPTION OF PROPERTY (22-17-400-039)

seconds West 28007 feet, thereo South 01 degrees 53 minutes 15 seconds East 298.00 feet to the South line of said Section 17 and contribute of Elsenot Mer 180, 95 feet along said contribute of Elsenot Mile Rodd (33 for right (of way); thenes South 87 degrees 21 minutes 00 seconds West 180,00 feet; thene North 02 degrees 69 minutes 22 seconds West 834.05 feet; thene South 87 degrees 19 minutes 01 seconds West 180,00 feet; thene North 02 degrees 69 minutes 22 seconds West 834.05 feet; thene South 87 degrees 21 minutes 60 seconds West 1816.05 feet along said North-South 18 into 64 seconds West 1816.05 feet along said North-South 18 into 64 seconds West 1816.05 feet along said North-South 18 into 64 seconds West 1816.04 feet of the southerly right of Way like the North-South 18 into 64 seconds East 60 seconds West 1816.04 feet of the southerly right of way like the following three (3) courses: (1) South 73 degrees 26 minutes 47 second East 600.00 feet to the west right of way like the following three (3) south 87 degrees 97 minutes 18 seconds West 1816.05 feet along said west right of way like the following three (3) south 87 degrees 95 minutes 10 seconds East 5.00 feet and (3) South 02 degrees 60 minutes 51 seconds East 5.00 feet and (3) South 02 degrees 60 minutes 51 seconds East 5.00 feet and (3) South 02 degrees 60 minutes 51 seconds East 5.00 feet and (3) South 62 segrees 60 minutes 51 seconds East 5.00 feet and (3) South 62 segrees 60 minutes 50 seconds East 1.00 feet (2) seconds East 5.00 feet and (3) South 62 segrees 60 minutes 51 seconds East 5.00 feet and (3) South 62 segrees 60 minutes 51 seconds East 5.00 feet and North 63 degrees 52 minutes 51 seconds East 5.00 feet and North 64 segrees 52 minutes 51 seconds East 5.00 feet and North 64 segrees 52 minutes 51 seconds East 5.00 feet and North 64 segrees 52 minutes 51 seconds East 5.00 feet and North 64 segrees 52 minutes 51 seconds East 5.00 feet and North 64 segrees 54 minutes 52 seconds East 5.00 feet and North 64 segrees 54 minutes 52 seconds East 5.00 Part of the Northeast ¼ and Southeast ¼ of Section 17, Town 1 North, Range 8 East, City of Novi, Oakland County, Michigan, described as: Commencing at the East ¼ corner of said Section 17; thence South 87 degrees 17 minutes 07 seconds West 60.00 feet along the East-West ¼ line to the west right of way line of Beck Road (variable right of way) and the POINT OF BEGINNING; thence South 01 degrees 21 minutes 47 seconds East 1,971.74 feet along said right of way line; thence South 87 degrees 20 minutes 58 seconds West 777.29 feet; thence South 01 degrees 54 minutes 30 seconds East 667.00 feet to the South line of said Section 17 and centerline of Eleven Mile Road (33 foot right of way); thence South 87 degrees 21 minutes 50 seconds West 162.32 feet; thence South 01 degrees 54 minutes 29 seconds East 368.99 feet; thence South 87 degrees 21 minutes 58 seconds West 162.32 feet; thence South 01 degrees 53 minutes 15 seconds East 298.00 feet to the South line of said Section 17 and seconds West 280.07 feet; thence South 01 degrees 53 minutes 15 seconds East 298.00 feet to the South line of said Section 17 and seconds, and a chord bearing North 07 degrees 36 minutes 29 seconds West 25.25 feet; thence North 78 degrees 20 minutes 12 seconds, and a chord bearing North 07 degrees 36 minutes 29 seconds East 129.26 feet; thence North 78 degrees 20 minutes 12 seconds East 54.39 feet; thence South 11 degrees 39 minutes 08 seconds, and a chord bearing South 11 degrees 39 minutes 08 seconds, and a chord bearing South 11 degrees 17 minutes 21 seconds East 5.09 feet to the POINT OF BEGINNING. Except Beginning at a point distant South 87 degrees 17 minutes 07 seconds West 1725.19 feet along the East-West ½ line from the East ¼ corner of said Section 17 to the POINT OF BEGINNING; thence South 36 degrees 19 minutes 21 seconds East 50.59 feet, thence South 23 degrees 36 minutes 08 seconds west 572.84 feet, said curve having a radius of 409.50 feet, a central angle of 34 degrees 54 minutes 08 seconds West 572.84 feet, thence South 58 degrees 58 minutes 03 seconds West 245.61 feet; thence along a curve to the right 630.07 feet, said curve having a radius of 753.00 feet, a central angle of 47 degrees 56 minutes 35 seconds, and a chord bearing North 29 degrees 58 minutes 37 seconds West 129.26 feet; thence along a curve to the right 281.07 feet, said curve having a radius of 266.61 feet; thence North 11 degrees 99 minutes 37 seconds, west 129.26 feet; thence North 11 degrees 99 minutes 80 seconds West 129.26 feet; thence South 78 degrees 20 minutes 12 seconds West 129.26 feet; thence South 78 degrees 20 minutes 12 seconds West 129.26 feet; thence South 78 degrees 20 minutes 12 seconds West 129.26 feet; thence South 78 degrees 20 minutes 12 seconds West 129.26 feet; thence South 78 degrees 20 minutes 12 seconds West 129.26 feet; thence South 78 degrees 20 minutes 12 seconds West 129.26 feet; thence South 78 degrees 20 minutes 12 seconds West 129.26 feet; thence South 78 degrees 20 minutes 12 seconds West 129.26 feet; thence South 78 degrees 20 minutes 12 seconds West 129.26 feet; thence South 78 degrees 20 minutes 12 seconds West 129.26 54.39 feet; thence along a curve to the right 25.25 feet, said curve having a radius of 515.00 feet, a central angle of 02 degrees 48 minutes 33 seconds, and a chord bearing South 07 degrees 36 minutes 29 seconds East 25.25 feet; thence South 78 degrees 20 minutes 12 seconds West 35.17 feet; thence along a curve to the left 71.80 feet, said curve having a radius of 480.00 feet, a central angle of 08 degrees 34 minutes 13 seconds, and a chord bearing North 10 degrees 05 minutes 21 seconds West 71.73 feet; thence North 78 degrees 20 minutes 12 seconds East 617.95 feet; thence South 36 degrees 19 minutes 21 seconds East 313.24 feet to the POINT OF BEGINNING. Said description contains 7,666,398 square feet, or 175.99 acres, more or less.

47601 GRAND RIVER AVE NOVI MI 48374-1233

beds / full baths / half baths / sq ft



22-17-400-039

Note: Please be advised the data included in Property Gateway originates from multiple local municipalities. Data, in regard to properties, may be classified and updated differently by municipalities. If you have any questions, please contact the local community where the data originated.

Owner Information

Owner(s) : PROVIDENCE HOSPITAL & ST JOHN HEALTH

Postal Address : 18000 W 9 MILE RD STE 1200 SOUTHFIELD MI 48075-4009

Location Information

Site Address : 47601 GRAND RIVER AVE NOVI MI 48374-1233

PIN : 22-17-400-039 Neighborhood Code

Municipality : City of Novi

School District : 180 NOVI COMMUNITY SCHLS

Class Code : 415 RP REFER (REF/SPLIT) (Real Property Reference Parcel)

Property Description

T1N, R8E, SEC 17 PART OF NE 1/4 & SE 1/4 BEG AT PT DIST S 87-17-07 W 60 FT FROM E 1/4 COR, TH S 01-21-47 E 1971.74 FT, TH S 87-20-58 W 777.29 FT, TH S 01-54-30 E 667 FT, TH S 87-21-00 W 326.50 FT, TH N 01-54-30 W 667 FT, TH S 87-20-58 W 162.32 FT, TH S 01-53-29 E 368.99 FT, TH S 87-21-00 W 280.07 FT, TH S 01-53-15 E 298 FT, TH S 87-21-00 W 199.89 FT, TH N 02-09-22 W 484 FT, TH S 87-21-00 W 180 FT, TH N 02-09-22 W 834.05 FT, TH S 87-19-01 W 666.08 FT, TH N 02-25-16 W 1317.63 FT, TH N 02-46-41 W 1816.04 FT, TH S 73-26-47 E 1593.03 FT, TH S 72-01-36 E 605.22 FT, TH S 73-27-18 E 600 FT, TH S 02-00-50 E 210.90 FT, TH N 87-59-10 E 5 FT, TH S 02-00-50 E 667.73 FT TO BEG EXC BEG AT PT DIST S 87-17-07 W 2688.65 FT & N 02-46-41 W 613.96 FT & N 89-25-44 E 93.26 FT FROM E 1/4 COR, TH ALG CURVE TO RIGHT, RAD 770 FT, CHORD BEARS N 09-49-50 E 240.88 FT, DIST OF 241.87 FT, TH N 18-49-46 E 54.21 FT, TH S 73-26-40 E 710.49 FT, TH ALG CURVE TO LEFT, RAD 925.89 FT, CHORD BEARS S 00-35-16 E 122.04 FT, DIST OF 122.13 FT, TH S 86-55-32 W 424.54 FT, TH N 76-07-44 W 207.70 FT, TH N 85-37-51 W 115.68 FT TO BEG, ALSO EXC BEG AT PT DIST S 87-17-07 W 2392.55 FT FROM E 1/4 COR, TH ALG CURVE TO LEFT, RAD 447 FT, CHORD BEARS S 30-00-10 E 271.62 FT, DIST OF 275.98 FT, TH ALG CURVE TO RIGHT, RAD 753 FT, CHORD BEARS S 23-43-08 E 611.85 FT, DIST OF 630.07 FT, TH S 58-58-03 W 101.95 FT, TH ALG CURVE TO RIGHT, RAD 1470 FT, CHORD BEARS N 82-45-09 W 66.88 FT, DIST OF 66.88 FT, TH N 81-26-57 W 141.71 FT, TH ALG CURVE TO RIGHT, RAD 320 FT, CHORD BEARS N 36-16-01 W 453.98 FT, DIST OF 504.69 FT, TH N 08-54-54 E 423.03 FT, TH ALG CURVE TO LEFT, RAD 480 FT, CHORD BEARS N 01-33-19 E 122.87 FT, DIST OF 123.31 FT, TH N 78-20-12 E 35.17 FT, TH ALG CURVE TO LEFT, RAD 515 FT, CHORD BEARS N 07-36-29 W 25.25 FT, DIST OF 25.25 FT, TH N 78-20-12 E 54.39 FT, TH S 11-39-48 E 129.26 FT, TH ALG CURVE TO LEFT, RAD 447 FT, CHORD BEARS S 11-59-21 E 5.09 FT, DIST OF 5.09 FT TO BEG, ALSO EXC BEG AT PT DIST S 87-17-07 W 1725.19 FT FROM E 1/4 COR, TH S 36-19-21 E 50.59 FT, TH S 23-36-07 E 528.27 FT, TH ALG CURVE TO RIGHT, RAD 409.50 FT, CHORD BEARS S 14-46-03 W 245.61 FT, DIST OF 249.45 FT, TH S 88-27-41 W 372.84 FT, TH S 58-58-03 W 106.02 FT, TH ALG CURVE TO LEFT, RAD 753 FT, CHORD BEARS N 23-43-08 W 611.85 FT, DIST OF 630.07 FT, TH ALG CURVE TO RIGHT, RAD 447 FT, CHORD BEARS N 29-40-36 W 276.46 FT, DIST OF 281.07 FT, TH N 11-39-48 W 129.26 FT, TH S 78-20-12 W 54.39 FT, TH ALG CURVE TO RIGHT, RAD 515 FT, CHORD BEARS S 07-36-29 E 25.25 FT. DIST OF 25.25 FT, TH S 78-20-12 W 35.17 FT, TH ALG CURVE TO LEFT, RAD 480 FT, CHORD BEARS N 10-05-21 W 71.73 FT, DIST OF 71.80 FT, TH N 78-20-12 E 617.95 FT, TH S 36-19-21 E 313.24 FT TO BEG 176 A 7-25-14 FR 006 & 035

Split/Combination Information

Added Status

: Added Parcel

Added Date

: 07/25/2014

Added From

: FROM 2217400006

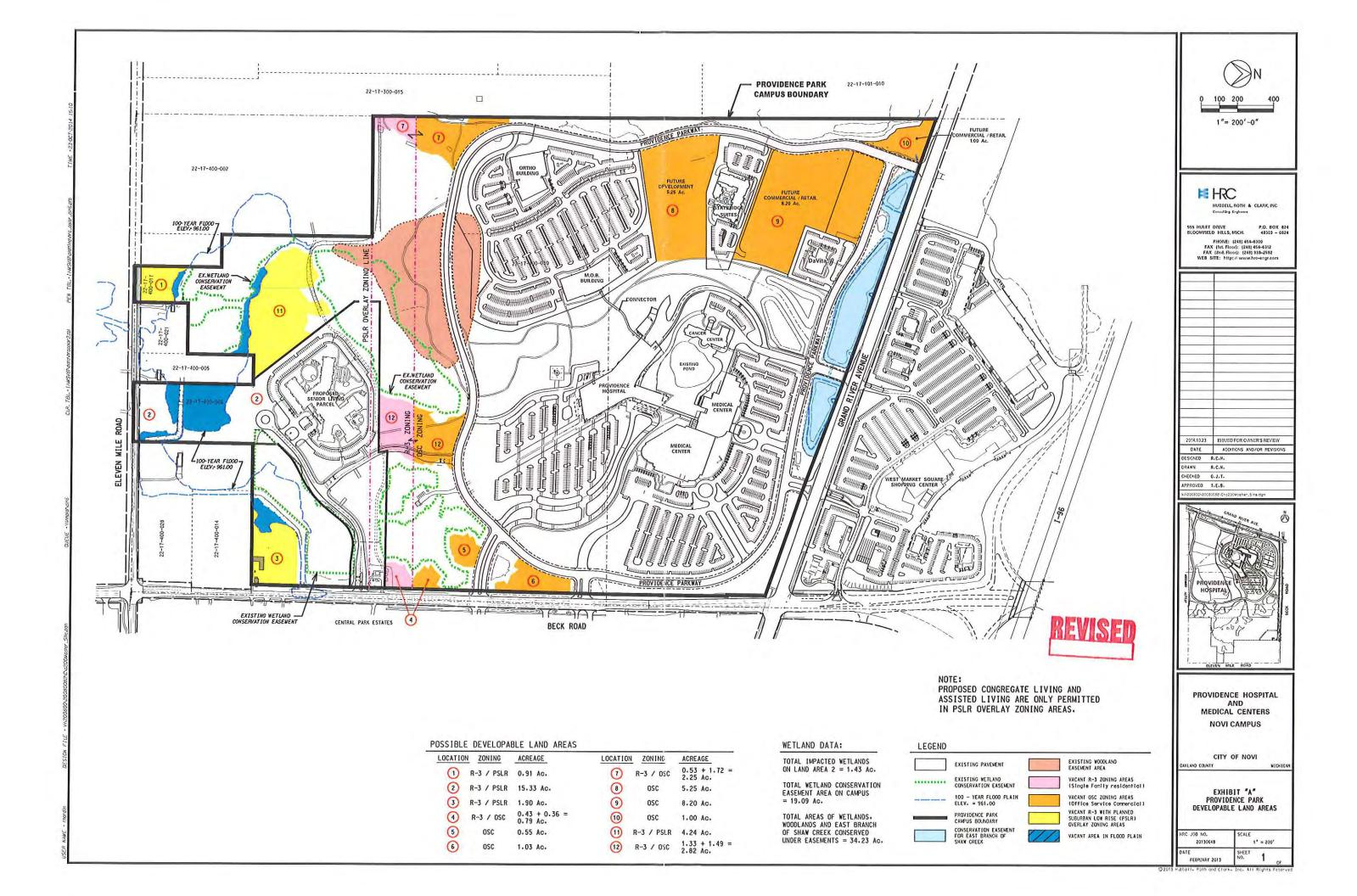
2217400035

No Sales Since 1994 Tax Information Taxable Value State Equalized Value **Current Assessed Value** Capped Value : **Effective Date For Taxes** Principal Residence : 0% Exemption Taxes Taxes Summer : Summer ; Winter Winter : Village Village Lot Information

Area

: 176 ACRES

Description



20050605 Providence Parkway 09-26-06 10-04-06 revised

DESCRIPTION OF PROVIDENCE PARKWAY

A parkway of varying width (60 feet, 72 feet, 88 feet, and 91 feet), described as:

Commencing at the East 1/4 corner of Section 17, Town 1 North, Range 8 East, City of Novi, Oakland County,

thence South 87 degrees 17 minutes 07 seconds West 60.00 feet along the East- West 1/4 line of said Section 17;

thence South 01 degrees 21 minutes 47 seconds East 130.46 feet to the POINT OF BEGINNING and the centerline of a 88 foot wide parkway;

thence along said centerline, South 88 degrees 38 minutes 20 seconds West 108.32 feet to the centerline of a 60 foot wide parkway;

thence along said centerline the following three (3) courses:

(1) South 01 degrees 21 minutes 40 seconds East 34.84 feet,

(2) thence along a curve to the right 367.19 feet, said curve having a radius of 500.00 feet, a central angle of 42 degrees 04 minutes 37 seconds, and a chord bearing South 19 degrees 40 minutes 38 seconds West 359.00 feet, and (3) South 40 degrees 42 minutes 57 seconds West 141.79 feet to Point "A" and the centerline of a 91 foot wide parkway;

thence along said centerline the following two (2) courses:

(1) along a curve to the left 335.93 feet, said curve having a radius of 550.00 feet, a central angle of 34 degrees 59 minutes 42 seconds, and a chord bearing South 73 degrees 51 minutes 49 seconds East 330.73 feet, and (2) North 88 degrees 38 minutes 20 seconds East 16.81 feet to a POINT OF ENDING;

thence continuing from Point "A", along the centerline of said 60 foot wide parkway the following twenty-three (23) courses:

(1) South 40 degrees 42 minutes 57 seconds West 175.99 feet,

(2) along a curve to the right 414.68 feet, said curve having a radius of 350.00 feet, a central angle of 67 degrees 53 minutes 00 seconds, and a chord bearing South 74 degrees 39 minutes 27 seconds West 390.84 feet.

(3) North 71 degrees 24 minutes 03 seconds West 90.82 feet,

(4) along a curve to the left 278.65 feet, said curve having a radius of 400.00 feet, a central angle of 39 degrees 54 minutes 50 seconds, and a chord bearing South 88 degrees 38 minutes 32 seconds West 273.05 feet,

(5) South 68 degrees 41 minutes 07 seconds West 181.83 feet,

(6) along a curve to the right 781.86 feet, said curve having a radius of 1500.00 feet, a central angle of 29 degrees 51 minutes 54 seconds, and a chord bearing South 83 degrees 37 minutes 06 seconds West 773.04 feet, (7) North 81 degrees 26 minutes 57 seconds West 141.71 feet,

- (8) along a curve to the right 552.00 feet, said curve having a radius of 350.00 feet, a central angle of 90 degrees 21 minutes 51 seconds, and a chord bearing North 36 degrees 16 minutes 01 seconds West 496.55 feet, (9) North 08 degrees 54 minutes 54 seconds East 423.03 feet,
- (10) along a curve to the left 240.85 feet, said curve having a radius of 450.00 feet, a central angle of 30 degrees 39 minutes 57 seconds, and a chord bearing North 06 degrees 25 minutes 05 seconds West 237.98 feet,

(11) North 21 degrees 45 minutes 03 seconds West 92.44 feet,

(12) along a curve to the right 566.61 feet, said curve having a radius of 800.00 feet, a central angle of 40 degrees 34 minutes 49 seconds, and a chord bearing North 01 degrees 27 minutes 39 seconds West 554.84 feet,

(13) North 18 degrees 49 minutes 46 seconds East 80.30 feet,

(14) along a curve to the left 146.65 feet, said curve having a radius of 300.00 feet, a central angle of 28 degrees 00 minutes 30 seconds, and a chord bearing North 04 degrees 49 minutes 31 seconds East 145.19 feet,

(15) North 09 degrees 10 minutes 44 seconds West 192.15 feet,

(16) along a curve to the right 134.75 feet, said curve having a radius of 300.00 feet, a central angle of 25 degrees 44 minutes 04 seconds, and a chord bearing North 03 degrees 41 minutes 18 seconds East 133.62 feet,

(17) North 16 degrees 33 minutes 20 seconds East 185.01 feet to Point "B",

(18) North 16 degrees 33 minutes 20 seconds East 155.67 feet to a POINT OF ENDING,

(19) continuing from Point "B", South 73 degrees 26 minutes 40 seconds East 480.95 feet,

(20) along a curve to the right 127.12 feet, said curve having a radius of 500.00 feet, a central angle of 14 degrees 34 minutes 02 seconds, and a chord bearing South 66 degrees 09 minutes 39 seconds East 126.78 feet,

(21) South 58 degrees 52 minutes 39 seconds East 63.78 feet,

- (22) along a curve to the left 314.44 feet, said curve having a radius of 1000.00 feet, a central angle of 18 degrees 00 minutes 58 seconds, and a chord bearing South 67 degrees 53 minutes 08 seconds East 313.15 feet, and
- (23) South 76 degrees 53 minutes 37 seconds East 249.22 feet to Point "C" and the centerline of a 72 foot wide parkway;

thence along said centerline the following three (3) courses:



(1) North 13 degrees 06 minutes 23 seconds East 64.86 feet,

(2) along a curve to the right 61.51 feet, said curve having a radius of 1006.00 feet, a central angle of 03 degrees 30 minutes 12 seconds, and a chord bearing North 14 degrees 51 minutes 29 seconds East 61.50 feet, and

(3) North 16 degrees 36 minutes 36 seconds East 76.94 feet to a POINT OF ENDING;

thence continuing from Point "C", along the centerline of said 60 foot wide parkway three (3) courses:

(1) South 76 degrees 53 minutes 37 seconds East 161.86 feet,

(2) along a curve to the left 269.57 feet, said curve having a radius of 2500.00 feet, a central angle of 06 degrees 10 minutes 41 seconds, and a chord bearing South 79 degrees 58 minutes 59 seconds East 269.44 feet, and

(3) South 83 degrees 04 minutes 20 seconds East 229.11 feet to Point "D" and the centerline of a 91 foot wide parkway;

thence along said centerline and a curve to the right 111.64 feet, said curve having a radius of 500.00 feet, a central angle of 12 degrees 47 minutes 34 seconds, and a chord bearing North 08 degrees 58 minutes 37 seconds East 111.41 feet to a POINT OF ENDING;

thence continuing from Point "D", along the centerline of said 60 foot wide parkway the following seven (7) courses:

(1) South 83 degrees 04 minutes 20 seconds East 146.22 feet,

(2) along a curve to the right 707.38 feet, said curve having a radius of 500.00 feet, a central angle of 81 degrees 03 minutes 36 seconds, and a chord bearing South 42 degrees 32 minutes 31 seconds East 649.85 feet.

(3) South 02 degrees 00 minutes 43 seconds East 239.53 feet,

(4) along a curve to the right 56.30 feet, said curve having a radius of 300.00 feet, a central angle of 10 degrees 45 minutes 11 seconds, and a chord bearing South 03 degrees 21 minutes 52 seconds West 56.22 feet,

(5) South 08 degrees 44 minutes 28 seconds West 178.22 feet,

(6) along a curve to the left 52.90 feet, said curve having a radius of 300.00 feet, a central angle of 10 degrees 06 minutes 09 seconds, and a chord bearing South 03 degrees 41 minutes 24 seconds West 52.83 feet,

(7) South 01 degrees 21 minutes 40 seconds East 63.08 feet to the POINT OF ENDING.

Said parkway contains 13.27 acres, more or less.

Note: Error of closure is 0.02 feet (precision of .02 per 10,000 feet)

PROVIDENCE PARKWAY TIME -05-DEC-2014 11:31 WESTMARKET SQUARE O.C.C.P. 1226 SCALE: 1" = 500" PEN TBL-INMSV8NPIOTING\piblock.ptb 101-015 22-17-101-010 PROPOSED R.O.W. LINE CENTER OF SECTION 17. TIN. RBE. CITY OF NOVI. DAKLAND COUNTY. MICHIGAN 22-17-101-012 CLR. TBL-JIVISVBNddioVircoolor239 E-W 1/4 LINE 22-17-300-013 QUEUE -\\amp\Survey1_PS 1/4 LINE PROP. 60' R.O.W. LINE 51. 33' R.O.W. LINE OF PROVIDENCE PARKWAY 22-17-300-015 22-17-300-016 DESTON FILE . VIV200506V20050605VFV056056602b.2.dgn EXIST. 22-17-400-002 -003 22-17-400-028 -021 SE CORNER OF SECTION 17. TIN. R8E, CITY OF NOVI. DAKLAND COUNTY, MICHIGAN 11 MILE ROAD (66' R.O.W.) SOUTH SECTION LINE S1/4 CORNER OF SECTION 17. TIN. R8E. CITY OF NOVI. OAKLAND COUNTY. MICHIGAN ochalloo JOB NO. SHEET NO. HUBBELL, ROTH & CLARK, INC. 20050605 NAME -CONSULTING ENGINEERS DATE 555 HULET DRIVE BLOOMFIELD HILLS, MICH. 09-26-06 48303-0824 10-03-06 REVISED PARKWAY

© 2005 Hubbell, Roth and Clark, Inc. All Rights Reserved

10-03-06 REVISED PARKWAY

PROVIDENCE PARKWAY

- 1 South 87 degrees 17 minutes 07 seconds West 60.00 feet
- (2) South 01 degrees 21 minutes 47 seconds East 130.46 feet
- (3) South 88 degrees 38 minutes 20 seconds West 108.32 feet
- 4 South 01 degrees 21 minutes 40 seconds East 34.84 feet
- R=500.00 feet \Delta=42 degrees 04 minutes 37 seconds CH=South 19 degrees 40 minutes 38 seconds West 359.00 feet
- (6) South 40 degrees 42 minutes 57 seconds West 141.79 feet
- R=550.00 feet A=34 degrees 59 minutes 42 seconds CH=South 73 degrees 51 minutes 49 seconds East 330.73 feet
- (8) North 88 degrees 38 minutes 20 seconds East 16.81 feet
- (9) South 40 degrees 42 minutes 57 seconds West 175.99 feet
- 10 L=414.68 feet A=50.00 feet A=67 degrees 53 minutes 00 seconds CH=South 74 degrees 39 minutes 27 seconds West 390.84 feet
- (1) North 71 degrees 24 minutes 03 seconds West 90.82 feet
- (2) L=278.65 feet R=100.00 feet A=39 degrees 54 minutes 50 seconds CH=South 88 degrees 38 minutes 32 seconds West 273.05 feet
- (13) South 68 degrees 41 minutes 07 seconds West 181.83 feet
- L=(50.00 feet &=(500.00 feet &=(29 degrees 51 minutes 54 seconds CH=(South 83 degrees 37 minutes 06 seconds West 773.04 feet
- (15) North 81 degrees 26 minutes 57 seconds West 141.71 feet
- (6) L=552.00 feet L=032.00 feet
 8=350.00 feet
 \$4=90 degrees 21 minutes 51 seconds
 CH=North 36 degrees 16 minutes 01 seconds West 496.55 feet
- (17) North 08 degrees 54 minutes 54 seconds East 423.03 feet
- (8) L=240.85 feet A=30 degrees 39 minutes 57 seconds CH=North 06 degrees 25 minutes 05 seconds West 237.98 feet
- (19) North 21 degrees 45 minutes 03 seconds West 92.44 feet
- L=566.61 feet R=800.00 feet 0 Δ=40 degrees 34 minutes 49 seconds CH=North 01 degrees 27 minutes 39 seconds West 554.84 feet
- (2) North 18 degrees 49 minutes 46 seconds East 80.30 feet
- ② L=146.65 feet R=300.00 feet Δ=28 degrees 00 minutes 30 seconds CH=North 04 degrees 49 minutes 31 seconds East 145.19 feet
- (3) North 09 degrees 10 minutes 44 seconds West 192.15 feet
- 20 L=134.75 feet R=300.00 feet

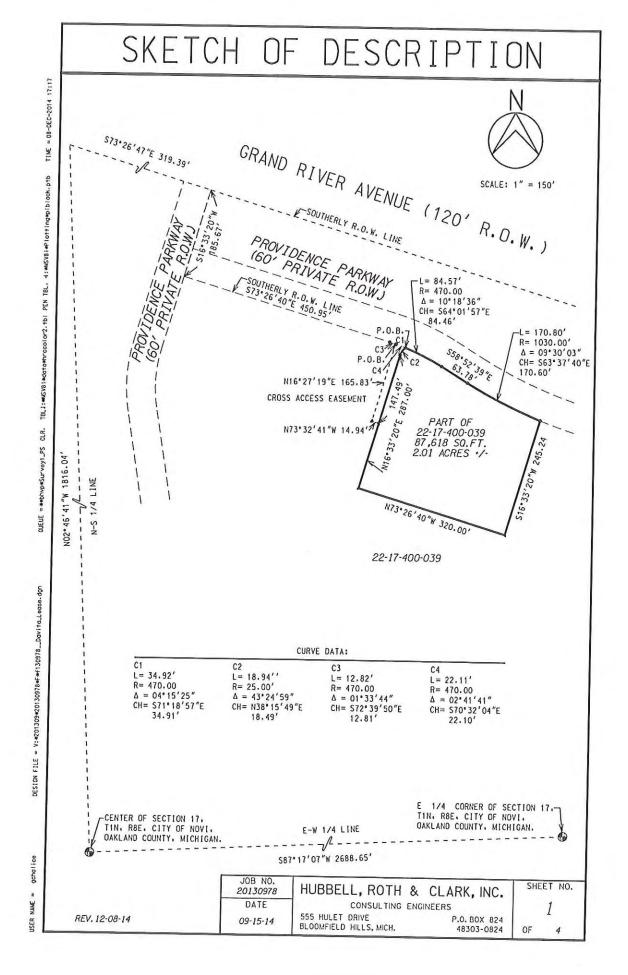
 \$\text{\$\text{\$\alpha\$}\$25 degrees 44 minutes 04 seconds}\$\$ CH=North 03 degrees 41 minutes 18 seconds East 133.62 feet
- (25) North 16 degrees 33 minutes 20 seconds East 185.01 feet
- (6) North 16 degrees 33 minutes 20 seconds East 155.67 feet
- 27 South 73 degrees 26 minutes 40 seconds East 480.95 feet
- (28) L=127.12 feet
 R=500.00 feet
 Δ=14 degrees 34 minutes 02 seconds
 CH=South 66 degrees 09 minutes 39 seconds East 126.78 feet
- (29) South 58 degrees 52 minutes 39 seconds East 63.78 feet
- (3) L=314.44 feet R=1000.00 feet Δ=18 degrees 00 minutes 58 seconds CH=South 67 degrees 53 minutes 08 seconds East 313.15 feet
- 3) South 76 degrees 53 minutes 37 seconds East 249.22 feet

North 13 degrees 06 minutes 23 seconds East 64.86 feet

L=61.51 feet L=61.51 teet R=1006.00 feet A=03 degrees 30 minutes 12 seconds CH=North 14 degrees 51 minutes 29 seconds East 61.50 feet

- (3) North 16 degrees 36 minutes 36 seconds East 76.94 feet
- (35) South 76 degrees 53 minutes 37 seconds East 161.86 feet
- (36) L=269.57 feet R=2500,00 feet 4=06 degrees 10 minutes 41 seconds CH=South 79 degrees 58 minutes 59 seconds East 269.44 feet
- 37) South 83 degrees 04 minutes 20 seconds East 229.11 feet
- L=111.64 feet R=500.00 feet &=12 degrees 47 minutes 34 seconds CH=North 08 degrees 58 minutes 37 seconds East 111.41 feet
- 39 South 83 degrees 04 minutes 20 seconds East 146.22 feet
- 1 =707.38 feet L=101.35 teel R=500.00 feet ∆=81 degrees 03 minutes 36 seconds CH=South 42 degrees 32 minutes 31 seconds East 649.85 feet
- (4) South 02 degrees 00 minutes 43 seconds East 239.53 feet
- L=56.30 feet R=300.00 feet A=10 degrees 45 minutes 11 seconds CH=South 03 degrees 21 minutes 52 seconds West 56.22 feet
- (43) South 08 degrees 44 minutes 28 seconds West 178.22 feet
- L=52.90 feet R=300.00 feet &=10 degrees 06 minutes 09 seconds CH=South 03 degrees 41 minutes 24 seconds West 52.83 feet
- (45) South 01 degrees 21 minutes 40 seconds East 63.08 feet

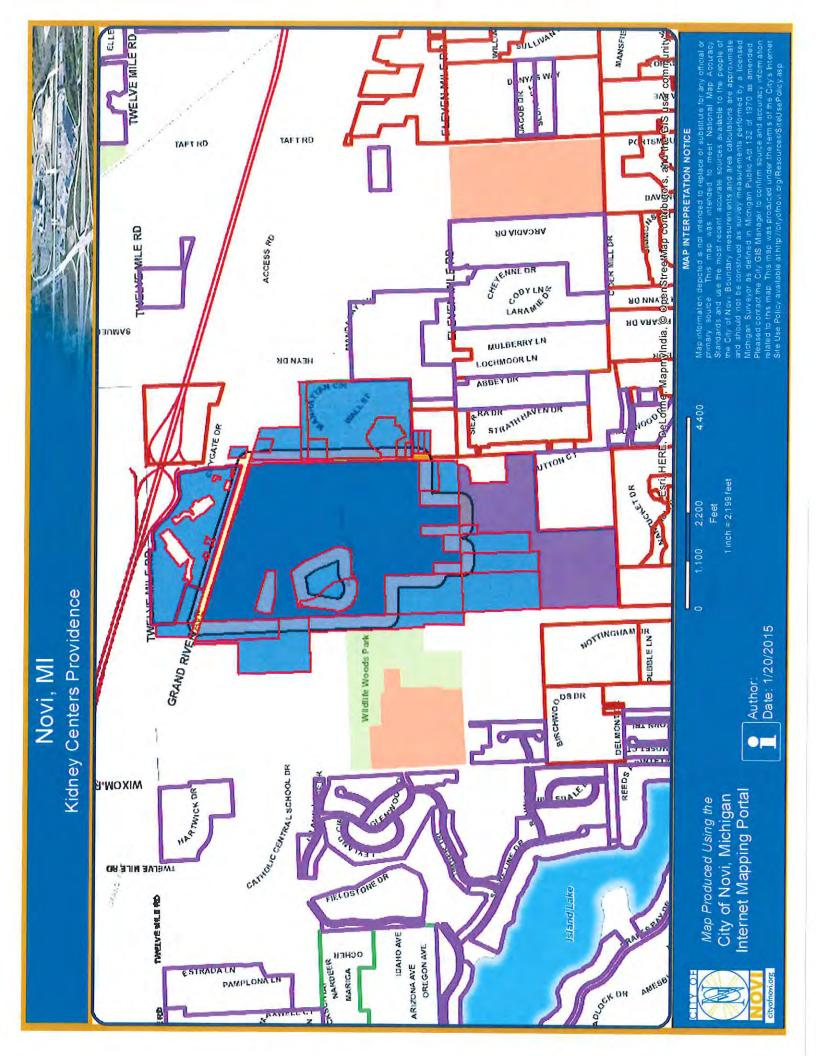
JOB NO. 20050605	HUBBELL, ROTH	& CLARK, INC.	SHEET NO.
DATE	CONSULTING	ENGINEERS	3
09-26-06	555 HULET DRIVE BLOOMFIELD HILLS, MICH.	P.O. BOX 824 48303-0824	OF 5



09-12-14 2013978 2.01 AC Parcel

DESCRIPTION OF LEASE PARCEL

Part of the Northeast 1/4 of Section 17, Town 1 North, Range 8 East, City of Novi, Oakland County, Michigan, described as: Commencing at the East 1/4 corner of said Section 17; thence South 87 degrees 17 minutes 07 seconds West 2688.65 feet along the East-West ¼ line to the Center of said Section 17; thence North 02 degrees 46 minutes 41 seconds West 1816.04 feet to the Southerly right of way line of Grand River Avenue (120 foot wide right of way); thence along said right of way line South 73 degrees 26 minutes 47 seconds East 319.39 feet to the Easterly right of way line of Providence Parkway (60 foot wide private right of way); thence along said right of way line South 16 degrees 33 minutes 20 seconds West 185.67 feet to the Southerly right of way line of said Providence Parkway; thence along said right of way line South 73 degrees 26 minutes 40 seconds East 450.95 feet and along a curve to the right 34.92 feet, said curve having a radius of 470.00 feet, a central angle of 04 degrees 15 minutes 25 seconds and a chord bearing South 71 degree 18 minutes 57 seconds East 34.91 feet to the POINT OF BEGINNING; thence continuing along said curve to the right 84.57 feet, said curve having a radius of 470.00 feet, a central angle 10 degrees 18 minutes 36 seconds and a chord bearing South 64 degrees 01 Minutes 57 seconds East 84.46 feet; thence South 58 degrees 52 seconds 39 minutes East 63.78 feet; thence along a curve to the left 170.80 feet, said curve having a radius of 1,030.00 feet, a central angle of 09 degrees 30 minutes 03 seconds and a chord bearing South 63 degrees 37 minutes 40 seconds East 170.60 feet; thence South 16 degrees 33 minutes 20 seconds West 245.24 feet; thence North 73 degrees 26 minutes 40 seconds West 320.00 feet; thence North 16 degrees 33 minutes 20 seconds East 287.00 feet; thence along a curve to the right 18.94 feet, said curve having a radius of 25.00 feet, a central angle 43 degrees 24 minutes 59 seconds and chord bearing North 38 degrees 15 minutes 49 seconds East 18.49 feet to the POINT OF BEGINNING. Said description contains 87,618 square feet, or 2.01 acres, more or less.



1	ROBIN WORKING: Motion passes
2	six-zero.
3	UNIDENTIFIED SPEAKER: I've
4	never been turned down so politely.
5	MEMBER SANGHVI: (Unintelligibl
6	e) (interposing.)
7	Thank you.
8	
9	Okay. Let's move on to the
10	next one. Case Number: 06-086, filed by
11	Providence Hospital and Medical Centers,
12	Incorporated, LLC, and Novi Orthopaedic
13	Center Properties, LLC, located at 47601
14	Grand River Avenue, 48201.
15	Thank you.
16	Is the applicant here?
17	MEMBER KRIEGER: Mr. Chair, I'm
18	sorry. I work for Providence Hospital, but I do
19	not work out here (unintelligible) and I don't
20	believe I would have a reason, just as Justin,
21	(unintelligible) and put it regarding
22	(unintelligible) recuse myself.
23	MEMBER BAUER: No, stay.
24	MEMBER SANGHVI: No problem why

1	you should be (unintelligible) here.
2	MEMBER KRIEGER: Okay, thank
3	you.
4	MEMBER SANGHVI: Please stay.
5	Thank you.
6	Please identify yourself.
7	MR. ADAMS: Mike Adams
8	appearing on behalf of the Petitioner, the
9	applicant, Providence Hospital and Medical
10	Centers, Inc., and we also have some
11	representatives from some other interested
12	parties in the complex here this morning;
1.3	namely, one of the doctors' groups that are
14	going to occupy one of the office buildings.
15	MEMBER SANGHVI: Are you an
16	attorney?
17	MR. ADAMS: Yes, I am, sir.
18	MEMBER SANGHVI: Okay. You I
19	don't know why, but you don't need to be sworn
20	in.
21	MR. ADAMS: Can I ask a little
22	assistance in being able to use this fancy
23	technology here to get the whole picture on
24	the screen.

1 I have a very large picture of the site plan, but I don't have like -- or 3 see an easel (unintelligible.) Good evening. I'm on behalf of Providence Novi here, and the ground 5 6 tenants that will be occupying this 7 development. Providence has filed three 8 applicants for zoning variances, which are 9 essentially all identical. And I believe 10 Council person Shroyer mercifully agreed to 11 consolidate the three; is that appropriate 12 if we proceed as if we're talking about one; 13 because they are all identical for all 14 parcels. 15 The issue here tonight is Novi Ordinance 2517, requires each lot to be 16 17 fronted on a public road. And what we have 18 here on this development is a private ring 19 road that basically handles all the ingress 20 and egress for all people coming in and out 21 of this development. There is no public 22 road here. 23 And all three lots have 24 received final site plan approve; subject to

1	this variance and a few other minor issues
2	to be worked out with the Planning
3	Department.
4	Coincidently or currently
5	Providence has filed an application for land
6	division with Ron Lemon, the City Assessor.
7	And Mr. Lemon's office confirmed today that
8	he has approved our land division, to move
9	them over to Oakland County for final
10	process.
11	So the lot splits are
12	finalized. The Ordinance is the last issue
13	that came up that we need to overcome to
14	continue our development of the parcel. I
15	had like to give just a few more details
16	regarding this development.
17	May I hand out a couple of
18	items that probably didn't get in your packs
19	I know didn't get in your packs.
20	What's the easiest way to do
21	it, just walk around hand them to you?
22	MEMBER FISCHER: Just give them
23	to me, and I'll pass them along.
24	MR. ADAMS: Okay, thanks.

1	The first one is an article
2	from the Novi News that just talks a little
3	bit about what this project's going to do
4	for the community.
5	MEMBER SHROYER: Take the hand
6	mic if you're going to continue talking.
7	MR. ADAMS: Can you hear me
8	now, again?
9	Okay. The first document is
10	an article from the Novi News that talks a
11	little bit about what this project is going
12	to do, including an estimate of over a
13	million people per year are going to
14	ultimately visit this development for health
15	care purposes once it's completed.
16	Also, I gave you a copy a
17	complex declaration, which is kind of an
18	equivalent to the condominium bylaws for
19	this project. It's a simple it's a
20	document that governs the rights and
21	responsibilities of the parties; and there
22	are some other there's some easements in
23	that document that you may find interesting
24	that actually increase the ability of all

the parties in this project to use each

the parties in this project to use each

thers' lots to gain access to the ring

road. You didn't get that, because it was

reported the day we filed our application.

I thought you might find it of

interest.

St. John Providence Hospital

St. John Providence Hospital here is going to take up the majority of this development. There's also going to be a hotel parcel, which we're going to -- we've applied for a variance for; a medical office building, and then also the Novi Orthopedic Center, is the third parcel that's effected by these -- these easement requests.

The development of these three parcels is critical to the development of this whole complex; while the hospital is dependent on these two medical office buildings to help free up space in the hospital. There's going to be people that are going to be moving into these offices, and it's going to allow the hospital to expand.

1 It's very important. And the doctors that are going to be owning and occupying these two medical 3 office buildings are going refer and admit patients to the hospital. So it's going to 6 benefit everybody. 7 I'd like to move into the 8 details of the application, if I may. The 9 application's detailed, I think, quite well. 10 The legal reasons why we're -- these variances are justified -- and I'd like to 11 just kind of hit key points on them, if I 12 13 might again. 14 As I mentioned before, the 15 assessor's approved our land division. He's 16 satisfied that we have fulfilled all the 17 requirements of the land division Ordinance, 18 which are very similar to the Zoning 19 Ordinance when it comes to this access 20 issue. The only difference is that the land 21 division Ordinance says we can have indirect 22 access to a public road; but the Ordinance 23 -- the Zoning Ordinance says we just have --

we have to have direct access to a public

24

1	road.
2	Now, it's important to note
3	that Providence Parkway will meet all Novi's
4	engineering and design standards, as well as
5	standards that were established by the
6	American Association of Highway and
7	Transportation Officials, known as ASTRO.
8	So in other words, this
9	private road is going to have all the
10	attributes and design features the public
11	road would have.
12	Now Providence and the ground
13	lessees that are going to occupy these sites
14	have demonstrated unnecessary hardship under
15	Novi's ZBA Rules of Procedure. Number one,
16	the land can't be reasonably used without
17	these variances being granted. This ring
18	road is such an integral part of the
19	development that unless we can make an
20	exception here, we're going to have to
21	rework this whole site plan. It's going to
22	cause tremendous hardship.
23	The parcel's plight is due to

24 unique circumstances. This 198 acre

1 self-contained parcel is very unusual, 2 particularly because it's going to be a 3 healthcare complex. And it's design is unique. There's nothing quite like it in 5 the City of Novi. 6 The use that we're asking here for will not alter the essential character of the area. The Planning Department and 9 the owners and the occupants have been working for almost two years on this, and 10 11 this slight variance is not going to halter 12 much that's going on in this complex. 13 The problem is not self-created. 14 The parties went through almost two years of 15 planning working as partners, before this issue 16 up at the very last minute; and this is the most efficient, least intrusive way to resolve it. It 17 18 simply makes good sense to do this. This campus 19 is designed for healthcare, serving the public good. And allowing these variances are going to 20 21 allow us to do just that. 22 In addition to meeting all the 23 Novi rules, we've met all the applicable State

laws, rules, as women. There's peculiar or

24

1 exceptional practical difficulties here. We're 2 trying to develope 198 acre self-contained health 3 care parcel, with a fully usable private road. 4 This is the type of issue that you can expect. 5 Once again, to try to change 6 this plan and strictly enforce your Ordinance is going to require a complete redesign of the site 8 plan; which, it might scrap the whole project. 9 It's just going to be an enormous task to try to 10 overcome that. There is no substantial detriment 11 to the public good here. In fact, the public is 12 going to benefit by having a thriving health care 13 center. 14 No substantial impairment of 15 intent and purpose of the Novi Ordinance. 16 Really, the only issue here is that we have a 17 private road that's going to function exactly 18 like a public road. It's going to meet the same specifications. It's going to going to have the 19 20 same material. It's going to have the same safety features. It's going to be maintained and 21 22 operated in the same way. 23 In fact, the City's going to 24 save a lot of money because my client's going to

maintain the road and save the taxpayers all that
money. So there really is no substantial
detriment to the public. No foreseeable impact
on other property owners. There really are no
other property owners within this complex.

There's some tenants, some long-term rental
tenants, but no one in this whole facility is
going to notice any difference because of these
variances.

This is the least intrusive

This is the least intrusive

means to resolve this project, to resolve this

problem. In fact, it may be the only way to

resolve it, and it's a -- it's very simple. It's

going to -- if you just treat this ring road as

a -- the same way you would treat a public road

for purpose of this access issue.

One again, this wasn't a self-created problem. It was just oversight that nobody anticipated when they were looking at -- the parties looked at the best way to create a functioning health care campus, and didn't foresee that this issue would be a problem until the very end.

24 The way this is structured

through that declaration and private agreements
of the parties, it's a very simplified method of
allocating rights and responsibilities outside
the Condominium act.

And in fact, if we had of gone under the site condo Ordinance in the Michigan Condominium Act, we probably wouldn't have required this application. So, it doesn't seem fair to -- it isn't fair to punish the owner for trying to develope a streamline efficient way to manage this complex, which would be -- it would look exactly the same under a site condominium scheme.

And so, to summarize we respectfully ask that you grant this Ordinance on all three parcels; allow us to treat Providence Parkway -- which is going to be a wonderful private road -- just like you would if it was a public road; and allow the access to it to count, you know, for purposes of the Ordinance.

I wanted to clear up one issue.

In some of the Planning Department documents,

there was a discussion about -- if you can see

this little -- this is not the best -- this

1	little neck up here, there was always some
2	concern that this access for this particular
3	neuro medical office building was a little bit
4	narrower than the Planning Department would like.
5	I believe it's 45 feet at its narrowest point.
6	And there was some concern that
7	might create a big of a logjam in getting access
8	to the ring road. Well, declaration which was
9	filed, I believe, October 16th right about the
10	same date we filed our application here
11	provides that there's another easement down here
12	at the bottom, so that the neuro MOB I mean,
13	ASC medical office building will have access down
14	here for the ring road. So this area down here
15	which is a limited common area is open.
16	The declaration, as I said
17	before, frees up and makes more access for people
18	using this complex. There's going to be plenty
19	of access.
20	That's not an issue at all.
21	So, thank you very much.
22	MEMBER SANGHVI: Thank you.
23	Well, Mr. Schmidt?
24	MR. SCHMIDT: Thank you,

1	Mr.	Chair.
2		
3		circum

This is a fairly rare circumstance in the City of Novi (unintelligible) project in front of you. Building and Planning Department Staff frankly on a weekly basis tell people that you can't split your lot front to back and provide a driveway to the rear property. The only circumstances in which we can

support this type of situation is that the road is built to public standards, and usually it involves condominiums, because it's a residential project.

Frankly, we would refer that
Providence did a condominium in this case,
but it was well within their right with some
180 acre parcel, they have more than enough
splits to accommodate the needs of the
property. But, I do need to point out the
they will be back in the future for at least
two more of these variances. Because as you
can see there is property between the hotel
site and the MOB site that's not yet split.

And there's a potential site

1	between the hotel and the ring road to the
2	north that's not split yet. We fully expect
3	this property will develop and have a
4	similar problem in the future. However, I
5	can state with some certainty that Staff has
6	been told in no uncertain terms
7	(unintelligible) private roads are obviously
8	(unintelligible) because it does
9	(unintelligible) the City of future
10	maintenance and snow removal burden.
11	And obviously on a site such
12	as this, that (unintelligible) user public
13	mile roadway, there would be some concern of
14	the City taking over public road
15	(unintelligible.)
16	This is essentially the same
17	circumstance (unintelligible) Twelve Oaks
18	Mall in 1978. Twelve Oaks Mall does, in
19	fact, have seven different parcels crossing
20	onto the ring road, (unintelligible)
21	frontage. This is a little bit different
22	circumstance in that, you know, the
23	hospital's a much larger user, but it is a
24	very similar circumstance.

Staff, they only support this because it is a public road on the grounds, built to public standards (unintelligible.)

If necessary, the road could be dedicated, and we would not have this concern. But we'd prefer that it not be dedicated to the public.

If this road was not built and someone was coming in with this split request, we would not support it. If the road was not built to public standards, we would not support it.

It's a singular circumstance, and frankly in my research I was unable to come up with another circumstances, because to be perfectly honest, Twelve Oaks (unintelligible) public standards, so if that came in today, we'd have some concerns with it. But, Staff can support this at this point. The plans are sitting right next to my desk.

Should the Zoning Board of Appeals choose to grant this this evening, we will issue final sign off, and I belive

1	the (unintelligible) actually planning on
2	pouring the foundation sometime in the next
3	couple weeks here.
4	That's all I have. I'll be
5	happy to answer any questions on the site
6	plan, in general, as I reviewed all three of
7	them or the process of how we got here.
8	Thank you.
9	MEMBER SANGHVI: Thank you very
10	much.
1.1	I haven't opened it to the
12	Board yet.
13	Anything coming from the
14	Building Department?
15	MR. SAVEN: I have a question,
16	but I might have to direct them to
17	(unintelligible.) Certainly in the planning
18	process, there were issues regarding easements
19	and splits; is that correct?
20	MR. ADAMS: Yes.
21	MR. SAVEN: Okay.
22	MR. ADAMS: We believe we
23	resolved them all.
24	MR. SAVEN: Very well.

1	Number one.
2	Number two, is that is
3	there a need to have some type of user
4	agreement for the road to insure that there
5	is always access there for these particular
6	projects that are going on.
7	MR. SCHMIDT: My understanding
8	is that the Planning Department required a cross
9	access (unintelligible) entire ring road at the
10	time of approval of the ring road. The ring road
11	actually came in as its own site plan at the
12	first part of the project.
13	The second part was
14	(unintelligible) construction; third part
15	was the hospital itself. So there is
16	easement covering the entire roadway for
17	cross-access (unintelligible) various
18	parcels and for public access.
19	MEMBER SANGHVI: Thank you.
20	MR. ADAMS: That's correct.
21	That's part of the
22	declaration, too. There's a broad blanket
23	easement (unintelligible) for the ring road.
24	MEMBER SANGHVI: One moment.

1 Is there anybody in the 2 audience that would like to make any 3 comments about this cases, all three. Now is the time to do it. 4 5 Seeing none, yes, Mr. Schultz? 6 MR. SCHULTZ: Through the Chair 7 to respond to Mr. Saven's question, I appreciate 8 the copy of the declaration today. I'm not sure that our office has seen and reviewed that. I 10 suspect not. I'm not sure where -- with regard 11 to Mr. Schmidt's comments that that easements 12 were submitted when the ring road came in as its 13 own site plan, which is certainly permitted under 14 the Ordinance. 15 And if easements were 16 submitted for (unintelligible) agreements --17 hopefully our office has reviewed it. If 18 the Board determines to grant the variance 19 here -- which, you know, Mr. Schmidt has 20 said is not -- would not be unexpected -- we 21 would still like the condition attached to 22 any approval that says confirmation through 23 the City Attorney's office that all of the 24 necessary and appropriate cross-access

1	easements are in place.
2	I suspect they are, but we
3	would just like to confirm it.
4	MEMBER SANGHVI: Thank you.
5	Now, (unintelligible) sent 48
6	notices; and zero approvals and zero
7	objections, and that's true for all three
8	cases.
9	(Unintelligible) for us, I
10	just have a couple of comments, and one of
11	them was, is the hospital going into the
12	hotel business?
13	MR. ADAMS: No, not
14	necessarily, but there's going to be some
15	people that are going to have to need to
16	stay in that hotel for this complex to work
17	properly; places to stay when they're
18	visiting their relatives
19	MEMBER SANGHVI: I understand
20	that. I just wanted to know if they're going to
21	run the hotel, as well.
22	MR. ADAMS: No.
23	MEMBER SANGHVI: Okay. Number
24	two question I had was, do you (unintelligible)

1	any point in time handing over these roads to the
2	City for maintenance or doing other things?
3	MR. ADAMS: Well, I'd have to
4	defer to Rich Abbott, the director of
5	facility planning on that issue, if I might?
6	MR. ABBOTT: Hi. I'm Rích
7	Abbott for Providence Hospital.
8	No, it's not our intent to
9	MEMBER SANGHVI: You need to be
10	sworn in.
11	MEMBER BAUER: Do you swear to
12	tell the truth regarding Case: 06-086, 87, and
13	88?
14	MR. ABBOTT: I do.
15	MEMBER SANGHVI: All right. Now
16	the formalities are over.
17	Please go ahead.
18	MR. ABBOTT: No, it's not
19	no, it's not our intent.
20	MEMBER SANGHVI: Thank you.
21	I think that was my main
22	concern (unintelligible) end up having to
23	looking after them later on down the road.
24	And so, now I open it up to

1	the Board for discussion.
2	Yes, Mr. Fischer?
3	MEMBER FISCHER: It's been
4	advised should the Board look into approval
5	that we would put a condition on that it's
6	subject to the completion of the land
7	division. Given his comments, would it be
8	appropriate to still make that a part of the
9	Motion?
10	MR. SCHULTZ: Through the Chair.
11	I do believe so. I think
12	Mr. Lemon's action is the first one we need
13	to confirm (unintelligible) County, in fact,
14	completes the process. I don't expect an
15	issue with that, but it would be
16	appropriate.
17	MEMBER FISCHER: Okay.
18	And with the uniqueness of
19	this case and I'm not sure who wants to
20	try this information but can I have a
21	little bit more background on the public
22	road side of it. Obviously, from the City's
23	standpoint, we would see a large economic
24	benefit, many benefits.

1	My question is why would the
2	Petitioner want to hold onto it, as well? I
3	mean, I'm hoping it's a win-win situation,
4	but your comments or the Petitioner or
5	you first, then the Petitioner.
6	MR. SCHMIDT: Certainly, if I'm
7	the Petitioner, I'd want to hold onto it so, if
8	necessary, control access to it, to be perfectly
9	frank. (Unintelligible) end the road is all
10	about access. If you control it, something
11	happens on the site, you cab control who can get
12	in and out of the site. Ultimately, it probably
13	works better to the hospital in terms of, you
14	know, being able to if there is an emergency
15	onsite, to be able shut down the site.
16	It'll be a little easier than
17	having to go through the police department
18	to shut down a road or something of that
19	nature.
20	They also intend to end up
21	controlling the development that actually
22	has access to the road, so if there was a
23	frontage parcel on Beck Road or something of
24	that nature at this time there is not

there could be in the future -- they
wouldn't necessarily be able to access
directly onto the road, without permission
of the hospital.

So there's some positives and negatives. I certainly think it's a win-win for all the parties, in terms of we don't have to maintain the road. They're able to control some access (unintelligible) hospital. Like I said, we do have some -- we did have some concerns, but ultimately, I think this is the singular scenario (unintelligible) we approve this type of situation.

In terms of public road, what we would normally see is a minimum of 60 foot right of way. It's going to widen out (unintelligible) collector road in this scenario. When we reviewed the plans, we reviewed it based on the full right-of-way necessary, all their setbacks for building, parking are based on the full right-of-way (unintelligible) business on a normal right of way.

1	We did treat it as such on the
2	chance that should Mr. Sanghvi's concerns
3	come true, it would be not it would be a
4	conforming use with our current Ordinance.
5	MEMBER FISCHER: Any comments
6	you'd like to regarding that?
7	MR. ADAMS: One question.
8	Can we confirm that if we
9	grant the easement with the conditions that
10	(unintelligible) variance with easement with
11	the conditions that were stated, will that
12	not detail the stamping of the site plans?
13	Mr. Schmidt, can you answer?
14	MR. SCHMIDT: The only thing
15	that's going to delay the stamping of the site
16	plans is how late you guys are here this evening.
17	MR. ADAMS: Okay.
18	MR. SCHMIDT: (Unintelligible)
19	stamp those first thing in the morning.
20	MR. ADAMS: Thank you.
21	MEMBER FISCHER: Maybe I'm
22	just kidding?
23	MR. ADAMS: Did I not answer
24	your question?

1	MEMBER FISCHER: You did. I can
2	see where he's coming from, and as long
3	(unintelligible) win-win situation for all, that
4	takes care of my concern (unintelligible) kind of
5	watching this development flourish, sometimes I
6	wonder with the situation you guys had with the
7	State and some of the things you had to go
8	through, I wonder why you're still pursuing it.
9	But overall, I think given the
10	comments by staff and the Petitioner, this
11	makes the most sense. We're talking about
12	there is no public road in the vicinity; and
13	not approving this would jeopardize the
14	entire development; which is obviously not
15	in the best interest of the City's
16	residents, or the surrounding areas
17	residents, to be quite frank.
18	I mean, I can go on and on,
19	and I'm sure if a Motion is appropriate I
20	would do that. But I'll turn it over at
21	this time. Obviously, I'm in support.
22	MEMBER SANGHVI: Thank you.
23	Anybody else?
24	MEMBER KRIEGER: I have

1	question.
2	(Unintelligible) medical
3	facility and it's a ring road, would
4	residents of Novi or people that are staying
5	at the motel be able to walk along the
6	sidewalk around it, since like the Heart
7	Association (unintelligible) walking around
8	it?
9	MR. ADAMS: There's no
10	restriction on that.
11	Rich?
12	MR. ABBOTT: (Unintelligible)
13	your question said, (unintelligible) health
14	campus, because we're not just building a
15	hospital facility (unintelligible) building
16	something even more unique than a health
17	campus. And so we want to encourage people
18	to walk. (Unintelligible) them to walk. We
19	have sidewalks along Beck at Grand River.
20	And along the ring road, we
21	have developed an adjacent nature trail.
22	(Unintelligible) different walking
23	environment than just walking on the
24	sidewalk, (unintelligible) area be nice

1	(unintelligible.)
2	And then as we finish the
3	development of the (unintelligible) area,
4	(unintelligible) so (unintelligible) we want
5	to walking by people there (unintelligible)
6	healthy work life.
7	MEMBER SANGHVI: Thank you.
8	MR. SCHULTZ: Mr. Chair?
9	MEMBER SANGHVI: Yes,
10	Mr. Schultz?
11	MR. SCHULTZ: (Unintelligible)
12	maybe have the gentlemen follow-up on. It's
13	actually a very good one, and I think asked for
14	more than that. (Unintelligible) I think the
15	question was, you know, is there a road that
16	people, the public, generally, is going to be
17	permitted to enter upon (unintelligible) vehicle.
1.8	So in other words, is it open to the public, even
19	though it's owned by the hospital.
20	I think that's really the
21	question (unintelligible) looking for an
22	answer to.
23	MR. ABBOTT: There's no
24	(unintelligible) from entering the site and

1	using the road. I just we don't want
2	them walking in the road. That's not
3	(unintelligible) issue. We have walking
4	paths, and they have (unintelligible.)
5	MR. SCHULTZ: There's no
6	intention to have restricted access or gates
7	there or anything like that. It's going to look
8	and function and feel like a public road.
9	MR. ABBOTT: That's correct
10	yep.
11	MEMBER SANGHVI: Thank you.
12	MEMBER KRIEGER: I will be
13	approving it, also.
14	Thank you.
15	Thank you.
L 6	Yes, Mr. Fischer.
L7	MEMBER FISCHER: Does that
18	mean I can avoid the light over there by
9	going through? Just saying.
20	If there is no further
21	discussion, I would like to make a Motion,
22	but I have a question.
23	Is it more appropriate to do
24	them separately (interposing)

1	(unintelligible) do them all at once?
2	MR. SCHULTZ: I think it's
3	appropriate to do three separate Motions, but the
4	Motion for the second two could refer to the
5	conditions and reasons for the first.
6	MEMBER FISCHER: Okay.
7	In that case, without further
8	adieu as soon as I find the case
9	number I would move that we grant the
10	variance requested in Case Number: 06-086,
11	filed by Providence Hospital and Medical
12	Centers, Incorporated, LLC, due to the fact
13	that the Petitioner has met the burden of
14	proof of practical difficulty in this case;
15	in the sense that we approve that no public
16	road is located in the vicinity of the
17	subject property; not granting the variance
18	would jeopardize the entire development,
19	which is not in the best interest of the
20	City or it's residents or surrounding
21	residents; enforcement of the Ordinance will
22	delay, eliminate job opportunities, which is
23	not in the best interest of the
24	City of Novi; assuming all cost associated

1	with the road.
2	Providence is actually
3	providing significant economic benefit to
4	the residents and Government agencies
5	involved; and granting the requested
6	variance will not substantially impair the
7	intent or purpose of the Ordinance or the
8	master plan.
9	And I would also state that
10	this Ordinance is subject to the following
11	conditions: The completion of the land
12	division through the City's Assessor's
13	office, as well as confirmation by the City
14	Attorney's office of the necessary cross
15	access easements for purposes of the ring
16	road.
17	Lastly, I would request that
18	this case, as well as this Motion and this
19	decision be sent to the Members of the
20	Ordinance Review Committee to see if ZBA's
21	review in this case could be something
22	looked at for possible Ordinance change.
23	MEMBER BAUER: Second.
24	MEMBER SANGHVI: Motion has been

1	made and seconded.
2	MR. SCHULTZ: Just one thing.
3	(Unintelligible) very
4	comprehensive Motion. Just to confirm that
5	the access agreements include road
6	maintenance obligations, stop signs, things
7	like they do, but just so that's clear,
8	we'll be looking at that, too, to make sure.
9	MEMBER FISCHER: City Attorney's
10	Office will be?
11	MR. SCHULTZ: Yes, sure.
12	And with regard to cross
13	access easement.
14	MEMBER FISCHER: I would amend
15	my Motion regarding the City Attorney's Office,
16	to reflect Mr. Schultz' comments, as well.
17	MR. SCHULTZ: Thank you.
18	MEMBER FISCHER: I thought I had
19	it.
20	MEMBER SANGHVI: (Unintelligibl
21	e) also to (unintelligible) statement that we've
22	been assured that the private road will remain
23	private.
24	MR. ADAMS: If that's the

1	pleasure of the Board, you can say that.
2	MEMBER FISCHER: I'm not sure
3	I would feel comfortable doing that. I
4	mean, that's I'd feel comfortable
5	that's more of a City Council issue, that's
6	for them to decide. That's what they get
7	paid the big bucks to do.
8	MEMBER SANGHVI: (Unintelligibl
9	e) stating the fact, because Tom (unintelligible)
10	That's all I'm talking about.
11	MEMBER FISCHER: Also with the
12	assumption and the fact that currently there's no
13	intention to turn this into a public road, as a
14	matter of fact of our findings, as well.
15	MEMBER SANGHVI: Thank you.
16	All right.
17	MEMBER BAUER: Second.
18	MEMBER SANGEVI: As Motion has
19	been made and seconded.
20	Any further discussion?
21	Will you please call the roll.
22	ROBIN WORKING: Member Fischer?
23	MEMBER FISCHER: Aye.
24	ROBIN WORKING: Member Gatt?

1	MEMBER GATT: Aye.
2	ROBIN WORKING: Member Krieger?
3	MEMBER KRIEGER: Aye.
4	ROBIN WORKING: Member Shroyer?
5	MEMBER SHROYER: Just a second.
6	I'm making sure everything I had marked down here
7	is in the notice Motion, please.
8	Yes.
9	ROBIN WORKING: Member Sanghvi?
10	MEMBER SANGHVI: Yes.
11	ROBIN WORKING: Member Bauer?
12	MEMBER BAUER: Yes.
13	ROBIN WORKING: Motion passes
14	six-zero for approval of 06-086, 06-087, and
15	06-088.
16	No?
17	MEMBER FISCHER: No.
18	MEMBER SANGHVI: That's just one
19	Motion. We make a second Motion for the second
20	case and a third one for the third case.
21	ROBIN WORKING: So I will call
22	roll for 06-087.
23	MEMBER FISCHER: If I may, I'll
24	make another Motion for the second, and then

1	we'll do the roll call.
2	ROBIN WORKING: Okay.
3	MEMBER FISCHER: I would move
4	that in Case Number: 06-087, filed by Providence
5	Hospital and Medical Centers, Incorporated, and
6	J.W Hotels be granted, given the Petitioner has
7	established practical difficulty with the
8	comments and findings of facts and conditions
9	related to Case Number: 06-086.
10	MEMBER SHROYER: Support.
11	MEMBER SANGHVI: Motion has been
12	made and seconded.
13	No further discussion, will
14	you please call the roll for this Motion.
15	ROBIN WORKING: Member Fischer?
16	MEMBER FISCHER: Aye.
17	ROBIN WORKING: Member Gatt?
18	MEMBER GATT: Yes.
19	ROBIN WORKING: Member Krieger?
20	MEMBER KRIEGER: Aye.
21	ROBIN WORKING: Member Shroyer?
22	MEMBER SHROYER: Yes.
23	ROBIN WORKING: Member Sanghvi?
24	MEMBER SANGHVI: Yes.

1	ROBIN WORKING: Member Bauer?
2	MEMBER BAUER: Yes.
3	ROBIN WORKING: Motion passes
4	six-zero.
5	MEMBER SANGHVI: Thank you.
6	Third one.
7	MEMBER FISCHER: Thank you,
8	Mr. Chair.
9	I would move that in Case
10	Number: 06-088, filed by Providence
11	Hospital and Medical Centers, Incorporated,
12	that we grant the Petitioner's request due
13	to the Petitioner has established practical
14	difficulty with the findings of fact and
15	conditions put in place in Case: 06-086
16	being a part of this Motion.
17	MEMBER BAUER: Second.
18	MEMBER SANGHVI: Motion has been
19	made and seconded.
20	Will you please call the roll
21	ROBIN WORKING: Member Bauer
22	seconded?
23	MEMBER SANGHVI: Yes.
24	ROBIN MORKING. Thank you