

MICHIGAN CAT CATHERINE DRIVE ACCESS PARCEL JZ21-22

MICHIGAN CAT CATHERINE DRIVE ACCESS PARCEL JZ21-22 WITH REZONING 18.734

Public hearing at the request of Michigan CAT for initial submittal and eligibility discussion for a Zoning Map amendment from Light Industrial (I-1) to General Industrial (I-2) with a Planned Rezoning Overlay. The subject site is approximately 5.29 acres of a 32.39 acre property and is located on the east side of Novi Road and north of Catherine Industrial Drive (Section 23). The applicant is proposing to use the site for outdoor storage for construction equipment related to Michigan CAT's shore and pump operations.

Planning Commission's opportunity to Comment on the request (No Motion Needed)

The Planning Commission shall <u>offer comments on whether the conditions and benefits of the</u> <u>proposed project meet the standards below</u>.

As stated in the newly amended PRO Ordinance, in order to be eligible for the proposal and review of a rezoning with PRO, an applicant must propose a rezoning of property to a new zoning district classification, and must, as part of such proposal, propose clearly-identified site-specific conditions relating to the proposed improvements that,

- (1) are in material respects, more strict or limiting than the regulations that would apply to the land under the proposed new zoning district, including such regulations or conditions as set forth in Subsection C below; and **(Part One)**
- (2) constitute an overall benefit to the public that outweighs any material detriments or that could not otherwise be accomplished without the proposed rezoning. (Part Two)

(See attachment for Full text, including Subsection C)

PART 1: <u>With respect to the standard of clearly-identified site-specific conditions that are more</u> strict or limiting than the regulations that would apply to the land under the proposed new zoning <u>district:</u>

- A. The permitted use of the site will be limited to the outdoor storage of construction equipment related to shoring and pump operations, which will exclude all other uses listed in the General Industrial (I-2) Zoning District.
- B. A 20-foot access aisle easement is provided across the length of the site from the emergency access gate off Catherine Industrial Drive to an existing gate on Michigan CAT's property, which will keep the site clear for emergency services to access the property and will help maintain the site traffic flow.
- C. No permanent structures shall be constructed on this portion of the site, which will be consistent with the proposed use of the property.

- D. No signage shall be permitted on this portion of the site, which will be consistent with the proposed use of the property.
- E. Any additional items identified throughout the process, which will be further detailed as the request moves forward.
- F. (Additional conditions here if any)

PART 2: <u>With respect to meet the standard of constituting an overall benefit to the public that</u> outweighs any material detriments or that could not otherwise be accomplished without the proposed rezoning:

- A. The applicant is proposing to provide additional landscaping along the Novi Road frontage of the Michigan CAT property, which will help to beautify the most visible section of the property.
- B. The applicant is proposing to provide a breakaway gate made of decorative material along the emergency access on Catherine Industrial Drive instead of a standard breakaway gate, which will increase the aesthetic appearance of the site.
- C. The applicant is proposing to provide a historical marker commemorating the history of the site within the City of Novi, which will be further detailed as the request moves forward. *This proposal will provide an increased historical relevance and awareness of the site.* Staff has requested more information regarding this proposed benefit.
- D. (Additional conditions here if any)

<u>Types of More Strict or Limiting PRO Conditions – Comments Requested for the Initial Review of</u> <u>Eligibility</u>

The Zoning Ordinance describes the following conditions that may be more strict or limiting or provide public benefit to determine the eligibility to the proposed project. Planning Commission commentary on these items is requested.

Examples of more strict/limiting PRO Conditions (Section 7.13.2.C.ii.b)	Included	Notes for JZ21-22 Michigan CAT Catherine Drive Access Parcel
(1) Establishment of development features such as the location, size, height, area, or mass of buildings, structures, or other improvements in a manner that cannot be required under the Ordinance or the City's Code of Ordinances, to be shown in the PRO Plan.	2C	A historical marker is a development feature that cannot be required under city ordinances. Storage area fence and landscape screening locations established by PRO Plan layout.
(2) Specification of the maximum density or intensity of development and/or use, as shown on the PRO Plan and expressed in terms fashioned for the particular development and/or use (for example, and in no respect by way of limitation, units per acre, maximum usable floor area, hours of operation, and the like).	1C	No permanent structure shall be constructed on this portion of the site.

(3) Provision for setbacks, landscaping, and		The proposed improvement of
other buffers in a manner that exceeds what	2A	landscaping along the Novi Road
the Ordinance of the Code of Ordinances can	ZA	frontage is not a requirement of
require.		the development.
(4) Exceptional site and building design,		The proposed decorative
architecture, and other features beyond the		improvement of the emergency
minimum requirements of the Ordinance or	2B	access breakaway gate includes
•		
the Code of Ordinances.		this condition.
(5) Preservation of natural resources and/or		
features, such as woodlands and wetlands, in		
a manner that cannot be accomplished		
through the Ordinance or the Code of		
Ordinances and that exceeds what is		
otherwise required. If such areas are to be		
affected by the proposed development,		
provisions designed to minimize or mitigate		
such impact.		
(6) Limitations on the land uses otherwise		
allowed under the proposed zoning district,		The use of the site is limited to the
including, but not limited to, specification of	1A	outdoor storage of construction
uses that are permitted and those that are not		equipment related to shoring and
permitted.		pump operations.
(7) Provision of a public improvement or		
improvements that would not otherwise be		
required under the ordinance or Code of		A biotorio al populario a public
Ordinances to further the public health, safety,		A historical marker is a public
and welfare, protect existing or planned uses,	00	improvement that would not
or alleviate or lessen an existing or potential	2C	otherwise be required under city
problem related to public facilities. These can		ordinances and promotes the
include, but are not limited to, road and		welfare of the community.
infrastructure improvements; relocation of		
overhead utilities; or other public facilities or		
improvements.		
(8) Improvements or other measures to		Vehicular access to this portion of
improve traffic congestion or vehicular		
movement with regard to existing conditions	1B	the site will be limited and only
or conditions anticipated to result from the		emergency access is allowed
development.		from Catherine Industrial Drive.
(9) Improvements to site drainage (storm		
water) or drainage in the area of the		
development not otherwise required by the		
Code of Ordinances.		
		No signage is proposed on this
		portion of the site, except for the
(10) Limitations on signage.	1D	offer to provide a historical
	U I	
		marker in a location to be
		determined.
(11) Creation or preservation of public or		
private parkland or open space.		
(12) Other representation, limitations,		
improvements, or provisions approved by the		
City Council.		

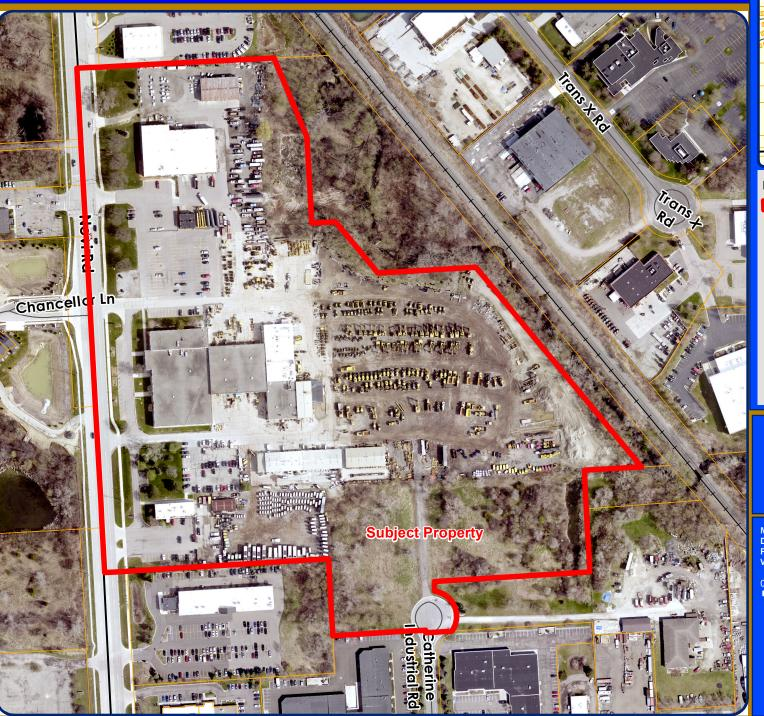
DEVIATIONS

The proposed PRO Concept Plan includes the following ordinance deviation requests:

- A. Engineering deviation from Section 11-239 of the Code of Ordinances for not providing pavement as the proposed parking area material (asphalt millings are being provided in lieu of pavement), as the proposed site is being used for storage purposes only and the drainage of the site is being sufficiently improved.
- B. Engineering deviation from Section 11-239 of the Code of Ordinances for not providing curbing in the proposed parking area, as the proposed site is being used for storage purposes only and the drainage of the site is being sufficiently improved.
- C. Engineering deviation from Section 11-239 of the Code of Ordinances for not providing striping in the subject area, as the proposed site is being used for storage purposes only, not parking.
- D. Landscape deviation from Section 5.5.3.B of the Zoning Ordinance for not providing canopy and subcanopy trees along Catherine Industrial Drive (a line of densely planted junipers is provided in lieu of the canopy and subcanopy trees), as the required trees would not provide as much screening as the proposed landscaping would.
- E. Landscape deviation from Section 2.h and t. of the Landscape Design Manual for not providing the required tree diversity, as the heavy use of evergreens to provide necessary screening is proposed and there is a lack of suitable evergreen species available for use in Michigan.
- F. (Additional conditions here if any)

<u>MAPS</u> Location Zoning Future Land Use Natural Features

JZ21-22 MI CAT PRO CONCEPT LOCATION





LEGEND Subject Property



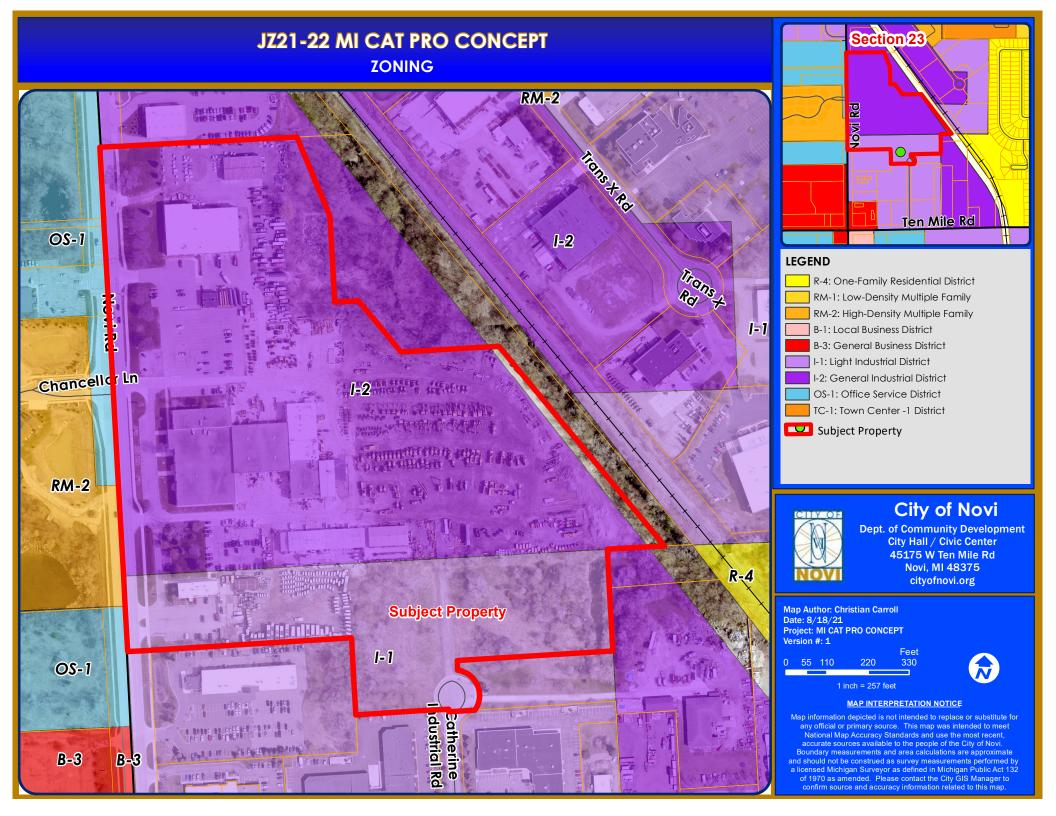
City of Novi

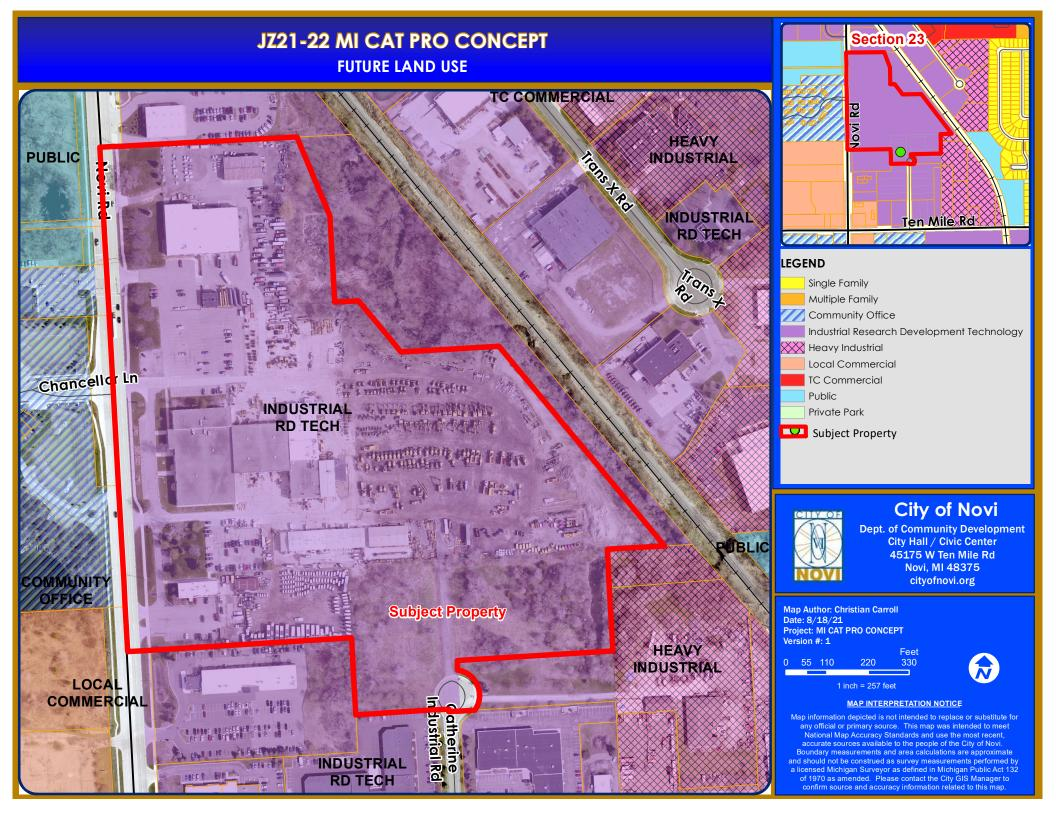
Dept. of Community Development City Hall / Civic Center 45175 W Ten Mile Rd Novi, MI 48375 cityofnovi.org

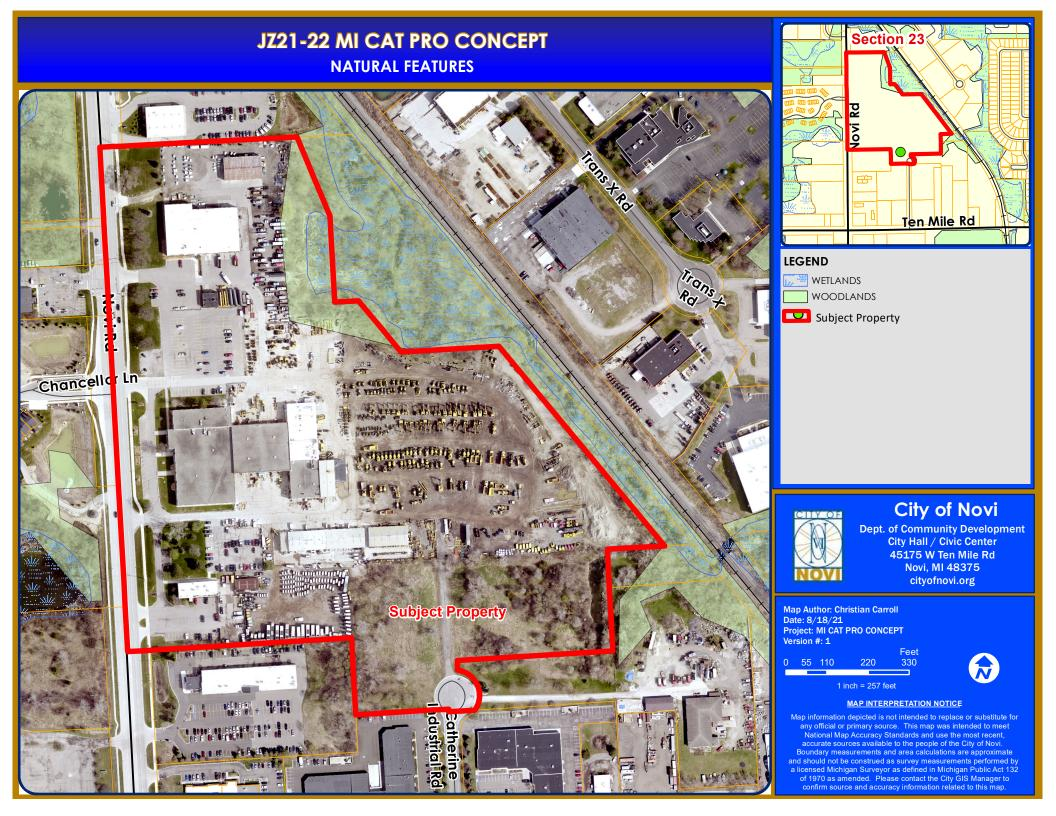




Map information depicted is not intended to replace or substitute for any official or primary source. This map was intended to meet National Map Accuracy Standards and use the most recent, accurate sources available to the people of the City of Novi. Boundary measurements and area calculations are approximate and should not be construed as survey measurements performed by a licensed Michigan Surveyor as defined in Michigan Public Act 132 of 1970 as amended. Please contact the City GIS Manager to confirm source and accuracy information related to this map.







PRO CONCEPT PLAN

(Full plan set available for viewing at the Community Development Department.)



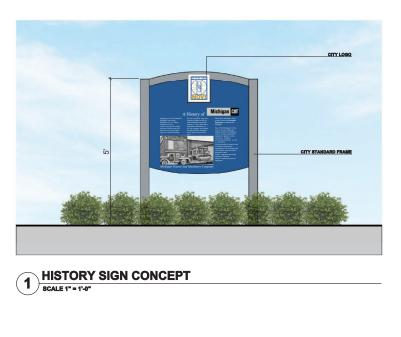
November 10, 2021

Illustrative Site Plan Michigan CAT - PRO





deakplanningdesign.com



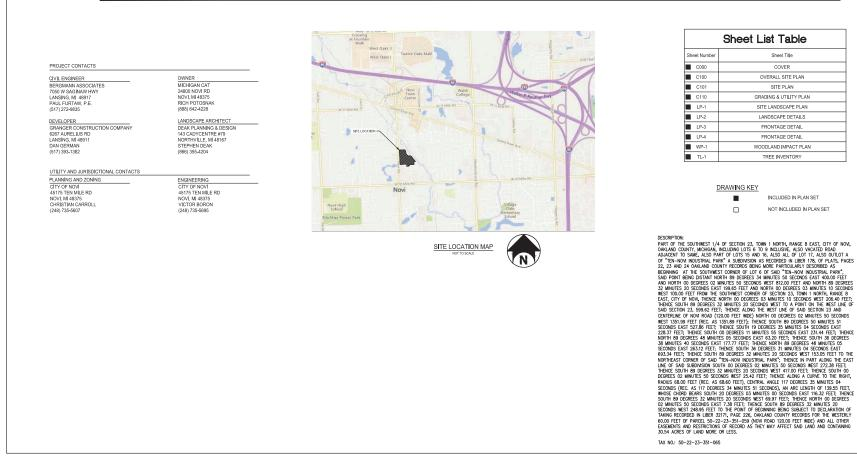
Copper and water menny - George LL

 revisions:
 STEP PLAN APPROVAL 0505621
 RVSID PER CAMITS 052121
 RVSID PER CAMITS 061421
 deteit Ille:
 SIGN CONCEPT

MacAllister Machinery C 6300 Southeastern Ave Indianapolis, IN 46203 317.545.2151

project no. 162109 sheet no. LP-3

DEVELOPMENT PLANS FOR PROPOSED **MICHIGAN CAT** NOVI PUMP & SHORING MAINTENANCE 24800 NOVI ROAD NOVI, MICHIGAN 48375



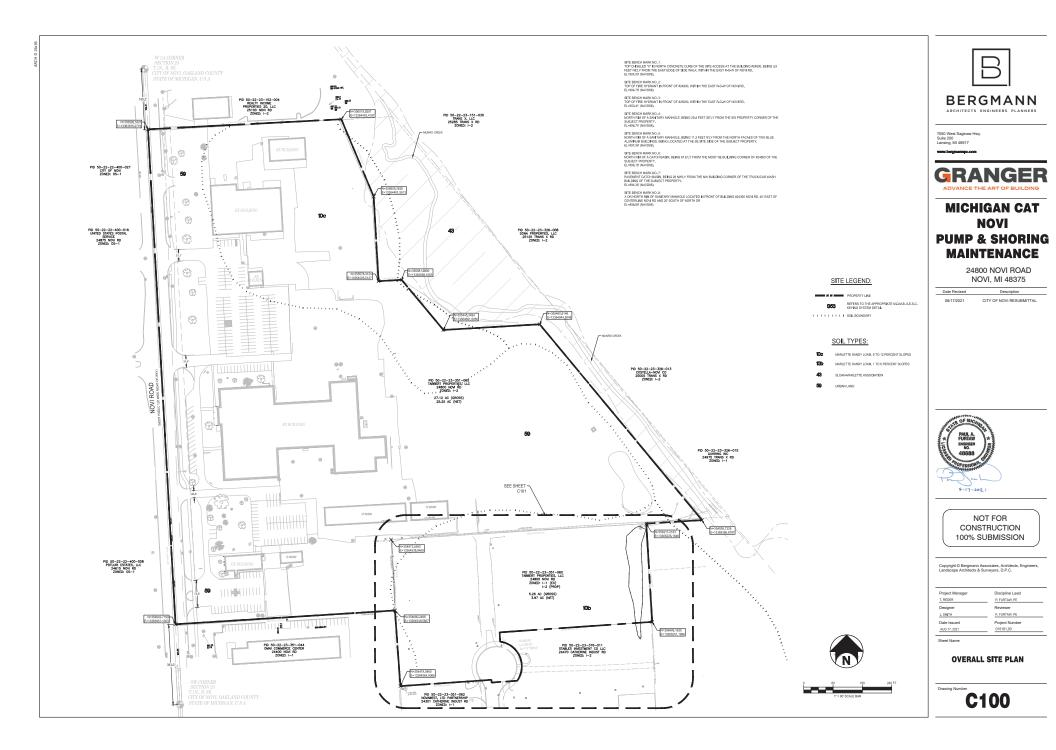
BERGMANN ARCHITECTS ENGINEERS PLAF 7050 West Saginaw Hwy Suite 200 Lansing, MI 48917 GRANGER ADVANCE THE ART OF BUIL **MICHIGAN CAT** NOVI **PUMP & SHORING** MAINTENANCE 24800 NOVI ROAD NOVI, MI 48375 Date Revised Descriptio CITY OF NOVI PESI IBMITTA 08/17/2021 09/16/2021 CITY OF NOVI RESUBMITTAL NOT FOR CONSTRUCTION 100% SUBMISSION

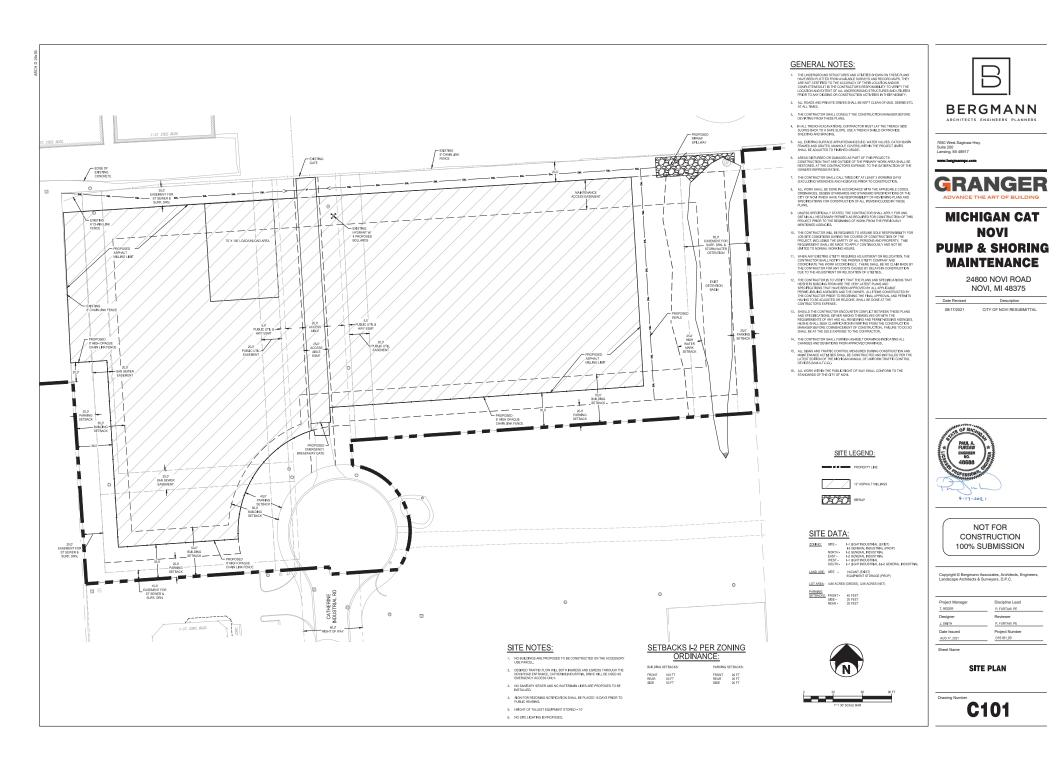
> Copyright @ Bergmann Associates, Architects, Engineer Landscape Architects & Surveyors, D.P.C.

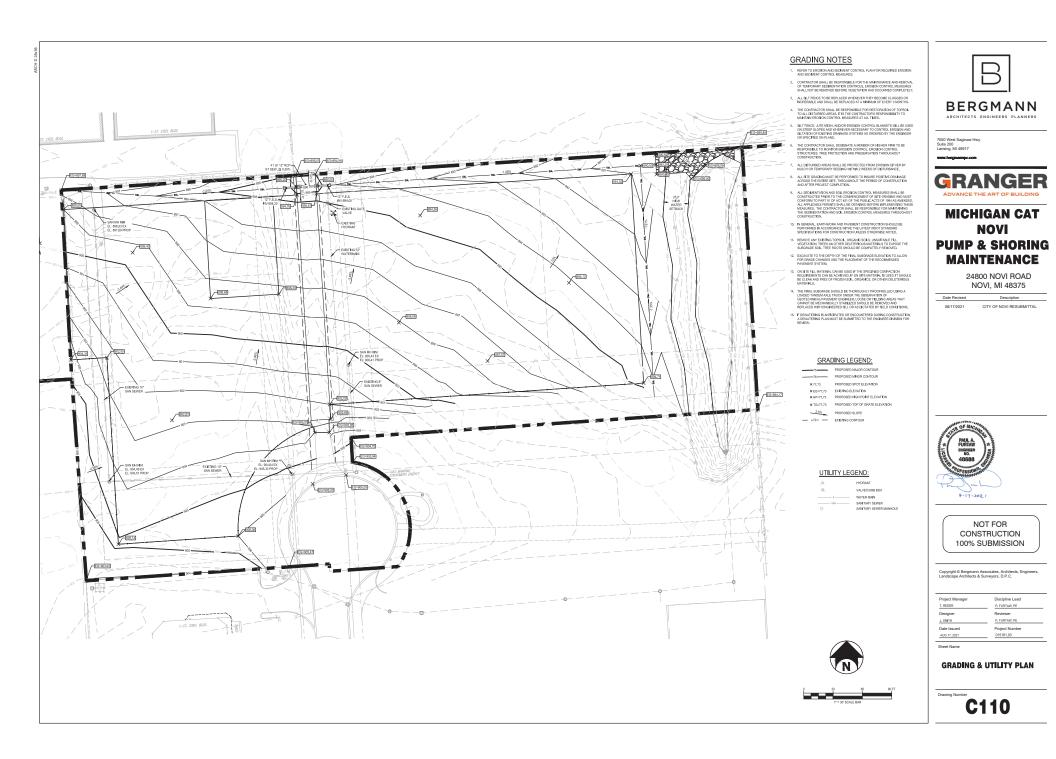
Project Manager	Discipline Lead
T. REDER	P. FURTAW, PE
Designer	Reviewer
J. SMITH	P. FURTAW, PE
Date Issued	Project Number
AUG 17, 2021	015181.00

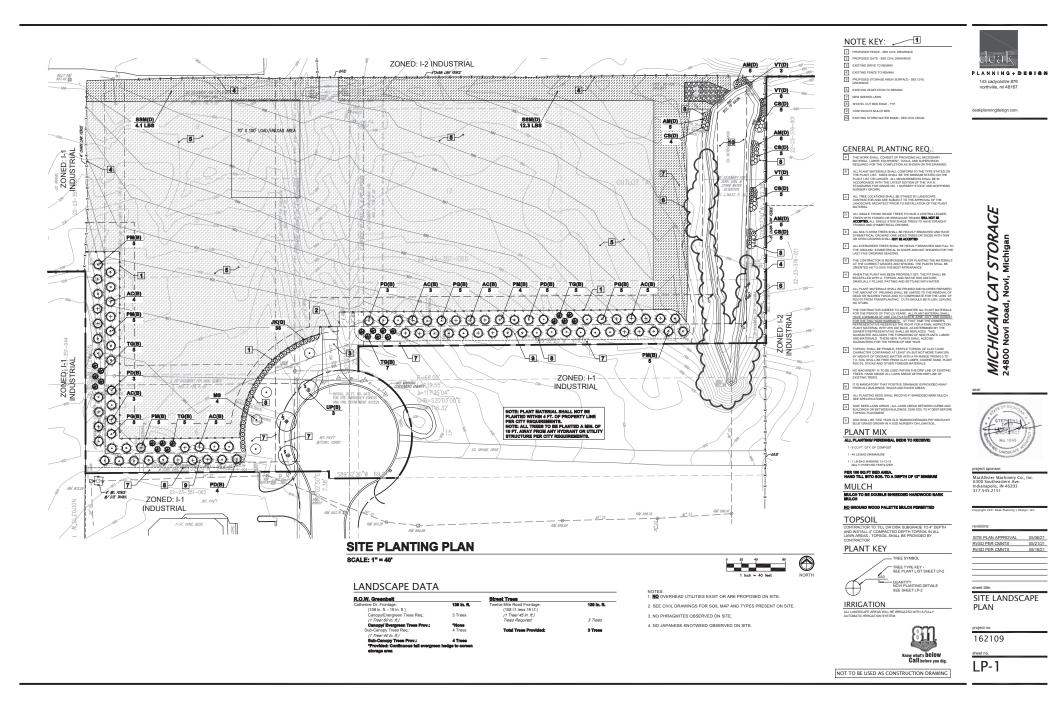
COVER











NOVI PLANTING DETAI	S							
ADD Larger (1) and the second			VARES		Lide B Statu	3 STAKES FOR THEE MAD	1	deak
STAKENG (2/1916 LOCATION	METAL LOGI			MOTES INUME AS SPECIFIED STAME 3 UMBERT STEMS, IF INUE MORE THEM 3 UNDERS SET THEE STAMES VERTICAL I AT SAME HEIGHT.	THEX IBD	dilla.	A. A.	PLANNING + DESIGN 143 cadycentre #79 northville, mi 48167
21-37 WEEK RECT-CARE WILLING ON PROFESSION OF PROFESSION O	RANTING I	IDTURE, AS SPECIFIED		HOLIND TO FORM SALVER -			Ther (ser section)	
BATTAG DETAG.		PERE		POTRIAL AL INFERIOR AND POTRIAL CONTINUES AND ROUTING CONTINUES AND ROUTING ROUTING AL PROPERTY PART POTTINE AL INFORMATION	HART HERE	AN I	- srm.	deakplanningdesign.com
TREE STAKING DETAIL				SCAUPY TO 4" DEPTH AND RECOMPACT STAKES TO EXTEND 12" RELD TALE FRT IN UNCESTURIED GROUND		Suspend	y .	
NOTE. SPREED PARS, BOAR SPARS (BOARS) TO TOPORE AND	NOTE GUY ENERGE HEDGYT, STN BELOW 12' H STANZ THEE	EEN TREES ADOVE 12 HE EVERCHEIN TREE EEGER. SAT TREST BOWKON	NOTE: TO PROVE CARDE AS TO PORE OPPORTUGE CARDE AS TO PORE OPPORTUGE CARDENATION OF THE OPPORTUGE NUMER THOMAS ADAPTION OF THE OPPORTUGE NUMER THE OPPORTU	MUL NOTE: REMOVE ROOT TO EXPOSE THE ROOT BASE OF TRUNK, MIN. FROM ROOT FLARE.	TI-STEM	TREE PLANT	FING DETAIL	
002004.2014.2017.111098 00207.111097 00207.111007 00207.1110000000000000000000000000000000	 NILON DE P ALLON POR PLOONS OF REMOVE APT 2" X 2" HARD 	CARTIC STRAFS SCHE HERMAN THE TREE. THE TREE. THE TREE.	CAY SOL AROAL ON HOT INNE TERMINAL LANCER HAN CAY KAN DR BROKEN HANCHEL ERROR ALL TROPS INTERNAL	NOTE: GUY DECEMONS THES NEXT POIN STAND DECEMONS THE SOLOW P ON	5	ANTRA.	BOTTS THE SHALL BOAR SAME HELKTON TO FREEN BRACE AS IT TO AR ON DEAL OR ALL OF ALL OF TO ARE THAN TRUES (SHAP) OF TO FF ANNO DEAL OF ALL OF TO FF	
NULLY 12 (CONTENTS SERVICE) HINTONS - HINTONS	IS IN THE ADDRESS	TO DRIVE STANDS A TO UNDESTURIED TSIDE RECORDALL BR ONE IEAR,	NATES AND OTHER ANTIDALS THE ARE UNBOINTING COMD Sound Streams	START THESE AT FORT BRINCH USING 7-17 WILE OUT UN- IN-SID OF NATURE STRATS, AULON FOR SOME HOUSING, REDOKE AFTER ONE HOUSING, REDOKE AFTER ONE HOUSING, PLAT: AND HOUSING STRATS, HE	- All		LANGE MALE, DO VALLE TA M ANY CAP SOIL AREAS. DO NOT PRUNE TERMEN, LADER, PRUNE OK, DEAL OR BOARD BRANCHES.	
Real metrors, House laws 15 and 16 a	MULCH 5° DE MADINICOD COLOR, LEM SOLLAT SHO MOUND EAU	TTH WITH SHEEDOED MAK MATSA N C 7 CRCLI OF MAE E OF THEE THUNK TH TO RORH SALCER	Average Internation	IF P AND UNDER THE UPDATES		X	NATION NO CINER HATERALS THE ARE RECOVER ON COLD	Ŀ
CONTROLS CONTROLS	REPORT ALL INVERTIGATION RECEIPTION LOT OF THE R	NON-BLODIGA-KANALE	THEF HT = 3 + AND PLANTING PET BOOTSALL WETH BUES INCOMPACT BALE OF TO 4" DEFIN.	HARENOOD SHID, NATURAL IN COLDS, LENK IT COLCA OF NAU SOIL AT BOOD OF THE TRUNK. HOURD ENTER TO FORM GALOR		2	PLANTING HOTTING HIGHOTOGE HIR STRE CONSTITUENT AND REQUIREMENTS OF THE REALT HIGHER,	340
INCH TOP/OF THE ROCTING. AND TO POPULATION DETAIL	NOTE: REI TO EXPOS BASE OF 1 FROM RO	EVERGREEN MOVE ROOT BALL SON SE THE ROOT FLARE A TRUNK. MIN 6 INCHES OT FLARE.	TREE PLANTING DETAIL	HATERIAL COPPLETE/VIRIAL HATERIAL CUT DOM/VIRIA IN ROCENILL CUT DOM/VIRIA IN AND FOLD DOWN BUILUP FROM SUD OF THE ROOTINAL			SCHON BLECKE AD RANDOL PT SOULD STOF OWNER MADE OF TO 47 OWNER	
			-	DEC NOTE: REMOVE ROOT TO EXPOSE THE ROOT BASE OF TRUNK MIN FROM ROOT FLARE.	CIDUOUS BALL SOL FLARE AT 6 INCHES	NOT TO SOLE	ING DETAIL	MICHIGAN CAT STORAGE 24800 Novi Road, Novi, Michigan
NOVI SPECIFICATIONS	PLAN	IT LIST	- Greenbelt					A7 lovi,
 Whitever in this Citribution landscape publishing are required or primition, they shall be planned in accordance with the approach that stamped landscape plan. All statistical primitians are shared and the statistical primitian and the installed landscapes including plant materials, mutch, staking, imgation, and sodding, must be installed and inspectively by the Citry unrich to issuance of a Temporary 	<u>QUAN.</u> 38		COMMON/ BOTANICAL NAME Ketler Juniper	8121E 6" ht.	SPEC. B&B	UNIT \$ 50.00	TOTAL \$ 1,900.00	
Minutes 1981. Obtained analysis and analysis and analysis of a particular data particular	5	SHREDDE	J. Kodenf" D HARD BARK MULCH (C.Y.)			\$ 35.00 TOTAL:		I Root
City will cash in the amount being hold for the cutstanding term and remody those berra. 3. A City representative will perform landscape inspections following a request from the developer or owner. The inspection time period is from April 15th to November 15th.	PLAN	IT LIST	- Buffer			TOTAL	• 1,010.00) MH Nov
berric. A. C. Digo constitutive will perform landscape inpedicate following a request time the analysis of the second	QUAN. 25		COMMON/ BOTANICAL NAME Concolor Fir	8-10' ht.	SPEC. BAB	UNIT \$ 375.00	TOTAL \$ 9,375.00	MIC 24800
4. The establishment period for the plant material guarantee will occur beginning at the Final Centribate of Occupancy inspection approval to 2 years from that date. All plantings shall be properly planted as to be in a healthy, growing condition at the commencement of the establishment period. At the end of the establishment period,	15		Ables concolor Black Hills Spruce Plose g. Densate'	8-10' ht.	BAB	\$ 375.00		A 24
any plantings, which are 20% dead or greater, shall be replaced. 5 Notice of installation/Miner changes: (1) The count or developer must notify the City of the installation schedule. The City may reject any material which is detective or in generally poor condition. (2) Miner changes scenario ruler material and and and and and	15	PG(B)	Pice glauce	8-10' ht.	B&B	\$ 375.00	\$ 5,625.00	seal:
 Indicage pilon may be altered upon written notification to, and written sign-off by, the City Landscape Arthheted respects, size, change, and location. (3) Minor changes due to seasonal planting problems and lack of plant availability may be approved in writing by the City Landscape Architect when there is no 	24 22		Douglas Fir Pseudotsuge mensies!	8-10' ht.	BAB	\$ 375.00 \$ 250.00	\$ 9,000.00	STATE OF MICHIONS
reduction in the quality of plant materials, no significant change in size or location of plant material, the new plant materials is compatible with the area and is the same general type(dociduous/evergreen), exhibiting same design characteristics (mature height, crown), as the material being replaced. If these otheria are not fulfilled or chances a confidence from environd into the landricane rise shall	18		Green Glant Arborvitae <i>Thuje standishil x piloste</i> D HARD BARK MULCH (C.Y.)	6' HL	BaB	\$ 250.00		* STEPHENL DETR DETR DETR DETR DETR DETR DETR DETR
<list-item><list-item><list-item><list-item><list-item><list-item><list-item><list-item><list-item><list-item><list-item><list-item><list-item><list-item><list-item></list-item></list-item></list-item></list-item></list-item></list-item></list-item></list-item></list-item></list-item></list-item></list-item></list-item></list-item></list-item>		IT I IST	- Detention Basin & S	Swala		TOTAL:	\$ 35,755.00	No. 1245 No. 1245
(c) to standard population and an end of the standard of the standard population of the standard po	QUAN.	KEY	COMMON/ BOTANICAL NAME	SIZE	SPEC.	UNIT	TOTAL	project sponsor:
the minimum plan of maintenance, the person or entity responsible for maintenance, and shall provide the procedure, authority and finance for CBy cure of treaches by the responsible entity. Such instrument shall also include provisions that all unhealthy and dead material shall be replaced within one (3) months or the set responsible months, provide under a course flot. If all months or the set responsible months.	21 24		Iriquice Beauty Chokeberry Aronie m. Triquole Beauty* Red Caler Dogwood	36" ht. 36" ht.	Cont.	\$ 50.00 \$ 50.00		MacAllister Machinery Co., Inc. 6300 Southeastern Ave. Indianapolis, IN 46203 317.545.2151
Indition, to the new repropriet participantic participantic product in the second and an landscaped areas shall be provided with sufficient water for exclusionment and long-term survival; thes stakes, guy writes and the wrap are to be removed after one writer season; plantings shall be guaranteed for two (2) growing seasons after date of the acceptance of the installation; if grass or weeds	15	VT	Comus series Balley Compact Viburnum Viburnum frilobum Balley Compact	36" ht.	Cont.	\$ 50.00	\$ 750.00	Copyright 2021 Deak Planning + Design, LLC.
exceed the height specified in Chapter 21 of the Novi Code of Ordinances, or if shrubs are allowed to obstruct vision across any portion of the sidend and the responsible party is unwilling to rectify the problem, the CHy will abate such violations and shall access the cost of such abatement measures in the manner proceed by the developer and accounce by the CCH vision instrument.	16.4 8	88M	Swale Seed Mix D HARD BARK MULCH (C.Y.)	32.2 ibe/ac	. LB8.	\$ 300.00 \$ 38.00		revisions:
 Responsibility and Certificates of Occupancy. The owner of the property subject to the requirements of this Section shall be responsible for installing and maintaining per landscaping the approved final landscape plan as specified in this Section. Where the property is occupied by a person other than the owner, the occupant 		тнет	- Street Trees			TOTAL:	\$ 8,200.00	SITE PLAN APPROVAL 05/08/21 RVSD PER CMNTS 05/21/21
shall also be registration for transmittantic. An arrest-signing work refighter periodian to this Backfor shall be branded as a site intervention for purposes of Studentic closes Studentics to be maintained on an ongoing basis by the occupant and or landowner.	QUAN.	KEY	COMMON/ BOTANICAL NAME		SPEC.	UNIT	TOTAL	RVSD PER CMNTS 08/18/21
* These requirements supersade all other planting requirements or specifications.	3		Princeton Elm Ulmus americans Princeton' Sugar Tyme Crabappia	3" Cal.	BAB	\$ 400.00	\$ 1,200.00	
	1.5		Make Sugartyme' D HARD BARK MULCH (C.Y.)	- Vel	UND	\$ 35.00		sheet title:
	1,260	SEEDED L	AWN (8.Y.)			TOTAL: \$ 3.00	\$ 2,200.00 \$ 3,780.00	DETAILS
	NOTE: 1. CONT	RACTOR TO V	ERIFY ALL PLANT QUANTITIES			(m	project no.
<u>SEED CONVERSION:</u> S.Y. = LBS./ (LBS. PER AC LE. 37.7) x 43,860 / 9	2. ANY P THE C	LANT SUBSTI	TUTIONS MUST BE APPROVED BY IG PRIOR TO INSTALLATION.					162109
5.1. = LB5.7 (LB5. FER AG. = LE 57.7) X 43,000 7 0 EXAMPLE: 56.6 (LB5.7 57.7 x 43,500 / 9 = 7,523 8.Y.	CITY F 4. DO NO	REQUIREMEN	TS. F SPECIES OF CORNUS SERICEA.			Know v Ca	what's below all before you dig.	sheet no.

SWALE MIX - INCLUDE 8150 BLANKET ENTIRE AREA brole Seed Mily ical Name

Permanent Grasse Andropogon genardii Carex comosa Carex conosa Carex kuida Carex kuida Carex vulpinoidea Elymus virginicus Glyceria striata Baniswa cimatu mi

Cilycena striata Panicum virgatum Scirpus atrovirens Scirpus cyperinus Spartina pectinata

Temporary Cover: Avena sativa Lolium multiflorum

Parbas: Alisma spo. Asclenoias incarnata Aster novae-angliae Coreopsis tripteris Eupatorium maculatum Iris viroinica Liatris sociata Lobelis cardinalis Lobelis cardinalis Lobelis cardinalis

A Bensue Cor

Action zan Aschora kan Aschora insamide Swarn Mikweed Aschora finalmi Tal Corecasis International Corecasis International Corecasis International Corecasis International Corecasis Action aschora Mancha Statistica Aschora Aschora Corecasis Aschora A

EROSION CONTROL BLANKET

Treater to a for the second se

NATIVE SEEDING MAINTENANCE During the first growing season, native areas should be moved a minimum of four times to height of about 4°-0° when the growth reaches 10°-12°. Selective herbicide applications or hand pulling may be needed to control unwanted weed populations. If a mover cannot be set high enough, a string trimmer may be used.

By the second growing season it should be apparent if some areas need reseeding. Reased or overseed as needed to provide for full coverage.

Long term management my include preacribed burning, moving, hand pulling, and selective herbidde applications. If burning is not allowed or feasible, the planting may be moved to a short height and the clippings removed in the early spring before ground making birds begin mating.

JFNew, Inc. 128 Sumet Drive Walkerton, IN 45574 574-585-2412

During the second growing season, native areas should be moved a t times to height of about 8" when the growth reaches 10"-18". Selectly applications or hand pulling may be needed to control unwanted wee

SEED MIX NOTES

Manufacturer

The asset mixes shall be applied at the specified ra Must be installed to manufacturer specification and requirements. The planting mix for the rain garden shall be 70% sharp sand and 30% compost.

Naterial and Performance Specification Sheet National Action Sheet National Statement \$150 Erosion Control Blanket The entropy the destination of the theory of the state o

multing (21 and up (5-12)) or (from the edge) as a

inimum of two e herbicide populations.

Common Name

edgeet Big Bluestern Bristly Sedge Crested Oval Sedge Bottlebrush Sedge Prairie Sedgee Mix Brown Fox Sedge Vispina Wild Rye Fowl Manna Grass Switch Grass Dark Green Rush Wool Grass Prairie Cord Grass

Common Oat Annual Rye Total

Total

12.00 2.00 1.00 2.50 4.00 8.00 1.00 2.00 2.00 0.50

3.00

360.00 100.00

1.00 2.00 0.50 1.00 0.25 4.00 1.00 0.25 0.50 0.25 0.75 1.00 1.50


0.75

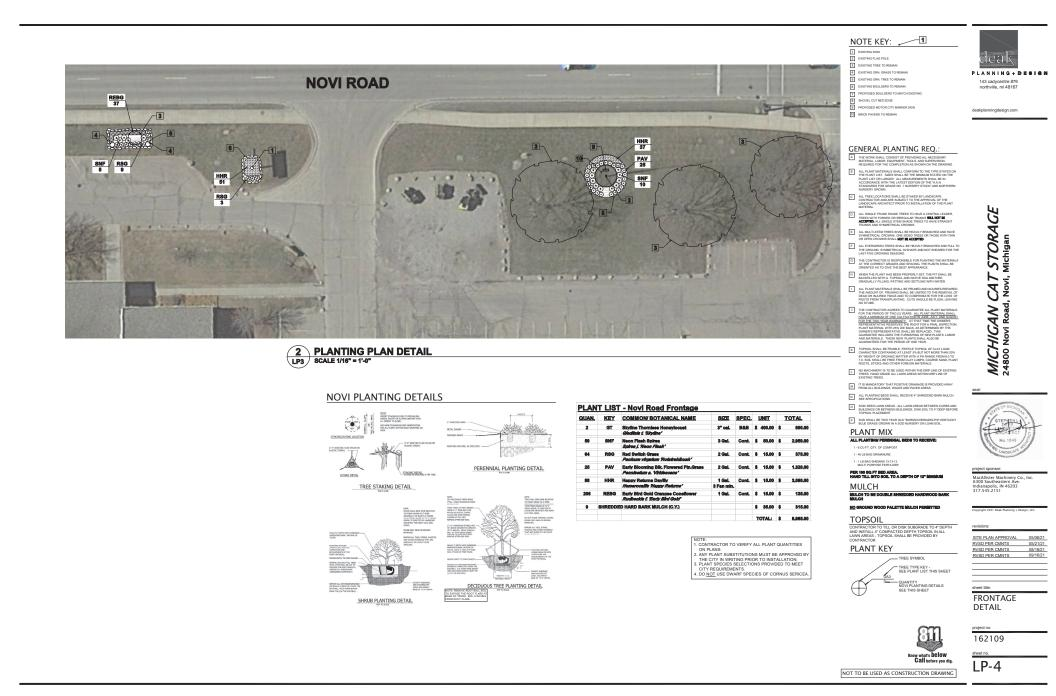
EXAMPLE: 58.6 LB8. / 37.7 x 43,560 / 9 = 7,523 8.Y.

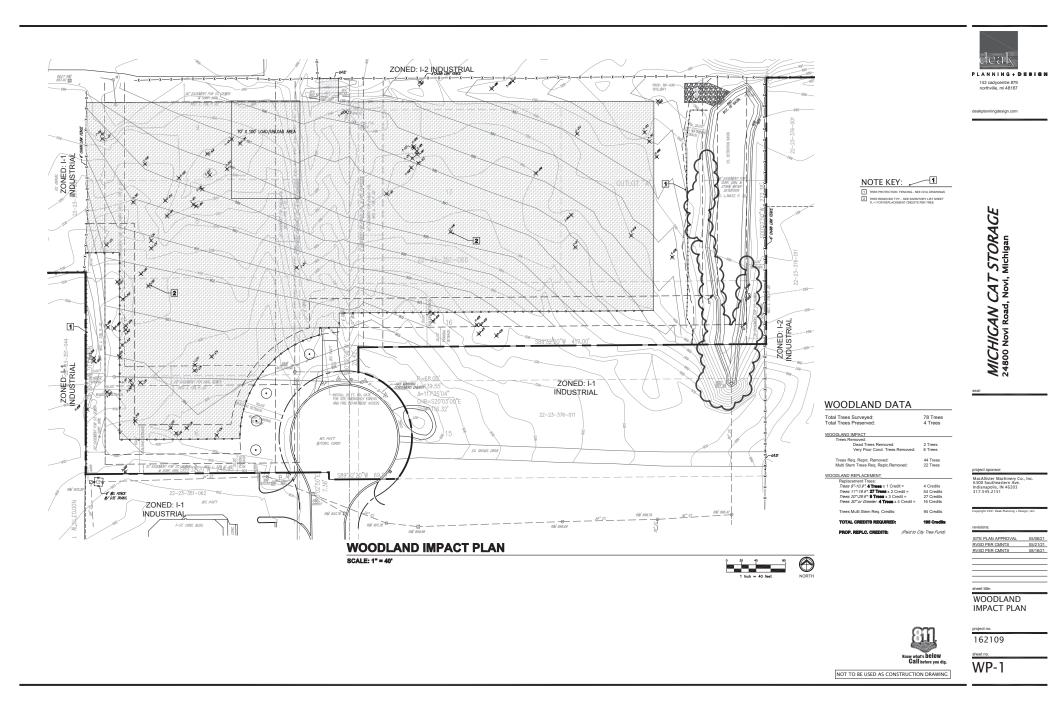
- _

LP-2

NOT TO BE USED AS CONSTRUCTION DRAWING









143 cadycentre #79 northville, mi 48167

deakplanningdesign.com

MICHIGAN CAT STORAGE 24800 Novi Road, Novi, Michigan



MacAllister Machinery Co., Inc. 6300 Southeastern Ave. Indianapolis, IN 46203 317.545.2151

SITE PLAN APPROVAL	05/06
RVSD PER CMNTS	05/21
RVSD PER CMNTS	08/18

TREE INVENTORY project no. 162109 abeet no. TL-1

233 234	10.10					Credits	Credits
234	18,16	Cottonwood	Populus deltoides	Good	R	4	
	18,13,10	Honeylocust	Gleditsia triacanthos	Good	R	5	
235	16,8	Cottonwood	Populus deltoides	Good	R	3	L
236	16,12,16	Siberian Elm	Ulmus pumila	Good	R	6	
237 238	15,16 14,8	Cottonwood Cottonwood	Populus deltoides Populus deltoides	Good Good	R	3	
238	14,0	Cottonwood	Populus deltoides	Good	R	4	
240	14,14	Cottonwood	Populus deltoides	Good	R	4	
241	13,11	Honeylocust	Gleditsia triacanthos	Good	R	4	
242	12,9	Boxelder	Acer negundo	Good	R	3	
243	12,19,15,15	Boxelder	Acer negundo	Good	R	8	
244	12,14	Boxelder	Acer negundo	Good	R	4	
245	12,14	Cottonwood	Populus deltoides	Good	R	4	
246	10,9	Boxelder	Acer negundo	Poor	R	0	
247	10,8	Boxelder	Acer negundo	Good	R	2	
248	10,8	Boxelder	Acer negundo	Good	R	2	
249	10,17	Boxelder	Acer negundo	Good	R	3	
250	10,10	Cottonwood	Populus deltoides	Good	R	2	4
251 252	40 38	Cottonwood	Populus deltoides Populus deltoides	Good Good	R		4
252	36	Cottonwood	Populus deltoides	Fair	R		4
254	33	Cottonwood	Populus deltoides	Good	R		4
255	28	Honeylocust	Gleditsia triacanthos	Good	R		3
256	24	Cottonwood	Populus deltoides	Good	R		3
257	24	Cottonwood	Populus deltoides	Good	R		3
258	22	Cottonwood	Populus deltoides	Dead	R		0
259	22	Cottonwood	Populus deltoides	Good	R		3
260	22	Cottonwood	Populus deltoides	Good	R		3
276	21	Cottonwood	Populus deltoides	Good	R		3
392	20,14	Cottonwood	Populus deltoides	Good	R	5	
465	21	Cottonwood	Populus deltoides	Good	R		3
466 467	20	Cottonwood Siberian Elm	Populus deltoides	Good	R		3
467	20	Cottonwood	Ulmus pumila Populus deltoides	Good Good	R		2
469	15	Cottonwood	Populus deltoides	Dead	R		2
403	18	Cottonwood	Populus deltoides	Good	R		2
471	18	Cottonwood	Populus deltoides	Good	R		2
472	18	Boxelder	Acer negundo	Good	R		2
473	18	Siberian Elm	Ulmus pumila	Good			
474	18	Cottonwood	Populus deltoides	Poor	R		0
475	15	Cottonwood	Populus deltoides	Good	R		2
476	15	Cottonwood	Populus deltoides	Good	R		2
477	15	Cottonwood	Populus deltoides	Good	R		2
478	15	Cottonwood	Populus deltoides	Good	R		2
479	15	Boxelder	Acer negundo	Good	R		2
480 481	15	Cottonwood Siberian Elm	Populus deltoides	Good	R		2
481	15	Cottonwood	Ulmus pumila Populus deltoides	Good Fair	R		2
483	14	Cottonwood	Populus deltoides	Good	R		2
484	14	Cottonwood	Populus deltoides	Good	R		2
485	14	Cottonwood	Populus deltoides	Good	R		2
486	14	Siberian Elm	Ulmus pumila	Good			-
487	14	Cottonwood	Populus deltoides	Poor	R		0
488	13	Cottonwood	Populus deltoides	Good	R		2
489	13	Cottonwood	Populus deltoides	Good	R		2
490	13	Siberian Elm	Ulmus pumila	Good	R		2
585	12	Siberian Elm	Ulmus pumila	Good			
586	12	Siberian Elm	Ulmus pumila	Poor			
587	12	Boxelder	Acer negundo	Good	R		2
588	12	Boxelder	Acer negundo	Good	R		2
589 590	12	Cottonwood Boxelder	Populus deltoides	Good Good	R		2
590	12	Siberian Elm	Acer negundo Ulmus pumila	Good	R		2
591	12	Cottonwood	Populus deltoides	Good	R		2
593	11	Boxelder	Acer negundo	Good	R		2
594	11	Cottonwood	Populus deltoides	Good	R		2
595	11	Cottonwood	Populus deltoides	Good	R		2
596	11	Cottonwood	Populus deltoides	Poor	R		0
597	10	Boxelder	Acer negundo	Good	R		1
598	10	Boxelder	Acer negundo	Good	R		1
599	9	Cottonwood	Populus deltoides	Good	R		1
600	8	Cottonwood	Populus deltoides	Fair	R		1
601	8	Cottonwood	Populus deltoides	Poor	R		0
602	8,23	Cottonwood	Populus deltoides	Good	R	4	
603	8,10	Cottonwood	Populus deltoides	Poor	R	0	
604	21,24	Boxelder	Acer negundo	Good	R	6	
605 606	21,10 20.20.17.12	Cottonwood	Populus deltoides Populus deltoides	Good Good	R	4	



PLANNING REVIEW



PLAN REVIEW CENTER REPORT

October 19, 2021 Planning Review

MI CAT Catherine Drive Access Parcel JZ21-22 with Rezoning 18.734

PETITIONER

Michigan CAT

REVIEW TYPE

Rezoning Request from I-1 (Light Industrial) to I-2 (General Industrial) with Planned Rezoning Overlay (PRO)

PROPERTY CHARACTERISTICS

Section	23					
Site Location		24800 Novi Rd; East of Novi Road, North of Catherine Industrial Road (Parcel 22-23-351-065)				
Site School District	Novi Comr	Novi Community School District				
Site Zoning	I-1 Light Inc	lustrial District & I-2 General Industrial District				
Adjoining Zoning	North	I-2 General Industrial District				
	East	I-1 Light Industrial, I-2 General Industrial District				
	West	I-1 Light Industrial, OS-1 Office Service, RM-2 (w/PRO) High Density Multi Family with Planned Rezoning Overlay				
	South	I-1 Light Industrial District				
Current Site Use	Michigan CAT Campus					
	North	Enterprise Rent-A-Car, Gerber Collision & Glass				
	East	Railroad Track, Industrial uses off Trans X Road				
Adjoining Uses	West	US Post Office, Emerson Park, Classic Collision Repair				
	South	Industrial/Office Uses off of Catherine Industrial Drive				
Site Size	32.39 Acres	5				
Plan Date	September	⁻ 16, 2021				

PROJECT SUMMARY

The petitioner is requesting a Zoning Map amendment for a 5.29 acre portion of a 32.39 acre property located on the east side of Novi Road and north of Catherine Industrial Drive (Section 23) from I-1 (Light Industrial) to I-2 (General Industrial). The applicant states that the rezoning request is necessary to develop the vacant site as an outdoor storage area, which is only permitted in the I-2 Zoning District as a principle permitted use. The proposed site will be used as outdoor storage for construction equipment related to Michigan CAT's shore and pump operations. The equipment will be less than eight feet tall in height and will be stored year-round. The trucks carrying this equipment are projected to increase traffic to the site by ten trucks per day from December to March and by twenty trucks per day from April to November. The site will continue to be accessed off Novi Road and will have a gate off Catherine Industrial Drive for emergency access only. The outdoor storage area is proposed to be leveled with asphalt millings and will be screened to meet the City's landscape standards at a minimum. The site will also be fenced along the south and west

October 19, 2021 Page 2 of 11

property lines by an eight foot tall opaque fence for security and storage purposes. The applicant anticipates that construction on this site will take 28 days.

PRO Option

Consistent with Section 503 of the Michigan Zoning Enabling Act (MZEA), the PRO option creates a "floating district" with a conceptual plan attached to the rezoning of a parcel. As part of the PRO, the underlying zoning is proposed to be changed (in this case from I-1 to I-2) and the applicant enters into a PRO agreement with the City, whereby the City and the applicant agree to tentative approval of a conceptual plan for development of the site. Following final approval of the PRO concept plan and PRO agreement, the applicant will submit for Preliminary and Final Site Plan approval under standard site plan review procedures. The PRO runs with the land, so future owners, successors, or assignees are bound by the terms of the agreement, absent modification by the City of Novi. If the development has not begun within two (2) years, the rezoning and PRO concept plan expires, and the agreement becomes void. In this case the property would then revert to I-1 zoning.

MASTER PLAN FOR LAND USE

The Future Land Use Map of the 2016 City of Novi Master Plan for Land Use identifies this property as Industrial Research Development Technology. As the Master Plan states, "this land use is designated for variety of office. research a and development, light industrial and warehousing uses. These uses may range from a single use site to a large mixed use complex. The area may also include facilities for office, research, development and manufacturing support services, higher education and indoor recreation." The I-1 Light Industrial District generally falls within areas planned for Industrial Research Development Technology and the I-2 General Industrial District generally falls within Heavy Industrial.

The properties to the north are identified in

the Master Plan as Industrial Research Development Technology, the properties to the east are identified as Industrial



Current Image of Subject Property

Research Development Technology and Heavy Industrial, the properties to the west are master planned for Public, Community Office, and Local Commercial, and the properties to the south are identified as Industrial Research Development Technology.

The proposal would follow objectives listed in the Master Plan for Land Use including the following:

1. <u>Objective:</u> Protect and maintain the City's woodlands, wetlands, natural water features, and open space.

Staff Comment: The applicant is proposing to preserve the drainageway to the east of the property, which helps protect the Walled Lake Branch of the Middle Rouge River Basin.

2. <u>Objective:</u> Retain and support the growth of existing businesses and attract new businesses to the City of Novi.

Staff Comment: Michigan CAT has had a campus in Novi since 1965 and the proposal to increase the usage of the site and move the shoring and pump operation to Novi site supports the growth and retainment of this business. A historical marker commemorating Michigan CAT's history in Novi is also proposed by the applicant. Please provide additional information prior to the public hearing.

- 3. <u>Objective:</u> Ensure compatibility between residential and non-residential developments.
 - a. <u>Advocacy Action Item:</u> Promote light industrial development, which provides economic value to the community, that properly safeguards neighboring homeowners.

Staff Comment: This development proposes to increase the industrial footprint in this portion of the city while limiting the use of the site to outdoor storage of shoring and pump operation equipment. In addition, the site will be well screened to the neighboring uses.

EXISTING ZONING AND LAND USE

The following table summarizes the zoning and land use status for the subject property and surrounding properties.

	<u></u>	bi subject rioperty and	Master Plan Land Use
	Existing Zoning	Existing Land Use	Designation
Subject Property (Project Area)	I-1 Light Industrial District	Vacant	Industrial research development and technology (Uses consistent with I-1 Light Industrial District)
Northern Parcels	I-2 General Industrial District	Michigan CAT Campus	Industrial research development and technology (Uses consistent with I-1 Light Industrial District)
Southern Parcels	I-1 Light Industrial District	Industrial/Office uses off of Catherine Industrial Drive	Industrial research development and technology (Uses consistent with I-1 Light Industrial District)
Eastern Parcels	I-1 Light Industrial District, I-2 General Industrial District	Railroad Track, Industrial use off Catherine Industrial Drive	Industrial research development and technology (Uses consistent with I-1 Light Industrial District) and Heavy Industrial (uses consistent with I- 2 General Industrial District)
Western Parcels	I-1 Light Industrial District	Michigan CAT Campus (South Building) & Classic Collision Auto Repair Center	Industrial research development and technology (Uses consistent with I-1 Light Industrial District)

Land Use and Zoning: For Subject Property and Adjacent Properties

COMPATIBILITY WITH SURROUNDING LAND USE

The surrounding land uses are shown in the above chart. The compatibility of the proposed rezoning with the zoning and uses on the adjacent properties should be considered by the Planning

Revised PRO Concept Plan: Planning Review

Commission in making the recommendation to City Council on the rezoning request. In particular, the Planning Commission should review the plan carefully to ensure that negative impacts (such as noise and lighting) are minimized and mitigated to protect the residential properties to the west and light industrial businesses to the south.



Zoning

DEVELOPMENT POTENTIAL

The portion of this parcel proposed to be rezoned is currently vacant. Development under either the current I-1 zoning or the proposed I-2 zoning could result in the construction of fairly similar uses, but the outdoor storage of equipment is only permitted in the I-2 district. Uses permitted in the I-1 zoning district that are not allowed in the I-2 district includes outdoor space for parking of licensed rental motor vehicles. Uses permitted in the I-2 district that are not allowed in the I-2 district that are not allowed generating plants, <u>outdoor storage yards</u>, commercial sale of new & used heavy trucks & heavy off-road construction equipment, additional production and manufacturing uses, indoor tennis courts, roller skating rinks, and ice-skating rinks, auto engine & body repair shops, lumber & planing mills, motor freight terminals & trucking facilities, and ready-mix or transit mix concrete operations. Through the PRO process, the applicant and the city would agree to restrict the I-2 use allowed to the outdoor storage of shoring and pump operation equipment related to construction. Any other uses typically permitted in the I-2 district would not be permitted within the terms of the PRO Agreement.

COMPARISON OF ZONING DISTRICTS

The following table provides a comparison of the current and proposed zoning development standards. The applicant is requesting a change of districts from the existing I-1 Light Industrial to I-2 General Industrial. The types of uses allowed in these districts have some overlap, although they also differ in important ways. The proposed I-2 district allows a maximum building height of up to 60 feet compared to the 40 feet allowed in the I-1 district. The building setbacks in the I-2 district are much wider than the I-1 standards. Parking setbacks are slightly wider in the I-2 district. However, the terms of the PRO Agreement may be more restrictive than what could otherwise be allowed under I-2 zoning. For instance, the applicant is not proposing any structures and is restricting the use allowed to outdoor storage of construction equipment.

I-1	I-2
(Existing)	(Proposed)

JZ21-22 MI CAT Catherine Access Parcel PRO Revised PRO Concept Plan: Planning Review

Г		
	Principle Permitted Uses	Principle Permitted Uses
	1. Professional office buildings,	1. Heating and electric power
	offices and office sales and	generating plants
	service activities 2. Accessory buildings, structures	 Outdoor storage yards Commercial sale of new and used
	and uses customarily incident to	heavy trucks and heavy off-road
	the above permitted uses	construction equipment
	3. Public owned and operated	4. Any of the following production or
	parks, parkways and outdoor	manufacturing uses subject to
	recreational facilities	Section 4.57:
	4. Public or private health and fitness	a. Junkyards
	facilities and clubs	b. Incineration of garbage or
	5. Medical offices, including	refuse
	laboratories and clinics	c. Blast furnace, steel furnace,
	The following uses are subject to Section	blooming or rolling mill
	4.45:	d. Manufacture of corrosive acid
	6. Research and development,	or alkali, cement, lime,
	technical training and design of	gypsum or plaster of paris
	pilot or experimental products	e. Petroleum or other
	7. Data processing and computer centers	inflammable liquids, production, refining, or
	8. Warehousing and wholesale	production, refining, or storage
	establishments	f. Smelting of copper, iron or
	9. Manufacturing	zinc ore
	10. Industrial office sales, service and	5. Indoor tennis courts, roller skating
	industrial office related uses	rinks, and Ice-skating rinks
	 Trade or industrial schools 	6. Auto engine and body repair
Principal	12. Laboratories experimental, film or	shops
Permitted Uses	testing	7. Lumber and planing mills
& Special Land	13. Greenhouses	8. Motor freight terminals and
Uses	14. Public utility buildings, telephone exchange buildings, electrical	trucking facilities 9. Ready-mix or transit mix concrete
	transformer stations and	operations
	substations, and gas regulator	10. Other similar uses
	stations, other than outside	11. Accessory buildings, structures
	storage and service yards	and uses customarily incident to
	15. Public or private indoor recreation	any of the above permitted uses
	facilities	The following uses are subject to the I-1
	16. Private outdoor recreation	Required conditions (Section 3.14) and
	facilities	Development Standards (Section 3.1.18.D),
	 Pet boarding facilities Veterinary hospitals or clinics 	provided there shall be no necessity for a public hearing and approval as a special
	19. Motion picture, television, radio	land use:
	and photographic production	12. Professional office buildings,
	facilities	offices and office sales and
	20. Other uses of a similar and no	service activities
	more objectionable character to	13. Publicly owned and operated
	the above uses	parks, parkways and outdoor
	21. Accessory buildings, structures	recreational facilities
	and uses customarily incident to	14. Public or private health and fitness
	any of the above permitted uses	facilities and clubs
	Special Land Uses	15. Medical offices, including
	The following uses shall be permitted where the proposed site does not abut a	laboratories and clinics 16. Research and development,
	residentially zoned district:	technical training and design of
	1. Metal plating, buffing, polishing	pilot or experimental products
	and molded rubber products	17. Data processing and computer
	2. Uses which serve the limited needs	centers
	of an industrial district (subject to	18. Warehousing and wholesale
	. , ,	· · · · · · · · · · · · · · · · · · ·

Section 4.43), as follows: establishments a. Financial institutions, unions, 19. Manufacturing union halls, and industrial 20. Industrial office sales, service and trade schools or industrial industrial office related uses clinics 21. Laboratories experimental, film or b. Industrial tool and equipment testing sales, service, storage, and 22. Greenhouses distribution 23. Public utility buildings, telephone exchange buildings, electrical c. Eating and drinking establishments and motels stations transformer and 3. Automobile service establishment substations, and gas regulator other 4. Self-storage facilities than outside stations, 5. Retail sales activities storage and service yards 6. Central dry cleaning plants or 24. Public or private indoor recreation facilities laundries 7. Railroad transfer, classification 25. Private outdoor recreation and storage yards facilities 8. Tool, die, gauge and machine 26. Pet boarding facilities 27. Veterinary hospitals or clinics shops 9. Storage facilities for building 28. Motion picture, television, radio materials, sand, gravel, stone, and photographic production lumber, storage of contractor's facilities equipment and supplies 29. Other uses of a similar and no 10. Municipal uses more objectionable character to 11. Motion picture, television, radio the above uses 30. Metal plating, buffing, polishing and photographic production and molded rubber products facilities 12. Outdoor space for parking of 31. Uses which serve the limited needs licensed rental motor vehicles of an industrial district (subject to Section 4.43), as follows: 13. Accessory buildings, structures and uses customarily incident to a. Banks, savings and loans associations, credit unions, any of the above permitted uses union halls, and industrial trade schools or industrial clinics b. Industrial tool and equipment sales, service, storage and distribution c. Eating and drinking establishments and motels 32. Automobile service establishment 33. Self-storage facilities 34. Retail sales activities 35. Central dry cleaning plants or laundries 36. Railroad transfer, classification and storage yards 37. Tool, die, gauge and machine shops 38. Storage facilities for building materials, sand, gravel, stone, lumber, storage of contractor's equipment and supplies 39. Municipal uses Minimum Lot See Section 3.6.2.D See Section 3.6.2.D Size Minimum Lot See Section 3.6.2.D See Section 3.6.2.D Width

Revised PRO Concept Plan: Planning Review

Building Height	40 feet	60 feet
Building Setbacks	Front Yard: 40 feet Rear Yard: 20 feet Side Yard: 20 feet	Front Yard: 100 feet Rear Yard: 50 feet Side Yard: 50 feet
Parking Setbacks	Front Yard: Not permitted unless it complies with Section 3.6.2.E Rear Yard: 10 feet Side Yard: 10 feet	Front Yard: Not permitted unless it complies with Section 3.6.2.E Rear Yard: 20 feet Side Yard: 20 feet

INFRASTRUCTURE

Engineering

The Staff Engineer has reviewed the rezoning request and indicated that **the proposed improvements will be required to conform to the City's Storm Water Management Ordinance**, **including applicable storm water detention**. Design and Construction Standard Waivers of Section 11-239 of the Code of Ordinances will be required for millings as a parking lot material, lack of curbs, and lack of parking lot striping. See the Engineering Review Letter for more information.

Fire

The City Fire Marshal has reviewed the site plan and has provided comments in regard to secondary access to be addressed with the next submittal.

NATURAL FEATURES

There are no significant natural features present on this site.

REVIEW CONCERNS

Staff has concerns or needs additional clarification on the following items:

- 1. <u>Sign Location, Plan (Page 23, SDM):</u> The provide location of the rezoning sign is acceptable. Please install the rezoning sign at least 15 days prior to the public hearing (by 11/2/21).
- 2. <u>Economic Impact Information</u>: Total estimated cost of construction has not been provided. Please provide estimated cost of construction for the Planning Commission's consideration.
- 3. <u>Historical Marker:</u> The applicant has indicated that a historical marker will be provided, but has yet to provide details. **Please provide additional information prior to the public hearing.**
- 4. <u>Asphalt Millings (DCS)</u>: Asphalt millings are proposed in lieu of pavement. **The following DCS** Variances will be necessary and may be included as part of the PRO Agreement:
 - a. Millings as a parking lot material, as pavement is required for parking lots.
 - b. Lack of curbs, as curb is required for parking lots.
 - c. Lack of parking lot striping, as striping is required for parking lots.
- 5. Emergency Access (DCS Sec 11-194 (a) (19): Emergency Access is proposed from Catherine Industrial Drive. Per the Fire Review, a secondary access drive shall be a minimum of 20 feet in width and paved to provide all-weather access and shall be designed to support a vehicle of 35 tons. The minimum easement width for secondary access shall be 25 feet. A permeant "break-away" gate shall be provided at the driveway's intersection with the public roadway and shall be designated by signage as for emergency access only. The access drive shall be separated from other roadways by mountable curbs and shall utilize entrance radii designed to permit emergency vehicles while discouraging non-emergency traffic. In addition, documentation for the emergency access gate shall be provided. Please address the comment above and refer to the Fire Review for additional detail.

MAJOR CONDITIONS OF PLANNED REZONING OVERLAY AGREEMENT

The Planned Rezoning Overlay process involves a PRO concept plan and specific PRO conditions in conjunction with a rezoning request. The submittal requirements and the process are codified under the PRO ordinance (Section 7.13.2). Within the process, which is completely voluntary by the applicant, the applicant and City Council can agree on a series of conditions to be included as part of the approval.

The applicant is required to submit a conceptual plan and a list of terms that they are willing to include with the PRO agreement. The applicant has submitted a conceptual plan showing the general layout of the driveways, parking, building, stormwater detention, and a general layout of landscaping throughout the development. The applicant has provided a narrative describing the proposed public benefits. At this time, staff can identify some conditions to be included in the agreement if the current design moves forward:

- 1. <u>Use Limitation:</u> The use of the proposed site shall be limited to the outdoor storage of construction equipment related to shoring and pump operations.
- 2. <u>Access Aisle Easement:</u> A 20 foot access aisle easement is proposed across the length of the site from the emergency access gate off Catherine Industrial Drive to an existing gate on Michigan CAT's property. **This area shall be kept clear of equipment and signage shall be provided near the existing gate**.

The PRO conditions must be in material respects, stricter or limiting than the regulations that would apply to the land under the proposed new zoning district. Development and use of the property shall be subject to the more restrictive requirements shown or specified on the PRO Plan, and/or in the PRO Conditions imposed, and/or in other conditions and provisions set forth in the PRO Agreement. The applicant should submit a list of conditions that they are seeking to include within the PRO agreement. The applicant's narrative does not specifically list any such PRO conditions at this time, although the above have been taken from materials included in the submittal.

Staff Comment: Additional conditions will be determined as the rezoning request moves forward. Staff suggests that the applicant provide additional conditions that may be included in the agreement.

ORDINANCE DEVIATIONS

Section 7.13.2.D.i.c(2) permits deviations from the strict interpretation of the Zoning Ordinance within a PRO agreement. These deviations must be accompanied by a finding by City Council that "each Zoning Ordinance provision sought to be deviated would, if the deviation were not granted, prohibit an enhancement of the development that would be in the public interest, and that approving the deviation would be consistent with the Master Plan and compatible with the surrounding areas." Such deviations must be considered by City Council, who will make a finding of whether to include those deviations in a proposed PRO agreement. The proposed PRO agreement would be considered by City Council of the proposed concept plan and rezoning.

The concept plan submitted with an application for a rezoning with a PRO is not required to contain the same level of detail as a preliminary site plan. Staff has reviewed the Concept Plan provided in as much detail as possible to determine what deviations from the Zoning Ordinance are currently shown. The applicant may choose to revise the concept plan to better comply with the standards of the Zoning Ordinance or may proceed with the plan as submitted with the understanding that those deviations would have to be approved by City Council in a proposed PRO agreement. The following are deviations from the Zoning Ordinance and other applicable ordinances shown on the concept plan.

The applicant has submitted a narrative describing the deviations present in the proposed plans. The deviations identified are as follows:

 <u>Asphalt Millings (DCS Variance)</u>: An asphalt millings surface with proper drainage to the existing draining way to the east will be installed after grading. Asphalt millings are an efficient recycled material that perform well for outdoor storage that will have traffic from large equipment needed to move the stored items. Our understanding is that the use of millings may not be identified as a surface material in the City's ordinances. Thus, we are proposing that a condition of the PRO agreement allow for this as a variance.

Staff Comment: Staff supports the deviation for asphalt millings surface as the applicant is proposing to use the area for storage purposes only and it will help minimize the impact on the existing site during construction pending recommendation by the Fire Department and City's Traffic Consultant. In total, three DCS Variances would be necessary (material, lack of curbing, lack of striping).

- <u>ROW Landscape Screening (Sec. 5.5.3.B.ii)</u>: Canopy and Subcanopy greenbelt trees are required along Catherine Industrial Drive but are not proposed. Instead, an evergreen shrub "wall" has been provided by the applicant, which is supported by staff because the "wall" provides better screening along Catherine Industrial Drive.
- 3. <u>Tree Diversity (LDM, Section 4)</u>: The proposing landscaping of the site does not meet the Tree Diversity requirements of the Landscape Design Manual. However, staff supports this deviation because the primary importance for the landscaping is the screening of the storage yard and there are limited evergreen options available, especially those native to Michigan.

APPLICANT BURDEN UNDER PRO ORDINANCE

The Planned Rezoning Overlay ordinance requires the applicant to demonstrate that certain requirements and standards are met. The applicant should be prepared to discuss these items, especially in number 1 below, where the ordinance suggests that <u>the enhancement under the PRO</u> request would be unlikely to be achieved or would not be assured without utilizing the Planned Rezoning Overlay. Section 7.13.2.D.ii states the following:

- 1. (Sec. 7.13.2.D.ii.a) Approval of the application shall accomplish, among other things, and as determined in the discretion of the City Council, the integration of the proposed land development project with the characteristics of the project area, and result in an enhancement of the project area as compared to the existing zoning, and such enhancement would be unlikely to be achieved or would not be assured in the absence of the use of a Planned Rezoning Overlay.
- 2. (Sec. 7.13.2.D.ii.b) Sufficient conditions shall be included on and in the PRO Plan and PRO Agreement on the basis of which the City Council concludes, in its discretion, that, as compared to the existing zoning and considering the site specific land use proposed by the applicant, it would be in the public interest to grant the Rezoning with Planned Rezoning Overlay; provided, in determining whether approval of a proposed application would be in the public interest, the benefits which would reasonably be expected to accrue from the proposal shall be balanced against, and be found to clearly outweigh the reasonably foreseeable detriments thereof, taking into consideration reasonably accepted planning, engineerina, environmental and other principles, as presented to the City Council, following recommendation by the Planning Commission, and also taking into consideration the special knowledge and understanding of the City by the City Council and Planning Commission.

IDENTIFYING BENEFITS TO PUBLIC RESULTING FROM THE REZONING AND THE PROPOSED DEVIATIONS

Section 7.13.2.D.ii states that the City Council must determine that the proposed PRO rezoning would be in the public interest and that the benefits to the public of the proposed PRO rezoning would clearly outweigh the detriments. The following benefits are suggested by the applicant (as listed in their narrative) as resulting from the development proposal:

- <u>Use Limitation</u>: The applicant has indicated that the use of the site will be limited to the storage of construction equipment related to shoring and pump operations.
 <u>Staff Comment</u>: The use limitation of the site is a public benefit because it keeps the site from being developed under a more intense industrial use that may be listed under the permitted uses of the I-2 Zoning District.
- <u>Landscaping along Novi Road</u>: The applicant is proposing to provide additional landscape plantings along the Novi Road Right-Of-Way.
 <u>Staff Comment</u>: The provision of providing additional landscaping along Novi Road is a public benefit because it provides additional landscaping to the area that is not required.
- <u>Decorative Breakaway Gate:</u> The applicant is proposing to provide a breakaway gate that is made of decorative material.
 <u>Staff Comment:</u> While an emergency breakaway gate is required by Fire Code, the

<u>Staff Comment:</u> While an emergency breakaway gate is required by Fire Code, the decorative material provided is not required, which makes it a public benefit to the surrounding area.

- <u>Historical Marker:</u> The applicant is proposing to provide a historical marker commemorating the history of the site within the City of Novi. The details have not been provided at this time. <u>Staff Comment:</u> Providing a historical marker is a public benefit because it commemorates the site's importance within the City of Novi. Please provide additional information prior to the public hearing.
- <u>Drainageway Preservation</u>: The applicant has indicated that the existing drainageway on the east side of the property will be preserved.
 <u>Staff Comment</u>: As the ordinance requires the preservation of an existing drainageway or proper mitigation, staff cannot support this as a benefit of the development.
- <u>Fencing</u>: The applicant is proposing to install an 8 foot tall opaque fence along the south and west perimeter of the site to restrict public view and provide security.
 <u>Staff Comment</u>: As the ordinance requires a screening fence along the south and west property lines, staff cannot support this as a benefit of the development.
- <u>Landscape Buffer:</u> The applicant is proposing to plant a landscape buffer along the south and west perimeter of the subject property.
 Staff Commont: As the ordinance requires landscape screening along the south and west

<u>Staff Comment:</u> As the ordinance requires landscape screening along the south and west property lines, staff cannot support this as a benefit of the development.

8. <u>Emergency Access</u>: The applicant is proposing to maintain the existing emergency access to the site.

<u>Staff Comment:</u> Emergency Access to the site is a requirement of the Fire Code. Therefore, staff cannot support this as a benefit of the development.

SUMMARY OF OTHER REVIEWS:

All reviewers recommend approval of the PRO Concept Plan.

a. <u>Landscape Review (dated 10-1-21)</u>: Landscape review has identified three deviations that may be required. Staff supports these deviations. Refer to review letter for more comments.

JZ21-22 MI CAT Catherine Access Parcel PRO

Revised PRO Concept Plan: Planning Review

- b. <u>Engineering Review (dated 10-19-21)</u>: Engineering recommends approval of the Concept Site Plan and Concept Stormwater Management Plan at this time. See detailed comments in the review letter for more information.
- c. <u>Fire Review (dated 10-4-21)</u>: Fire recommends approval with conditions to be addressed with the next submittal.

RECOMMENDATION

Approval of the **PRO Concept Plan is recommended** at this time by staff. Following the initial Planning Commission public hearing, if the request is determined to have sufficient information, it will go before the City Council. City Council will make the final determination on the PRO Concept Plan and PRO Agreement. If approved, the applicant will still need to seek the required approvals from Planning Commission for the Preliminary Site Plan and Stormwater Management Plan at the time of site plan review.

NEXT STEP: PLANNING COMMISSION PUBLIC HEARING

Once all outstanding review comments have been addressed, the PRO Concept Plan will be scheduled for a public hearing before the Planning Commission. This item will tentatively be scheduled for a Public Hearing before the **Planning Commission on November 17, 2021, at 7pm in the Novi Civic Center**. Please confirm attendance by **October 20, 2021**, and provide the following by **November 10, 2021**:

- 1. Digital PDF of the Site Plan (8.5" x 11") NO CHANGES MADE
- 2. Response Letter addressing ALL comments in ALL review letters

If approved, the applicant will still need to seek the required approvals from Planning Commission for the Preliminary Site Plan and Stormwater Management Plan at the time of site plan review. If the applicant has any questions concerning the above review or the process in general, do not hesitate to contact me at 248.735.5607 or <u>ccarroll@cityofnovi.org</u>.

istim Carroll

Christian Carroll, Planner



PLANNING REVIEW CHART: I-2 General Industrial District

Review Date:	October 19, 2021
Review Type:	Revised PRO Concept Plan
Project Name:	MI CAT Catherine Drive Access PRO
Location:	24800 Novi Road; 22-23-351-065
Plan Date:	September 16, 2021
Prepared by:	Christian Carroll, Planner
Contact:	E-mail: <u>ccarroll@cityofnovi.org</u> Phone: 248.735.5607

Items in **Bold** need to be addressed by the applicant with next submittal. <u>Underlined</u> items require Planning Commission approval. *Italicized* items are to be noted.

Item	Required Code	Proposed	Meets Code	Comments			
Zoning and Use Requirements							
Master Plan (Adopted July 26, 2017)	Industrial Research Development Technology	I-2 General Industrial	No	I-2 is a heavy industrial district; however, it would make the entire property I-2.			
Area Study	The site does not fall under any special category	NA					
Zoning (Effective Jan. 8, 2015)	I-1 – Light Industrial	I-2 General Industrial		PRO requested			
Uses Permitted (Sec 3.1.19.B)	Sec 3.1.12.B Principal Uses Permitted	Outdoor storage for construction equipment related to shore and pump operations	Yes	PRO Rezoning requested to allow uses			
Rezoning Docume	nt Requirements (SPDM link: <u>Si</u>	te Plan & Developme	nt Manu	<u>ial</u>)			
Written Statement (Site Development Manual) The statement should describe the following	 Potential development under the proposed zoning and current zoning Identified benefits of the development Conditions proposed for inclusion in PRO Agreement (uses, any deviations, hours of operations, size of building, etc.) 	List of proposed I-2 use, and brief narrative of project provided; additional conditions and deviations included	Yes	More information as requested may be necessary. Please provide additional information regarding the historical marker prior to the public hearing.			
Survey	Four copies of the engineering survey of the property to be rezoned	Included	Yes				

Revised PRO Concept Plan Planning Review Summary Chart

Item	Required Code	Proposed	Meets Code	Comments			
Sign Location Plan (Page 23, SDM)	Per requirements listed in Site Plan Manual, Page 23 Installed within 15 days prior to public hearing. Located along all road frontages.	Provided	Yes	Signs should be installed by 11/2/21.			
Rezoning Traffic Impact Study (SDM)	A Rezoning Traffic Impact Study as required by the City of Novi Site Plan and Development Manual. Refer to Chapter 5	Not required	Yes	Meets the conditions as listed in Chapter 5 of the Site Plan & Development Manual.			
Community Impact Statement (Sec. 2.2)	 Over 30 acres for permitted non-residential projects Over 10 acres in size for a special land use All residential projects with more than 150 units A mixed-use development, staff shall determine 		NA				
Noise Impact Statement	Provide a noise impact statement subject to standards of Section 5.14.10.B	Noise Impact Statement not required	NA				
Height, bulk, density and area limitations (Sec 3.1.12)							
Frontage on a Public Street (Sec. 5.12)	Frontage on a Public Street is required	Frontage on Novi Road, Catherine Drive	Yes				
Minimum Zoning Lot Size for each Unit in Ac (Sec 3.6.2.D)	Except where otherwise provided in this Ordinance, the minimum lot area and width, and the maximum percent of lot coverage shall be determined on the basis of off-street parking, loading, greenbelt screening, yard setback or usable open space		NA				
Minimum Zoning Lot Size for each Unit: Width in Feet			NA				
Open Space Area							
Maximum % of Lot Area Covered (By All Buildings)	(Sec 3.6.2.D)	No buildings proposed in project area	Yes				
Building Height (Sec. 3.1.19.D)	60 ft	NA	Yes				
Building Setbacks (Sec 3.1.19.D)						

Page 3 of 9 October 19, 2021

Item	Required Code	Proposed	Meets Code	Comments
Front (west)	100 ft	NA	NA	
Interior Side (north)	50 ft	NA	NA	
Interior Side (south)	50 ft	NA	NA	
Rear (east)	50 ft	NA	NA	
Parking Setback (S	ec 3.1.19.D)& Refer to applica	ble notes in Sec 3.6.2		
Front (west)	20 ft (Sec. 3.6.2.E)	20 ft	Yes	
Interior Side (north)	20 ft	20 ft	Yes	
Interior Side (south)	20 ft	20 ft	Yes	
Rear (east)	20 ft	20 ft	Yes	
Outdoor Storage Y	ards (Sec. 4.55)			
Screening (Sec 4.55)	-totally obscured by a masonry wall, landscaped earth berm, chain link fence with heavy screen plantings, or combinations thereof -the height, location, and extent of which shall be in accordance to the requirements of Section 5.5 -whenever outdoor storage is the principal use of the parcel, no outdoor storage shall extend into the required front yard setback of the district and no wall, fence or other screening devices shall extend into the require front yard setback	 Complies, chain link fence & screen plantings Complies Accessory to the principal use of the entire site 	Yes	See Landscape Review.
Note To District Star	ndards (Sec 3.6.2)	Γ	T	
Exterior Side Yard Abutting a Street (Sec 3.6.2.C)	All exterior side yards abutting a street shall be provided with a setback equal to front yard.	No side yards directly abut a street.	NA	
Off-Street Parking in Front Yard (Sec 3.6.2.E)	Off-street parking is allowed in front yard if - the site is a minimum 2 acre site, - does not extend into the minimum required front yard setback of the district,	No parking is proposed in front yard.	NA	

Item	Required Code	Proposed	Meets Code	Comments
	 cannot occupy more than 50% of the area between min. front yard setback & bldg. setback, must be screened by brick wall or landscaped berm lighting compatible with surrounding neighborhood 			
Off-Street Parking in Side and Rear Yards abutting residential (Sec 3.6.2.F)	Shall not occupy more than fifty (50) percent of the area of the side or rear yard abutting a residential district;	Side and rear yards do not abut residential.	NA	
Wetland/Waterco urse Setback (Sec 3.6.2.M)	Off-street parking shall be setback no less than one- hundred (100) feet from the residential district.	No wetlands present	Yes	
Setback from Residential District (Sec 3.6.2.H)	I-1 and I-2 districts, five (5) feet of horizontal setback for each foot of building height, or one-hundred (100) feet, whichever is greater.	The property does not abut residential.	NA	
Wetland/Waterco urse Setback (Sec 3.6.2.M)	A setback of 25ft from wetlands and from high watermark course shall be maintained	No wetland.	NA	
Additional Height (Sec 3.6.2.0)	Additional height(s) for selected building(s) is allowed based on conditions listed in Sec 3.6.2.0		NA	
Parking setback screening (Sec 3.6.2.P)	Required parking setback area shall be landscaped per Section 5.5.3.	Complies	Yes	See Landscape Review.
Parking, Loading, c	Ind Dumpster Requirements		_	-
Number of Parking Spaces Industrial Establishments (Sec.5.2.12.E)	1 for each 700 square feet of usable floor area or 5 + 1 for each 1.5 employees in the largest working shift, whichever is greater.	No parking spaces indicated. However, no increase in usable floor area.	Yes	
Parking Space Dimensions and Maneuvering Lanes (Sec. 5.3.2)	 90° Parking: 9 ft. x 19 ft. 24 ft. two way drives 9 ft. x 17 ft. parking spaces allowed along 7 ft. wide interior sidewalks as long as detail indicates a 4" curb 		NA	Existing

JZ21-22 MI CAT CATHERINE DRIVE ACCESS PRO Revised PRO Concept Plan Planning Review Summary Chart

Item	Required Code	Proposed	Meets Code	Comments
	at these locations and along landscaping			
Parking stall located adjacent to a parking lot entrance(public or private) (Sec. 5.3.13)	 shall not be located closer than twenty-five (25) feet from the street right-of-way (ROW) line, street easement or sidewalk, whichever is closer 		NA	Existing
End Islands (Sec. 5.3.12)	 End Islands with landscaping and raised curbs are required at the end of all parking bays that abut traffic circulation aisles. The end islands shall generally be at least 8 feet wide, have an outside radius of 15 feet, and be constructed 3' shorter than the adjacent parking stall as illustrated in the Zoning Ordinance 		NA	
Barrier Free Spaces Barrier Free Code	To be determined if additional building area is proposed.		NA	
Barrier Free Space Dimensions Barrier Free Code	 - 8' wide with an 8' wide access aisle for van accessible spaces - 8' wide with a 5' wide access aisle for regular accessible spaces 		NA	
Barrier Free Signs Barrier Free Code	One sign for each accessible parking space.		NA	
Minimum number of Bicycle Parking (Sec. 5.16.1)	None required		NA	
Bicycle Parking General requirements (Sec. 5.16)	 No farther than 120 ft. from the entrance being served When 4 or more spaces are required for a building with multiple entrances, the spaces shall be provided in multiple locations Spaces to be paved and the bike rack shall be inverted "U" design Shall be accessible via 6 ft. paved sidewalk 		NA	

Revised PRO Concept Plan Planning Review Summary Chart

Item	Required Code	Proposed	Meets Code	Comments
Bicycle Parking Lot layout (Sec 5.16.6)	Parking space width: 6 ft. One tier width: 10 ft. Two tier width: 16 ft. Maneuvering lane width: 4 ft. Parking space depth: 2 ft. single, 2 ½ ft. double		NA	
Loading Spaces (Sec. 5.4.3)	 Loading area in the rear yard Loading area in interior side yard if it is adjacent to I, EXPO or EXO district 	70' x 100' loading area proposed (7,000 sf)	Yes	
Accessory Structur	res			
Dumpster (Sec 4.19.2.F)	 Located in rear yard or interior side yard in case of double frontage Attached to the building or No closer than 10 ft. from building if not attached Not located in parking setback If no setback, then it cannot be any closer than 10 ft, from property line. Away from Barrier free Spaces 	No dumpster proposed.	NA	
Dumpster Enclosure (Sec. 21-145. (c))	 Screened from public view A wall or fence 1 ft. higher than height of refuse bin And no less than 5 ft. on three sides Posts or bumpers to protect the screening Hard surface pad. Screening Materials: Masonry, wood or evergreen shrubbery 		NA	
Roof top equipment and wall mounted utility equipment (Sec. 4.19.2.E.ii)	All roof top equipment must be screened and all wall mounted utility equipment must be enclosed and integrated into the design and color of the building		NA	
Roof top appurtenances screening	Roof top appurtenances shall be screened in accordance with applicable facade		NA	

Item	Required Code	Proposed	Meets Code	Comments
	regulations, and shall not be visible from any street, road or adjacent property.			
Transformer/ Generator	Provide location of any proposed transformers/ generators etc.	Not shown		
I-2 District Required	d Conditions (Sec. 3.15)			
Building Setback Reductions (Sec. 3.15.1.A)	On sites located within planned industrial park > 40 acres, and is enclosed/screened, building setbacks may be reduced: Front: 50 feet Side: 30 feet Rear: 30 feet	Part of Industrial Park.	NA	Industrial Park is not 40+ acres
Landscape Screening Adjacent to 1-2 District (Sec. 3.15.1.B)	Screening required between individual sites may be modified adjacent to other I-2 land: 3' landscape berm 5' high masonry or poured concrete with brick texture 5' high decorative fence of treated lumber, cedar or redwood		NA	I-2 zoning to north and east
Screening of Outdoor Storage (Sec. 3.15.2.A)	Outdoor storage of any equipment or material shall not extend to a greater height than the on-site obscuring screen (if within 40-acre+ industrial park, screening may be satisfied by perimeter screening of entire park)	Equipment height indicated to not be taller than proposed fencing. Height will be less than eight feet tall.	Yes	
Loading Zone Screening (Sec. 3.15.2.B)	When any loading/unloading area shall be visible from any residential or commercial district, or road or street, it shall be effectively screened from view	Loading area proposed, fully screened from the roadway	Yes	
Permitted Uses Adjacent to Residential (Sec. 3.15.2.C.)	Where adjacent to residential district, berm height 10 feet minimum		NA	Not adjacent to Residential
Sidewalks and Path	ıways	<u> </u>	J	

JZ21-22 MI CAT CATHERINE DRIVE ACCESS PRO Revised PRO Concept Plan

Planning Review Summary Chart

Item	Required Code	Proposed	Meets Code	Comments
ARTICLE XI. OFF- ROAD NON- MOTORIZED FACILITIES (Sec. 11-256. Requirement. (c) & Sub. Ord. Sec. 4.05)	 New streets, sidewalks required on both sides. Arterials and collectors: 6 feet or 8 feet wide as designated by the "Bicycle and Pedestrian Plan," industrial service streets: no sidewalk local streets and private roadways: five (5) feet 	None, no sidewalk required	Yes	
Pedestrian Connectivity	 Whether the traffic circulation features within the site and parking areas are designed to assure safety and convenience of both vehicular and pedestrian traffic both within the site and in relation to access streets Building exits must be connected to sidewalk system or parking lot. 	Sidewalks will not be provided	Yes	Industrial site and use.
Other Requirement	S		1	
Exterior lighting (Sec. 5.7)	Photometric plan and exterior lighting details needed at time of Final Site Plan submittal	A lighting plan is not provided		No exterior lighting is proposed for this project.
Design and Construction Standards Manual	Land description, Sidwell number (metes and bounds for acreage parcel, lot number(s), Liber, and page for subdivisions).	Provided		
General layout and dimension of proposed physical improvements	Location of all existing and proposed buildings, proposed building heights, building layouts, (floor area in square feet), location of proposed parking and parking layout, streets and drives, and indicate square footage of pavement area (indicate public or private).	Provided	Yes	
Economic Impact Information	 Total cost of the proposed building & site improvements Number of anticipated 	-Cost of improvements not provided - 28 temporary	No	Provide total estimated cost of construction.

Revised PRO Concept Plan Planning Review Summary Chart

ltem	Required Code	Proposed	Meets Code	Comments
	jobs created (during construction & after building is occupied, if known).	construction jobs, net loss of 1 employee		
Development and Street Names	Development and street names must be approved by the Street Naming Committee before Preliminary Site Plan approval	Name approval for project not required at this time	NA	Contact Madeleine Kopko at 248-347-0475 to schedule a meeting with the Committee
Development/ Business Sign	Signage if proposed requires a permit. Can be considered during site plan review process or independently.	None shown	NA	For sign permit information contact Maureen Underhill 248-735-5602.
Lighting and Photo	metric Plan (Sec. 5.7)	•	•	
Intent (Sec. 5.7.1)	Establish appropriate minimum levels, prevent unnecessary glare, reduce spillover onto adjacent properties & reduce unnecessary transmission of light into the night sky	Not provided		No exterior lighting is proposed for this project.

- 2. The section of the applicable ordinance or standard is indicated in parenthesis. Please refer to those sections in Article 3, 4, and 5 of the zoning ordinance for further details.
- 3. Please include a written response to any points requiring clarification or for any corresponding site plan modifications to the City of Novi Planning Division with future submittals.

ENGINEERING REVIEW



PLAN REVIEW CENTER REPORT

October 19, 2021

Engineering Review

MI CAT Catherine Dr Revised PRO Concept JZ21-0022

Applicant

Michigan CAT

<u>Review Type</u>

Revised PRO Concept Plan

Property Characteristics

Site Location: North end of Catherine Industrial Road (north side of Ten Mile Road between Novi Road and Meadowbrook Road)
 Site Size: 5.3 acres accessory use parcel, as part of a 32.4 acre parcel
 Plan Date: 08/17/2021
 Design Engineer: Bergmann Associates; plan formerly submitted by Warner, Cantrell & Padmos, Inc.

Project Summary

- Rezoning of an approximately 5.3 acre parcel from I-1 to I-2 zoning, plus proposed use of approximately 3.7 acres as outdoor heavy equipment and materials storage.
- No permanent buildings or designated parking are proposed.
- No changes to water service are proposed.
- No changes to sanitary service are proposed.
- Other than directing surface runoff to the existing basin on the east end of the parcel, no changes to storm water collection are proposed, currently. However, the proposed improvements will be required to conform to the City's Storm Water Management Ordinance, including applicable storm water detention.

Recommendation

The Concept Site Plan and Concept Storm Water Management Plan can be recommended. Comments can be addressed during the detailed design review.

<u>Comments:</u>

<u>General</u>

- 1. The right-of-way dedication for the Catherine Industrial Road cul-de-sac does not appear to be shown on any sheet. Show linework and label.
- 2. Label/call out the proposed bollards around the existing hydrant.
- 3. The proposed plantings along Novi Road do not appear to conflict with existing City water main, sanitary sewer, or storm sewer.

Storm Water Management Plan

Per applicant's response letter, the comments in this section will be addressed later in the review process.

- 4. The Storm Water Management Plan (SWMP) for this development shall be designed in accordance with the Storm Water Ordinance and Chapter 5 of the Engineering Design Manual.
- 5. The 100-year detention volume from the improved area will be considered detained in the existing, off-site, City-owned "C&O regional basin" downstream of the site, just north of Ten Mile Road. <u>Detention tapping fees will be required.</u>
- 6. Should the site ever be paved, the required detention volume will need to be recalculated.
- Provide supporting calculations for the runoff coefficient determination. A runoff coefficient of 0.35 shall be used for all turf grass lawns (mowed lawns).
 Per the Engineering Design Manual, a "C" factor for pervious pavement may be allowed for the asphalt millings if supporting data can be provided.
- 8. An adequate maintenance access route to the existing basin outlet structure shall be provided (15 feet wide, maximum running slope of 1V:5H, maximum cross slope of 3%, and able to withstand the passage of heavy equipment). Verify the access route does not conflict with proposed landscaping.
- 9. Provide a 5-foot wide stone bridge/access route allowing direct access to the standpipe from the bank of the basin during high-water conditions (i.e. stone 6-inches above high water elevation). Provide a detail and/or note as necessary.
- 10. As part of the Storm Drainage Facility Maintenance Easement Agreement, provide an access easement for maintenance over the existing basin. Also, include an access easement to the basin area from the public road right-of-way.

Paving & Grading

Per applicant's response letter, the comments in this section will be addressed later in the review process.

- 11. Design and Construction waivers of Section 11-239 of the City Code of Ordinances will be required for:
 - a. Millings as a parking lot material, as pavement is required for parking lots.

- b. Lack of curbs, as curb is required for parking lots.
- c. Lack of parking lot striping, as striping is required for parking lots.

The Engineering Division would support the above waivers, pending recommendation by the Fire Department and City's traffic consultant as well.

- 12. 12 inches depth of millings noted on plan. However, add a detail showing the cross section, including soil preparation/compaction, gradation of millings, and any other applicable information.
- 13. The sanitary structure adjusts are noted, but clarify whether the hydrant and gate wells will be adjusted as well.
- 14. Provide a construction materials table on the Paving Plan listing the quantity and material type for the millings cross section being proposed.
- 15. The proposed emergency access gate is noted.

Soil Erosion and Sediment Control

 A SESC permit is required. During the site plan review process, please submit a SESC permit application under separate cover. The application can be found on the City's website at <u>http://cityofnovi.org/Reference/Forms-and-</u> <u>Permits.aspx</u>.

Off-Site Easements

17. Any off-site utility easements anticipated must be executed **prior to final approval of the plans**. If you have not already done so, drafts of the easements and a recent title search shall be submitted to the Community Development Department as soon as possible for review, and shall be approved by the Engineering Division and the City Attorney prior to executing the easements.

With each plan submittal, the following must be submitted:

18. A letter from either the applicant or the applicant's engineer must be submitted highlighting the changes made to the plans addressing each of the comments listed above and indicating the revised sheets involved. Additionally, a statement must be provided stating that all changes to the plan have been discussed in the applicant's response letter.

At the time of Final Site Plan, the following must be submitted:

19. An itemized construction cost estimate must be submitted to the Community Development Department for the determination of plan review and construction inspection fees. This estimate should only include the civil site work and not any costs associated with construction of the building or any demolition work. <u>The estimate must be itemized</u> for on-site paving (square yardage), grading, and the storm water management system.

The following must be submitted with the Stamping Set:

(Please note that all documents must be submitted together as a package with the Stamping Set submittal with a legal review transmittal form that can be found on the City's website. Partial submittals will <u>not</u> be accepted.)

- 20. A draft copy of the Storm Drainage Facility Maintenance Easement Agreement (SDFMEA), as outlined in the Storm Water Management Ordinance, must be submitted to the Community Development Department. Once the agreement is approved by the City's Legal Counsel, this agreement will then be sent to City Council for approval/acceptance. The SDFMEA will then be recorded at the office of the Oakland County Register of Deeds. This document is available on our website.
- 21. A draft copy of the warranty deed for the additional proposed right-of-way for the Catherine Industrial Road cul-de-sac must be submitted for review and acceptance by the City.
 - a. If the cul-de-sac is dedicated, the existing easement for the cul-de-sac will need to be vacated.

The following must be addressed prior to construction:

- 22. A pre-construction meeting shall be required prior to any site work being started. Please contact Sarah Marchioni in the Community Development Department to setup a meeting (248-347-0430). Be advised that scheduling the pre-construction meeting can take 2-4 weeks.
- 23. A City of Novi Grading Permit will be required prior to any grading on the site. This permit will be issued at the pre-construction meeting (no application required). No fee is required for this permit.
- 24. Material certifications must be submitted to Spalding DeDecker for review prior to the construction of any onsite utilities. Contact Ted Meadows at 248-844-5400 for more information.
- 25. Construction inspection fees in an amount to be determined must be paid to the Community Development Department.
- 26. Legal escrow fees in an amount to be determined must be deposited with the Community Development Department. All unused escrow will be returned to the payee at the end of the project. This amount includes engineering legal fees only. There may be additional legal fees for planning legal documents.
- 27. If applicable, a storm water performance guarantee in an amount to be determined (equal to 120% of the cost required to complete the storm water management facilities) as specified in the Storm Water Management Ordinance must be posted at the Community Development Department.
- 28. If off-site detention is proposed, storm water detention tap fees in an amount to be determined for the proposed discharge to an off-site regional detention basin must be paid to the Community Development Department.

- 29. If applicable, a street sign financial guarantee in an amount to be determined (\$400 per traffic control sign proposed) must be posted at the Community Development Department. Signs must be installed in accordance with MMUTCD standards.
- 30. A Soil Erosion Control Permit must be obtained from the City of Novi. Contact Sarah Marchioni in the Community Development Department, Building Division (248-347-0430) for forms and information. The financial guarantee and inspection fees will be determined during the SESC review.

<u>The following must be addressed prior to issuance of a Temporary Certificate of</u> <u>Occupancy (TCO) approval for the development:</u>

- 31. The amount of the incomplete site work performance guarantee for any outstanding site improvement items (limited to top course of pavement and other minor items), is calculated at 1.2 times the amount required to complete the site improvements (as specified in the Performance Guarantee Ordinance).
- 32. All easements and agreements referenced above must be executed, notarized, and approved by the City Attorney and Engineering Division.
- 33. The City's consultant Engineer Spalding DeDecker will prepare the record drawings for this development. The record drawings will be prepared in accordance with Article XII, Design and Construction Standards, Chapter 11 of the Novi Code of Ordinances.
- 34. Submit an up-to-date Title Policy (dated within 90 days of City Council consideration of acceptance) for the purpose of verifying that the parties signing the Easement and Bill of Sale documents have the legal authority to do so. Please be sure that all parties of interest shown on the title policy (including mortgage holders) either sign the easement documents themselves or provide a Subordination Agreement. Please be aware that the title policy may indicate that additional documentation is necessary to complete the acceptance process.
- 35. Provide a warranty deed for the additional proposed road right-of-way for the Catherine Industrial Road cul-de-sac for acceptance by the City.

<u>Prior to preparing stamping sets</u>, the Applicant is advised to provide any revised sheets directly to the Engineering Division for an informal review and approval.

To the extent this review letter addresses items and requirements that require the approval of or a permit from an agency or entity other than the City, this review shall not be considered an indication or statement that such approvals or permits will be issued.

Engineering Review of Revised PRO Concept Plan

MI CAT Catherine Drive JZ21-0022 10/19/2021 Page 6 of 6

Please contact Victor Boron at (248) 735-5695 with any questions.

Victor Boron Project Engineer

cc: Christian Carroll, Community Development Ben Croy, PE; Engineering Kate Richardson, Engineering Humna Anjum, Engineering LANDSCAPE REVIEW



PLAN REVIEW CENTER REPORT October 1, 2021 <u>MI CAT Catherine Drive Parcel</u> Revised PRO Concept Site Plan - Landscaping

Review Type

Revised PRO Concept Landscape Review

Job # JZ21-0022

Property Characteristics

- Site Location:
- Site Acreage:
- Site Zoning:
- Adjacent Zoning:
- Plan Date:

Ordinance Considerations

This project was reviewed for conformance with Chapter 37: Woodland Protection, Zoning Article 5.5 Landscape Standards, the Landscape Design Manual and any other applicable provisions of the Zoning Ordinance. Items in **bold** below must be addressed and incorporated as part of the revised Final Site Plan submittal. Please follow guidelines of the Zoning Ordinance and Landscape Design Guidelines. This review and the accompanying Landscape Chart are summaries and are not intended to substitute for any Ordinance.

North end of Catherine Drive

North, East: I-2, South, West: I-1

5.29 acres

9/16/2021

I-1 – Proposed: I-2

Recommendation

This project is **recommended for approval for PRO Concept**.

LANDSCAPE DEVIATIONS REQUIRED FOR THIS PROJECT:

- Use of evergreen shrub "wall" in place of required canopy greenbelt trees and berm to provide better screening of equipment Supported by staff
- Tree diversity does not meet the standard of Landscape Design Manual Section 4 Supported by staff

Ordinance Considerations

Existing Trees (Sec 37 Woodland Protection, Preliminary Site Plan checklist #17 and LDM 2.3 (2))

- 1. Provided.
- 2. See the Landscape Chart for notes about woodland replacements. Far more replacements than are necessary are indicated on the Woodland Plan.
- 3. Please add a tree protection fence detail to the Civil Plans or Landscape Plans.
- 4. Please plant woodland replacement trees on the site to the greatest extent possible.

Adjacent to Residential - Buffer (Zoning Sec. 5.5.3.B.ii and iii) The project is not adjacent to residential property.

Adjacent to Public Rights-of-Way – Berm/Wall, Buffer and Street Trees (Zoning Sec. 5.5.3.B.ii, iii)

- 1. The project proposes a line of densely planted junipers to provide continuous screening from the road instead of the required canopy trees. This is a landscape deviation.
- 2. The proposed configuration is supported by staff as the required trees wouldn't provide as much screening as the proposed landscaping would.

- 3. The proposed landscape additions along Novi Road are appreciated. Please consider adding large shrubs or subcanopy trees to help soften the view of the heavy equipment from Novi Road more. This is a request, not a requirement.
- 4. Add a note stating that the existing tree at the south entrance will be removed.

Parking Lot Landscaping (Zoning Sec. 5.5.3.C.)

No parking landscaping is required as the parcel will be used for equipment storage, not parking.

Building foundation Landscaping (Zoning Sec 5.5.3.D)

No foundation landscaping is required as there are no buildings on the parcel.

Plant List (LDM 2.h. and t.)

- 1. 8 of 16 species (50%) used are native to Michigan.
- 2. A landscape deviation is required for the lack of compliance with the Landscape Design Manual. The deviation is supported by staff due to the heavy use of evergreens to provide the necessary screening for the project and lack of suitable evergreen species available for use in Michigan.

Planting Notations and Details (LDM)

Provided

Storm Basin Landscape (Zoning Sec 5.5.3.E.iv and LDM 3)

- 1. The combination of existing vegetation and proposed landscaping around the pond satisfies the requirements of the ordinance.
- 2. If the pond is enlarged, the new edges must also be landscaped to meet the ordinance.
- 3. It is recommended to use a species other than Viburnum trilobum as it is particularly prone to predation by the Viburnum leaf beetle. Ninebark, elderberry or hazelnut would all be viable alternatives.

Irrigation (LDM 1.a.(1)(e) and 2.s)

<u>Please provide an irrigation system plan that conforms to city and state standards with Final</u> <u>Site Plans.</u>

If the applicant has any questions concerning the above review or the process in general, do not hesitate to contact me at 248.735.5621 or <u>rmeader@cityofnovi.org</u>.

Meadin

Rick Meader - Landscape Architect

LANDSCAPE REVIEW SUMMARY CHART – Revised PRO Concept Plan

Review Date:	October 1, 2021
Project Name:	JZ21-0022: MI CAT Catherine Drive Access Parcel
Plan Date:	September 16, 2021
Prepared by:	Rick Meader, Landscape Architect E-mail: <u>rmeader@cityofnovi.org;</u> Phone: (248) 735-5621

Items in **Bold** need to be addressed by the applicant before approval of the Preliminary Site Plan. <u>Underlined</u> items need to be addressed for Final Site Plan.

LANDSCAPE DEVIATIONS REQUIRED FOR THIS PROJECT:

- Use of evergreen shrub "wall" in place of required canopy and subcanopy greenbelt trees to provide better screening of equipment Supported by staff
- Tree diversity does not meet the standard of Landscape Design Manual Section 4 Supported by staff

Item	Required	Proposed	Meets Code	Comments
Landscape Plan Requir				
Landscape Plan (Zoning Sec 5.5.2, LDM 2.e.)	 New commercial or residential developments Addition to existing building greater than 25% increase in overall footage or 400 SF whichever is less. 1"=20' minimum with proper North. Variations from this scale can be approved by LA Consistent with plans throughout set 	Scale 1''=40'	Yes	
Project Information (LDM 2.d.)	Name and Address	Yes	Yes	
Owner/Developer Contact Information (LDM 2.a.)	Name, address and telephone number of the owner and developer or association	Yes	Yes	
Landscape Architect contact information (LDM 2.b.)	Name, Address and telephone number of RLA/PLA/LLA who created the plan	Yes	Yes	
Sealed by LA . (LDM 2.g.)	Requires original signature	Yes	Yes	Original signature will be required on stamping sets
Miss Dig Note (800) 482-7171 (LDM.3.a.(8))	Show on all plan sheets	Yes	Yes	
Zoning (LDM 2.f.)	Include all adjacent zoning	Parcel: I-1 Proposed: I-2	Yes	

ltem	Required	Proposed	Meets Code	Comments
		North, East: 1-2 South, West: 1-1		
Survey information (LDM 2.c.)	 Legal description or boundary line survey Existing topography 	 Description on Sheet 1 The existing topography and trees are shown as part of plans with impacts. 	No	Please provide a full survey in the set with no proposed changes
Existing plant material Existing woodlands or wetlands (LDM 2.e.(2))	 Show location type and size. Label to be saved or removed. Plan shall state if none exists. 	Woodland impact plan shows all trees 8" dbh or larger, tree chart and impacts	Yes	 Many of the trees showing as being removed do not need to have woodland replacements per our ordinance, which only requires that trees 8"dbh or larger within a regulated woodland, or 36"dbh or larger outside of a woodland be replaced. For that reason, and the fact that there aren't any regulated woodlands on the site except for around the pond where no trees are being disturbed, only these trees need replacements: 234, 236, 243, 251, 252, 253, 604 and 606. Feel free to modify your chart and deposit to the tree fund donation accordingly. You're encouraged to plant replacement trees on site where possible.
Soil types (LDM.2.r.)	 As determined by Soils survey of Oakland County Show types, boundaries 	Yes, on Sheet C100	Yes	
Existing and proposed improvements	Existing and proposed buildings, easements, parking spaces,	Yes	Yes	

Item	Required	Proposed	Meets Code	Comments
(LDM 2.e.(4))	vehicular use areas, and R.O.W			
Existing and proposed utilities (LDM 2.e.(4))	Overhead and underground utilities, including hydrants	Yes	Yes	
Proposed grading. 2' contour minimum (LDM 2.e.(1))	Provide proposed contours at 2' interval	Yes	Yes	
Snow deposit (LDM.2.q.)	Show snow deposit areas on plan	NA – no landscaping is inside of fenced area		
LANDSCAPING REQUIRE	EMENTS			
Parking Area Landscap	e Requirements LDM 1.c. &	Calculations (LDM 2.	o.)	
General requirements (LDM 1.c)	 Clear sight distance within parking islands No evergreen trees 	NA		
Name, type and number of ground cover (LDM 1.c.(5))	As proposed on planting islands	NA – no parking islands		
General (Zoning Sec 5.	5.3.C.ii)			
Parking lot Islands (a, b. i)	 A minimum of 200 SF to qualify A minimum of 200sf unpaved area per tree planted in an island 6" curbs Islands minimum width 10' BOC to BOC 	NA		
Curbs and Parking stall reduction (C)	Parking stall can be reduced to 17' and the curb to 4" adjacent to a sidewalk of minimum 7 ft.	NA		
Contiguous space limit (i)	Maximum of 15	NA		
Plantings around Fire Hydrant (d)	 contiguous spaces No plantings with matured height greater than 12' within 10 ft. of fire hydrants Plant trees at least 5 ft from underground utility lines Plantings near hydrants or FDCs should be no taller than 12" 	NA – no hydrants are shown in landscaped areas		

Item	Required	Proposed	Meets Code	Comments
Landscaped area (g)	Areas not dedicated to parking use or driveways exceeding 100 sq. ft. shall be landscaped	NA		
Clear Zones (LDM 2.3.(5))	 25 ft corner clearance required. Refer to Zoning Section 5.5.9 Road Commission for Oakland County zone for RCOC jurisdiction roads 	 NA - Catherine Drive will only be used for emergency access, and has clear vision at the end of the cul-de-sac The proposed landscaping enhancements along Novi Road are outside of the clear vision zone. 	Yes	
	OS-2, OSC, OST, B-1, B-2, B-		C-1, RC, Sp	ecial Land Use or non-
A = Total square footage of vehicular use areas up to 50,000sf x 7.5%	 district (Zoning Sec 5.5.3.C. A = x sf * 7.5 % = A sf 50,000 * 7.5% = 3750 sf 	m) NA		
B = Total square footage of additional paved vehicular use areas (not including A or B) over 50,000 SF) x 1 %	 B = x sf * 1% = B sf (xxx - 50000) * 1% = xx sf 	NA		
Category 2: For: I-1 and	d I-2 (Zoning Sec 5.5.3.C.iii)			
A. = Total square footage of vehicular use area up to 50,000 sf x 5%	A = x sf * 6% = A sf	NA – only use for site will be equipment and material storage		
B = Total square footage of additional paved vehicular use areas over 50,000 SF x 0.5%	B = 0.5% x 0 sf = B SF	NA		
All Categories				
C = A+B Total square footage of landscaped islands	• C = A + B • C = xxx + xxx = xx SF	NA		
D = C/200 Number of canopy trees required	 D = C/200 trees xx/200 = xx Trees 	0 trees	Yes	
Perimeter Green space	 1 Canopy tree per 35 lf xx /35 = xx trees 	0 trees	Yes	

ltem	Required	Proposed	Meets Code	Comments
Accessway perimeter	 1 canopy tree per 35 lf on each side of road, less widths of access drives. (xx lf)/35 = xx trees 	NA		
Parking land banked	■ NA	None		
Berms, Walls and ROW	Planting Requirements			
Berms				
 Berm should be locat 	a maximum slope of 33%. G ted on lot line except in cor structed with 6" of topsoil.		ouraged. S	Show 1ft. contours
Residential Adjacent to	Non-residential (Sec 5.5.3.	A) & (LDM 1.a)		
Berm requirements (Zoning Sec 5.5.A)	NA – not adjacent to residential	None	Yes	
Planting requirements (LDM 1.a.)	LDM Novi Street Tree List	NA		
Adjacent to Public Righ	nts-of-Way (Sec 5.5.B) and (LDM 1.b)		
Berm requirements (Zoning Sec 5.5.3.A.(5))	An undulating berm a minimum of 3 feet high with a 3 foot wide crest is required	 0 trees Line of junipers provided for screening along the Catherine Drive cul-de-sac 	No	 A Landscape deviation is required for this substitution. It is supported by staff as the proposed landscaping will provide better screening than the ordinance requirements would provide.
Cross-Section of Berms	(LDM 2.j)			
Slope, height and width	 Label contour lines Maximum 33% Min. 3 feet flat horizontal area Minimum 3 feet high Constructed of loam with 6' top layer of topsoil. 	No berm is proposed		
Type of Ground Cover		NA		
Setbacks from Utilities	Overhead utility lines and 15 ft. setback from edge of utility or 20 ft. setback from closest pole	NA		
Walls (LDM 2.k & Zoning	g Sec 5.5.3.vi)			
Material, height and type of construction footing	Freestanding walls should have brick or stone exterior with	No wall is proposed		

ltem	Required	Proposed	Meets Code	Comments
	masonry or concrete interior			
Walls greater than 3 ¹ / ₂ ft. should be designed and sealed by an Engineer				
ROW Landscape Scree	ning Requirements(Sec 5.5.	3.B. ii)		
Greenbelt width (2)(3) (5)	Parking: 20 ft. No Pkg: 25 ft	40 ft	Yes	
Min. berm crest width	None	No	No	
Minimum berm height (9)	None	No	No	
3' wall	(4)(7)	No		
Canopy deciduous or large evergreen trees Notes (1) (10)	 No Pkg: 1 per 60 ft 139/60 = 2 trees 	 0 trees Line of 38 junipers provided for screening 	No	 A landscape deviation is required for this substitution. It is supported by staff to provide better screening from Catherine Drive.
Sub-canopy deciduous trees Notes (2)(10)	 No Pkg: 1 per y ft 139/40 = 4 trees 	4 flowering crabapples are proposed in front of the line of junipers	Yes	
Canopy deciduous trees in area between sidewalk and curb (Novi Street Tree List)	 Parking & No Parking: 1 tree per 45 lf 139/45 = 3 trees 	3 elm trees	Yes	
	Sec 5.5.3.E.iii & LDM 1.d (2) W, building foundation lanc		dicapina	
Interior Street to Industrial subdivision (LDM 1.d.(2))	 1 canopy deciduous or 1 large evergreen per 35 l.f. along ROW No evergreen trees closer than 20 ft. 3 sub canopy trees per 40 l.f. of total linear frontage Plant massing for 25% of ROW 	Landscaping is satisfactory	Yes	See the landscape discussion above.
Screening of outdoor storage, loading/unloading (Zoning Sec. 3.14, 3.15, 4.55, 4.56, 5.5)		Double rows of large evergreens are proposed along all property borders except for greenbelt which is discussed above	Yes	
Transformers/Utility boxes	 A minimum of 2ft. separation between 	No	No	If any transformers are located outside of the

ltem	Required	Proposed	Meets Code	Comments
(LDM 1.e from 1 through 5)	 box and the plants Ground cover below 4" is allowed up to pad. No plant materials within 8 ft. from the doors 			storage area, please screen them with shrubs per the standard detail.
Building Foundation La	ndscape Requirements (See	c 5.5.3.D)		
Interior site landscaping SF	 Equals to entire perimeter of the building x 8 with a minimum width of 4 ft. A: x If x 8ft = x SF 	NA		
Zoning Sec 5.5.3.D.ii. All items from (b) to (e)	If visible from public street a minimum of 60% of the exterior building perimeter should be covered in green space	NA		
Detention/Retention Bo	isin Requirements (Sec. 5.5.	3.E.iv)		
Planting requirements (Sec. 5.5.3.E.iv)	 Clusters of large native shrubs shall cover 70- 75% of the basin rim area at 10 If from permanent water level 10" to 14" tall grass along sides of basin Refer to wetland for basin mix Deciduous canopy tree 1/35 of east, south and west sides of pond at 10 feet from permanent water level 	 It appears that at least 70% of the basin rims will be landscaped with large native shrubs or existing vegetation Existing trees around the pond will meet the tree requirement 	Yes	If the pond needs to be enlarged, add sufficient landscaping along the new edge to meet the requirement.
Phragmites and Japanese Knotweed Control (Sec 5.5.6.C)	 Any and all populations of Phragmites australis and/or Japanese Knotweed on site shall be included on tree survey. Treat populations per MDEQ guidelines and requirements to eradicate the weed from the site. 	A note indicates that no Phragmites or Knotweed was found on the site.	Yes	
LANDSCAPING NOTES, DETAILS AND GENERAL REQUIREMENTS				
Landscape Notes – Utilize City of Novi Standard Notes				
Installation date (LDM 2.1. & Zoning	Provide intended date	Between Apr 15 and Nov 15.	Yes	

Item	Required	Proposed	Meets Code	Comments
Sec 5.5.5.B)				
Maintenance & Statement of intent (LDM 2.m & Zoning Sec 5.5.6)	 Include statement of intent to install and guarantee all materials for 2 years. Include a minimum one cultivation in June, July and August for the 2-year warranty period. 	Yes	Yes	
Plant source (LDM 2.n & LDM 3.a.(2))	Shall be northern nursery grown, No.1 grade.	Yes	Yes	
Irrigation plan (LDM 2.s.)	 A fully automatic irrigation system or a method of providing sufficient water for plant establishment and survival is required on Final Site Plans. If irrigation won't be used, note how trees will get sufficient water for establishment and long-term survival 	A note indicates that an automatic irrigation system will be used	Yes	 <u>Please add irrigation</u> <u>plan or information</u> <u>as to how plants will</u> <u>be watered</u> <u>sufficiently for</u> <u>establishment and</u> <u>long- term survival.</u> <u>If xeriscaping is used,</u> <u>please provide</u> <u>information about</u> <u>plantings included.</u>
Other information	Required by Planning	NA		
(LDM 2.u)	Commission			
Establishment period (Zoning Sec 5.5.6.B)	2 yr. Guarantee	Yes	Yes	
Approval of substitutions. (Zoning Sec 5.5.5.E)	City must approve any substitutions in writing prior to installation.	Yes	Yes	
Plant List (LDM 4) – Incl	ude all cost estimates			
Quantities and sizes		Yes	Yes	
Root type		Yes	Yes	
Botanical and common names	Refer to LDM suggested plant list	 8 of 16 species (50%) used are native to Michigan Tree diversity does not meet the standard of LDM 4 Picea glauca composes 33% of the trees Additional species have been added to the plan since the last 	• Yes • No	 A landscape deviation is required for the lack of tree diversity. It is supported by staff because the primary importance for the landscaping in this case is screening of the storage yard, and there are limited evergreen options available, especially

ltem	Required	Proposed	Meets Code	Comments
		review to improve the diversity		those native to Michigan. What the applicant is proposing is acceptable.
Type and amount of lawn		Included in the plant list		
Cost estimate (LDM 2.t)	For all new plantings, mulch and sod as listed on the plan	Provided	Yes	Please change the standard cost for the ornamental trees to \$375.
Planting Details/Info (L	OM 2.i) – Utilize City of Novi	Standard Details		
Canopy Deciduous Tree		Yes	Yes	
Evergreen Tree		Yes	Yes	
Shrub	Refer to LDM for detail	Yes	Yes	
Perennial/ Ground Cover	drawings	Yes	Yes	
Tree stakes and guys. (Wood stakes, fabric guys)		Yes	Yes	
Tree protection fencing	Located at Critical Root Zone (1' outside of dripline)	Indicated with a note on the landscape plan.	Yes	Please add the attached tree protection fence detail to the civil plans
Other Plant Material Re		Γ		
General Conditions (LDM 3.a)	Plant materials shall not be planted within 4 ft. of property line	Yes	Yes	
Plant Materials & Existing Plant Material (LDM 3.b)	Clearly show trees to be removed and trees to be saved.	Yes	Yes	 See notes above about what trees do and don't need replacements. Please add a note to the Novi Road landscaping plan Sheet LP-3 that the existing tree on the north side of the south entrance will be removed. No replacements are required for that tree.
Landscape tree credit (LDM3.b.(d))	 Substitutions to landscape standards for preserved canopy trees outside woodlands/ wetlands should be approved 	No		

Item	Required	Proposed	Meets Code	Comments
	by LA. Refer to Landscape tree Credit Chart in LDM			
Plant Sizes for ROW, Woodland replacement and others (LDM 11)	 Size determined by use detailed in LDM Table 11.b.(2)a.i Indicate on plant list 	Yes	Yes	
Plant size credit (LDM3.c.(2))	NA	No		
Prohibited Plants (LDM 3.d)	No plants on City Invasive Species List	None used		
Recommended trees for planting under overhead utilities (LDM 3.e)	Label the distance from the overhead utilities			
Collected or Transplanted trees (LDM 3.f)		None		
Nonliving Durable Material: Mulch (LDM 4)	 Trees shall be mulched to 3"depth and shrubs, groundcovers to 2" depth Specify natural color, finely shredded hardwood bark mulch. Include in cost estimate. Refer to section for additional information 	Yes	Yes	

NOTES:

1. This table is a working summary chart and not intended to substitute for any Ordinance or City of Novi requirements or standards.

2. The section of the applicable ordinance or standard is indicated in parenthesis. For the landscape requirements, please see the Zoning Ordinance landscape section 5.5 and the Landscape Design Manual for the appropriate items under the applicable zoning classification.

3. Please include a written response to any points requiring clarification or for any corresponding site plan modifications to the City of Novi Planning Department with future submittals.

FIRE REVIEW



CITY COUNCIL

Mayor Bob Gatt

Mayor Pro Tem Dave Staudt

Andrew Mutch

Laura Marie Casey

Hugh Crawford

Justin Fischer

Julie Maday

City Manager Peter E. Auger

Director of Public Safety Chief of Police David E. Molloy

Fire Chief Jeffery R. Johnson

Assistant Chief of Police Erick W. Zinser

Assistant Chief of Police Scott R. Baetens

Assistant Fire Chief John B. Martin October 4, 2021

TO: Barbara McBeth - City Planner Lindsay Bell - Plan Review Center Christian Carroll - Plan Review Center Madeleine Daniels - Plan Review Center Ben Peacock – Planning Assistant

RE: MI CAT Catherine Dr. Access PRO

PSP# 21-0100

PSP# 21-0050

Project Description:

Add secondary access to MI CAT property off Catherine Industrial Dr.

<u>Comments:</u>

- When the property has limited frontage along external arterials, or • topographic conditions on the external arterials reduce sight line distances so that a secondary access point cannot be established which will provide safe ingress and egress, the City shall require access roads for emergency vehicles, where feasible. secondary access driveway shall be a minimum of twenty (20 feet in width and paved to provide all-weather access and shall be designed to support a vehicle of thirty-five (35) tons. Minimum easement width for secondary access driveways shall be twentyfive (25) feet. A permanent "break-away" gate shall be provided at the secondary access driveway's intersection with the public roadway in accordance with Figure VIII-K of the Design and Construction Standards. To discourage non-emergency vehicles, emergency access roads shall be designated by signage as for emergency access only, shall be separated from the other roadways by mountable curbs, and shall utilize entrance radii designed to permit emergency vehicles while discouraging nonemergency traffic. (D.C.S. Sec 11-194 (a)(19))
- **MUST** provide documentation on the gate for the secondary access drive.

Recommendation:

APPROVED with CONDITIONS

Sincerely,

Kevin S. Pierce-Fire Marshal City of Novi – Fire Dept. cc: file

cityofnovi.org

Novi Public Safety Administration

45125 Ten Mile Road

Novi, Michigan 48375 248.348.7100

248.347.0590 fax

PROJECT NARRATIVE

August 18, 2021



Community Development Department City of Novi 45175 West Ten Mile Road Novi, MI 48375

Re: Michigan CAT Land Development for Parcel number 50-22-23-351-065

To Whom it may concern,

Michigan CAT has begun the planning process to develop the existing campus on Novi Road to accommodate a Shoring & Pump division of the company. Currently, the Shoring & Pump division is located on a leased property in Waterford, MI.

Last month, a land combination was approved to consolidate the Michigan CAT campus. Parcel numbers 50-22-23-351-059 & 50-22-23-351-060 were combined and added to the 2021 database as parcel # 50-22-23-351-065. Thus, Lots 6, 7, 8, 9, 17 & Part of Lot 16 of Ten-Novi Industrial Park which is vacant land have become combined under one parcel number. The next step in our process is to align the current I-2 zoning of the campus with the I-1 zoning of the vacant land. An application for site plan and land use approval has been submitted to rezone the vacant land to I-2 vis via the City Planned Re-zoning Overlay process.

We propose to re-zone these lots from I-1 to I-2, which would make the entire Michigan CAT operation an I-2 zoned property. The Michigan CAT property to the immediate north of the former Ten-Novi Industrial Park lots, is currently zoned I-2. The desired result is a seamless integration with the existing outdoor storage on the Michigan CAT campus.

The proposed use of the property for which we are seeking the I-2 zoning will specifically be as follows:

- Develop and operate a Shoring & Pump operation, owned by Michigan CAT and currently located in Waterford, MI
- Specifically, the developed area will be limited to outdoor storage of construction equipment associated with a Shoring and Pump operation (see attached photos for type of items stored).
- The types of equipment and associated items are as follows:
 - Steel shoring boxes of various sizes
 - Sections of pipe of various sizes
 - Hosing and pumps
 - CAT equipment to lift and maneuver shoring boxes and piping

- The equipment and associated items identified above will be limited in height such that these will not be stored higher than the top of fence elevation to be constructed as part of the proposed development.
- There is no intent currently to build structures on the developed area/lots.

The proposed development will include the following elements to ensure integration with the existing outdoor storage (to the north) and improve the appearance of the vacant lot from the public view from Catherine Industrial Drive and the I-1 property to the west:

- An asphalt millings surface with proper drainage to the existing drainage way to the east will be installed after grading. Asphalt millings are an efficient re-cycled material that perform well for outdoor storage that will have traffic from large equipment needed to move the stored items. Our understanding is that the use of millings may not be identified as a surface material in the City's ordinances. Thus, we are proposing that a condition of the PRO agreement allow for this as a variance.
- Preservation of the existing drainage way on the east side of the property.
- Installation of an 8-foot high opaque fence along the south and west perimeter of the developed area. This will provide security and restrict the public view.
- To "soften" the impact of the fencing, a landscaping/green buffer will be utilized on the public side of the fence along the south and west perimeter. The landscaping will meet City requirements at a minimum.
- Retention of the existing emergency egress gravel road (for Fire Department access). A gate with Knox Box will be installed in the south fence-line to accommodate this access.

Operationally, the equipment to be stored in the developed area will arrive via the existing access off Novi Road. The average day typical traffic generated by the Shoring & Pump operation is ten trucks in the low-season (December through March) and twenty trucks in the high season (April through November).

In terms of long-term maintenance of the proposed development area, Michigan CAT will routine maintain the storage area to eliminate debris and over-grown vegetation. A professional landscaping contractor will be utilized to maintain the landscaping/green buffer.

The benefits for the City of Novi include additional revenue and employee salary generated by the Shoring & Pump operation. Revenue from this business had an annual average of \$3.45M over the past two years and the estimated revenue for 2021 is \$4.0M. Total gross salary for the staff that operate this business is \$1.3M annually. This development is required to be able to accommodate Shoring & Pump on the Novi Michigan CAT campus.

In terms of economic value generated by the follow-on construction, there will be jobs created as a result of the site improvements on the Catherine Drive Development (re-zoned lots) and a new building will be added to the existing part of the campus already zoned I-2. These are correlated activities. The estimated job creation value is as follows:

For the Catherine Drive Development, total duration for construction is estimated to be 28 days.

- Clearing & Grubbing: 2 operators and 4 laborers
- Cut / Fill / Grade: 2 operators and 2 laborers
- Asphalt millings: 2 operators and 2 laborers
- Fencing: 6 laborers
- Landscaping: 8 laborers.

For the New Building proposed for the existing part of the Michigan CAT campus, total duration for construction is estimated to be 59 days.

- Demo: 2 operators and 4 laborers
- Site prep: 2 operators and 1 laborer
- Concrete (structural): 1 operator, 4 carpenters, 1 laborer.
- Steel: 1 operator, 6 ironworkers
- Metal siding: 4 sheetmetal workers
- Concrete (slabs): 1 operator, 2 carpenters, 1 laborer, 4 cement masons
- Electricians: 2 (+2 more during underground and feeder)
- Plumbers: 2 (+2 more during underground)
- Pipefitters: 2
- HVAC Sheetmetal: 2

Another benefit to the Novi community is that a vacant lot will be improved and the public image from the cul-de-sac at the end of Catherine Industrial Drive will be vastly improved with the landscaping/green buffer. The emergency access gate to be in the fence line along Catherine Industrial Drive shall be a decorative metal gate.

The landscaping plan has provided more than the city guidelines require by providing a double-line of evergreens along the public borders (south and west). The delineation of the existing drainage way along the eastern border will improved and better defined.

As an additional benefit to the community, Michigan CAT will enhance the existing streetscape of Novi Road along the CAT campus. This will enhance the visual corridor for the recent residential development on the west side of Novi Road. The enhancements will include more shrubs, ornamental trees and edging/bedding treatments.

Sincerely,

Rich Potosnak

Rich Potosnak Director of Facilities & Real Estate **APPLICANT RESPONSE LETTER**

MI CAT RESPONSE LETTER – 11/10/21

CONSTRUCTION ESTIMATE: Our current construction estimate is approximately \$1,005,000.00 but this could increase/decrease as we finalize the scope of work during the PRO process and receive contractor bids.

Landscape:

3. The proposed landscape additions along Novi Road are appreciated. Please consider adding large shrubs or subcanopy trees to help soften the view of the heavy equipment from Novi Road more. This is a request, not a requirement.

No additional landscaping is being proposed beyond what is shown on the drawings that were most recently submitted.

4. Add a note stating that the existing tree at the south entrance will be removed.

A note for tree removal will be added on future submittals during the PRO process.

Fire:

When the property has limited frontage along external arterials, or topographic conditions on the external arterials reduce sight line distances so that a secondary access point cannot be established which will provide safe ingress and egress, the City shall require access roads for emergency vehicles, where feasible. A secondary access driveway shall be a minimum of twenty (20 feet in width and paved to provide all-weather access and shall be designed to support a vehicle of thirty-five (35) tons. Minimum easement width for secondary access driveways shall be twenty-five (25) feet. A permanent "break-away" gate shall be provided at the secondary access driveway's intersection with the public roadway in accordance with Figure VIII-K of the Design and Construction Standards. To discourage non-emergency vehicles, emergency access roads shall be designated by signage as for emergency access only, shall be separated from the other roadways by mountable curbs, and shall utilize entrance radii designed to permit emergency vehicles while discouraging non-emergency traffic. *(D.C.S. Sec 11-194 (a)(19))*

The Catherine drive property once developed will become one parcel with the current MI CAT property that is being occupied, and will have five means of egress in total, to include access on Catherine drive.

MUST provide documentation on the gate for the secondary access drive.

Documentation of the gate was submitted on 9/29/2021, but is attached to this email as well. The envisioned intent was to provide a decorative gate as a benefit, but with a breakaway shackle padlock as a requirement. We are willing to work with the Fire Marshal on this if there is something more specific that he would require or that the city uses in other places.



August 18, 2021

Mr. Christian Carroll, Planner City of Novi Planning Department 45175 West Ten Mile Road Novi, MI 48375

RE: MI CAT Catherine Access Parcel – JZ21-22 Response to Plan Review Comments from Planning and Engineering

Dear Mr. Carroll,

We have received the PRO Concept Plan Review for the MI CAT Catherine Access Parcel PRO per the review packet dated June 24, 2021. Responses to comments from Planning and Engineering are provided below:

REVIEW CONCERNS:

- 1. <u>Sign Location</u>: The applicant acknowledges that a rezoning sign must be installed on the property a minimum of 15 days prior to the public meeting.
- 2. <u>*Parking Setback:*</u> The boundary of the proposed asphalt millings have been more clearly identified on the enclosed plans.
- 3. <u>Outdoor Storage Yards:</u> Reponses to comments about landscaping are provided under separate cover;
- 4. Loading Space and Screening:
 - The enclosed plans have been updated to better define the access aisle through the site and how circulation will not conflict with the loading and unloading area.
 - Please note that the area in question is located approximately 600 feet from Novi Road and is currently obscured from view by a combination of existing buildings, fencing, and vegetation. The applicant believes that the existing conditions along with the proposed landscaping and fencing noted on the drawings will effectively screen the area from view from Novi Road.
 - A note has been added to the plans indicating the maximum height of the equipment to be stored at the size is 10 feet.
- 5. <u>General Layout Requirements</u>: The enclosed plans includes an Overall Site Plan showing the entirety of the Michigan CAT property.
- 6. <u>Economic Impact Information</u>: Information related to Economic Impact is provided under separate cover.
- 7. *Lighting/Photometric Plan:* No exterior lighting is proposed as part of this project.
- 8. <u>Variances as part of the PRO Agreement:</u> Additional variances/deviations are noted as part of the Landscaping resubmittal but from a Planning/Engineering perspective, the following deviations/conditions are requested as part of the PRO Agreement:
 - a. The applicant requests that millings be used for the surface material in lieu of pavement. Conventional pavement would not hold up well given the nature of the material, equipment, and frequency of use on the site. The applicant believes that this deviation is consistent with the intent of the Master Plan, it is compatible with the surrounding areas (Michigan CAT's existing campus includes millings) and that if the deviation were not granted, it would prohibit enhancement of the development.
 - b. In coordination with the aforementioned request and the use of millings on the site, the applicant proposes that no curb and gutter be included or required as part of the design. The applicant

В

believes that this deviation is consistent with the intent of the Master Plan, it is compatible with the surrounding areas (Michigan CAT's existing campus includes millings) and that if the deviation were not granted, it would prohibit enhancement of the development.

- c. The applicant requests an exemption to the striping requirement as asphalt millings will not support striping. The applicant believes that this deviation is consistent with the intent of the Master Plan, it is compatible with the surrounding areas (Michigan CAT's existing campus includes millings) and that if the deviation were not granted, it would prohibit enhancement of the development.
- 9. <u>*Tree Survey:*</u> A copy of the Tree Inventory drawing was previously provided. An additional copy is included as part of the Landscaping resubmittal.
- 10. *Emergency Access:* The enclosed plans have been updated to note a break-away gate at the Catherine Drive driveway to allow for Emergency Vehicle Access.

ENGINEERING REVIEW:

- General:
 - 1. Information on the adjacent section corners has been provided on the enclosed C100 drawing.
 - 2. Additional benchmark information has been provided on the enclosed C100 drawing.
 - 3. Note 8 on Sheet C101 has been updated to indicate required compliance with City of Novi requirements.
 - 4. Sheet C101 has been updated to provided better clarify between existing conditions and proposed improvements.
 - 5. The note concerning access through Catherine Drive has been removed from the drawings.
 - 6. Right-of-way information for Catherine Drive has been included on the enclosed C100 drawing.
 - 7. Sheet C110 has been updated to reflect existing and proposed sanitary sewer rim information.
 - 8. The intent is for the existing hydrant to remain. The C101 drawing has been updated to note the requirement of proposed bollards around the hydrant.
 - 9. Although no dewatering is anticipated, Note 15 has been added to Sheet C110 stating that if required, a dewatering plan must be submitted to the City for their review and approval.
 - 10. No site lighting is proposed as part of this project.
 - 11. No irrigation is proposed as part of this project.
- **Storm Water Management Plan:** The applicant acknowledges that additional information is required for approval as part of a future submittal. Such information will be provided at the appropriate time. In the meantime, please note the following responses to Staff's comments:
 - 12. The applicant acknowledges that the SWMP shall be designed in accordance with the City's requirements. Additional information will be provided as part of Final Plan Review.
 - 13. The drainage swales have been revised so they are vegetated swales.
 - 14. The applicant acknowledges that the improved area will be considered detained in the downstream regional basin and that detention tapping fees apply.
 - 15. The applicant acknowledges that additional calculations and requirements will apply in the event that the site is paved.
 - 16. Supporting runoff calculations will be provided as part of Final Plan Review.
 - 17. The applicant acknowledges that a maintenance access route is required. Additional information will be provided as part of Final Plan Review.
 - 18. The applicant acknowledges that a route providing access to the existing standpipe in the basin is required. Additional information will be provided as part of Final Plan Review.



- 19. The applicant acknowledges that a maintenance easement agreement for the exiting storm water basin is required. Additional information will be provided as part of Final Plan Review.
- 20. The configuration of the site has been updated to avoid impacting the exiting 25' vegetative buffer.
- **Paving and Grading:** The applicant acknowledges that additional information is required for approval as part of a future submittal. Such information will be provided at the appropriate time. In the meantime, please note the following responses to staff's comments:
 - 21. Information related to the requested deviations are further described above.
 - 22. Proposed contours have been updated to show appropriate connections to existing contours.
 - 23. Spot elevations have been added to the C110 drawing as requested.
 - 24. The applicant acknowledges that additional details related to the proposed millings are required. Additional information will be provided as part of Final Plan Review.
 - 25. The C110 drawing has been updated to include both existing and proposed utility structure information.
 - 26. The applicant acknowledges that additional details related to the proposed millings are required. Additional information will be provided as part of Final Plan Review.
 - 27. Additional information related to the emergency gate will be provided as part of Final Plan Review.

• Flood Plain:

28. The applicant concurs that the 100-year floodplain does not traverse the property.

- Soil Erosion and Sediment Control:
 - 29. The applicant acknowledges that a SESC Permit is required for the work. Additional information and applications will be submitted at a later date.
- Off-Site Easements:
 - 30. Information related to any required off-site easements (i.e. an easement for the existing storm water basin) will be provided as part of Final Plan Review.

• Additional Information Required:

 Additional items listed (include comments 31 through 48) are required to be submitted as part of Final Plan Review, as part of the Stamping Set, or in advance of construction. Additional information related to these comments will be provided at the appropriate time.

Sincerely,

Paul Furtaw, PE

BERGMANN

Enclosures



August 18, 2021

Mr. Christian Carroll, Planner **City of Novi Planning Department** 45175 W. Ten Mile Road Novi, Michigan 48375

Re: JZ21-22 MI CAT Catherine Access Parcel – Landscape

Dear Mr. Carroll:

We have received the PRO Concept Plan Review for the MI CAT Catherine Access Parcel PRO per the review packet dated June 24, 2021. Our responses to the Landscape Plan review comments are listed below:

LANDSCAPE ITEMS:

A. Deviations

- 1. Continuous Evergreen shrub "wall" to be substituted for canopy trees required for R.O.W. plantings.
- 2. Tree diversity reduced to allow heavy evergreen tree plantings for screening.
- 3. No deviation is needed for a berm since no berm is required per ordinance.

B. <u>Woodland Protection Plan</u>

4. Survey and Impact Plan Provided

C. Landscape Requirements

- 1. Street Address- Added to plans.
- 2. Adjacent Zoning Labels added to plans
- 3. Topo Boundary Survey See civil plans.
- 4. Woodland Protection Plan Provided.
- 5. Setback Limit Notes & Surface hatch pattern Revised.
- 6. No berm required per ordinance.
- 7. R.O.W. Canopy Trees Wavier noted above.
- 8. R.O.W. Sub-canopy Trees Required trees added to plan.
- 9. No transformers existing or proposed.
- 10. Basin Plantings Noted.
- 11. No Knotweed observed on site.

D. Landscape Notes and Details

- 1. Install date and other standard notes Added to plans.
- 2. Substitution Note Added to plan.

E. <u>Plant List</u>

- 1. Diversity increased and Deviation request noted above.
- 2. Planting cost provided.
- 3. Evergreen cost revised.
- 4. Tree protection provided See plans.
- 5. Property line planting note provided See plans.

Page | 2 MI CAT August 18, 2021

If you have any questions, please feel free to contact me at your convenience.

Sincerely,

SDA

Steve Deak, RLA, LEED AP Deak Planning + Design, LLC

ZONING ORDINANCE AMENDMENT 18.297: NEW PLANNED REZONING OVERLAY ORDINANCE

STATE OF MICHIGAN

COUNTY OF OAKLAND

CITY OF NOVI

ORDINANCE NO. 18.297

AN ORDINANCE TO AMEND THE CITY OF NOVI CODE OF ORDINANCES, ORDINANCE 14-271, THE CITY OF NOVI ZONING ORDINANCE, AS AMENDED, AT ARTICLE 2, DEFINITIONS, IN ORDER TO REVISE THE DEFINITION OF PLANNED **REZONING OVERLAY (PRO) CONDITIONS.** AND AT ARTICLE 7.0. "ADMINISTRATION, APPEALS, AND ENFORCEMENT." SECTION 7.13, AMENDMENTS TO ORDINANCE, SUBSECTION 2, PLANNED REZONING **OVERLAY (PRO), IN ORDER TO COMPREHENSIVELY REVISE THE REQUIREMENTS** OF THE ORDINANCE WITH RESPECT TO INTENT, ELIGIBLITY, APPROVAL, PROCEDURE, EFFECT OF APPROVAL, AMENDMENT, EXPIRATION AND **EXTENSION, AND EFFECTIVE DATE.**

THE CITY OF NOVI ORDAINS:

<u>Part I.</u>

That the City of Novi Zoning Ordinance, as amended, Article 2, Definitions, the definition of Planned Rezoning Overlay (PRO) Conditions, is hereby amended to include the following definition:

Planned Rezoning Overlay (PRO) Conditions: The conditions approved by the City Council as part of an approval under Section 7.13, including review and recommendation by the Planning Commission, which together with the PRO Agreement and PRO Plan shall constitute regulations for and in connection with the development and use of property approved with a PRO in conjunction with a zoning amendment.

Part II.

That the City of Novi Zoning Ordinance, as amended, Article 7, Administration, Appeals, and Enforcement, Section 7-13, Amendments to Ordinance, Subsection 2, Planned Rezoning Overlay, is hereby amended to read as follows in its entirety:

2. Planned Rezoning Overlay (PRO)

A. Optional form of development subject to City Council approval; intent

The Planning Commission and City Council have recognized that, in certain instances, it would be an advantage to both the City and to property owners seeking rezoning if a detailed plan of the proposed improvements, along with conditions and limitations that can be relied upon by the City, could be proposed as part of a petition for rezoning. Therefore, it is the intent of this Section to provide an election to property owners in connection with the submission of petitions seeking the amendment of this Ordinance to request approval of a rezoning with a Planned Rezoning Overlay (PRO) that would establish a site-specific use authorization under Section 503 of the Michigan Zoning Enabling Act (MZEA), Act 110 of 2006, being MCL 125.3503, so as to accomplish, among other things, the objectives of the zoning ordinance through a land development project review process based upon the application of site planning criteria to achieve integration of the proposed land development project with the characteristics of the project area.

The development authorized under this Section shall be considered an optional means of development only upon terms acceptable to the City. The provision of this option imposes no obligation on the City to encourage or foster its use. The decision whether to approve the use of this option shall be at the sole discretion of the City Council. This PRO option shall not be considered to be a conditional rezoning under Section 405 of the MZEA.

Through the review process and the use of an agreement recorded at the Oakland County Register of Deeds, this option permits flexibility in the regulation of land development in a way that provides benefits to both the City and the property owner, through a negotiated development agreement approved by the City, while ensuring that the land use or activity authorized will be compatible with adjacent uses of land, the natural environment, and the capacities of public services and facilities affected by the land use and that the land use or activity is consistent with the public health, safety, and welfare of the City.

B. **Election by applicant; eligibility**

- i. A person owning or controlling land shall have the option of making an election under this Section 7.13.2 in connection with a submission of a petition seeking a rezoning. Such election may be made at the time the application for rezoning is filed, or at a subsequent point in the process of review of the proposed rezoning. The election shall be made by filing an application provided by the City conforming with this section for approval of a PRO that would establish a site-specific use authorization if the petition for rezoning is granted. Such election shall be to seek a rezoning with PRO pursuant to Section 503 of the MZEA, MCL 125.3503, as amended, which would represent a legislative amendment of this Ordinance under that statutory provision.
- ii. In order to be eligible for the proposal and review of a rezoning with PRO, an applicant must propose a rezoning of property to a new zoning district classification, and must, as part of such proposal, propose clearly-identified site-specific conditions relating to the

proposed improvements that (1) are in material respects, more strict or limiting than the regulations that would apply to the land under the proposed new zoning district, including such regulations or conditions as set forth in Subsection C below; and (2) constitute an overall benefit to the public that outweighs any material detriments or that could not otherwise be accomplished without the proposed rezoning.

iii. The applicant for a PRO shall follow the procedures and provide the information required for a PRO application as set forth in the City's Site Plan and Development Manual, as amended.

C. Approval of rezoning with PRO

- 1. Submission of application required. Pursuant to Section 503 of the MZEA, MCL 125.3503, as amended, the City Council, following a public hearing held by the Planning Commission and its recommendation hereunder, may approve a petition for a rezoning with a PRO.
 - a. Components of the PRO. As an integral part of the PRO, the following shall be required:
 - (1) The PRO Plan as initially submitted shall be a conceptual plan showing the general layout and dimensions of the proposed physical improvements to the site that shall be shown in sufficient detail and allow the verification of any proposed ordinance deviations and any conditions being offered, including the following:
 - a. The location of existing and proposed buildings;
 - b. Proposed uses within the buildings and on all affected property;
 - c. Proposed curb cuts, parking, streets, and drives;
 - d. Preliminary landscape plan;
 - e. Preliminary engineering plan and stormwater facilities;
 - f. Site survey and legal description; and
 - g. All items as shown or required on the rezoning application form.

h. Locations of all lakes, streams, rivers, ponds, and drainage ways, and any existing regulated woodlands on-site, and any proposed impacts to those features.

The PRO Plan may also include:

- a. Building floor plans and building elevations;
- b. The total number of buildings and dwelling units by type (e.g., one-bedroom, two-bedroom, and the square footage of the same) if multiple family zoning or use is proposed;
- c. A plan showing the required open space calculations;
- d. Phasing plan, if proposed;
- e. Location and size of proposed site signage; and
- f. Other items as may be determined by the City.

The final approved PRO Plan shall include such detail as shall be required by the City Council in accordance with this Section, following recommendation by the Planning Commission. The approved PRO Plan shall not replace the requirement for preliminary and final site plan review and approval, or subdivision or condominium approval, as the case may be, which shall be required as set forth below. However, at the City's sole option, the applicant may be permitted to combine the PRO Plan approval and preliminary site plan approval processes into one application, in which case the PRO application and PRO Plan shall provide all the information required for site plan approval under this Ordinance, the City Code, and the City's Site Plan Development Manual.

(2) PRO Conditions. These conditions to the PRO approval are an integral part of the development approval process as described herein and shall be required by the City Council following recommendation by the Planning Commission. The PRO Conditions shall not authorize uses of land not permitted in the district proposed by the rezoning, and shall not permit uses or development expressly or implicitly prohibited in the PRO Agreement.

- (3) PRO Agreement. This document shall be prepared by the City Attorney, reviewed and commented upon by or on behalf of the applicant, and approved by the City Council. It shall incorporate the PRO Plan and set forth the PRO Conditions and any additional conditions imposed pursuant to MCL 125.3504, as amended, together with any other terms mutually agreed upon by the parties (including the minimum provisions specified in the definition of PRO Agreement, above).
- (4) PRO Deviations. As part of its review and approval of the PRO, the City Council may authorize deviations from height, area, and bulk standards (but not use or density standards) of this Ordinance. The City Council may also, to the extent permitted, authorize as part of its approval deviations from other regulations (e.g., design and construction standards, sign regulations, and the like). These deviations shall be reduced to writing and shown on the PRO Plan and also listed in the PRO Agreement.
- (5) Narrative. The PRO application shall include a written narrative explaining the development project and any proposed PRO Conditions and requested PRO Deviations. All such Conditions and Deviations shall be described in as much detail as is possible at the time of application. The narrative shall identify in text the intended land uses, the site-specific limitations and restrictions proposed, and the benefits to the public that are required to be provided as the basis for the PRO as set forth in the Standards for Approval in subsection (ii) below.
- b. Manner of designation on zoning map. If approved, the zoning district classification of the rezoned property shall consist of the district to which the property has been rezoned, accompanied by a reference to "PRO, Planned Rezoning Overlay." The Zoning Map shall specify the new zoning district including a reference to "PRO"; e.g., the district classification for the property might be "RM-1, Low Density, Low-Rise Multiple Family with PRO, Planned Rezoning Overlay," with a Zoning Map Designation of "RM-1/PRO." Development and use of the property so classified and approved shall be restricted to the permission granted in the PRO Plan and PRO Agreement, subject to the PRO Conditions, and no other development or use shall be permitted.

- c. Compliance with underlying district regulations; PRO Deviations. The use of the property in question shall, subject to sub-paragraphs (1) and (2), below, be in total conformity with all regulations governing development and use within the zoning district to which the property has been rezoned, including, without limitation, permitted uses, lot sizes, setbacks, height limits, required facilities, buffers, open space areas, and land use density; provided, however, the following shall apply:
 - (1)Restrictions/limitations not required by ordinance. Development and use of the property shall propose and be subject to, following City Council review and approval, requirements shown, depicted, or specified on the PRO Plan, and/or in the PRO Conditions imposed, and/or in other conditions and provisions set forth in the PRO Agreement, that are more restrictive, in ways that are material and identifiable and capable of being shown or described and as required in this Ordinance. Such PRO Plan, PRO Conditions, and PRO Agreement shall overlay and supersede all inconsistent regulations otherwise applicable under this Ordinance.
 - (2) *PRO Deviations.* As part of the grant of final approval of a PRO, the City Council shall be authorized to grant deviations from the strict terms of this Ordinance governing dimensional requirements on the property.

Deviations granted hereunder shall be justified by documentation provided by the applicant in a form sufficient to allow recommendation by the Planning Commission and acceptable to the City Council. This documentation may include, at the City's discretion, additional traffic or infrastructure studies, environmental studies, market assessments, or the like beyond those required by ordinance or the Site Plan Manual.

The City may, at its discretion, consider the following in determining whether to grant each such deviation:

a. The PRO Plan, with the deviation, demonstrates an innovative, unified, planned approach to developing the site that has resulted in a proposal for a higher quality development than the City could otherwise require, and that the Ordinance standard, if the deviation were not granted, would likely prohibit an enhancement of the development that would be in the public interest or would significantly impair the use or operation of the overall development.

- b. The applicant has proposed measures that will eliminate, minimize, or mitigate any negative impacts of the deviation, and that the deviation will not be detrimental to the public health, safety, or welfare of the occupants of the development, the surrounding neighborhood, or the City as a whole.
- c. The PRO Plan, with the deviation, meets the standards for approval under this Section, including the provision of restrictions or limitations on the use or development not otherwise required by the Ordinance.
- ii. Standards for approval. The City Council shall apply the following standards in evaluating and acting upon the PRO and shall make the specific findings required hereunder. While the City Council shall have the full discretion afforded it by law to determine whether to grant the application under this option, the applicant shall have the burden of demonstrating that the following requirements and standards are met by the PRO Plan, Conditions, and PRO Agreement:
 - a. The PRO accomplishes the integration of the proposed land development project with the characteristics of the project area in such a manner that results in an enhancement of the project area as compared to the existing zoning that would be unlikely to be achieved, or would not be assured, in the absence of the use of a PRO.
 - b. Sufficient conditions have been included on and in the PRO Plan and the PRO Agreement such that the City Council concludes, in its discretion, that, as compared to the existing zoning and considering the site-specific land use proposed by the applicant, it would be in the public interest to grant the rezoning with PRO. In determining whether approval of a proposed application would be in the public interest, the benefits which would reasonably be expected to accrue from the proposal shall be balanced against, and be found to clearly outweigh the reasonably foreseeable detriments thereof, taking into consideration reasonably accepted planning, engineering, environmental and other principles, as presented to the City Council, following recommendation by

the Planning Commission, and also taking into consideration the special knowledge and understanding of the City by the City Council and Planning Commission.

The PRO Conditions shall not authorize uses or development not permitted in the district proposed by the zoning (and shall not permit uses or development expressly or implicitly prohibited in the PRO Agreement), and may include some or all of the following, in addition to conditions that may be imposed by the City under MCL 125.3504:

- (1) Establishment of development features such as the location, size, height, area, or mass of buildings, structures, or other improvements in a manner that cannot be required under the Ordinance or the City's Code of Ordinances, to be shown on the PRO Plan.
- (2) Specification of the maximum density or intensity of development and/or use, as shown on the PRO Plan and expressed in terms fashioned for the particular development and/or use (for example, and in no respect by way of limitation, units per acre, maximum usable floor area, hours of operation, and the like).
- (3) Provision for setbacks, landscaping, and other buffers in a manner that exceeds what the Ordinance of the Code of Ordinances can require.
- (4) Exceptional site and building design, architecture, and other features beyond the minimum requirements of the Ordinance or the Code of Ordinances.
- (5) Preservation of natural resources and/or features, such as woodlands and wetlands, in a manner that cannot be accomplished through the Ordinance or the Code of Ordinances and that exceeds what is otherwise required. If such areas are to be affected by the proposed development, provisions designed to minimize or mitigate such impact.
- (6) Limitations on the land uses otherwise allowed under the proposed zoning district, including, but not limited to, specification of uses that are permitted and those that are not permitted.
- (7) Provision of a public improvement or improvements that would not otherwise be required under the

ordinance or Code of Ordinances to further the public health, safety, and welfare, protect existing or planned uses, or alleviate or lessen an existing or potential problem relating to public facilities. These can include, but are not limited to, road and infrastructure improvements; relocation of overhead utilities; or other public facilities or improvements.

- (8) Improvements or other measures to improve traffic congestion or vehicular movement with regard to existing conditions or conditions anticipated to result from the development.
- (9) Improvements to site drainage (storm water) or drainage in the area of the development not otherwise required by the Code of Ordinances.
- (10) Limitations on signage.
- (11) Creation or preservation of public or private parkland or open space.
- (12) Other representation, limitations, improvements, or provisions approved by the City Council.

The restrictions, limitations, promises, undertakings, and conditions that are set forth in the PRO Plan, PRO Conditions, and PRO Agreement will run with the land and be enforceable in perpetuity unless amended by mutual agreement of the City and the applicant. There shall, where required by the City, be a written understanding for the permanent maintenance of any improvements or beneficial provisions made a condition of approval hereunder, including a method for paying for the cost of same, including the construction or maintenance of same by the applicant, or by or on behalf of the City in the event the applicant fails to timely perform after notice.

c. Compliance with all of the General Standards for the approval of uses subject to special conditions are met, as enumerated in Section 6.1.2.C.

D. **Procedure for Application, Review and Approval**

The City Council is the decision-making body for purposes of this optional form of development as a legislative action. The Planning Commission's recommendation is not binding on the City Council.

- i. Application. At the time of making application for amendment of this ordinance seeking a rezoning of property, or at a later time during the process of City consideration of such rezoning, a person owning or controlling land may submit an application for approval of a PRO to apply in conjunction with the rezoning. The application shall include the information described in Section C above, including a statement regarding eligibility for PRO approval under Subsection 2.B.ii.
- ii. Initial staff review and report. Upon submission of a complete application, the Community Development Department shall undertake a review of the application (with the assistance consultants, if desired by staff) and prepare an initial report regarding the application for review by the Planning Commission and City Council, including such information and comment as the Department deems appropriate.
- iii. Initial submission to Planning Commission and City Council for eligibility reviews. Before the application is submitted to the Planning Commission for formal action, it shall be submitted to the Planning Commission for an initial review of eligibility of the application under Subsection 2.B.ii above. The submission shall be informational only, although the Planning Commission members shall have the opportunity to review and make comments upon the eligibility of the proposal. The Planning Commission's review and comments shall not constitute a recommendation and shall not be binding upon the applicant or the City. This initial meeting of the Planning Commission shall also be noticed as a public hearing before the on a proposed legislative amendment of the Zoning Ordinance pursuant to Section 503 of the MZEA.

Within 45 days after the submission to the Planning Commission, the application shall be forwarded to the City Council, which shall have a similar opportunity to review and comment upon the eligibility of the proposal. The City Council's review and comments shall not constitute a recommendation and shall not be binding on the applicant or the City. The initial reviews of both the Planning Commission and the City Council are intended to provide only an initial indication to the applicant as to whether an applicant should proceed to a formal submission of the PRO application.

The applicant may make changes, additions, or deletions to its application as a result of the Planning Commission's and/or the City Council's comments as to eligibility before making its formal submission.

iv. Formal submission of application; Planning Commission action. Following the initial review process described above, and before submission to the Planning Commission for action, the Plan Review Center shall undertake a full staff review of the application. The proposed rezoning with PRO shall be noticed for public hearing before the Planning Commission as a proposed legislative amendment of the Zoning Ordinance pursuant to Section 503 of the MZEA, MCL 125.3503, as amended. The Planning Commission may hold a preliminary meeting to discuss the application before setting it for public hearing. Following the public hearing, and further deliberations as deemed appropriate by the Planning Commission, the Planning Commission shall make a recommendation to the City Council on the proposed rezoning with PRO. The recommendation may be to deny, to approve, or to approve with conditions.

- v. City Council action on PRO application. Upon receipt of the recommendation of the Planning Commission, the City Council shall commence deliberations on the proposed rezoning with PRO. If the City Council determines that it may approve the rezoning with PRO, the City Council shall specify tentative conditions under Section 504 of the MZEA, MCL 125.3504, as amended, and direct the City Attorney to work with the applicant in the development of a proposed PRO Agreement. Upon completion of the PRO Agreement, the City Council shall make a final determination to approve, approve with conditions, or deny the rezoning with PRO.
- E. Effect of Approval. Approval of the PRO Plan and PRO Agreement confirms only the rezoning of the property, subject to any conditions imposed as reflected in the PRO Plan and after recordation as set forth in Paragraph H below. Approval of the usual preliminary site plan and final site plan as set forth in Section 6.1 shall be required before any improvements to the property may be undertaken. As described in Section C above, the applicant may, with the City's approval, pursue PRO Plan approval and preliminary site plan approval commensurately. However, once an area has been included with within a PRO Plan that has been recorded, no development may take place in such area nor may any use thereof be made except in accordance with such PRO Plan and PRO Agreement or in accordance with a Council-approved amendment thereto, unless the plan expires as provided herein.

The Zoning Board of Appeals shall have authority with respect to matters within the PRO Plan and PRO Agreement except as may be provided in the PRO Agreement.

F. Amendment of PRO Agreement. Amendment of an approved and recorded PRO Agreement shall be proposed, reviewed, and approved in the same manner as a new rezoning with PRO. Notwithstanding the foregoing, minor modifications to the approved PRO Plan can be approved administratively if the Zoning Ordinance would otherwise allow

an administrative site plan review and approval, so long as the City Planner determines that the modifications (i) are minor, (ii) do not deviate from the general intent of the PRO Plan, and (iii) result in reduced impacts on the surrounding development and existing infrastructure. The City Planner may also defer the question to the Planning Commission. The Planning Commission shall also be permitted to authorize minor amendments to the PRO Plan in its review of the preliminary site plans with regard to parkingrelated, landscaping-related, and façade-related requirements, provided that it would otherwise have that authority under the Zoning Ordinance and such amendments would not be inconsistent with the PRO Conditions or the PRO Agreement. The Planning Commission may also defer the question to the City Council.

- G. **Recordation of PRO Agreement.** A rezoning with PRO shall become effective following publication in the manner provided by law and City Charter, and, after recordation of the PRO Agreement, whichever is later.
- H. Fee. The applicant for a rezoning with PRO shall pay as a fee the City's costs and expenses incurred by the City in the review of and preparation of documents for a rezoning with PRO. An escrow shall be established in an amount specified by City Council Resolution, and additional reasonable amounts shall be contributed as required in order to complete the process of review and approval. Any unexpended amounts from such escrow shall be returned to the applicant.
- I. **Expiration; extension**. Unless otherwise agreed to by City and the applicant as documented in the PRO Agreement, the rezoning with PRO shall expire following a period of two (2) years from the effective date of the PRO Agreement unless bona fide development of the property, pursuant to the approved building and other required permits issued by the City, commences within such two-year period and proceeds diligently and in good faith as required by the ordinance to completion, subject to the following.
 - i. In the event bona fide development has not commenced within two (2) years from the effective date of the rezoning, the rezoning and PRO shall be void and of no effect, unless otherwise provided in the PRO Agreement, which may provide that the terms and conditions of the PRO shall not expire and shall run with the land and be in the nature of a deed restriction. No approved PRO Plan shall expire after development commences, except with the approval of the Council and of all parties in interest in the land.
 - ii. If development and/or actions are undertaken on or with respect to the property in violation of the PRO Agreement, such development and/or actions shall constitute a nuisance per se. In such case, the City may issue a stop work order relative to the property and seek any other lawful remedies. Until curative action is taken to bring the

property into compliance with the PRO Agreement, the City may withhold, or, following notice and an opportunity to be heard, revoke permits and certificates, in addition to or in lieu of such other lawful action to achieve compliance.

- iii. For good cause, the City Council may grant an extension of the rezoning with PRO for a period of up to two (2) years, and may grant at the conclusion of such extension additional subsequent extensions for similar periods of time. In determining whether good cause exists for an extension, the City Council shall consider the following factors:
 - a. The applicant has demonstrated that required utility services have been delayed;
 - The applicant has demonstrated that technical reviews of the final site plan (e.g., related to engineering approvals or approvals by other agencies) have raised unforeseen development delays;
 - c. The applicant has demonstrated that unforeseen economic events or conditions have caused delays;
 - d. The approved PRO Plan to be extended is in compliance with all current site plan criteria and current ordinances, laws, codes, and regulations;
 - e. There is no pending zoning ordinance amendment that would otherwise substantially change the requirements of final site plan approval for the approved PRO Plan.
- iv. If the rezoning with PRO becomes void in the manner provided herein:
 - a. The City will initiate a new rezoning of the property to a reasonable district classification in accordance with the procedure provided by law for rezonings in cities. Until such time as a new zoning district classification of the property has become effective, no development shall be undertaken or permits for development issued.
 - **b.** The applicant may also seek a new rezoning of the property.

J. **Effective date.** The effective date of this ordinance amendment is September 14, 2021. PROs that have been approved by City Council prior to that effective date are not to be considered non-conforming. The PRO Plans and PRO Agreements shall be and remain valid and effective. Any amendments to such PRO Plans and PRO Agreements, however, shall be subject to the requirements of this amended ordinance. The expiration and extension provisions shall apply to such PRO Plans. **<u>PART III.</u>** Should any section, subdivision, clause, or phrase of this Ordinance be declared by the courts to be invalid, the validity of the Ordinance as a whole, or in part, shall not be affected other than the part invalidated.

PART IV. Savings Clause. The amendment of the Novi Code of Ordinances set forth in this Ordinance does not affect or impair any act done, offense committed, or right accruing, accrued, or acquired or liability, penalty, forfeiture or punishment, pending or incurred prior to the amendment of the Novi Code of Ordinances set forth in this Ordinance.

<u>PART V.</u> Repealer. All other Ordinance or parts of Ordinance in conflict herewith are hereby repealed only to the extent necessary to give this Ordinance full force and effect.

PART VI. Effective Date: Publication. Public hearing having been held hereon pursuant to the provisions of Section 103 of Act 110 of the Public Acts of 2006, as amended, the provisions of this Ordinance shall be published within fifteen (15) days of its adoption by publication of a brief notice in a newspaper circulated in the City of Novi stating the date of enactment and effective date, a brief statement as to its regulatory effect and that a complete copy of the Ordinance is available for public purchase, use and inspection at the office of the City Clerk during the hours of 8:00 A.M. to 5:00 P.M., Local Time. The provisions of this Ordinance shall become effective seven (7) days after its publication.

Made, Passed and Adopted by the Novi City Council this 30th day of August, 2021.

Robert J. Gatt, Mayor MAN Contney Hanson, City Clerk

Certificate of Adoption

I hereby certify that the foregoing is a true and complete copy of the ordinance adopted at the regular meeting of the Novi City Council held on the 30th day of August, 2021.

athe

Cortney Hanson, City Clerk

Adopted:08/30/2021Published:09/09/2021Effective:09/16/2021

Certificate of Clerk

I hereby certify that the foregoing ordinance was published by posting a copy thereof at each of the following times and places within the City of Novi, on the 31st day of August, 2021.

1. Novi City Hall

45175 Ten Mile Road

2. Novi Library

45255 Ten Mile Road

I do further certify that on the 9th day of September, 2021 said Ordinance Amendment 18.297 was published in brief in the Novi News, a newspaper published and circulated in said City.

Cortney Hanson, City Clerk