CITY of NOVI CITY COUNCIL



Agenda Item 8 March 13, 2017

SUBJECT: Approval of the request of Hadley's Towing, JSP 16-33, with Zoning Map Amendment 18.715, to rezone property in Section 17, located on the south side of Grand River Avenue between Wixom Road and Beck Road from I-1, (Light Industrial) to I-2 (General Industrial), subject to the related Planned Rezoning Overlay (PRO) Agreement, and corresponding PRO Concept Plan. The property totals 17.78 acres and the applicant is proposing to rezone approximately 5.6 acres of the northerly portion of the property to accommodate a vehicle towing business and outdoor storage yard.

SUBMITTING DEPARTMENT: Community Development Department – Planning

Barb

CITY MANAGER APPROVAL:

BACKGROUND INFORMATION:

The petitioner is requesting to rezone 5.6 acres of an approximately 17.76-acre property located on the south side of Grand River Avenue between Beck and Wixom Roads from I-1 (Light Industrial) to I-2 (General Industrial) with a Planned Rezoning Overlay (PRO). The applicant states that the rezoning request is necessary to use of the rezoned portion of the property as an outdoor storage yard for the towing business.

The applicant is proposing to develop the property in two phases. The first phase includes construction of 155 parking spaces to store towed vehicles and the future phase would include 113 spaces. The applicant is proposing to use the existing building on the north part of the property for their operational uses. The current plan includes the addition of a berm and with landscaping to provide better screening of the towed vehicles from the adjacent property. As a part of the discussions with the applicant, the berm and landscape screening will be protected by a proposed conservation easement. The plan also indicated two alternate locations for storm water detention (Area A and area B). If the rezoning is approved, the applicant would determine the exact location for the storm water detention pond at the time of Preliminary Site Plan review.

The PRO option creates a "floating district" with a conceptual plan attached to the rezoning of a parcel. As part of the PRO, the underlying zoning for a part of the subject parcel is proposed to be changed (in this case from I-1 to I-2) and the applicant enters into a PRO agreement with the City, whereby the City and the applicant agree to tentative approval of a conceptual plan for development of the site. Following final approval of the PRO concept plan and PRO agreement, the applicant will submit for Preliminary and Final Site Plan approval under standard site plan review procedures. The PRO runs with the land, so future owners, successors, or assignees are bound by the terms of the agreement, absent modification by the City of Novi. If the development has not begun within two (2) years, the rezoning and PRO concept plan expires and the agreement becomes void.

The Planning Commission held a Public hearing on September 28, 2016, and considered a revised Concept Plan on December 7, 2016, following which it <u>recommended approval of</u> the application to City Council.

The City Council considered the request at the meeting on January 23, and <u>tentatively approved the request</u>, subject to the preparation of a PRO Agreement. The Agreement has now been prepared and the applicant has agreed to the PRO Conditions as detailed near the end of the motion sheet.

Master Plan for Land Use

The Future Land Use Map of the 2010 City of Novi Master Plan for Land Use identifies this property as Office Research Development and Technology. While the proposed zoning is not consistent with the recommendations of the Master Plan for Land Use, the latest version of the Master Plan has not yet received final approval, but is anticipated to be presented to the Planning Commission soon. If the City deems that the proposed concept is a reasonable use, this matter may be addressed by the Planning Commission when the Final version of the Master Plan for Land Use is presented. The property to the south of the subject parcel is Master Planned Suburban Low-Rise. The property to the west and across Grand River Avenue are planned for Community Commercial and to the east Office Research Development and Technology.

The proposal would follow objectives listed in the Master Plan for Land Use including the following:

- 1. <u>Objective:</u> The City, working with the development community and partners, should continue to foster a favorable business climate. <u>The proposal would allow a desirable location for a new business investment.</u>
- 2. <u>Objective</u>: Encourage developers to utilize development options currently available through the Novi Zoning Ordinance that preserve natural features on properties. <u>The concept plan would allow protecting a majority of existing wetlands on site.</u>

Ordinance Deviations Requested

Section 7.13.2.D.i.c(2) permits deviations from the strict interpretation of the Zoning Ordinance within a PRO agreement. These deviations must be accompanied by a finding by City Council that "each Zoning Ordinance provision sought to be deviated would, if the deviation were not granted, prohibit an enhancement of the development that would be in the public interest, and that approving the deviation would be consistent with the Master Plan and compatible with the surrounding areas." Such deviations must be considered by City Council, who will make a finding of whether to include those deviations in a proposed PRO agreement.

The concept plan submitted with an application for a rezoning with a PRO is not required to contain the same level of detail as a Preliminary Site Plan. Staff has reviewed the concept plan in as much detail as possible to determine what deviations from the Zoning Ordinance are currently shown. In many cases, additional information is required to make a determination if a deviation is required. The applicant may choose to revise the concept plan to better comply with the standards of the Zoning Ordinance, or may proceed with the plan as submitted with the understanding that those deviations would have to be approved by City Council in a proposed PRO agreement. The following are deviations from the Zoning Ordinance and other applicable ordinances requested by the applicant and supplemented by staff and consultant recommendations:

- Planning Deviation for outdoor storage and screening extending into the required front yard setback of the district as the proposed yard has little to no visibility from Grand River Avenue, as listed in Section 4.55.
- Landscape deviation for absence of required interior parking lot landscaping islands or trees as listed in Section 5.5.3.C to allow for easy maneuverability of tow trucks and towed vehicles.
- 3. All parking bays exceed the maximum 15 spaces (up to a maximum of 44 spaces provided) as listed in Section 5.5.3.C. to allow for easy maneuverability of tow trucks and towed vehicles.
- 4. Landscape deviation for absence of required berm along Grand River frontage greenbelt as listed in Section 5.5.3.B.ii and iii. due to lack of space.
- 5. Landscape deviation for absence of required street trees along Grand River frontage as listed in Section 5.5.3.E.i.c and LDM 1.d. due to lack of space.
- 6. Traffic Deviation for painted end islands instead of raised end islands as listed in Section 5.3.12 to allow for easy maneuverability of tow trucks and towed vehicles.
- 7. City Council variance for the exclusion of bicycle parking, as required per section 5.16 due to nature of the proposed use.
- 8. City Council variance for lack of a traffic impact study due to the nature of the proposed use.

Public Benefit under PRO Ordinance

Section 7.13.2.D.ii states that the City Council must determine that the proposed PRO rezoning would be in the public interest and the public benefits of the proposed PRO rezoning would clearly outweigh the detriments. The proposed agreement lists the following public benefits:

- 1. Applicant's use of the existing impound yard located at 25460 Trans X Road shall cease upon occupancy of the land by Applicant for the use described in this Agreement.
- Applicant shall provide a landscape berm and landscape screening to reduce site
 visibility from any future buildings on the vacant parcel to the East. The location
 and size of the berm shall be generally as depicted on the PRO Plan, subject to final
 site plan approval.

While there was some discussion at the City Council meeting about whether the applicant was offering to place any land in a conservation easement, there has been no offer by the applicant to do so.

PRO Conditions

The applicant is required to submit a conceptual plan and a list of terms that they are willing to include with the PRO agreement. The agreement lists the following limiting conditions:

- 1. The Zoning Map amendment from I-1 (Light Industrial) to I-2 (General Industrial) is limited to a 5.6-acre are of a 17.78-acre property as indicated in the Concept Plan. There shall be no further requests for expanding the proposed 5.6-acre rezoning area as shown on the concept plan.
- The development shall be constructed in two phases. The first phase will include construction of 155 parking spaces to store towed vehicles. A second phase is authorized but not required, and may include up to 113 spaces.

- 3. The additional berm and landscaping required to provide additional screening to the property to the east shall be protected by a permanent landscape easement, in a form to be approved by the City. The exact size and location of the berm and easement, and the extent of plantings shall be generally as depicted in the PRO Plan, subject to final site plan approval. The berm and plantings shall be installed prior to the use of Phase I of the new paved area.
- 4. If the Applicant, or a successor or company that acquires the Applicant, ceases operation of the proposed outdoor vehicle storage operation at the site, then the City shall have the ability, without objection or challenge in any way by Applicant, to rezone the land to its prior classification of I-1, Light Industrial. Applicant hereby represents that such prior classification will, at the time of rezoning, represent a valid and reasonable use of the land. For purposes of this provision, the representations of Applicant and the rights of the City both as set forth in Paragraph 6 of this Agreement shall apply.
- 5. Applicant shall participate financially in, and shall cooperate with the City with respect to, one or more of the recommendations of the Draft Master Plan for Land Use for this section of the Grand River Avenue corridor, and in the expected recommendations of the Grand River Avenue Corridor Improvement Authority (such as landscaping, lighting, pedestrian amenities, artwork, or the necessary easements and access for such improvements). The amount of Applicant's financial participation shall be determined by the City, but shall not exceed \$10,000.00.
- 6. All conditions listed in staff and consultant review letters attached as **Exhibit C**, provided that minor modifications to the PRO Plan may be approved by the City as part of the site plan approval process.

RECOMMENDED ACTION:

Approval of the request of Hadley's Towing, JSP 16-33, with Zoning Map Amendment 18.715, to rezone property in Section 17, located on the south side of Grand River Avenue between Wixom Road and Beck Road from I-1, (Light Industrial) to I-2 (General Industrial), subject to the related Planned Rezoning Overlay (PRO) Agreement, and corresponding PRO Concept Plan as reviewed by the Planning Commission on December 7, 2016, subject to the conditions listed in the staff and consultant review letters, and with any changes and/or conditions as discussed at the City Council meeting, and any final minor alternation or amendments required in the determination of the City Manager and City Attorney to be incorporated by the City Attorney's office prior to the execution of the final agreement.

This motion is made because:

- a. The rezoning request fulfills two objectives of the Master Plan for Land Use by fostering a favorable business climate and welcoming new business.
- b. The rezoning is a reasonable alternative as the proposed use is less intense of uses that would be typically allowed under I-2 zoning and puts to use a vacant parcel and is adjacent to other parcels of similar use.
- c. The rezoning will have no negative impact on public utilities.

Maps Location Zoning Future Land Use **Natural Features**

16-33 Hadleys Towing PRO

Location





LEGEND Sections



City of Novi

Dept. of Community Development City Hall / Civic Center 45175 W Ten Mile Rd Novi, MI 48375 cityofnovi.org

Map Author: Sri Komaragiri Date: 09/15/16 Project:16-33 Hadleys Towing PRO Version #: 1

Fee 0 110 220 440 660

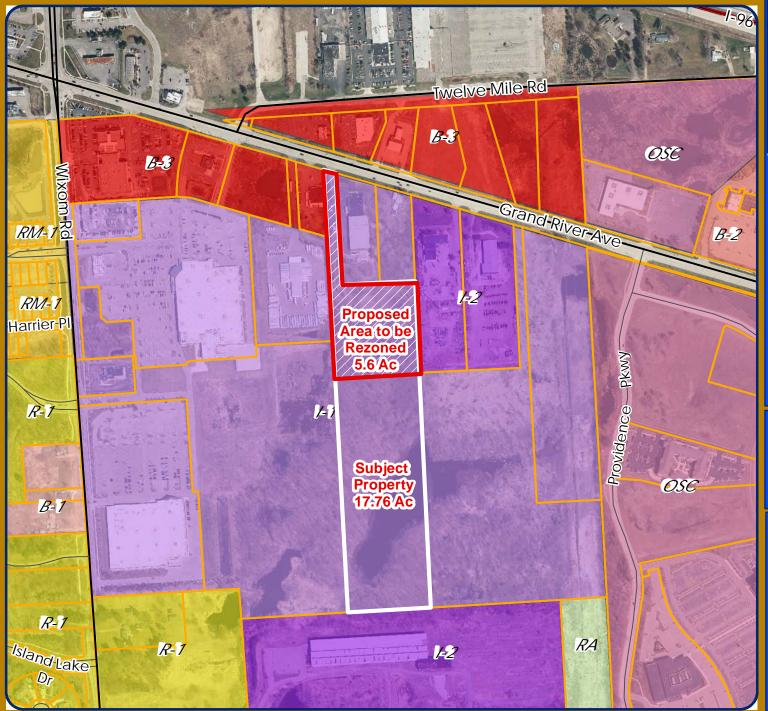


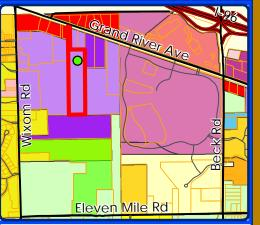
1 inch = 498 feet

MAP INTERPRETATION NOTICE

Map information depicted is not intended to replace or substitute for any official or primary source. This map was intended to meet National Map Accuracy Standards and use the most recent, accurate sources available to the people of the City of Novi. Boundary measurements and area calculations are approximate and should not be construed as survey measurements performed by a licensed Michigan Surveyor as defined in Michigan Public Act 132 of 1970 as amended. Please contact the City GIS Manager to confirm source and accuracy information related to this map.

16-33 Hadleys Towing PRO Zoning





R-A: Residential Acreage

LEGEND

R-1: One-Family Residential District

R-1: One-Family Residential District

R-4: One-Family Residential District

RM-1: Low-Density Multiple Family

RM-2: High-Density Multiple Family

B-1: Local Business District

B-2: Community Business District

B-3: General Business District

FS: Freeway Service District

I-1: Light Industrial District

I-2: General Industrial District

OS-1: Office Service District

OSC: Office Service Commercial

OST: Office Service Technology



City of Novi

Dept. of Community Development City Hall / Civic Center 45175 W Ten Mile Rd Novi, MI 48375 cityofnovi.org

Map Author: Sri Komaragiri Date: 09/15/16 Project:16-33 Hadleys Towing PRO Version #: 1

0 110 220 440 660



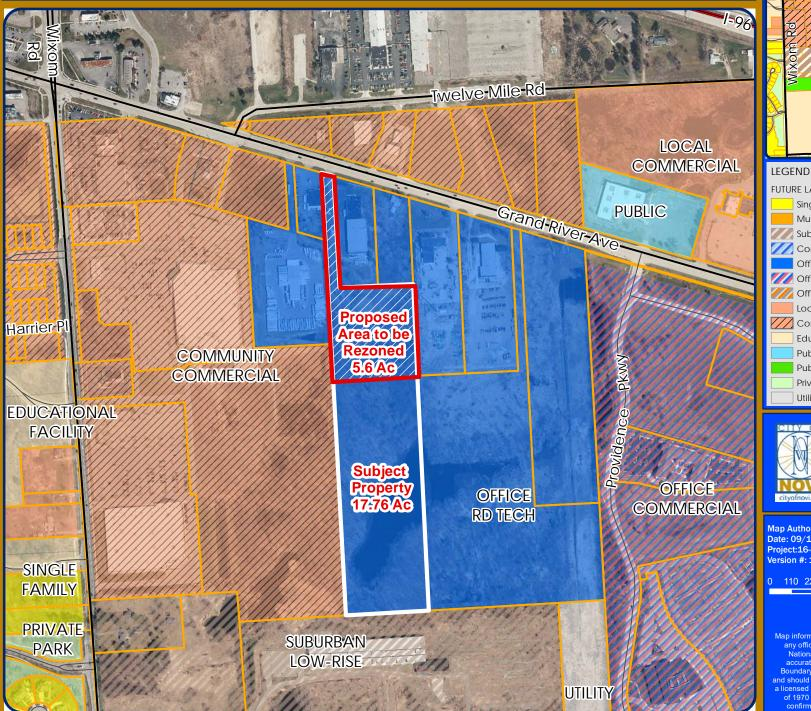
1 inch = 498 feet

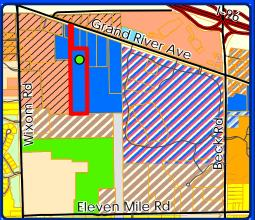
MAP INTERPRETATION NOTICE

Map information depicted is not intended to replace or substitute for any official or primary source. This map was intended to meet National Map Accuracy Standards and use the most recent, accurate sources available to the people of the City of Novi. Boundary measurements and area calculations are approximate and should not be construed as survey measurements performed by a licensed Michigan Surveyor as defined in Michigan Public Act 132 of 1970 as amended. Please contact the City GIS Manager to confirm source and accuracy information related to this map.

16-33 Hadleys Towing PRO

Future Land Use





FUTURE LAND USE Single Family Multiple Family Suburban Low-Rise Community Office Office RD Tech Office Commercial Office Research W/Retail Overlay Local Commercial Community Commercial **Educational Facility** Public Public Park



Private Park Utility

City of Novi

Dept. of Community Development City Hall / Civic Center 45175 W Ten Mile Rd Novi. MI 48375 cityofnovi.org

Map Author: Sri Komaragiri Date: 09/15/16 Project:16-33 Hadleys Towing PRO Version #: 1

0 110 220



1 inch = 498 feet

MAP INTERPRETATION NOTICE

of 1970 as amended. Please contact the City GIS Manager to confirm source and accuracy information related to this map.

16-33 Hadleys Towing PRO

Natural Features





LEGEND



WOODLANDS



City of Novi

Dept. of Community Development City Hall / Civic Center 45175 W Ten Mile Rd Novi, MI 48375 cityofnovi.org

Map Author: Sri Komaragiri Date: 09/15/16 Project:16-33 Hadleys Towing PRO Version #: 1


0 110 220



1 inch = 498 feet

MAP INTERPRETATION NOTICE

of 1970 as amended. Please contact the City GIS Manager to confirm source and accuracy information related to this map.



Council Version 3.13.17

PLANNED REZONING OVERLAY (PRO) AGREEMENT HADLEY'S TOWING, LLC

AGREEMENT, by and between Hadley's Towing, LLC, a Michigan limited liability company, whose address is 24825 Hathaway, Farmington Hills, MI 48336 ("Applicant") and the City of Novi, 45175 Ten Mile Road, Novi, MI 48375-3024 ("City").

RECITATIONS:

- I. Applicant is the Purchaser and developer of an approximately 17.78-acre parcel of property located on the south side of Grand River Avenue between Beck Road and Wixom Road, herein known as the "Land" or the "Development" and described on **Exhibit A**, attached and incorporated herein.
- II. For purposes of improving and using the Land by constructing an outdoor storage yard for a towing business, the Applicant has petitioned the City for an amendment of the Zoning Ordinance, as amended, so as to reclassify 5.6 acres of the 17.78-acre parcel from I-1 (Light Industrial) to I-2 (General Industrial). The I-1 classification shall be referred to as the "Existing Classification" and I-2 shall be referred to as the "Proposed Classification."
- III. The Proposed Classification would provide the Applicant with certain material development options not available under the Existing Classification, and would be a distinct and material benefit and advantage to the Applicant.
- IV. The City has reviewed and approved the Applicant's proposed petition to amend the zoning district classification of the Land from the Existing Classification to the Proposed Classification under the terms of the Planned Rezoning Overlay (PRO) provisions of the City's Zoning Ordinance, and has reviewed the Applicant's proposed PRO Plan, attached hereto and incorporated herein as **Exhibit B** (the "PRO Plan"). The PRO Plan is a conceptual or illustrative plan for the potential development of the Land under the Proposed Classification, and not an approval to construct the proposed improvements as shown. The City has further reviewed the proposed PRO conditions offered or accepted by the Applicant.
- V. In proposing the Proposed Classification to the City, Applicant has expressed as a firm and unalterable intent that Applicant will develop and use the Land in

conformance with the following undertakings by Applicant, as well as the following forbearances by the Applicant (each and every one of such undertakings and forbearances shall together be referred to as the "Undertakings"):

- A. Applicant shall develop and use the Land solely to to construct 268 parking spaces, in two phases, to store towed vehicles, and shall use the existing building to the north of the site only for operational uses in connection with such outdoor vehicle storage use subject to any current leases and lawful uses as of the date hereof. A berm and landscape screening shall be installed in a manner and location as generally depicted on the PRO Plan, with final approval as to trees and other plantings to be determined at the time of final site plan approval, and will be protected by landscape easement, the shape and location of which to be determined at final site plan approval, provided that any alterations to the berm or landscape easement will not preclude Applicant from constructing the 268 parking spaces. Applicant shall forbear from developing and/or using the Land in any manner other than as authorized and/or limited by this Agreement.
- В. Applicant shall develop the Land in accordance with all applicable laws and regulations, and with all applicable ordinances, including all applicable setback requirements of the Zoning Ordinance with respect to the Proposed Classification, except as expressly authorized herein or as shown on the PRO Plan. The PRO Plan is acknowledged by both the City and Applicant to be a conceptual plan for the purpose of depicting the general area contemplated for development. Some deviations from the provisions of the City's ordinances, rules, or regulations that are depicted in the PRO Plan are approved by virtue of this Agreement; however, except as to such specific deviations enumerated herein, the Applicant's right to develop the outdoor vehicle storage yard under the requirements of the Proposed Classification shall be subject to and in accordance with all applications, reviews, approvals, permits, and authorizations required under applicable laws, ordinances, and regulations, including, but not limited to, site plan approval, storm water management plan approval, woodlands and wetlands permits, façade approval, landscape approval, and engineering plan approval, except as expressly provided in this Agreement.
- C. In addition to any other ordinance requirements, Applicant shall comply with all applicable ordinances for storm water and soil erosion requirements and measures throughout the site during the design and construction phases, and subsequent use, of the development contemplated in the Proposed Classification.

- D. Applicant shall provide the following Public Benefits/Public Improvements in connection with the development of the Land:
 - 1. Applicant's use of the existing impound yard located at 25460 Trans X Road shall cease upon occupancy of the land by Applicant for the use described in this Agreement.
 - Applicant shall provide a landscape berm and landscape screening to reduce site visibility from any future buildings on the vacant parcel to the East. The location and size of the berm shall be generally as depicted on the PRO Plan, subject to final site plan approval.
- E. In consideration of the rezoning and approval of the Concept Plan, the following PRO Conditions shall apply to the Land and/or be undertaken by Applicant:
 - 1. The Zoning Map amendment from I-1 (Light Industrial) to I-2 (General Industrial) is limited to a 5.6-acre are of a 17.78-acre property as indicated in the Concept Plan. There shall be no further requests for expanding the proposed 5.6-acre rezoning area as shown on the concept plan.
 - 2. The development shall be constructed in two phases. The first phase will include construction of 155 parking spaces to store towed vehicles. A second phase is authorized but not required, and may include up to 113 spaces.
 - 3. The additional berm and landscaping required to provide additional screening to the property to the east shall be protected by a permanent landscape easement, in a form to be approved by the City. The exact size and location of the berm and easement, and the extent of plantings shall be generally as depicted in the PRO Plan, subject to final site plan approval. The berm and plantings shall be installed prior to the use of Phase I of the new paved area.
 - 4. If the Applicant, or a successor or company that acquires the Applicant, ceases operation of the proposed outdoor vehicle storage operation at the site, then the City shall have the ability, without objection or challenge in any way by Applicant, to rezone the land to its prior classification of I-1, Light Industrial. Applicant hereby represents that such prior classification will, at the time of rezoning, represent a valid and reasonable use of the land. For purposes of this provision, the representations of Applicant and the rights of the City both as set forth in Paragraph 6 of this Agreement shall apply.
 - 5. Applicant shall participate financially in, and shall cooperate with the City with respect to, one or more of the recommendations of the Draft Master

Plan for Land Use for this section of the Grand River Avenue corridor, and in the expected recommendations of the Grand River Avenue Corridor Improvement Authority (such as landscaping, lighting, pedestrian amenities, artwork, or the necessary easements and access for such improvements). The amount of Applicant's financial participation shall be determined by the City, but shall not exceed \$10,000.00.

6. All conditions listed in staff and consultant review letters attached as **Exhibit C**, provided that minor modifications to the PRO Plan may be approved by the City as part of the site plan approval process.

NOW, THEREFORE, IT IS AGREED AS FOLLOWS:

- 1. Upon the Proposed Classification becoming final following entry into this Agreement:
 - a. The Undertakings and PRO Conditions shall be binding on Applicant and the Land;
 - b. Applicant shall act in conformance with the Undertakings; and
 - c. Applicant shall forbear from acting in a manner inconsistent with the Undertakings;
- 2. The following deviations from the standards of the zoning ordinance are hereby authorized pursuant to §7.13.D.i.c (2) of the City's Zoning Ordinance:
 - a. Planning Deviation for outdoor storage and screening extending into the required front yard setback of the district as the proposed yard has little to novisibility from Grand River Avenue, as listed in Section 4.55.
 - b. Landscape deviation for absence of required interior parking lot landscapingislands or trees as listed in Section 5.5.3.C to allow for easy maneuverability of tow trucks and towed vehicles.
 - c. All parking bays exceed the maximum 15 spaces (up to a maximum of 44 spaces provided) as listed in Section 5.5.3.C. to allow for easy maneuverability of tow trucks and towed vehicles.
 - d. Landscape deviation for absence of required berm along Grand River frontage greenbelt as listed in Section 5.5.3.B.ii and iii. due to lack of space.
 - e. Landscape deviation for absence of required street trees along Grand River frontage as listed in Section 5.5.3.E.i.c and LDM 1.d. due to lack of space.

- f. Traffic Deviation for painted end islands instead of raised end islands as listed in Section 5.3.12 to allow for easy maneuverability of tow trucks and towed vehicles.
- g. City Council variance for the exclusion of bicycle parking, as required per section 5.16 due to nature of the proposed use.
- h. City Council variance for lack of a traffic impact study due to the nature of the proposed use.
- 3. In the event Applicant proceeds with actions to complete improvement of the Land in any manner other than as 268-parking space outdoor storage yard for a towing business, as shown on **Exhibit B**, the City shall be entitled to revoke all outstanding building permits and certificates of occupancy issued for such building and use.
- 4. Applicant acknowledges and agrees that the City has not required the Undertakings. The Undertakings have been voluntarily offered by Applicant in order to provide an enhanced use and value of the Land, to protect the public safety and welfare, and to induce the City to rezone the Land to the Proposed Classification so as to provide material advantages and development options for the Applicant.
- 5. All of the Undertakings represent actions, improvements, and/or forbearances that are directly beneficial to the Land and/or to the development of and/or marketing of a 268-parking space outdoor storage yard for a towing business. The burden of the Undertakings on the Applicant is roughly proportionate to the burdens being created by the development, and to the benefit which will accrue to the Land as a result of the requirements represented in the Undertakings.
- 6. In addition to the provisions in Paragraph 2, above, in the event the Applicant, or its respective successors, assigns, and/or transferees proceed with a proposal for, or other pursuit of, development of the Land in a manner which is in material violation of the Undertakings, the City shall, following notice and a reasonable opportunity to cure, have the right and option to take action using the procedure prescribed by law for the amendment of the Master Plan and Zoning Ordinance applicable to the Land to amend the Master Plan and zoning classifications of the Land to a reasonable classification determined appropriate by the City, and neither the Applicant nor their respective successors, assigns, and/or transferees, shall have any vested rights in the Proposed Classification and/or use of the Land as permitted under the Proposed Classification, and Applicant shall be estopped from objecting to the rezoning and reclassification to such reasonable classifications based upon the argument that such action represents a "downzoning" or based upon any other argument relating to the approval of the Proposed Classification and use of the Land; provided, this provision shall not

preclude Applicant from otherwise challenging the reasonableness of such rezoning as applied to the Land. In the event the City rezones the Land to a use classification other than the Proposed Classification, this Agreement shall terminate and be null and void.

- 7. By execution of this Agreement, Applicant acknowledges that it has acted in consideration of the City approving the Proposed Classification on the Land, and Applicant agree to be bound by the provisions of this Agreement.
- 8. After consulting with an attorney, the Applicant understands and agrees that this Agreement is authorized by and consistent with all applicable state and federal laws and Constitutions, that the terms of this Agreement are reasonable, that it shall be estopped from taking a contrary position in the future, and, that the City shall be entitled to seek injunctive relief to prohibit any actions by the Applicant inconsistent with the terms of this Agreement.
- 9. This Agreement shall run with the land and shall be binding upon and inure to the benefit of the parties to this Agreement and their respective heirs, successors, assigns and transferees, and shall be recorded by either party with the office of the Oakland County Register of Deeds. Provided, however, this Agreement shall not be binding on Applicant nor become effective until Applicant acquires fee simple title to the Land. The obligations set forth within this Agreement regarding the Undertakings and completion of the Development as approved by the City shall apply only to Applicant subsequent to conveyance of the Land by Owner to Applicant. This Agreement shall be recorded in the Oakland County Register of Deeds promptly upon execution by Applicant and City, and consent by the Property Owner in a form approved by the City. This Agreement shall be automatically effective and binding on Applicant upon recording of a deed conveying the Land to Applicant.
- 10. The Zoning Board of Appeals (ZBA) shall have no jurisdiction over the Property or the application of this Agreement until after site plan approval and construction of the development as approved therein.
- 11. No waiver of any breach of this Agreement shall be held to be a waiver of any other or subsequent breach. All remedies afforded in this Agreement shall be taken and construed as cumulative, that is, in addition to every other remedy provided by law.
- 12. This Agreement shall be governed by the laws of the State of Michigan, both as to interpretation and performance. Any and all suits for any and every breach of this Agreement may be instituted and maintained in any court of competent jurisdiction in the County of Oakland, State of Michigan or in the United States District Court for the Eastern District of Michigan.

13. This Agreement may be signed in counterparts.

WITNESSES:	APPLICANT/DEVELOPER						
Print Name:	HADLEY'S TOWING, LLC a Michigan limited liability company,						
Print Name:	By: Its:						
STATE OF MICHIGAN) ss COUNTY OF OAKLAND)							
	, 2017, before me appeared who states that he ill duly authorized on behalf of the Applicant.						
	, Notary Public County, Michigan Acting in County, Michigan My commission expires:						
{Signatures of	continued on next page}						

CITY OF NOVI

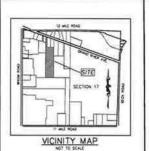
	By:
Print Name:	Robert J. Gatt, Mayor
Print Name:	
Print Name:	By: Cortney Hanson, Clerk
Print Name:	
STATE OF MICHIGAN)) ss COUNTY OF OAKLAND)	
On this day of Cortney Hanson, who stated that they had of the City of Novi in their respective office	, 2017, before me appeared Robert J. Gatt and d signed this document of their own free will on behalf cial capacities, as stated above.
	, Notary Public County, Michigan Acting in County, Michigan My commission expires:
Drafted by:	When recorded return to:
Elizabeth Kudla Saarela	Cortney Hanson, Clerk
Johnson, Rosati, Schultz & Joppich	City of Novi
27555 Executive Drive, Suite 250	45175 Ten Mile Road
Farmington Hills, MI 48331	Novi, MI 48375-3024

EXHIBIT A

LEGAL DESCRIPTION

EXHIBIT B

PRO PLAN



LEGEND

IX CATCH BASIN CK INTERNAL CK BASE BALF-OFF CK SINGLATON CONTY CK LIGHT POLIC CK SON CK WANSFORMER

Planned Re-Zoning Overlay Conceptual Layout Plans for

Hadley's Towing Parking Lot

CITY OF NOVI, OAKLAND COUNTY, MICHIGAN PARCEL ID 22-17-101-006



TOPOGRAPHIC SURVEY (BY OTHERS) CONCEPTUAL LAYOUT PLAN (NORTH CONCEPTUAL LAYOUT PLAN (SOUTH)









OTHERS) 22-17-101-006 RANCE: BE (BY No.

SURVEY CONCEPTUAL LAYOUT

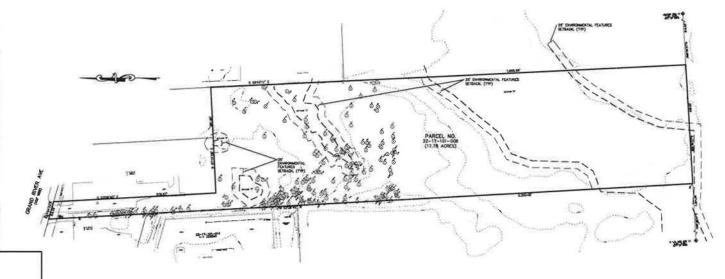
TOPOGRAPHIC

TREE SURVEY (BY OTHERS) TO BE VERIFIED. TREE SURVEY TO BE PERFORMED ON SOUTH PORTION OF PROPERTY AT TIME OF PRELIMINARY SITE PLAN SUBMITTAL.

DOMESTS - MARKETS - CONTINUED ON THE PROPERTY OF THE PROPERTY

BOTTON THE LANGE POPPLATE DO IT TOOL IS NOT TOOL IN THE LANGE POPPLATE DO IT TOOL IS NOT TO IT T

DATE: 5-11-2016 DOME DE MOR 9L 18 CDG



BENCHMARK (BY OTHERS):

TOPOGRAPHIC SURVEY PERFORMED BY OTHERS

420

LEGAL DESCRIPTION (BY OTHERS):

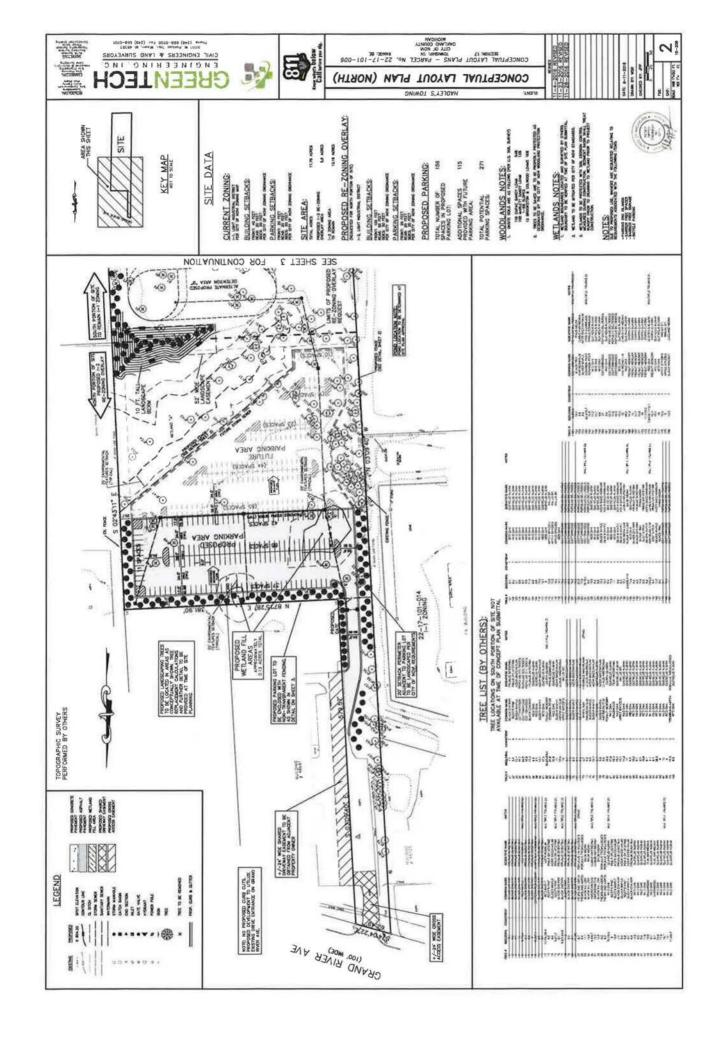
PART OF the spatients I / x or station is, T is, RR, or or solvential to the spatients I / x or station is, T is, RR, or or solvential to the spatients I / x or station is, T is, RR, or or solvential to the spatients of the spatients is stationary at a room obtain segment as the spatient is spatient in the country of the spatients in the spatients is spatients. The spatients is spatients in the spatients is spatients in the spati

BEARWES BASED ON MADES/COPS NO SPC NO STATE PLANE COORDINATE SOUTH ZONE.

TREE LIST (BY OTHERS):

TREE LOCATIONS ON SOUTH PORTION OF SITE NOT AVAILABLE AT TIME OF CONCEPT PLAN SUBMITTAL

1	1	BLACK CHESTLY BLACK CHESTLY	PRIMESCROTTON PRIMESCROTTON PRIMESCROTTON		2	97	1	SCOTS POLE	ACEN SACGNARLA		160	6.5	2	TROP DAM.	DUP HOUSE HURSE.
*2004	1	BLACK CHESTRY	PRIVATE SCREENING		65	27	6.	BUCCH WARLS	ACEN SHOCHANILM		150				
4.70g.d	2	BLACK CHESTRY													
4.70g.d								GCCTOMAYOOD	POPULLIE DEL TIODES					He-C CAK	DURINGUE HERETA
8.3		DETERMINAL.	ACCE BURNING	MATERIC TRANSPORT				COLLOWADDO	POPULIS OF TOOCS					HED DAM	DUCKOUS RUSSIA
		WALK CHEST	PRIPER PURCHAN			83									
9.6								COLLEGWADDD	POTULAR DILLIPODES					RPT DAK	DUPPICES NUMBER
		BUADE CHERRY	PRUMUS ACROTINA-			11.3		SUACK CHEMITY	PRINC'S CONDINA			194		HETE GAR	DEPHEND NUMBER
		I ACK CHERRY	FEUNUS SCROTTAN			6.2		MED ON A	CURRENCE HEADA			2.8		RICE CAR.	OLE STATE MESSA
15417.1		EARTERN SCO (COAS)	AMERICAN VIRGINIANA	WALKERS C. THOMAS CO.		8.5		WEG 04.6	QUENCUR HUMA					RICO DAK	DUCKNIE NIMA
4.5		SLACK CHOSKY	PRINCE SCHOOL			42.5		SUSSA MARIE	SCET SACCHARLA		7.75	12.2		HED DAM	DUENCIA NUMBA
\$2		GLASS CHETRY	PRIVATE SCRIPTION									12.1		MET CAN	O. ETROLE BUSSA
1/9/36/6		SED WAS C				17.4		RHO ONE	GLARIOL & RUBBEL		935				
			ACCR PLANEU	HILL THUMBS TO		10.353,05A		PRINCIP HEREDRY	CATYA GLASIA	MATPIC TRUNKS (1)	1/12			MED DAY	DUEDROUG RUDBIA
4.5		SCOTS FIRE	PAUS MAYER AL			244		COMMON PINN	TOTAL CONSTITUTE		1/15	15.5		ARPLE CHECKES	SEALING STR.
A.c		MUSICA HAPLE	AGER SACCHARUM			20.4		RES CH-4	QUEBOUS HUSEA		214	16.6		APPLE GRECORG	MALES ST.
237.5		50017 994	PARTS OTT HER HER	MEANING THUMBS OF							819	16.6		APPLE SPECIES	
4.5		IN MARK COMMENT	HAUNGE SANGTON			11		SERVICE MATCH	ACER ENCORPORA		176	16.7		NEO DAK	
BARRAGA		0-1010-0-6011	PRIALESCECTIVA	WALTER CHICAGO		10.4		AMERICAN ETW	ANADROMIN CARE IN		617	18.6		COTTUNINGOS	POPALIA DOLTHOUGH
		SCOTE MA	Mary Street and					APPA DAGES	STALLIS ST.					COTTOMACOS	
113									ACK OF SACCHARLAN		114	The .			POINTING BUILDINGS
83		IE ALE CHANCY	PHIANG SHICKING			6.5		MANUFACTURE AND F	ACTO SACCINARIA		719	24.6		COTTOMINGOO	POPALIA BOLTBOOKS
4.7		N. ACK CHERRY	PRINCE STRUCTURE			8.6		SHETTS WAR F	ACCO SACCOMBINE		130	16.2		COTTOMWOOD	PORALLE GEL BOOKS
11.28			PRINCIPAL SHIPPING	HEALTHCAN THUMBERS							845	14.5		6011@HW000	HOMEUS BELLEDONS
4.5		IPPHIE BUS ASPEN	PORTAGE PROMILE OFFICE	SWING.				BIGGE WAY, F	ACCY SACCIMENT		132	21.6		CO TI CHONO DO	F0P4 (2 0) 1 (200) 2
9.5		THE MEL AGENTY	POPULIE TROMA DECK			6.3		BEVER WITH	ACK! SACCHARDING		143	176		COTTONNOOS	Politican DO Traces
								WHITE ASK	FEATRE S AND DEANA	24940		18150			POPSE US DES 1900-Se
RACT.		BACK WELCH	BALE NOW			6.2		AMMEDIAN KIN	LUNIUS HAMILINGANA		124			SO HOMMOOD	
15.4		WACK HELDIN	BALDE NAGARA			8.4		SUCCES MARKS	ACC'S SACCHARDA		105	3.7		GOT LOWWOOD	POPULIED DILL TIDOLIE
154/		AMERICAN CLM	IN MANY CHICKENAMA	MACRIPIC TRUNCO (I)		19.1		MANUS MARLE	ACITY SACCHARLAS		125	38.8		REG DAK	GATICLE HUND
12.4		AMERICAN NUM									637	4.5		MHIS CIAK	CAPACITÀ REPORT
12.4		BLACE ANDOR	Sector regions					HOLD SINC	SUPPOSE FURNA		500	8.3			
12		IN UNACHEAN	HOPLEUS THE MA ORES			4.2		BUSCA WARLS	ACCR MACKINAPLAN			12.2			ACCO BACCHAMBILD
97		TENNENG MOTOR	POPULAT DRIVE DEEL			6.3		AMBRICA'S SUM	CLUBER SAME CAME			30.7		MENNE MARKE	ACCE SACCHARRIAN
15.Fred				MALIEUM HUMEN OF		154		PROMILE HEXIDARY	CANTO CLAURA		322	44.		West 1946	OUT WOLD SURFA
		1840 OAK	DUSTRIES WHERE			14.9		AD-CLOSES	CLEMOUS BURSA		140	110		144 G DAK	CONTRACT STAN
		300/13 PM.	PROUB SYLVESTING			12.3		BASTRACKS	THE IS ASSESSED AND						
		SUCHE MAYOR	ACTUR SACKHARUM								133	91		HEED CHAR	DUDNOUG RUSHA
9.7						**5.5		REG ONE	CUCROUS RUBBA					ME WHITE SAMES IN	ACTA SECONDUM
9.6		SUSSER MATERIA	ACES MACONIBUM			25.30		ATTE DECE	WATER OF		106	9.3		SECTION SALES	ACAY MACCHANISMAN
4.6		SCOTS HIP	PLA SHARE OF			11.2		800 DM	QUERCUS RUBBS		126	10.7		AND THE AN HE M	CO WASH ASSESSMENT
63.		THE WAY TO	ACRE SACTIVATED			77			QUERCUS BURNA		107	E3594.775c		MIACS WILLIAM	CALIFICATION
						2.0		BEC CAS	OLEGO, A SUMA			154		NECHOAL	CUP-HELLS RESIDEN
4.5		DIAGE CHEMPY	PRUPAS SCHOOL					MELLI COLO	GLANDUR HURS			63		MALE CHIEFT	PRINCIPLE SAMPLY TON
18.3		49.0 CA4	LICE-SOUS BURGES			194		#CD DAK	CLE BOAT BLACK			6.7		MACK CHRIST	PRINCIPLE PERCENT
10		1950 OA4	CUESCIO RUBBA												
16		2000 DA4	DUCACUS MUSES			8.7		NED UNK	GUENIZUS NUGAA			12.0		BLAZ C PRO	PINCE NOON.
11.3		RED DAK	CULTURAL MUNICIPAL			19.4		MHD QUA	QUENCUS HUMAN		142	6.2		SCULT PRO	PRINT PRINTSTEE
Mark.		BASWAGOO	This everteaces			8.5		THE LAKE				4.8		THE SECTION AND ADDRESS.	
9.1		RED DAY	DUCACUS RUSSA					WED COAS	DUBLINGS NO. BACK		144	125.5		AMERICAN CLIM	ULMER AMERICANS
								ME DOM	DUE REDUC RUMEN		100	M		SCOTS PMI	PRIOR PRINTINGS
47	F	SOCKETHE	TRUE HARLESGANGE		52	26.6	2	MAD CAN	DESCRIPTION OF STA		145	0.0	-	STATES MINE	ACCR MACCHAIRM IN
25.4		RED GAR	DUBSICUS PUBLIC		98						147	4.6		GASK PING	PROUS MONTH
10.2		PED DAY	DUDING US WHEN		- 20			IND GIA	QUANCUS HUMBA		147			SUPPLY FINE	MANUAL MANAGE.
1967	1.	PLD COA	Children out the attack	MAJERIA HAVED DI	40	19.		MED OAK	QUENCIAS RUMAN		944	3.7		COCHMUTTOD	PUPULUS DO, THOODE
12		AFD GAS	COURTED IN MARKA		44	4.0	9.	RCD DAK	QUERCUS RUSAN		104	Yesh		G0110MW000	HOME OF BOOKS
11.667	1	BCD GA4	GUE SELECT BUGGES		96	61.6		THE MOUNE AGREY	POPUL OF TREMULORIES		1950	. 12		CONTRACTOR	HOMELLAN BOLTHOOCK
			The same of the same of		120	6.0		FAU DAY	DUALPELIA HURSON						
					-94	10.00									



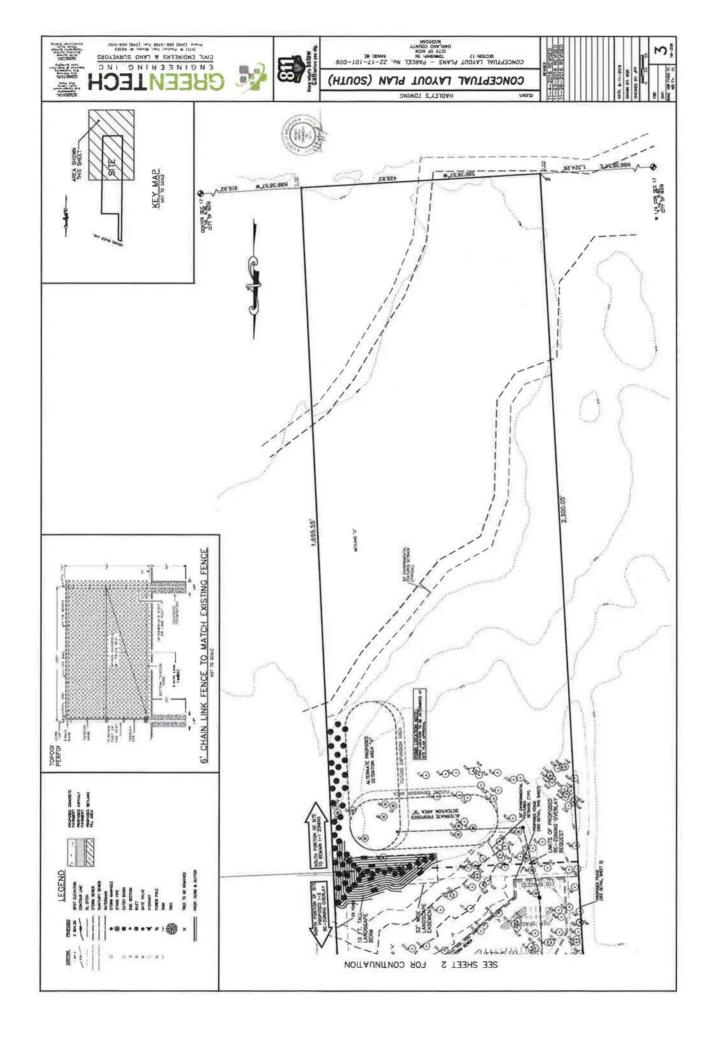



EXHIBIT C

STAFF AND CONSULTANT REVIEW LETTERS



CONSENT TO HADLEY'S TOWING PLANNED REZONING OVERLAY AGREEMENT

day of, 2017, by Violette, whose address is ("Owner") pertaining to the Hadley's Towing Planned
Rezoning Agreement ("Development Agreement") between Hadley's Towing, L.L.C., a Michigan limited liability company, whose address is 24825 Hathaway, Farmington Hills, MI 48336 as developer ("Developer") and the City of Novi, a Michigan municipal corporation whose address is 45175 Ten Mile Road, Novi, MI 48375 ("City") pertaining to property described on attached Exhibit A ("Property").
RECITALS
A. Owner is the fee simple owner of the Property described on attached Exhibit A Owner has approved development of the Property by Developer as an outdoor storage facility pursuant to City approvals, including the Development Agreement.
B. By this Consent, Owner wishes to acknowledge and agree that the Property is and shall be subject to the terms of the Development Agreement.
CONSENT AND AGREEMENT
Owner hereby consents and agrees that the Property is and shall be subject to the terms and conditions of the Development Agreement, and Owner hereby subjects Owner's interest in the Property to the terms of the Development Agreement.
Dated :

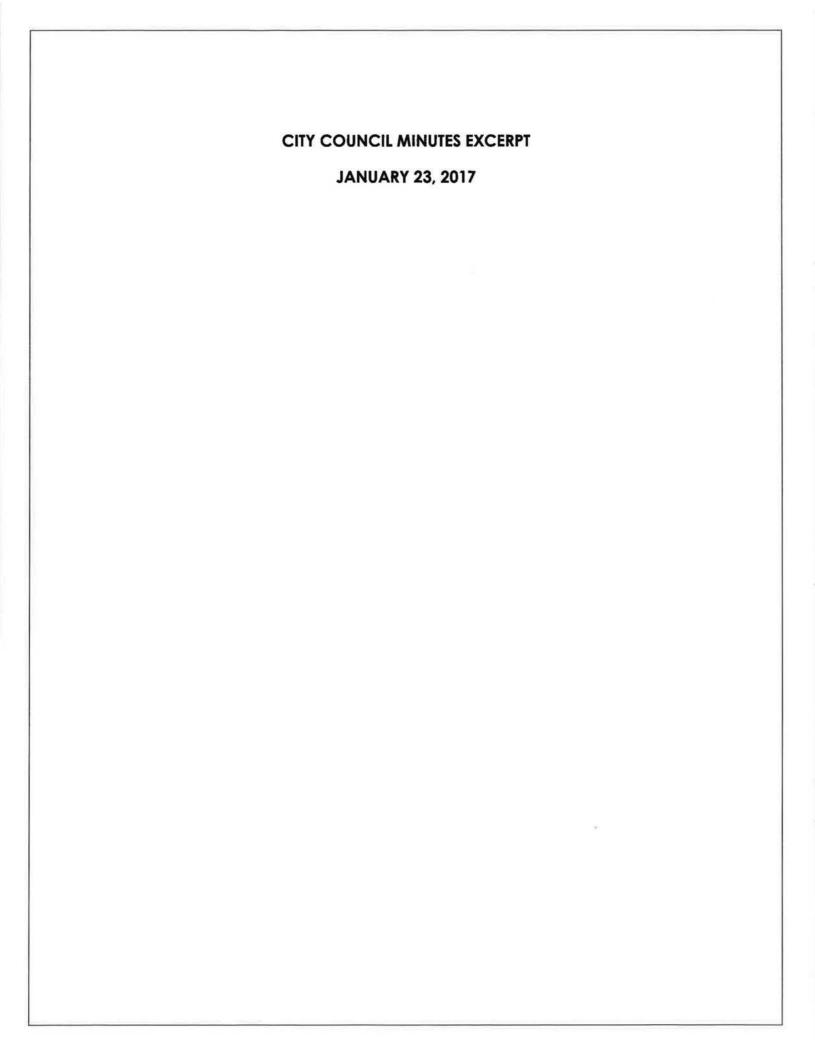
ACKNOWLEDGMENT

STATE	OF MICHIGA	AN)) ss								
COUNT	Y OF OAKL	AND)								
				acknowledged		me	this		day	of
				Notary Public		. <i>c</i> . 1	•			
					County,					
				Acting in						
			My Commission Expires:							

Prepared by and when recorded return to: Thomas R. Schultz, Esq. Johnson Rosati Schultz & Joppich, PLC 27555 Executive Drive, Suite 250 Farmington Hills, MI 48331-3550

EXHIBIT A

PROPERTY



- G. Acceptance of a warranty deed from Mirage Development for the dedication of a 60 foot master planned right-of-way half width along the south side of Ten Mile Road east of Novi Road as part of the Orchard Hills North subdivision development; and approval to execute a Quit Claim Deed conveying the dedicated Ten Mile Road right-of-way to the Road Commission for Oakland County.
- H. Acceptance of a boardwalk on the south side of Ten Mile Road within the Right of Way for public use and maintenance from Mirage Development for the Orchard Hills North project located south of Ten Mile Road, east of Novi Road.
- I. Approval to award easement acquisition assistance services to Spalding DeDecker Associates (SDA) on an hourly basis with a not to exceed fee of \$48,990 for 13 permanent drain easements and 5 temporary access easements for the Bishop Creek and Ingersol Creek Streambank Restoration project.
- J. Approval of Pawnbroker License renewal requested by Joseph Haddad, owner of Gold Buy and Jewelry, 41490 Grand River Avenue.
- K. Approval of Resolution to close Karim Boulevard to Grand River to 10 Mile Road from 8:00 a.m. – 10:00 a.m. and 10 Mile Road from Karim Boulevard to Taft Road from 9:45 a.m. – noon for the Memorial Day Parade on Monday, May 29, 2017.
- L. Approval of Claims and Accounts Warrant No. 980

Roll call vote on CM 17-01-007 Yeas: Burke, Casey, Markham, Mutch, Wrobel,

Gatt, Staudt

Nays: None

MATTERS FOR COUNCIL ACTION

1. Consideration of tentative approval of the request of Hadley's Towing, JSP 16-33, with Zoning Map Amendment 18.715, to rezone property in Section 17, located on the south side of Grand River Avenue between Wixom Road and Beck Road from I-1, (Light Industrial) to I-2 (General Industrial) subject to a Planned Rezoning Overlay (PRO) Agreement, and corresponding PRO Concept Plan. The property totals 17.78 acres and the applicant is proposing to rezone approximately 5.6 acres of the northerly portion of the property to accommodate a vehicle towing business and outdoor storage yard.

Member Burke said he was looking at the PRO Agreement and understood that the applicant or subsequent towing company would continue to keep this PRO. Member Burke wondered if the Conservation Easement would stay for good or if it was part of the PRO that might get lifted if a subsequent tenant chose a different use. City Planner, Barb McBeth said she thought it could be either way depending on what City Council chooses to do. The proposal is for the northerly 5 acres of a much longer piece of

property which is something they could discuss with the applicant to see if that would be something they could agree on. Member Burke said he read through it a couple times, and he liked that they are consolidating a couple of different locations into one. He also liked the fact they have agreed to go along with some recommendations from the Grand River Corridor Authority. The public benefits are probably more self-serving than he would like to see, especially in the language used, that it can be considered a public benefit.

CM 17-01-008 Moved by Burke, seconded by Wrobel; UNANIMOUSLY CARRIED:

To approve the request of Hadley's Towing, JSP 16-33, with Zoning Map Amendment 18.715, to rezone property in Section 17, located on the south side of Grand River Avenue between Wixom Road and Beck Road from I-1, (Light Industrial) to I-2 (General Industrial) subject to a Planned Rezoning Overlay (PRO) Agreement, and corresponding PRO Concept Plan as reviewed by the Planning Commission on December 7, 2016 and direction to the City Attorney to prepare a proposed PRO Agreement with the following considerations:

- 1. The recommendation shall include the following ordinance deviations for consideration by the City Council:
 - a. Planning Deviation for outdoor storage and screening extending into the required front yard setback of the district as the proposed yard has little to no visibility from Grand River Avenue, as listed in Section 4.55.
 - b. Landscape deviation for absence of required interior parking lot landscaping islands or trees as listed in Section 5.5.3.C to allow for easy maneuverability of tow trucks and towed vehicles.
 - c. All parking bays exceed the maximum 15 spaces (up to a maximum of 44 spaces provided) as listed in Section 5.5.3.C. to allow for easy maneuverability of tow trucks and towed vehicles.
 - d. Landscape deviation for absence of required berm along Grand River frontage greenbelt as listed in Section 5.5.3.B.ii and iii. due to lack of space.
 - e. Landscape deviation for absence of required street trees along Grand River frontage as listed in Section 5.5.3.E.i.c and LDM 1.d. due to lack of space.
 - f. Traffic Deviation for painted end islands instead of raised end islands as listed in Section 5.3.12 to allow for easy maneuverability of tow trucks and towed vehicles.
 - g. City Council variance for the exclusion of bicycle parking, as required per section 5.16 due to nature of the proposed use.

- h. City Council variance for lack of a traffic impact study due to the nature of the proposed use.
- Applicant complying with conditions listed in the staff and consultant review letters.
- 3. If the City Council approves the rezoning, the following conditions be requirements of the Planned Rezoning Overlay Agreement:
 - a. The Zoning Map amendment from I-1 (Light Industrial) to I-2 (General Industrial) is limited for 5.6-acre of a 17.76-acre property as indicated in the concept plan. There will be no further requests for expanding the proposed5.6-acre rezoning area as shown on the concept plan.
 - b. The development will happen in two phases. The first phase includes construction of 156 parking spaces to store towed vehicles and the future phase would include 115 spaces.
 - c. Additional berm and landscaping proposed to provide additional screening to the property on north shall be protected in a permanent landscape easement. Exact boundaries will be determined at the time of Final site plan. The berm and plantings shall be installed prior to the use of Phase I of the new paved area, per the request of the adjacent property owner.
 - d. If the rezoning with PRO is approved as requested, the applicant shall agree to allow the property to revert back to Light Industrial zoning and uses when Hadley's Towing or a successor towing company ceases operation of the proposed tow operation at the site.
 - e. If the rezoning with PRO is approved as requested, the applicant will agree to participate in one or more of the recommendations of the Draft Master Plan for Land Use for this section of the Grand River Avenue corridor, and in the expected recommendations of the Grand River Avenue Corridor Improvement Authority (such as landscaping, lighting, pedestrian amenities, artwork, or the necessary easements and access for such improvements).

This motion is made because:

- a. The rezoning request fulfills two objectives of the Master Plan for Land Use by fostering a favorable business climate and welcoming new business.
- b. The rezoning is a reasonable alternative as the proposed use is less intense of uses that would be typically allowed under I-2 zoning and puts to use a vacant parcel and is adjacent to other parcels of similar use.

c. The rezoning will have no negative impact on public utilities.

Mayor Gatt said he fully supports the motion. One of the benefits that were not stated is that the police officers will get better service if the tow yard is in the City. He also mentioned it will help citizens that are waiting for a tow truck.


Member Mutch asked Ms. McBeth to clarify a couple of questions regarding the Conservation Easement. He said it wasn't clear to him if the applicant is proposing to place a Conservation Easement over some portion of the property as part of this PRO. If so, where on the property is that Conservation Easement going? Ms. McBeth said they haven't gotten that far with the development plans yet, they are just at the concept level. Member Mutch asked what their current site on Trans-X Drive is zoned. Ms. McBeth said she thought it was I-2, General Industrial. He confirmed that was on the north side of Trans-X Drive. Member Mutch wondered if they owned that property. It was confirmed that they currently rent the property. Member Mutch wondered if city staff explored when or if Hadley vacates that location if the City will initiate the rezoning to bring that into compliance with the Master Plan. Ms. McBeth said that is something they could consider. She said it will be adjacent to some expected development fairly soon. Member Mutch said he was on the fence with this one. The Mayor touched on a couple of the benefits and he thought we would get a little bit more out of this proposal. Moving that use out of the area we are trying to develop into a Downtown District, obviously a tow yard is not what we want in that area. On the same hand the Grand River Corridor in the proximity of Providence Park Hospital is also an area that we are trying to develop into a less intensive Industrial uses; such as office or medical uses. He said that is what our Master Plan shows. Moving out of the Trans-X location is good, if we do not get another I-2 location. If it is zoned I-2 and remains I-2, his concern was that someone may come and want to do another I-2 use. He said if this moves forward he would like the City to address that because that is an important piece. As far as the Grand River Corridor he is more inclined to support this location because he felt the use isn't very permanent. He said Hadley mentioned maybe making this a Headquarters. If property values and development continue to increase along that corridor, obviously a parking lot, which is really not generating much for the City in terms of tax revenue, isn't going to make sense long term in that location. He confirmed with the City Attorney that this is just a preliminary approval for the PRO and it will come back to Council for a final PRO Agreement. He said he would support this moving forward, but getting clarification on a Conservation Easement is really the prime public benefit we would get for the environmental areas on the property. He said he would like that issue spelled out when it comes back. If it is not in there in some way that presents it a clear public benefit, he did probably will not support this at the next stage.

Roll call vote on CM 17-01-008

Yeas: Casey, Markham, Mutch, Wrobel, Gatt,

Staudt, Burke

Nays: None



51111 W. Pontiac Trail Wixom, MI 48393 Office: (248) 668-0700 Fax: (248) 668-0701

January 18, 2017

Ms. Sri Ravali Komaragiri Planner/City of Novi Planning Department 45175 10 Mile Road Novi, Michigan 48375

Re: Hadley's Towing Parking Lot

PRO Concept Plan - Public Benefits

Project #JSP 16-33

GreenTech Engineering, Inc. Job No. #16-206

Ms. Komaragiri and consultants,

Here are the proposed public benefits for the proposed Hadley's Towing Parking Lot:

- 1) The current Hadley's Towing headquarters is located at 24825 Hathaway Street in the City of Farmington Hills with an additional impound yard located at 25460 Trans X Road in the City of Novi. The impound yard located at 25460 Trans X Road will be relocated to the proposed parking lot located at 48661 Grand River Avenue in the City of Novi. This location will also be the new Headquarters for the Hadley's Towing operation. The new Headquarters will generate more income to the City's businesses, including, but not limited to, gas stations, restaurants and auto parts stores.
- The new Headquarters will also allow Hadley's Towing to meet its contractual obligations for towing services with the City of Novi and provide a larger local tow yard for which residents can retrieve their stored vehicles.
- 3) Relocating the Hadley's Towing Novi location from 25460 Trans X Road to 48661 Grand River Avenue will reduce the traffic impact to the City's center and the Novi Road corridor and displace it to the City's outer limits and the Wixom Road corridor. The 48661 Grand River location is in close proximity to the I-96 Wixom Road exit which yields a shorter distance for which towed vehicles will travel along the local streets.
- 4) The existing impound yard located at 25460 Trans X Road is highly visible from the Novi Road Corridor. The proposed parking lot located at 48661 Grand River Avenue location is 600 feet off of the Grand River and buffered from the public and Grand River traffic.
- 5) The proposed parking lot located at 48661 Grand River Avenue will provide a landscape berm and landscape screening which reduces site visibility from any future buildings on the vacant parcel to the East.

Please feel free to contact our office with any questions or concerns, regarding these public benefits.

Sincerely, GreenTech Engineering, Inc.

Jesse Parkinson/Project Manager

CONCEPT PLAN Submitted 11-04-2016

(Full plan set available for viewing at the Community Development Department)



Planned Re-Zoning Overlay Conceptual Layout Plans for

Hadley's Towing Parking Lot

CITY OF NOVI, OAKLAND COUNTY, MICHIGAN PARCEL ID 22-17-101-006



TOPOGRAPHIC SURVEY (BY OTHERS) CONCEPTUAL LAYOUT PLAN (NORTH CONCEPTUAL LAYOUT PLAN (SOUTH)









Call beter yes d

OTHERS) 22-17-101-RANCE: 0E (BY

SURVEY CONCEPTUAL LAYOUT

TOPOGRAPHIC TREE SURVEY (BY OTHERS) TO BE VERIFIED, TREE SURVEY TO BE PERFORMED ON SOUTH PORTION OF PROPERTY AT TIME OF PRELIMINARY SITE PLAN SUBMITTAL

> DATE: 8-11-2018 -000 Ft J9

BOOK TO THE MANN THE STATE OF T



SET CAMPED ROW
FOUND CAMPED ROW
FOUND CAMPED ROW
ES SANTARY MANAGEE
EX. STORM WHIN OUL
EX. CATCH ROW
EX. CATCH ROW
EX. CATCH ROW
EX. CATCH ROW
EX. CATCH VALVE
EX. SIRESATON CONTROL
EX. SIRESATON CONTROL
EX. SIRESATON CONTROL
EX. SIRESATON
E

CX. FEMOL SMCS EX. MINER SMAN EM. SORME SEMEN EX. SANITARY SCHEM

BENCHMARK (BY OTHERS):

SANITARY MANHOLE 50'Z SOUTH OF THE BACK OF CURB OF GRAND RIVER AVE. AND 15'Z WEST OF THE CHTRANCE DRIVE OFF OF GRAND RIVER AVE. ELEVATION: 977.35 NAVO 88 DATUM

LEGAL DESCRIPTION (BY OTHERS):

LEGAL DESCRIPTION (BY OTHERS):

PART OF the Comments of A of SECTION 17, 11. N. R.R., CITY OF MOVE,

CALLADO COUNTY, MENSIONA

AND INSTRUMENT, A SECTION 17, 11. N. R.R., CITY OF MOVE,

MAD INSTRUMENT, A SECTION 17, 11. N. R.R., CITY OF MOVE

MENSION SECTION 17, 11. N. R.R., CITY OF MOVE

MENSION SECTION 17, 11. N. R.R., CITY OF MOVE

MENCE SERVICE, AS AS PETCH MOVING CONCEPT NO. 1820 AS PETCH

MENCE SERVICE, AS AS PETCH MOVING CONCEPT NO. 1820 AS PETCH

MENCE SERVICE, AS AS PETCH MOVING CONCEPT NO. 1820 AS PETCH

MENCE SERVICE, AS AS PETCH MOVING CONCEPT NO. 1820 AS PETCH

MENCE SERVICE, AS AS PETCH MOVING CONCEPT NO. 1820 AS PETCH

MENCE SERVICE, AS AS PETCH MOVING CONCEPT NO. 1820 AS PETCH

MENCE SERVICE, AS AS PETCH MOVING CONCEPT NO. 1820 AS PETCH

MENCE SERVICE, AS AS PETCH MOVING CONCEPT NO. 1820 AS PETCH

MENCE SERVICE, AS PETCH NO. 1820 AS PETCH

MENCE SERVICE, AS PETCH

MENCE SER

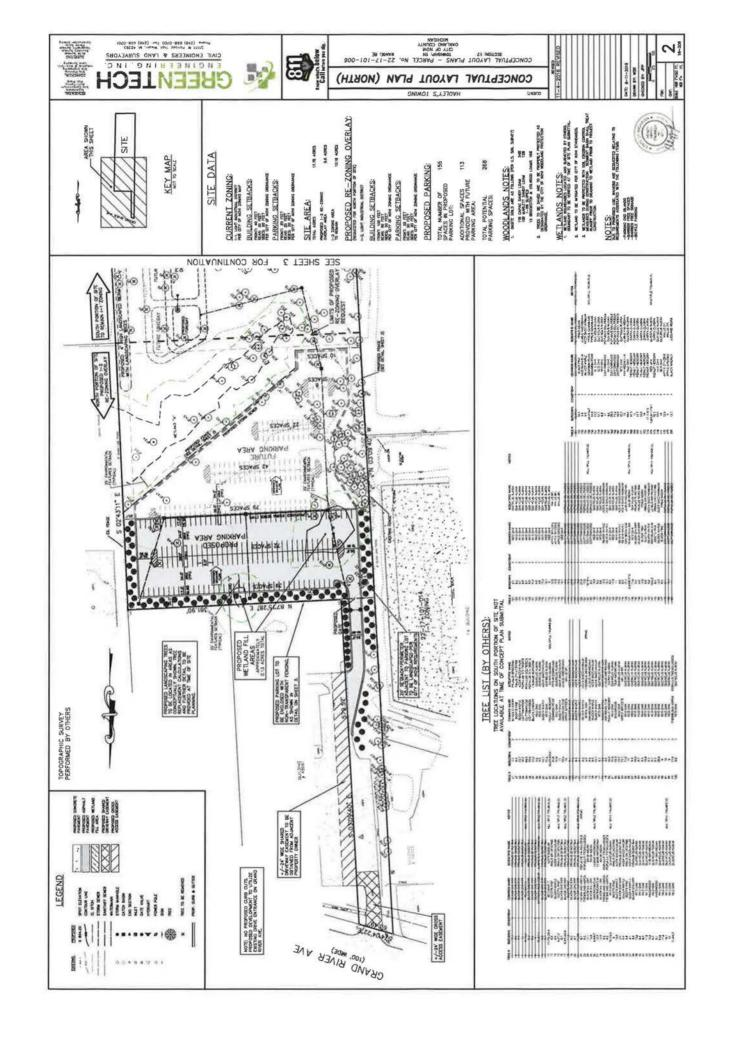
BEARINGS BASED ON NADBJ(CORS 16) SPC MI STATE PLANE COORDINATE SOUTH ZONE.

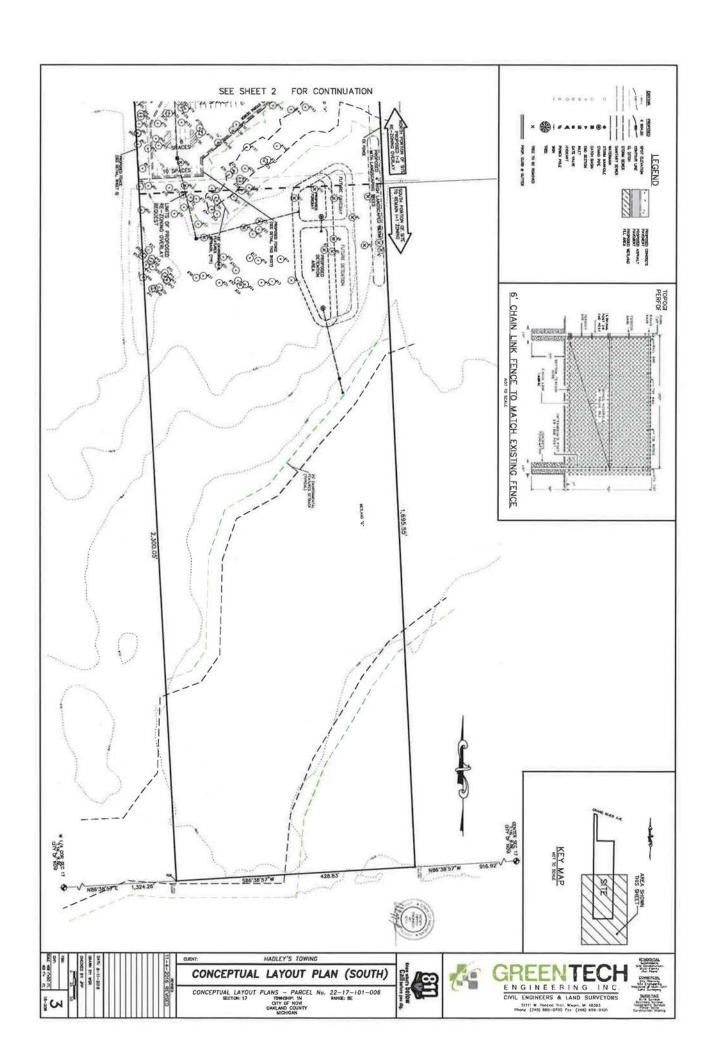
HAS PROPRIET IN LOCATED WITHIN A TIME RECOUNTS DONE \$\binom{2} \text{TODD WARRAS MELA AS SCHOOL ON ARTISON FLOOD INSLINANT FOREIGN (1979) ON INSCIDENT FOR INSLINANT BAT USE (TABLE) \$8515500077 (COMMANDY TO NO. 20072 - CTV OF NOV. W) NO "AS CARRY FROTTON COUNT IN ARTISON NAMED MAY ARE FOREIGN WARRAS TO ASSIST HAVE CARRY FROTTON COUNT IN ARTISON NAMED MAY ARE FOREIGN WARRAS TO TABLE FOR THE COMMANDY TO SEE OUTSIDE OF THE CONTROL TOOK "A SOCIAL SAFEAS OFTENANCE TO SEE OUTSIDE OF THE COST MANIAL COUNTY AND COMMAND AS CONTROL TO SEE OUTSIDE OF THE COST MANIAL COUNTY AND COMMAND AS TO SEE OUTSIDE OF THE COST MANIAL COUNTY COMMAND AS TO SEE OUTSIDE OF THE CONTROL TO SEE OUTSIDE OF THE CONTROL TO SEE OUTSIDE OF THE COUNTY OFTEN AS TO SEE OUTSIDE OF THE COUNTY OFTEN AS TO SEE OUTSIDE OUTSIDE OF THE COUNTY OFTEN AS TO SEE OUTSIDE OU



1	REE	LIST	(BY	OTHE	RS):
TREE					OF SITE NOT

	recept to	-	7.00	100000000000000000000000000000000000000	40700											
•	151	consum.	A-NCS CHEST	PERSONAL MARK	40740	THE .	MEDINE	CONTRIBOY	COMMEN AND	ACCUPATION AND	46763	7906.6	Bidty Obers	EDMONTON.	ZORNÁ ADMITO	ACCRITTE MAKE
	**		AACR C CHIEF	PEAK STONES		22	42		EACHDIBRES	PRINCIPAL SERVICE		1997	4.1	4.5	MEG CAN	QUENCIAS HUMAN
	22	-2	E-MONE COURSE	Prince of Principles		10	8.6		\$0015.996	WALEST HE HAS		766	9.6	3.5	1042-044	CARACLA NORMA
		100	NACCHEROS	Private & comprises		30	197	1	DAKE ALF.	CONTRACTOR OF CAMPACA		367	9.5		1617 (266	SANCET NAMES
	4784	120	NO with 2	MORE SERVICE	MATERIAL PROPERTY.	40	40			PROPERTY OF TREETY		- 565	50	2.5	MATERIAL SALES	SUPPLIED WHEN
	4.1	1	S. HANC-FREE	PRINCE STREETING	more in the commercial	- 10	3.5		60010946555			389	22	100		C. Parish technic
	**	020	N. AGE T-CHIEF	MILES SCHOOLS		- 10	34		E811094000	PERSON DELIVERS		100	**		inth and	DOMESTICAL TOPOL
		0.20	5-10x C-4000	PRINCE SCHOOL		**	44	1.7	BUILD CHEMP	WINNESS SCROTTING		140	194	2.0	RES-Gen	GARLE SON
	"Laci	- 1	THE PERSON NAMED IN COLUMN	AND THE VESTIGATE	MACHINET PROPERTY.	946	54	1	465 GM	9-890-5 H-994		100	2.5	2	757.044	Substitute Street
	8.0	100	SUNTE CHEMIN	PRINCE SCHOOL	Marie Service Committee Co	**	25	- 1	MELTINE.	SUCRECUS NUMBER		100	14.0	4.1	100 GAA	D. E. N. L. S. States
	4.7	- 4	BUNG CHERRY	ME ME & SCHOOLS		-	49.7		MICE 2004	CAROLINA PLANT		4.0	24.7	2.0	2012 Table	THE WORLD
	F-75.644		METERATOR .	ACCUMATION OF	THE REAL PROPERTY.	95	S.Profits		FROM PARTIES	CONTRACTOR ACTION	MATERIA TRUMS (II)	416	100	9.0	W/3-94A	GANGA PARK
	4.0	0.40	95275794	Photo Bright We		96	- Printer		CONTROL PRINT	Contraction of the contraction o	MY APP SECHOLOGY	2.0	10.6	9.0	APPLY SPECIES	100.00.00
	24		Morror and their	selfice Supplementure		26			MET CHIE	GARAGE SLARE		100	75.0	7.0	400 F 100 FEB.	\$50,000 ST.
	845.0		RESTURN PRINC	TRACE CO. CO. S. TARREST	WALL STREET, CONCURRENT CO.	***	19.0	1	Window March III	PCV4 BOCCHARLA		714	14.6	9.0	HARRY T SHEETERS	Address Offi
	87.		WANT OF PARTY	PROJECT STREET		- 25	1.77	1	CHECKETON C. H.	of while next because		2.00	16.7	¥ .	AUC GOA	
	ENG-THE		SUBJECT OF STREET	WE AS A REPORTED	WATER STRAKE IN	77	18.4		WITH MINNE	Timber (IV)		11.7	18.0	1	COTTUMEUTO	POPULAR DILL REGICA
	11.2		94013 /min	That En said out		-			SUSCIENCE.	NCTA SACO ARMS		110	19.4	1	COTTONINGO	MORALIN DIA HOUSE
	6.6		WALK DO WANT	DRIVAL GO HOUSE		- 55	200		AND THE MERCHAN	OCE A SACCESSE AT		. 24	21.8		TOP TOWNSTOR	PSPALIN BIA NOSCA
	4.7		SHARK CHEEK	NAME OF BRIDE			200		SHEET WARDS	ACT & SACOVAMAN		136	16.5		ANTIOMETER.	PRODUCE STATESTA
	25,04		SUPPLY CHARGO	PROPERTY.	MALIERA DEPARTMENT	- 77			BOOKE MAN	ACTS SACTORISM		Aut	M.F.		CO-TOWNSON	HISPAUL SERVICES AND A SERVICE.
			Territoria de la primita	HOUSE WHILE SERVICE	SMBC.	7.0	200		DODGE NA. C. C.	ACCUS LACCOMMUNICAL		149	19.0		Gall Nowawards	HOMA OF BY, MINE E
	4.4		THE MED BALL MORTH.	HERMAN THE WARRY		72	2.0	1.0	SINCE ASA	Tendral Direct Miner	Committee of the Commit	1199	100		60*YOMAYORS	HIPLAUR BOLTHOCK
	84.5	4.	NAME AND LOSS.	And its reliance		- 22	200		min the same or	14450 185 05 181		864	1945.0		AND THE PERSON	HOPKE AS THE ORDER &
	15.0	1000	A PART PROCES	Zec in values		- 2	25	4	BUCK WAS I	HET'S SACTO AND IN		100	9.5	1.0	TEAL HOW MODEL	MW4236-9-1886-8
	6861		most record title	MARKETHERMAN	MAINT PROPERTY.	- 22	10.7		NOAR WOLL	ACRE MACREMEN		10%	19.6		No text	GARROL NOW
	86.2	100	HOME PROPERTY OF	or their frameworks		44			MINISTER S	SHARRAN MINES		100	55		MIT DIE	SANCE NAME
	11.8		MINIOR WELLOW	Art. of religion.		-	3.7		SHOW SHOW I	INCTA SNOVEMBER		14	100		Street Street	ACT IN DECOMPOSITION
	5.0	100	THE SHARE STATE OF	TOTAL OF THE PARTY		100	8.8		HARLING WILLIAM	SAME THE SECOND		- 22	200	100	MARKET BRIDGE	BOOK OR SERVINGE
	8.6	11.5			OKA GREAT PROPERTY IN	90	75.4		Office Contraction	CONTYLES NAME.		500	8.0	100	molitime.	DAMES BORR
	454		SECTION.	CHARLES THE STREET	MATERIAL ENGINEER SEC.	45	10.5		MAR UNIT	WARRING CLARKS		15	11.6		me il dese	Owner Street
	24	100	majore res 10	MAR MOOTHER		40	10.4		interneurie:	FEAR WAS SHEET VALUE		144			193 049	Address to the
	**		ALMEN CHARGE	FR. M. A. DETOCKE		84	-34		701-004	Sept Strike Allerton		740	2.0		DE THE PROPERTY.	NOT BE VEHICLE
	**		TAXABLE NAME OF THE PARTY OF TH	acide battlement		-	- 04C/A		ATT ATTE	WHITE SE		120	44		ALCOHOLDSON,	SECTION AND ASSESSMENT ASS
		1.2	#3073 /TM.	PROGRAMME AND THE PARTY NAMED IN		40	17.4		AUE SEA	-DURNOUT RUNNING		5.00	76.5		- NATIONAL PROPERTY AND INC.	of this call table
	200	100	20000000000	Wiles Stri Projection		96	. 96		AFFECH4	GUTTOUT THAT		12	bloom from		BALL BALLOW	CAUTYER
		100	School CHESTON	PRINCIPLE STRUCTURE			*4		APE Doce	QUEROUS RUMAN		100	114			GANGLE NAME.
	26.6		THE OWNER OF	CONTRACTOR ALBERTA		44	164		MESS SINK	DUANGUE FLBPS		104			MIN, ELIEBET	THE MAKE BETTUTING
	9.0		1907 LAA	DATE NAME OF THE OWNER.		90	6.1		-MERCHA	QUENCY REAL		160	44		MACK CHEMISE	PRAGRICULA.
	**	1.00	100 100.0	26.3016.8.80v		**	. 8.2		908184	SHOWING TRANSPORT			18.81		\$-8C1110	THAT IS NOT
	10.0	4.0	40.0 (44.5	WARRIED BURNEY		91	10.0	7	MH-Cont	SANSH MARK		1133	54		MISTS INC.	**************************************
	16.6		BASSIMONS.	The water come		44	8.0		PRESANT	19-18 NOVE PLEASE		198	35		PLACE MAN	HELD SALZING PROCES
	9.7	4	WELL DAY	CHETROUS NUMBER		63	8.5	. 2	HED DAK	GUERCUT HEWIX		548	140.2		AMERICAN CLV	MANUS MEDICANA
	4.7	100	SHLSWOOD	IETH AMERICAN		24	W	9.3	HE'D OAK	CUCREUM RUNNS		145	12.0		SKINES WALE	PHUS BYLVESTICE
	23.4	3	4000 OH 6	CRIENCIA KINSA		-	20.8	1.2	AHG DAK	CULHCUS RUSEA		140	123	2.5	SKINE & BOALE	ACCE SICCI-ARMAN
	55.2		RED CAK	CUICNIZA RIBEA					MINU DICK	GUPHOUS HUNSE		14.7	**	3	CONTONINO	PURALIZA DO TROSOS
	245.8		FILE CALC	COSEACUS RUBBA	MIGHTON THANKS (2)	**	89		MEDICAK	OLEVELS NUMBER		140	***	2.0	62 n Owerood	POPULATION DELINERS
	10		NCP GAS	CONTROL OF THE PARTY		24		32	HED DIS	CUCHEUS RIGHA		196	11		SCITOMMOOD	POPULIUS GOLTBOOCS
	THAT	3	RCD GAA	GUCROLA HUBON		39	14.8		DE MAINCYCLE	POPULUS TREMANDES		190		35	Marin Maringon	- Designation of the second
							8.0		MED GAR	CHARDIN HUSEL						





CONCEPT PLAN Submitted 11-28-2016 via E-mail

(Full plan set available for viewing at the Community Development Department)



Planned Re-Zoning Overlay Conceptual Layout Plans for

Hadley's Towing Parking Lot

CITY OF NOVI, OAKLAND COUNTY, MICHIGAN PARCEL ID 22-17-101-006



TOPOGRAPHIC SURVEY (BY OTHERS) CONCEPTUAL LAYOUT PLAN (NORTH CONCEPTUAL LAYOUT PLAN (SOUTH)

NGINEES SILL ENGINEES SILL ENG





811 Call setur per

22-17-101-RANGE: BE

(BY SURVEY CONCEPTUAL LAYOUT

TOPOGRAPHIC TREE SURVEY (BY OTHERS) TO BE VERIFIED, TREE SURVEY TO BE PERFORMED ON SOUTH PORTION OF PROPERTY AT TIME OF PRELIMINARY SITE PLAN SUBMITTAL.

> DATE -------DED OF JP



CA FORCE LINES DI MINTER MANA DA STORM SEMEN DA SANCIARY SEMEN

BENCHMARK (BY OTHERS): SANITARY MANHOLE SO'S SOUTH OF THE BACK OF CURB OF GRAND RIVER AVE. AND 15'S. WEST OF THE EVITRANCE DRIVE OFF OF GRAND RIVER AVE. ELEVATION: 977:35 NAVO 88 DATUM

LEGAL DESCRIPTION (BY OTHERS):

PART OT THE ROBINEST 1/4 OF SCHOOL 72, T. N.R. RE, GIT OF NOW,
OMAING COUNTY, MCDROMA

A POINT OF THE ROBINEST 1/4 OF SCHOOL 72, T. N.R. RE, GIT OF NOW,
OMAING COUNTY, MCDROMA

NETTO THE ROBINEST 1/4 OF SCHOOL 74, T. N. RESPONDENT 1/4 OF SCHOOL

PROPERTY 24 AND FREE TROBE MOVE 107-107, T. 2004 OF FEET,
THOUGH STRONG TO SCHOOL 17, T. ROBINEST 1/4 OF SCHOOL

SCHOOL 25 THOUGH COUNTAINS 1/4 OF SCHOOL 1/4 OF SCHOOL

SCHOOL 25 THOUGH COUNTAINS 1/4 OF SCHOOL 1/4 OF SCHOOL

SCHOOL 25 OF SCHOOL 25 OF SCHOOL 25 OF SCHOOL

SCHOOL 25 OF SCHOOL 25 OF SCHOOL 25 OF SCHOOL

SCHOOL 25 OF SCHOOL 25 OF SCHOOL 25 OF SCHOOL

SCHOOL 25 OF SCHOOL 25 OF SCHOOL 25 OF SCHOOL

SCHOOL 25 OF SCHOOL 25 OF SCHOOL 25 OF SCHOOL

SCHOOL 25 OF SCHOOL 25 OF SCHOOL 25 OF SCHOOL

SCHOOL 25 OF SCHOOL 25 OF SCHOOL 25 OF SCHOOL 25 OF SCHOOL

SCHOOL 25 OF SCHOOL 25 OF SCHOOL 25 OF SCHOOL 25 OF SCHOOL

ON THE SCHOOL 25 OF SCHOOL 25 OF SCHOOL 25 OF SCHOOL

ON THE SCHOOL 25 OF SCHOOL 25 OF SCHOOL 25 OF SCHOOL

ON THE SCHOOL 25 OF SCHOOL 25 OF SCHOOL 25 OF SCHOOL

ON THE SCHOOL 25 OF SCHOOL 25 OF SCHOOL 25 OF SCHOOL 25 OF SCHOOL

ON THE SCHOOL 25 OF SCHOOL 25 OF SCHOOL 25 OF SCHOOL 25 OF SCHOOL

ON THE SCHOOL 25 OF SCHOOL 25 OF SCHOOL 25 OF SCHOOL

OF SCHOOL 25 OF SCHOOL 25 OF SCHOOL 25 OF SCHOOL 25 OF SCHOOL

OF SCHOOL 25 OF SCHOOL 25 OF SCHOOL 25 OF SCHOOL

OF SCHOOL 25 OF SCHOOL 25 OF SCHOOL 25 OF SCHOOL

OF SCHOOL 25 OF SCHOOL 25 OF SCHOOL 25 OF SCHOOL

OF SCHOOL 25 OF SCHOOL 25 OF SCHOOL 25 OF SCHOOL

OF SCHOOL 25 OF SCHOOL 25 OF SCHOOL 25 OF SCHOOL

OF

BEARINGS BASED ON NADBS(CORS 86) SPC ME STATE PLANE EDORDSNATE SOUTH ZONE



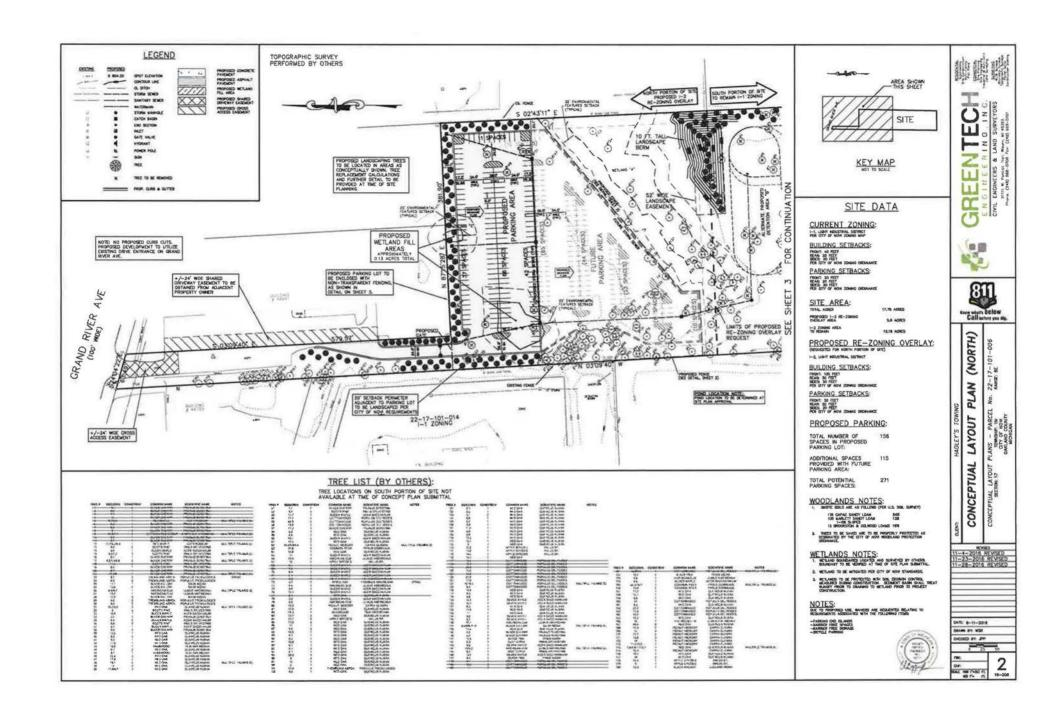


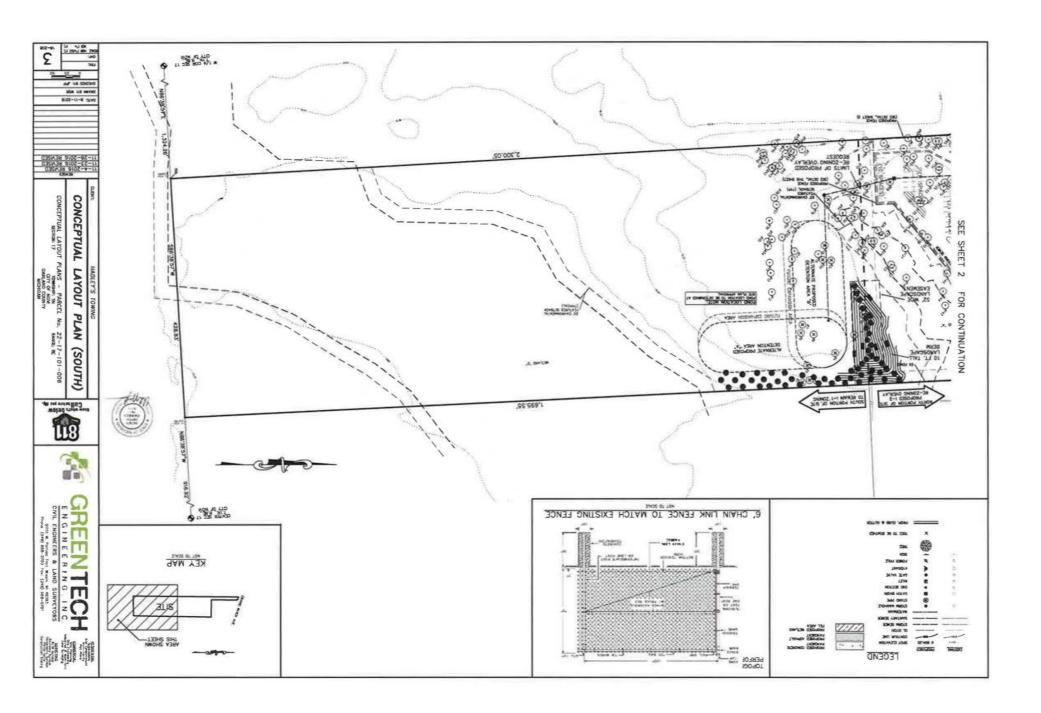
8.2	1	SLASK CHERRY	PRINCIPALIS SUPPLY INC.		1.7	6.0		56015.094	Proof Street Street		- 80
8.7		DIACK CHERRY	PRINCIPAL STREET, NA		50	13.7	- 2	SIZES WAR I	ACCA SACCHAINE		12
18	-1	BLACK CHERRY	PRIMA'S PEROTINA		**	19.2		COUTTON MOOT	POPLANT INCITATION		- 12
4.75.6	- 1	SED WHELE	ACCE MARININ	MACHINE TRANSPORT		2.9		COSTON MODO	POPLAL SECUTIONS		
4.3		MACK CHERRY	PRUMUS SERIOTINA		22	16.6	- 1	CONTRACTOR	PRIMAR BUTTOURS		100
4.4		SLACE CHERRY	PRICING SECRETINA			118		BLACK CHEMITY	PRIMES SCROTAIN		1 20
		BLADE CHEMPY	PRUMUS SCROTTINA		-	0.0	1.0	MED ON	CLESCAS SU SPA		20
10.000	- 5	FASTISM RCD (TOAS)	JUNESCHOK VEICHERAN	MELL TIPLE THUMBS ON	- 22	63	- 2	MEG Dod	D.FROJARJARA		12
8.3		SUCH CHOICE	PRICING SETTINATION		- 2	42.1		SUSSES MACUS	ACT & SACTIMATE IN		0.310
9.3	- 1	SUACK CHESIAY	PRELIMENT SCROTTER		- 20	12.4		BLO DAY	DUBINGUA HURRIA		47
11/6364	- 1	RED WAYLE	ACER REPRING	MALE TOPLE THE LANCE CO.	6.0	1247.674	4	PROMUT HIEROWY	CARTA GLASSA	MUSTIPLE TRUNCS OF	93
3.3	. 3	BCDFS FFG	FINAL STREET VALUE VALUE		43	218	12	CONNEN PARK	THE COMMAND	WEST SECT CHANGE (N)	110
8.4	1	THE PARTY LINE PARTY.	HEER SACCHARLAN		84	164		HARE CO.	DUBSINE NUMBER		13
A PERSON	- 3	5G013 Pbs.	PRINTED WAR IND	MACHINE RECORD ON	- 22	12		MANAGE MARTIN	ACLE SACURATION		116
8.5		BLACK CHERRY	INVINES CONDINA		-	10.0	-	MERICAN CIM	LI MIG NAT RESERVE		41
£30-468	- 2	SUADIC GUERRY	PRINCE SCROTINA	MEATING THE CHART THE	-	10.4		WITTER EPHANES	MALLIS SP.		100
15.3	2	500119 (944)	PRILIT THE HARTING		-	100		SUPPLY SPECIAL	ACAS SACCOMEN		511
44	1	MACK CHEEVY	FRIADS SHADIFFE			6.5		NUMBER MARIE	ACCE MACOPINE		311
		SLACE O' KROY	PRINCE STROTING		98	64	- 2	SUCCES MARKET	ACTO SACCIONALIA		726
11.50		MINOR CHRISTY	IMPLINATE SHIPPING	MAN HALF INCOME IN	74	8.7	1.7	SUCCE MADE	ACCS SACCHASE N		110
9.4		THE SAME AND ASSAULT	POPULATE MENUALISME	CYNC	70	24	- 1	SALVER MATER	ACHE SACCHARDON		190
	2	THEMSACADRY	POPULATING THE MILE ACCRUSE			2	*	MEA THEM	CENTRAL BURGAN	DYNG	1.0
16.1	100	BLACK WILLOW	MALUE INCHA			4.4		AMERICAN NEM	LLANCE AND RICARD	D-1904	712
15.0	- 3	BLACK WELLOW	BALTE WESTA			56	- 2	WINDS HAD C	ACCO SACCHARLIN		12
4.0/2./	. 1	NAME THE ANY CLASS	SELVER AVERSEASE	MATTER ETHANG OF	1.5	13.1	- 2		ACEA SACCHARLY		12
12.4		ALL WICKY LIN	UNIVERS AND REPARK		- 9	G.L		DOUGHE SAFFLE			120
17.8	- 1	BLACK WELLOW	SAL IN HOUSE.		30	4.1	7	HED DAY	SUBNIUS RUBBA		1.20
8.3		THE WALK BAT ADM N	POPLICE THE WARDER S.		78	9.3		THORK WARLE	ACES SACCHARLIN		. 100
9.5	1	THE MAKE AND AGINES	POPULIE NEW PORES		18			MERCHELLY	LLMUS +MURICANH		1.31
10,84.5	2	180 DAY	CULTURE WATER	MULTISH HISTORIAN SH	NO.	18.0		PERMITHERDRY	CHITAGASE		112
	2	SCOTS Pine	Photo Smith Cold		41	12.2		NED DAY	CURROUS IQUARA		115
84	1	NUMBER WATER	ACRE SACCHARUN			12.2	- 2				120
8.4	1	BLACE CHRISTY	PRINTING SERCTION		91	107		NEE DAN	COURTING PALIFICA		12
9.4	2	SURLING LAW THE	ACRES SACTORINA			15.5		PROPERTY AFFIRS	CHARLES OF		12
1.5	. 3	SCOTS FOR	PRICE STREET, 1975		85	17.2		PED DAY	CUE PICTO PURMA		14
4.5		TOTAL WATER	ACER MACCHANGAN		80	4.5	- 2	BEE Dock			13
0.5	3	BLACK CHORRY	FITURE S HEROTTHA		80	4.0			CUT WELLA READA		13
17.A	1	NAMES AND ADDRESS OF	CUPRCUS BLANKS		80	19.6		HED GAR	SUMPOUT RESERVA		
9.6		HED DAK	QUENCUS NUMBER		100	6.1			SUPPLIES IN SPA		1.94
	1	THESE CARE	GUCROUS RUSHA		100	10.4	12	THESE SAVE	CHICAGO, HUGHA		14
15.0	1.3	HARD DAY	GOVERNMENT AUTOMA		90.0	16.6		HIP DAY	CUINCUS HUNKA		- 36
19.6	. 1	\$A3399CKGG	TEM AWENDERS NA		50	0.1	- 3	HERE LANCE	CUERCUS RUBRA		. 34
9.7		ACT DAK	GUCKEUS PLESSA		23	9.5		HED DAY	GUARRILE RESIDA		- 24
4.7	- 1	BANSHOOZ	THE R. AGENTISCH SER.		84	8.7		RED DAK	CHEMICUS READS		- 34
73.4		980 DAG	GUERGIO RUBBA		40	38.6		HIND DAK	CUARCLE HURRA		34
17.3		PEG DAY	OUT SCHOOL BURSTA		lite			144.01.004.4	CUMPLUS HUMAN		740
18.4		MICHAEL SALE	COLUMN TO A STATE OF	MAKE MAKE THUMBER OF	60	10		PACE-0244	QUENCUS HUBBA		144
- 12	- 2	RPG-GA-C	CONTRACTOR NUMBER		ÇM.		- 2	BED DAK	CUCHCUS WIGH		34
SLART		RED DAY	GUENCUS RUBRA		99	178		TREMS INC ASPEN	POPUL US TREVELOPE'S		. 75
						5.8			COMMENTS RESIDENT		


SCHOOL HANDS
OUR ROLL NUMBER
MALIN SP,

SCHOOL AND STATE OF THE SCHOOL CONTRACT SCLENESS OF STATE SCHOOL SCH GENERAL STATE MANAGEMENT OF THE STATE OF THE ELECTROLISCO
ELECT

OTHERS)









PLAN REVIEW CENTER REPORT

November 23, 2016 **Planning Review**

Hadleys Towing JSP16-33 with Rezoning 18.715

Petitioner

Hadleys Towing

Review Type

Revised PRO Concept Plan

Rezoning Request from I-1 (Light Industrial) to I-2 (General Industrial) (5.6 acres on the northerly part to be rezoned)

Property Characteristics

17	17				
South	South of Grand River Avenue and east of Wixom Road				
Novi Sa	chool District				
I-1 Ligh	nt Industrial				
I-2 Ger	neral Industrial (northerly portion only)				
North	B-3 General Business				
East	I-2 General Industrial and I-1 Light Industrial				
West B-3 General Business and I-1 Light Industri					
South	I-2 General Industrial with PSLR overlay				
Vacar	ıt				
North	Construction company and general business				
East	Construction company				
West	CZ Cartage trucking company				
South Commercial/industrial building					
17.76 Acres (5.6 acres on the northerly part to be rezoned)					
November 04, 2016					
	South of Novi South of Novi South of North East West South Vacar North East West South 17.76 A				

Project Summary

The petitioner is requesting a Zoning Map amendment for 5.6-acre of a 17.76-acre property on the south side of Grand River Ave. between Beck Road and Wixom Road (Section 17) from I-1 (Light Industrial) to I-2 (General Industrial). The applicant states that the rezoning request is necessary to possible use of the rezoned portion of the property as an enclosed outdoor storage yard. The applicant is proposing to develop the property in two phases. The first phase includes construction of 155 parking spaces to store towed vehicles and the future phase would include 113 spaces (earlier 288 spaces). The applicant is proposing to connect to the property on north to use the building for their operational uses.

Changes since the initial submittal

The applicant has revised the drawings taking all staff and consultants comments into consideration. The following changes have been made since the last submittal (as stated in applicant's cover letter):

- The number of total proposed parking spaces is 286 (revised from 443 spaces shown on the August 11 plan. On the revised plan, 155 of these spaces are included in the first phase of the project with 113 being proposed as future parking.
- With the smaller parking area and detention pond, the impact on regulated woodlands is reduced.
- The revised plan shows only two of the three city regulated wetlands to be filled. Total wetland fill proposed is now 0.13 acres and therefore should not require mitigation as the previous plan did.
- The parking lot layout has also been revised along the west property line to preserve existing trees in this area.
- A 4' high landscaped berm has been added along the east property line.

Concept Plan Update dated 11-28-2016

The applicant has provided the staff a revised concept plan via E-mail on November 28, 2016. The revisions are made in response to concerns raised by the adjacent property owner with regards to screening of the proposed outside storage. In addition to the changes listed above, the revised plan included additional berm and landscape to provide better screening for the adjacent property. The additional screening will be protected by a proposed conservation easement. The plan also indicated two alternate locations for Storm water management detention area (Area A and area B). The applicant would determine the exact location at the time of Preliminary site plan.

The applicant also indicated that they would commit to restricting the rezoning boundary as indicated in plans. The applicant does not intend to apply to rezone further south.

The revised plans have been conceptually reviewed by Planning, Landscape, Wetlands, Woodlands and Engineering. Staff believes that the change would not affect the current review and feels comfortable with clarifying additional details at the time of Preliminary site plan.

General Note: PRO Concept Plan

The PRO option creates a "floating district" with a conceptual plan attached to the rezoning of a parcel. As part of the PRO, the underlying zoning is proposed to be changed (in this case from I-1 to I-2) and the applicant enters into a PRO agreement with the City, whereby the City and the applicant agree to tentative approval of a conceptual plan for development of the site. Following final approval of the PRO concept plan and PRO agreement, the applicant will submit for Preliminary and Final Site Plan approval under standard site plan review procedures. The PRO runs with the land, so future owners, successors, or assignees are bound by the terms of the agreement, absent modification by the City of Novi. If the development has not begun within two (2) years, the rezoning and PRO concept plan expires and the agreement becomes void.

Project History

The applicant submitted for a Pre-Application Meeting, which was held on June 15, 2016. The applicant was interested in applying for a straight rezoning. Given the proposed use, staff recommended that it would beneficial for all the reviewers if the applicant requested a Planned Rezoning Overlay approval instead. The concept plan would provide enough information to determine the viability of the proposed zoning request from light industrial to heavy industrial.

In 2013, staff received an application for combining the subject parcel with the parcel on north for trailer truck parking from CZ cartage for the same parcel with similar site plan. The Planning Commission approved the plan but the Council variance for absence of pavement and curbing was denied. The current plan is proposing a parking lot with curb and asphalt paving to be used as outside storage to park towed vehicles.

Planned Rezoning Overlay Concept Plan: Planning Review

Planning Commission held a Public hearing on September 28, 2016. Planning Commission gathered public comments and directed staff to schedule another meeting at a later date for Planning

Commission's recommendation to Council after all concerns are significantly addressed.

Recommendation

Approval of the **Rezoning is recommended** because

- The rezoning request fulfills two objectives of the Master Plan for Land Use by fostering a favorable business climate and welcoming new business.
- The rezoning is a reasonable alternative as the proposed use is less intense of uses that would be typically allowed under I-2 zoning and puts to use a vacant parcel and is adjacent to other parcels of similar use.
- The rezoning will have no negative impact on public utilities.

The request generally conforms to the requirements of the Zoning Ordinance with deviations as identified on Page 6 of this letter.

The rezoning is the first step in the process; the applicant will still need to seek the required approvals from Planning Commission for the Preliminary Site Plan, Wetland Permit, Woodland Permit, and Stormwater Management Plan, if the rezoning with PRO is approved.

Land Use and Zoning: For Subject Property and Adjacent Properties

The following table summarizes the zoning and land use status for the subject property and surrounding properties.

	Existing Zoning	Existing Land Use	Master Plan Land Use Designation
Subject Property	I-1 Light Industrial	Vacant land	Office Service Research and Technology (uses consistent with OST Zoning Districts)
Northern Parcels (across Grand River Ave.)	B-3: General Business	Shopping Plaza; Commercial	Community Commercial (uses consistent with B-2 and B-3 Zoning Districts)
Southern Parcels	I-2 General Industrial with Planned suburban low rise overlay	Industrial/ Commercial	Planned suburban low rise
Eastern Parcels	I-2 General Industrial I-1 (to the extent of proposed rezoning) Light Industrial	Construction company	Office Service Research and Technology (uses consistent with OST Zoning Districts)
Western Parcels	B-3: General Business I-1 Light Industrial	CZ Cartage trucking company	Office Service Research and Technology (uses consistent with OST Zoning Districts) and Community Commercial (uses consistent with B-2 and B-3 Zoning Districts)

Existing Zoning

Future Land Use





Comparison of Zoning Districts

The following table provides a comparison of the current (I-1) and proposed (I-2) zoning classifications.

	I-1 Zoning (EXISTING)	I-2 Zoning (PROPOSED)
Principal Permitted Uses	See attached copy of Section 3.1.18.B	See attached copy of Section 3.1.19.B Outdoor Storage yards*
Special Land Uses	See attached copy of Section 3.1.18.C Outside storage as an accessory use subject to additional conditions is a Special Land Use	See attached copy of Section 3.1.18.C
Lot Size	Except where otherwise provided in this Ordinance width, and the maximum percent of lot coverage s	hall be determined on the basis
Lot Coverage	of off-street parking, loading, greenbelt screening, space requirements as set forth in this Ordinance.	yard setback or usable open
Building Height	40 feet	60 feet
Building Setbacks	Front: 40 feet Side: 20 feet Rear: 20 feet	Front: 100 feet Side: 50 feet Rear: 50 feet
Parking Setbacks	Front: Sec. 3.6.2.E Additional regulations if parking is proposed in front yard. Side: 20 feet Rear: 20 feet	Front: Sec. 3.6.2.E Additional regulations if parking is proposed in front yard. Side: 10 feet Rear: 20 feet

Compatibility with Surrounding Land Use

The surrounding land uses are shown in the above chart. The compatibility of the proposed rezoning with the zoning and uses on the adjacent properties should be considered by the Planning Commission in making the recommendation to City Council on the rezoning request.

The proposed spilt boundary aligns with the property line of adjacent parcel zoned I-2 (General Industrial) to the east. All properties immediately adjacent extending to the boundary of proposed split boundary line are developed as construction/trucking companies. The property that abuts the southerly part of the property to the **east** is currently vacant. Staff reviewed an application for an

office park development for the adjacent parcel, but was not pursued further. Providence Hospital campus is located further east.

The property to the **south** is currently developed as an industrial use, but has a potential for low intensity office uses as it is master planned for Planned Suburban Overlay uses.

The property to the **west** is currently developed as trucking company. Properties further west and **north** are commercial/retail developments.

Infrastructure

Engineering: The Staff Engineer has reviewed the rezoning request. The rezoning request would reduce the demand on the existing utilities in the area. Therefore, the rezoning to I-2 for the proposed use would have no impact on utilities.

Traffic: There is not expected to be any additional trips generated by the proposed outdoor storage area. Typically, a planned rezoning overlay (PRO) requires a rezoning traffic impact study (RTIS). AECOM supports the



applicant's request to waive the impact study based on the proposed land use. Impacts to these properties as a result of the proposal including, but not limited to construction noise and additional traffic are considerably less compared to the property being developed for any other uses allowed as part of current or propose zoning.

Natural Features

The majority of the site is covered by regulated wetlands and woodlands, most of which the applicant will not be impacting with development planned for the northern portion of the site only. Wetland review recommended considering alternate layouts for parking lot to minimize impacts to the regulated wetlands and the applicant has addressed that concern with the revised submittal. The revised plan shows only two of the three city regulated wetlands to be filled. Total wetland fill proposed is now 0.13 acres and therefore should not require mitigation as the previous plan did.

The loss of woodland area on the property would present an aesthetic change but that would also happen with development under the current zoning. The current concept plan does not provide enough detail with regards the required woodland replacements. However, the revised plan has reduced the impacts to woodlands considerably.

Development Potential

Development under the current I-1 zoning could result in the construction of a light industrial facility or office up to 67,000 square feet that would result in higher trip generation rates to and from the site onto Grand River Avenue. The possible square footage is derived from similar projects in I-1 zoning of site size approximately same as the area proposed to be rezoned (5.16 acres). That development in Beck North Industrial park proposed 67,000 square feet for office/research space

Planned Rezoning Overlay Concept Plan: Planning Review

which resulted in about 180 parking spaces on a 5.06 acre size. The development required a traffic impact study as it exceeded the maximum City thresholds. In comparison, the current proposal is considerably less intense. The probability of an office use also depends on the less visibility the site offers due to its flag shape.

Depending on the use proposed, development under current zoning may extend further south creating more impacts on regulated wetlands and woodlands. As proposed, the development would be limited to outside storage in the northern portion and southern portion will remain as I-1.

Master Plan for Land Use

The Future Land Use Map of the 2010 City of Novi Master Plan for Land Use identifies this property as Office Research Development and Technology, the property to the south of this parcel as Suburban Low-rise. The property to the west and across Grand River Ave. are zoned Community Commercial and to the east is zoned Office Research Development and Technology.

The proposal would follow objectives listed in the Master Plan for Land Use including the following:

- 1. Objective: The City, working with the development community and partners, should continue to foster a favorable business climate. The proposal would allow a desirable location for a new business investment.
- 2. Objective: Encourage developers to utilize development options currently available through the Novi Zoning Ordinance that preserve natural features on properties. The concept plan would allow protecting a majority of existing wetlands on site.

Major Conditions of Planned Rezoning Overlay Agreement

The Planned Rezoning Overlay process involves a PRO concept plan and specific PRO conditions in conjunction with a rezoning request. The submittal requirements and the process are codified under the PRO ordinance (Section 7.13.2). Within the process, which is completely voluntary by the applicant, the applicant and City Council can agree on a series of conditions to be included as part of the approval.

The applicant is required to submit a conceptual plan and a list of terms that they are willing to include with the PRO agreement. The applicant has submitted a conceptual plan showing the general layout of the parking lot and drives, location of proposed detention ponds and preserved natural features and a conceptual layout of landscaping throughout the development.

Ordinance Deviations

Section 7.13.2.D.i.c(2) permits deviations from the strict interpretation of the Zoning Ordinance within a PRO agreement. These deviations must be accompanied by a finding by City Council that each Zoning Ordinance provision sought to be deviated would, if the deviation were not granted, prohibit an enhancement of the development that would be in the public interest, and that approving the deviation would be consistent with the Master Plan and compatible with the surrounding areas." Such deviations must be considered by City Council, who will make a finding of whether to include those deviations in a proposed PRO agreement. The proposed PRO agreement would be considered by City Council after tentative approval of the proposed concept plan and rezoning.

The concept plan submitted with an application for a rezoning with a PRO is not required to contain the same level of detail as a preliminary site plan. Staff has reviewed the concept plan in as much detail as possible to determine what deviations from the Zoning Ordinance are currently shown. The applicant may choose to revise the concept plan to better comply with the standards of the Zoning Ordinance, or may proceed with the plan as submitted with the understanding that those deviations would have to be approved by City Council in a proposed PRO agreement. The

following are deviations from the Zoning Ordinance and other applicable ordinances shown on the concept plan. The applicant should consider submitting supplemental material discussing how if each deviation "...were not granted, [it would] prohibit an enhancement of the development that would be in the public interest, and that approving the deviation would be consistent with the Master Plan and compatible with the surrounding areas."

1. Planning Deviations:

- a. Sec. 4.55: In the I-2 district, outdoor storage yards are permitted either as a principal use of a site or as a use accessory to a principal use of a site when such yards are totally obscured by a masonry wall, landscaped earth berm, chain link fence with heavy screen plantings, or combinations thereof, the height, location and extent of which shall be according to the requirements of Section 5.5 of Zoning Ordinance, except as hereinafter exempted in Section 3.15.2 for a location within a planned industrial park. The concept plan shows indicative landscape on plans but not identify the species. A six foot chain-link fence is proposed all around the storage yard. There is not adequate screening on the southern side of the storage yard per the Ordinance requirements. Staff strongly recommends providing adequate screening. Staff does not support this deviation.
- b. Sec. 4.55: Whenever outdoor storage is the principal use of the parcel, no outdoor storage shall extend into the required front yard setback of the district and no wall, fence or other screening devices shall extend into the required front yard setback. The subject property is a flag lot that lies at the end of a long driveway. Storage yard extends into the front yard of the property line that is lies behind the existing lot on north. Staff supports this deviation as the proposed yard has little to no visibility from Grand River Avenue.
- c. <u>Lighting and Photometric Plan:</u> Staff is unable to identify any deviations that may be required for spillover on property lines. Please provide a lighting and photometric plan that conforms to the requirements.
- 2. <u>Landscape Deviations:</u> (Refer to Landscape letter for more details)
 - a. Deviation for absence of required interior parking lot landscaping islands or trees. (Requires revisions)
 - b. All parking bays exceed the maximum 15 spaces the longest being 44 spaces. (Requires revisions)
 - c. Parking lot perimeter trees are not provided around entire lot (count may be achieved by conceptual plan, but as presented it is impossible to determine what tree species are provided, and whether the proposed trees are perimeter trees, interior trees or replacement trees. (Requires revisions)
 - d. The proposed screening does not conform to the ordinance's screening material requirements. (Requires revisions)
 - e. Deviation for absence of required berm along Grand River frontage greenbelt. (Staff supports)
 - f. Deviation for absence of required street trees along Grand River frontage. (Staff supports)
 - g. Deviation for absence of required detention plantings. (Requires revisions)
- 3. <u>Traffic Deviations:</u> (Refer to Traffic letter for more details)
 - a. City Council variance for the exclusion of barrier free parking spaces and associated signage (AECOM supports)
 - b. City Council variance for painted end islands instead of raised end islands. (Requires revisions)

Planned Rezoning Overlay Concept Plan: Planning Review

c. City Council variance for the exclusion of landscape islands every 15 spaces (AECOM supports)

- d. City Council variance for the exclusion of bicycle parking (AECOM supports)
- e. City Council variance for lack of a traffic impact study (AECOM supports)

4. Woodland Deviations:

Staff is unable to determine any possible deviations from woodland and wetland requirements due to insufficient information provided.

The concept plan is proposing removal of regulated woodlands. The plan does not provide a complete tree survey. As such, we are unable to determine the total woodlands replacement required, thus unable to determine if any deviations would be required. However the applicant has indicated that the plan will conform to the requirements at the time of Preliminary Site Plan Submittal and do not anticipate deviations.

All deviations from the ordinance requirements are preferred to be identified and included in PRO agreement. Any deviations identified during later reviews after concept plan approval will restart the PRO concept process.

Applicant Burden under PRO Ordinance

The Planned Rezoning Overlay ordinance requires the applicant to demonstrate that certain requirements and standards are met. The applicant should be prepared to discuss these items, especially in number 1 below, where the ordinance suggests that the enhancement under the PRO request would be unlikely to be achieved or would not be assured without utilizing the Planned Rezoning Overlay. Section 7.13.2.D.ii states the following:

- 1. (Sec. 7.13.2.D.ii.a) Approval of the application shall accomplish, among other things, and as determined in the discretion of the City Council, the integration of the proposed land development project with the characteristics of the project area, and result in an enhancement of the project area as compared to the existing zoning, and such enhancement would be unlikely to be achieved or would not be assured in the absence of the use of a Planned Rezoning Overlay.
- 2. (Sec. 7.13.2.D.ii.b) Sufficient conditions shall be included on and in the PRO Plan and PRO Agreement on the basis of which the City Council concludes, in its discretion, that, as compared to the existing zoning and considering the site specific land use proposed by the applicant, it would be in the public interest to grant the Rezoning with Planned Rezoning Overlay; provided, in determining whether approval of a proposed application would be in the public interest, the benefits which would reasonably be expected to accrue from the proposal shall be balanced against, and be found to clearly outweigh the reasonably foreseeable detriments thereof, taking into consideration reasonably accepted planning, engineering, environmental and other principles, as presented to the City Council, following recommendation by the Planning Commission, and also taking into consideration the special knowledge and understanding of the City by the City Council and Planning Commission.

Public Benefit under PRO Ordinance

Section 7.13.2.D.ii states that the City Council must determine that the proposed PRO rezoning would be in the public interest and the public benefits of the proposed PRO rezoning would clearly outweigh the detriments.

According to the applicant per the letter dated September 22, 2016, the site provides public benefit to local residences and businesses in the following ways:

- 1. This location is in close proximity to I-96 and Wixom which allows a reduced distance for which towed vehicles travel along the local streets.
- 2. This site provides a local location for which residents can retrieve their stored vehicles.
- 3. This site will allow Hadley Towing to meet its contractual obligations for towing services with the City of Novi.

These proposed benefits should be weighed against the proposal to determine if they clearly outweigh any detriments of the proposed rezoning. All the benefits listed can be conceived as a convenience which would in fact benefit the business and or required as part of the current contract with the City. Staff recommends the applicant to reconsider and proposed benefits or enhancements that are above and beyond the typical requirements.

Staff appreciates the applicant's effort to address the adjacent property owner's concerns about reduction of property values due to proposed use. The applicant has proposed additional enhancements to screen the proposed use and protect the screening under a conservation easement. The applicant also indicated that they would commit to restricting the rezoning boundary as indicated in plans. The applicant does not intend to apply to rezone further south. Staff can consider these as possible Public benefits if the applicant agrees to commit to these in the PRO agreement.

Other Reviews:

- a. Landscape Review: Landscape identified multiple deviations that will be required due to proposed use. Additional comments to be submitted with Preliminary Site Plan. Landscape does not recommend approval.
- b. Engineering Review: Additional comments to be submitted with Preliminary Site Plan. Engineering recommends approval.
- c. Wetlands Review: A City of Novi Non-minor wetland permit and letter of authorization to encroach into wetland buffers would be required for proposed impacts. Additional comments to be submitted with Preliminary Site Plan. Wetlands recommend approval noting some significant concerns.
- d. Woodland Review: A City of Novi woodland permit would be required for proposed impacts. Additional comments to be submitted with Preliminary Site Plan. Woodlands recommend approval.
- e. <u>Traffic Review:</u> Traffic identified multiple deviations that will be required due to proposed use. Additional comments to be submitted with Preliminary Site Plan. Traffic recommends
- f. <u>Fire Review:</u> Fire recommends approval with few conditions.

NEXT STEP: Planning Commission Meeting

The plan is scheduled to be considered by Planning Commission for recommendation to the City Council approval or denial of rezoning request from I-1 (light Industrial) to I-2 (General Industrial with a Planned Rezoning Overlay on December 7, 2016. Please provide the following no later than <u>December 1, 2016</u>

1. A response letter addressing ALL the comments from ALL the review letters and a request for waivers as you see fit.

If the applicant has any questions concerning the above review or the process in general, do not hesitate to contact me at 248.735.5607 or skomaragiri@cityofnovi.org.





PLANNING REVIEW CHART: I-1 Light Industrial & I-2: General Industrial District

Review Date: November 23, 2016 **Review Type:** PRO Concept Plan

Project Name: JSP 16-33 Hadley's Towing

Plan Date: August 11, 2016

Prepared by: Sri Komaragiri, Planner

E-mail: skomaragiri@cityofnovi.org; Phone: (248) 735-5607

Items in **Bold** need to be addressed by the applicant with the next submittal

Item	Item Required Code		Meets Code	Comments
Zoning and Use Re	equirements			
Master Plan (adopted August 25, 2010)	Office Research Development and Technology	Heavy Industrial	No	The applicant, Hadley's Towing, is proposing a split zoning to allow for enclosed outdoor storage for their towing operations.
Area Study	On-going Grand River Corridor Study	Does not fit with the recommendation or study vision	No	
Zoning (Effective December 25, 2013)	I-1: Light Industrial District	I-2 General Industrial	No	Applicant is requesting a PRO overlay to allow I-2 uses
Uses Permitted (Sec 3.1.18.B & C) (Sec 3.1.19.B & C)	Sec 3.1.18.B Principal Uses Permitted. Sec 3.1.18.C Special Land Uses Sec 3.1.19.B Principal Uses Permitted. Sec 3.1.19.C Special Land Uses	Outdoor storage yard for towed vehicles	Yes	
Height, bulk, dens	ity and area limitations (Sec 3.1.1	9)		
Frontage on a Public Street. (Sec. 5.12)	Frontage on a Public Street is required	Frontage on Grand River Avenue	Yes	
Access to Major Thoroughfare (Sec. 5.13)	vehicular access shall be provided only to an existing or planned major thoroughfare or freeway service drive	Access to Grand River Avenue	Yes	
Minimum Zoning Lot Size for each Unit in Ac (Sec 3.6.2.D)	Except where otherwise provided in this Ordinance, the minimum lot area and width, and the maximum percent of lot coverage shall be		NA	
Minimum Zoning Lot Size for each	determined on the basis of off- street parking, loading,		NA	

Item	Required Cod	e	Proposed	Meets Code	Comments
Unit: Width in Feet	greenbelt screening, yard setback or usable open space				
Open Space Area				NA	
Maximum % of Lot Area Covered			Building is not proposed	NA	
(By All Buildings) Building Height (Sec. 3.1.18.D & 3.1.19.D)	I-1: 40 f. I-2: 60 ft.		Building is not proposed	NA	
Building Setbacks	(Sec. 3.1.18.D &	& 3.1.19.D)			
	I-1	I-2	Building is not	NA	
Front (I-2)	40 ft.,	100 ft.	proposed		
Rear (I-1)	20 ft.	50 ft.	=		
Side(I-1 and I-2)	20 ft.	50 ft.			
<u> </u>			le notes in Sec 3.6.2		
raiking selback	I-1	1-2	Setbacks appear	Yes	Indicate setback lines on
Front	3.6.2.E	3.6.2.E	to comply	103	the plan
Rear	10 ft.	20 ft.			l mo piam
Side	10 ft.	20 ft.			
Note To District Sta					
Exterior Side Yard Abutting a Street (Sec 3.6.2.C)	a street shall b	e yards abutting be provided with ual to front yard.	No side yard abutting street	NA	
Off-Street Parking in Front Yard (Sec 3.6.2.E)	Parking does required setbas than 50% of an setback and keep Parking is screwall or landscep Planning Comparking is consurrounding and setbas than 50% of an setbas than 50% of	not occupy more rea b/w front oldg. façade ened with brick ape berm mission finds apatible with	Building is not proposed; Applicant is proposing outside storage. The site tucked in behind an existing site.	NA	
Off-Street Parking in Side and Rear Yards (Sec 3.6.2.F)	Off-street parking is allowed inside and rear yards if the site does not abut residential. If it does, additional conditions apply.		Applicant is proposing outside storage	NA	
Setback from Residential District (Sec 3.6.2.H)	for each foot height		residential district	NA	
Wetland/Waterc ourse Setback (Sec 3.6.2.M)	A setback of 2 wetlands and watermark co	from high	Buffers are indicated on the plan	Yes	Refer to wetland review for more details

Item	Required Code	Proposed	Meets Code	Comments
	maintained			
Additional Height (Sec 3.6.2.0)	Additional heights for selected building is allowed based on conditions listed in Sec 3.6.2.0	Building is not proposed	NA	
Parking setback screening (Sec 3.6.2.P)	Required parking setback area shall be landscaped per sec 5.5.3.	Not provided	No	Refer to landscape review letter for more details. Landscape identifies this as deviation. The plan shall comply with screening requirements
Modification of parking setback requirements (Sec 3.6.2.Q)	The Planning Commission may modify parking setback requirements based on conditions listed in Sec 3.6.2.Q	Not requesting	NA	
	and Dumpster Requirements			
Number of Parking Spaces Sec. 5.2	Refer to Section 5.2. To be determined based on the proposed use type	155 spaces in current phase 288 in future space All spaces will be used as outside storage for towed vehicles	NA	
Parking Space Dimensions and maneuvering Lanes (Sec. 5.3.2)	90°: 9 ft. x 19 ft. parking spaces with 24 ft. drives 9 ft. x 17 ft. parking spaces along 7 ft. interior sidewalks, provided a 4 in. curb at these locations & along landscaping 0°: 8 ft. x 23 ft. parking spaces with 13 ft. drives	9 ft. x 17ft. with 34' wide aisles to accommodate tow trucks	Yes	
Parking stall adjacent to entrance (Sec. 5.3.13)	- shall not be located closer than twenty-five (25) feet from the street right-of-way (ROW) line, street easement or sidewalk, whichever is closer	Not applicable	NA	
End Islands (Sec. 5.3.12)	 End Islands with landscaping and raised curbs are required at the end of all parking bays that abut traffic circulation aisles. The end islands shall generally be at least 8 feet wide, have an outside radius of 15 feet, and be constructed 3' shorter than the adjacent parking stall as illustrated in the Zoning Ordinance 	Not provided	No	Refer to Traffic and Landscape Islands for more details. End islands are required and would be considered a deviation

Item	Required Code	Proposed	Meets Code	Comments
Barrier Free Spaces Barrier Free Code	To be determined based on required parking	Not applicable given the use	NA	
Barrier Free Space Dimensions Barrier Free Code	 8' wide with an 8' wide access aisle for van accessible spaces 5' wide with a 5' wide access aisle for regular accessible spaces 	Not applicable given the use	NA	
Barrier Free Signs Barrier Free Code	One sign for each accessible parking space.	Not applicable given the use	NA	
Minimum number of Bicycle Parking (Sec. 5.16.1)	Four (4) spaces	Not applicable given the use	NA	
Bicycle Parking General	No farther than 120 ft. from the entrance being served	Not applicable given the use	NA	
requirements (Sec. 5.16)	When 4 or more spaces are required for a building with multiple entrances, the spaces shall be provided in multiple locations			
	Spaces to be paved and the bike rack shall be inverted "U" design			
	Shall be accessible via 6 ft. paved sidewalk			
Bicycle Parking Lot layout (Sec 5.16.6)	Parking space width: 6 ft. One tier width: 10 ft. Two tier width: 16 ft. Maneuvering lane width: 4 ft. Parking space depth: 2 ft. single, 2 ½ ft. double	Not applicable given the use	NA	
Loading Spaces (Sec. 5.4.1)	Loading area in the rear yard Loading area in interior side yard if it is adjacent to I, EXPO or EXO district	Not applicable given the use	NA	
Accessory Structu	ires			
Dumpster (Sec 4.19.2.F)	 Located in rear yard Attached to the building or No closer than 10 ft. from building if not attached Not located in parking setback If no setback, then it cannot be any closer than 10 ft, from property line. Away from Barrier free 	Not applicable given the use	NA	

Item	Required Code	Proposed	Meets Code	Comments
	Spaces			
Dumpster Enclosure (Sec. 21-145. (c))	 Screened from public view A wall or fence 1 ft. higher than height of refuse bin And no less than 5 ft. on three sides Posts or bumpers to protect the screening Hard surface pad. Screening Materials: Masonry, wood or evergreen shrubbery 	Not applicable given the use	NA	
Roof top equipment and wall mounted utility equipment (Sec. 4.19.2.E.ii)	All roof top equipment must be screened and all wall mounted utility equipment must be enclosed and integrated into the design and color of the building	No building proposed	NA	
Roof top appurtenances screening	Roof top appurtenances shall be screened in accordance with applicable facade regulations, and shall not be visible from any street, road or adjacent property.	No building proposed	NA	
I-1 District Require	d Conditions (Sec 3.14)			
Outdoor Storage of above ground storage tanks (Sec. 3.14.1.B.ii)	Outdoor placement of above- ground storage tanks of not more than 600 capacity per tank and accessory to an otherwise permitted use. Additional conditions apply	Not indicated.	NA	
Outdoor Storage of recreational equipment (Sec. 3.14.1.B.iii)	Refer to Zoning Ordinance	Not indicated	NA	
Other (Sec 3.14.2)	Unless otherwise provided, dealing directly with consumer at retail, is prohibited.	Not indicated	NA	
Adjacent to Freeway ROW (Sec 3.14.4)	Where a permitted use abuts a freeway right-of way, special conditions listed in section 3.14.4 apply	Not adjacent to Freeway ROW	NA	
Adjacent to Residential district (Sec 3.14.5)	Where a permitted use abuts a freeway right-of way , special conditions listed in section 3.14.5 apply	Not adjacent to residential district	NA	
I-2 District Require	ed Conditions (Sec. 3.15)			
Outdoor Storage	Storage cannot extend to a greater height than the obscure on-site screen	A six foot chain- link fence is provided and the applicant	Yes?	Please add a not on the plan in this regard The applicant is also

Item	Required Code	Proposed	Meets Code	Comments
		indicated that outside storage is being used for vehicles.		proposing a berm and additional landscape to further screen the storage area from adjacent property. This information is provided on the site plan that was shared via email.
Planning Commiss	i sion findings for permitted uses for	I-1 district (Sec 3.14.	3)	<u>cmaii.</u>
Sec 3.14.3.A	Protecting current and future residential uses from development impact	Not provided	NA	The applicant is not proposing any development in the are to
Long term truck parking Sec 3.14.3.B	No long term delivery truck parking on site	Not provided	NA	remain I-1 (southern portion of the site) except for storm water detention
Performance standards Sec 3.14.3.C	The lighting, noise, vibration, odor and other possible impacts are in compliance with standards and intent of the article and performance standards of Section 5.14	Not provided	NA	and wetland mitigation
Storage and/use of material Sec 3.14.3.D	The storage and/or use of any volatile, flammable or other materials shall be fully identified in application and shall comply with any city ordinances regarding toxic or hazardous materials.	Not provided	NA	
Hazardous material checklist Sec 3.14.3.E	Compliance of City's hazardous materials checklist	Not provided	NA	
Sidewalks and Par	thways			
Article XI. Off- Road Non- Motorized Facilities	A 5 foot sidewalk is required along Grand River Avenue	Not provided	No	Provide a sidewalk along Grand River Avenue
Pedestrian Connectivity	Assure safety and convenience of both vehicular and pedestrian traffic both within the site and in relation to access streets	Not provided	Yes?	Staff understands that there may not pedestrian traffic given the use. Please confirm in the response letter.
Other Requiremen	nts			
Exterior lighting (Sec. 5.7)	Photometric plan and exterior lighting details needed at time of Final Site Plan submittal	Not provided	No	Please provide a lighting and photometric plan to verify conformance or identify any deviations
Design and Construction Standards Manual	Land description, Sidwell number (metes and bounds for acreage parcel, lot number(s), Liber, and page for	Provided	Yes	

Item	Required Code	Proposed	Meets Code	Comments
	subdivisions).			
General layout and dimension of proposed physical improvements	Location of all existing and proposed buildings, proposed buildings, proposed building heights, building layouts, (floor area in square feet), location of proposed parking and parking layout, streets and drives, and indicate square footage of pavement area (indicate public or private).	Mostly provided	Yes?	Refer to Traffic review for more comments
Economic Impact Information	 Total cost of the proposed building & site improvements Number of anticipated jobs created (during construction & after building is occupied, if known) 	Not provided	No	Please provide the economic impact information
Development and Street Names	Development and street names must be approved by the Street Naming Committee before Preliminary Site Plan approval	Not Applicable. Project name is an established business name		Contact Richelle Leskun at 248-347-0475 to schedule a meeting with the Committee
Development/ Business Sign	Signage if proposed requires a permit.	None shown		For sign permit information contact Jeannie Niland 248-347-0438.
Lighting and Pho	tometric Plan (Sec.5.7)			<u> </u>
Intent (Sec. 5.7.1)	Establish appropriate minimum levels, prevent unnecessary glare, reduce spillover onto adjacent properties & reduce unnecessary transmission of light into the night sky			Please provide a lighting and photometric plan to verify conformance or identify any deviations
Lighting Plan (Sec. 5.7.A.1)	Site plan showing location of all existing & proposed buildings, landscaping, streets, drives, parking areas & exterior lighting fixtures			
Lighting Plan (Sec.5.7.A.2)	Specifications for all proposed & existing lighting fixtures Photometric data Fixture height Mounting & design Glare control devices Type & color rendition of lamps Hours of operation Photometric plan illustrating all light sources that impact the subject site, including spill-over information from neighboring properties			

Item	Required Code	Proposed	Meets Code	Comments
Required Conditions (Sec. 5.7.3.A)	Height not to exceed maximum height of zoning district (or 25 ft. where adjacent to residential districts or uses			
Required Conditions (Sec. 5.7.3.B)	 Electrical service to light fixtures shall be placed underground Flashing light shall not be permitted Only necessary lighting for security purposes & limited operations shall be permitted after a site's hours of operation 			
Required Conditions (Sec.5.7.3.E)	Average light level of the surface being lit to the lowest light of the surface being lit shall not exceed 4:1			
Required Conditions (Sec. 5.7.3.F)	Use of true color rendering lamps such as metal halide is preferred over high & low pressure sodium lamps			
Min. Illumination (Sec. 5.7.3.k)	Parking areas: 0.2 min Loading & unloading areas: 0.4 min Walkways: 0.2 min Building entrances, frequent use: 1.0 min Building entrances, infrequent use: 0.2 min			
Max. Illumination adjacent to Non-Residential (Sec. 5.7.3.K)	When site abuts a non- residential district, maximum illumination at the property line shall not exceed 1 foot candle			
Cut off Angles (Sec. 5.7.3.L)	when adjacent to residential districts - All cut off angles of fixtures must be 90° - maximum illumination at the property line shall not exceed 0.5 foot candle	Does not abut residential	NA	

NOTES:

- 1. This table is a working summary chart and not intended to substitute for any Ordinance or City of Novi requirements or standards.
- 2. The section of the applicable ordinance or standard is indicated in parenthesis. Please refer to those sections in Article 3, 4 and 5 of the zoning ordinance for further details.
- 3. Please include a written response to any points requiring clarification or for any corresponding site plan modifications to the City of Novi Planning Department with future submittals.

I-1 Light Industrial District

User Note: For uses listed in bold blue, refer to Article 4, or click on use, for use-specific standards

B. PRINCIPAL PERMITTED USES

- Professional office buildings, offices and office sales and service activities
- ii. Accessory buildings, structures and uses \$4.19 customarily incident to the above permitted uses
- iii. Publicly owned and operated parks, parkways and outdoor recreational facilities
- iv. Public or private health and fitness facilities and clubs §4.34
- v. Medical offices, including laboratories and clinics

The following uses are subject to Section 4.45:

- vi. Research and development, technical training and design of pilot or experimental products
- vii. Data processing and computer centers
- viii. Warehousing and wholesale establishments §4.43
- ix. **Manufacturing** §4.43
- x. Industrial office sales, service and industrial office related uses §4.44
- xi. Trade or industrial schools
- xii. Laboratories experimental, film or testing §4.43
- xiii. Greenhouses
- xiv. Public utility buildings, telephone exchange buildings, electrical transformer stations and substations, and gas regulator stations, other than outside storage and service yards
- xv. Public or private indoor recreation facilities
- xvi. Private outdoor recreational facilities
- xvii. Pet boarding facilities §4.46
- xviii. Veterinary hospitals or clinics §4.31
- xix. Motion picture, television, radio and photographic production facilities §4.47
- xx. Other uses of a similar and no more objectionable character to the above uses
- xxi. Accessory buildings, structures and uses §4.19 customarily incident to any of the above permitted uses

C. SPECIAL LAND USES

The following uses shall be permitted where the proposed site does not abut a residentially zoned district:

- i. Metal plating, buffing, polishing and molded rubber products §4.48
- ii. Uses which serve the limited needs of an industrial district (subject to Section 4.43), as follows:
 - a. Financial institutions, unions, union halls, and industrial trade schools or industrial clinics
 - b. Industrial tool and equipment sales, service, storage and distribution
 - Eating and drinking establishments and motels §4.49
- iii. Automobile service establishment ♀ §4.50
- iv. Self-storage facilities §4.51
- v. Retail sales activities §4.52
- vi. Central dry cleaning plants or laundries §4.53
- vii. Railroad transfer, classification and storage yards §4.43
- viii. Tool, die, gauge and machine shops §4.43
- ix. Storage facilities for building materials, sand, gravel, stone, lumber, storage of contractor's equipment and supplies §4.54
- x. Municipal uses §4.43
- xi. Motion picture, television, radio and photographic production facilities §4.47
- xii. Outdoor space for parking of licensed rental motor vehicles §4.90
- xiii. Accessory buildings, structures and uses customarily incident to any of the above permitted uses







3.1.19

I-2 General Industrial District

A. INTENT

The I-2, General Industrial district is designed primarily for manufacturing, assembling and fabrication activities including large scale or specialized industrial operations, whose external physical effects will be felt to some degree by surrounding districts. The I-2 district is so structured as to permit the manufacturing, processing and compounding of semi-finished or finished products from raw materials.

User Note: For uses listed in bold blue, refer to Article 4, or click on use, for use-specific standards

PRINCIPAL PERMITTED USES

- i. Heating and electric power generating plants
- ii. Outdoor storage yards §4.55
- iii. Commercial sale of new and used heavy trucks and heavy off-road construction equipment §4.56
- iv. Any of the following production or manufacturing uses subject to Section 4.57:
 - a. Junkyards §4.58
 - b. Incineration of garbage or refuse §4.59
 - Blast furnace, steel furnace, blooming or rolling mill
 - Manufacture of corrosive acid or alkali, cement, lime, gypsum or plaster of paris
 - e. Petroleum or other inflammable liquids, production, refining or storage
 - f. Smelting of copper, iron or zinc ore
- Indoor tennis courts, roller skating rinks, and iceskating rinks §4.60
- vi. Auto engine and body repair shops
- vii. Lumber and planing mills §4.61
- viii. Motor freight terminals and trucking facilities
- ix. Ready-mix or transit mix concrete operations
- x. Other similar uses §4.42
- xi. Accessory buildings, structures and uses §4.19 customarily incident to any of the above permitted uses

The following uses are subject to the I-1 Required Conditions (Section 3.14) and Development Standards (Section 3.1.18.D), provided there shall be no necessity for a public hearing and approval as a special land use:

- xii. Professional office buildings, offices and office sales and service activities
- viii. Publicly owned and operated parks, parkways and outdoor recreational facilities
- xiv. Public or private health and fitness facilities and clubs §4.34
- xv. Medical offices, including laboratories and clinics
- xvi. Research and development, technical training and design of pilot or experimental products
- xvii. Data processing and computer centers
- xviii. Warehousing and wholesale establishments §4.43


B. PRINCIPAL PERMITTED USES (continued)

- XIX. Manufacturing §4.43
- xx. Industrial office sales, service and industrial office related uses §4.44
- xxi. Laboratories experimental, film or testing §4.43
- xxii. Greenhouses
- xxiii. Public utility buildings, telephone exchange buildings, electrical transformer stations and substations, and gas regulator stations, other than outside storage and service yards
- xxiv. Public or private indoor recreation facilities
- xxv. Private outdoor recreational facilities
- xxvi. Pet boarding facilities §4.46
- xxvii.Veterinary hospitals or clinics §4.31
- xxviii.Motion picture, television, radio and photographic production facilities §4.47
- xxix. Other uses of a similar and no more objectionable character to the above uses
- xxx. Metal plating, buffing, polishing and molded rubber products §4.48
- xxxi. Uses which serve the limited needs of an industrial district (subject to Section 4.43), as follows:
 - Banks, savings and loan associations, credit unions, union halls, and industrial trade schools or industrial clinics
 - Industrial tool and equipment sales, service, storage and distribution
 - c. Eating and drinking establishments and motels §4.49
- xxii. Automobile service establishment §4.50
- xxiii. Self-storage facilities §4.51
- xxiv. Retail sales activities §4.52
- xxv. Central dry cleaning plants or laundries §4.53
- xxvi. Railroad transfer, classification and storage yards §4.43
- xxvii.Tool, die, gauge and machine shops §4.43
- xxviii.Storage facilities for building materials, sand, gravel, stone, lumber, storage of contractor's equipment and supplies §4.54
- xxix. Municipal uses §4.43
- C. SPECIAL LAND USES
- i. Reserved











PLAN REVIEW CENTER REPORT

11/18/2016

Engineering Review

HADLEY TOWING JSP16-0033

Applicant

ANDREWS INVESTMENTS, LLC

Review Type

PRO Concept Plan

Property Characteristics

Site Location:

S. of Grand River Ave. and E. of Wixom Rd.

Site Size:

17.78 acres (Site) – 5.6 acres (PRO)

Plan Date:

11/04/16

Design Engineer:

Greentech Engineering - Wendy Ripper, P.E.

Project Summary

- Construction of a parking lot and drive with approximately 155 parking spaces and area for an additional 113 future spaces. Site access would be from an existing drive to Grand River Ave. on the parcel to the east.
- Storm water would be collected by a single storm sewer collection system and detained in an on-site basin.

Recommendation

Approval of the Concept Plan and Concept Storm Water Management Plan is recommended.

Comments:

The Concept Plan meets the general requirements of the design and construction standards as set forth in Chapter 11 of the City of Novi Codified Ordinance, the Storm Water Management Ordinance and the Engineering Design Manual with the following items to be addressed at the time of Preliminary Site Plan submittal (further engineering detail will be required at the time of the final site plan submittal):

Additional Comments (to be addressed prior to the Final Site Plan submittal):

General

- 1. Provide a note on the plans that all work shall conform to the current City of Novi standards and specifications.
- 2. Revise the plan set to reference at least one city established benchmark. An interactive map of the City's established survey benchmarks can be found under the 'Map Gallery' tab on www.cityofnovi.org.
- 3. Show all drives within 200 feet on plans.
- A right-of-way permit will be required from the City of Novi and Oakland County.
- 5. A 6-foot wide sidewalk is required along the Grand River frontage.
- 6. Soil borings shall be provided for a preliminary review of the constructability of the proposed development (roads, basin, etc.). Borings identifying soil types, and groundwater elevation should be provided at the time of Preliminary Site plan.
- 7. Provide a note stating if dewatering is anticipated or encountered during construction a dewatering plan must be submitted to the Engineering Department for review.
- 8. The City standard detail sheets are not required for the Final Site Plan submittal. They will be required with the Stamping Set submittal. They can be found on the City website (www.cityofnovi.org/DesignManual).

Storm Sewer

- 9. Provide material, size, and slope for proposed storm sewer.
- 10. Provide a four-foot deep sump and an oil/gas separator in the last storm structure prior to discharge to the storm water detention basin.

Storm Water Management Plan

- 11. The Storm Water Management Plan for this development shall be designed in accordance with the Storm Water Ordinance and Chapter 5 of the new Engineering Design Manual.
- 12. Provide storm runoff and detention volume calculations.
- 13. An adequate maintenance access route to the basin outlet structure and any other pretreatment structures shall be provided (15 feet wide, maximum slope of 1V:5H, and able to withstand the passage of heavy equipment). Verify the access route does not conflict with proposed landscaping.
- 14. Provide an access easement for maintenance over the storm water detention system and the pretreatment structure. Also, include an access easement to the detention area from the public road right-of-way.
- 15. Provide a drainage area map.
- 16. A wet detention basin with no forebay and a minimum of 3-feet of permanent water is preferred to a dry detention basin with a forebay.

- 17. Provide a soil boring in the vicinity of the storm water basin to determine soil conditions and to establish the high water elevation of the groundwater table.
- 18. A 4-foot wide safety shelf is required one-foot below the permanent water surface elevation within the basin.

Paving & Grading

- 19. Provide a proposed grading plan.
- 20. Provide cross-section for proposed grading.
- 21. Provide top of curb/walk and pavement/gutter grades to indicate height of curb adjacent to parking stalls or drive areas.
- 22. Curbing and walks adjacent to the end of 17-foot stalls shall be reduced to 4-inches high, rather than the standard 6-inch height to be provided adjacent to 19-foot stalls. Provide additional details as appropriate.

Off-Site Easements

- 23. Any off-site easements anticipated must be executed prior to final approval of the plans. If you have not done so already, drafts of the easements and a recent title search shall be submitted to the Community Development Department as soon as possible for review, and shall be approved by the Engineering Division and the City Attorney prior to executing the easements.
 - a. A cross-access easement is required with the property owner to the east.


To the extent this review letter addresses items and requirements that require the approval of or a permit from an agency or entity other than the City, this review shall not be considered an indication or statement that such approvals or permits will be issued.

Please contact Jeremy Miller at (248) 735-5694 with any questions.

cc:

Theresa Bridges, Engineering George Melistas, Engineering

Sri Komaragiri, Community Development





PLAN REVIEW CENTER REPORT

November 29, 2016

PRO Revised Concept Site Plan -Landscaping

Review Type Project Number

PRO with Concept Plan Landscape Review

16-0033

Property Characteristics

Site Location: Grand River Ave. Parcel #50-22-17-101-006

Site Zoning: I-1

Adjacent Zoning: East: I-1&I-2, South: I-2, West: I-1, North: B-3

Plan Date: November 4, 2016

Ordinance Considerations

This project was reviewed for conformance with Chapter 37: Woodland Protection, Zoning Article 5.5 Landscape Standards, the Landscape Design Manual and any other applicable provisions of the Zoning Ordinance. Items in **Bold** must be addressed and incorporated in Preliminary Site Plans. <u>Underlined</u> Items below must be addressed and incorporated as part of the Final Site Plan submittal. Please follow guidelines of the Zoning Ordinance and Landscape Design Guidelines. This review is a summary and not intended to substitute for any Ordinance. Please see the attached chart for detailed information

Recommendation

This project is **not recommended for approval**. A number of landscape requirements are not meant, most notably regarding parking lot landscaping. A separate Landscape Plan should be added to the Preliminary and Final Site Plan sets.

Deviations from ordinance

- No interior parking lot landscaping islands or trees are provided.
- · All parking bays exceed the maximum 15 spaces the longest being 44 spaces.
- Parking lot perimeter trees are not provided around entire lot (count may be achieved by conceptual plan, but as presented it is impossible to determine what tree species are provided, and whether the proposed trees are perimeter trees, interior trees or replacement trees.
- The proposed screening does not conform to the ordinance's screening material requirements.
- No berm is provided along Grand River frontage greenbelt.
- No street tree is provided along Grand River frontage.
- No detention plantings are provided.

DETAILS

EXISTING ELEMENTS

Existing Soils (Preliminary Site Plan checklist #10, #17)

Soils are listed on Sheet 2.

Existing and proposed overhead and underground utilities, including hydrants.(LDM 2.e.(4))

1. Only proposed storm lines and structures are shown.

2. Please show all utility lines and structures, underground and above-ground. If no utilities exist in area of construction, please add a note to this effect.

Existing Trees (Sec 37 Woodland Protection, Preliminary Site Plan checklist #17 and LDM 2.3 (2))

- 1. A tree survey is provided.
- 2. All trees to be removed in both phases are shown.
- 3. Please add tree fencing where required.
- 4. Please provide calculations for removed trees and woodland replacement requirements.

LANDSCAPING REQUIREMENTS

Adjacent to Public Rights-of-Way - Berm (Wall) & Buffer (Zoning Sec. 5.5.3.B.ii and iii)

- 1. No berm is provided.
- 2. This is a deviation from the landscape ordinance that can be supported because the parking lot is over 575' away from road.

Street Tree Requirements (Zoning Sec. 5.5.3.E.i.c and LDM 1.d.)

- 1. Based on the 63 feet frontage, 1 street tree is required, none are provided.
- 2. This is a deviation from the landscape ordinance that can be supported because the required clear vision zones will not provide room for required tree.

Parking Lot Landscape (Zoning Sec. 5.5.3.C.)

- 1. No interior parking lot islands or trees are provided, nor are calculations showing the required area or number of trees.
- 2. No islands break up the expanse of parking into bays of 15 spaces or fewer.
- 3. These are deviations from the landscape ordinance.

Parking Lot Perimeter Canopy Trees (Zoning Sec. 5.5.3.C.(3) Chart footnote)

- 1. Perimeter trees are provided, but calculations are not provided, and the trees are not identified as to species or requirement they are meeting.
- 2. This may or may not be a deviation from the landscape ordinance.

Parking Lot Screening (Zoning Sec 3.14, 3.15)

- 1. Dense landscaping with no berm is proposed along the north boundary and the northern section of the property to be rezoned to I-2. A berm is proposed along the southern 80 feet of the proposed I-2 section of the property. Screening landscaping is only proposed along the paved sections of the property.
- 2. Screening fence is proposed along the north property line to match the existing fencing along the eastern property line. The plan view note on Sheet 2 indicates that this fence is non-transparent.
- 3. Section 3.15 requires a 3 foot tall landscaped berm providing 80% winter and 90% summer opacity, a five foot tall decorative fence or a 5 foot tall masonry or poured concrete wall. Also, the stored material height is not to exceed that of the screening fence, wall or berm.
- 4. Please indicated the maximum height of the stored material and modify the plan if necessary to provide the required screening height. Please use a fence material that conforms to the requirements of 3.15.
- 5. The proposed screening is a deviation from the landscape ordinance.

Building Foundation Landscape (Zoning Sec 5.5.3.D.)

No buildings are proposed so no foundation landscaping is required.

Storm Basin Landscape (Zoning Sec 5.5.3.E.iv and LDM 1.d.(3)

- 1. No required landscaping is proposed around the detention basin.
- 2. This is a deviation from the landscape ordinance.

<u>Iransformer/Utility Box and Fire Hydrant Plantings (LDM 1.3 from 1-5, Zoning Sec 5.5.3.C.ii.d</u>

- 1. No utility boxes or hydrants are shown.
- 2. If utility boxes are added, they should be screened per the standard city detail.
- 3. If hydrants or other utility structures are added, trees should be at least 10 feet away from them.

OTHER REQUIREMENTS

Plant List (LDM 2.h. and t.)

- 1. No plant list is provided.
- 2. Please add identification tags to all proposed plants and include them on the plant list on the landscape plan.

Planting Notations and Details (LDM)

- 1. No required notes, tree protection or planting details are provided.
- 2. Please provide the required notes and details on the landscape plan. A City Standard Landscape Notes and Details sheet is available upon request, in AutoCAD or PDF format.

Cost estimates for Proposed Landscaping (LDM 2.t.)

Please provide on Final Site Plans.

Irrigation (LDM 1.a.(1)(e) and 2.s)

- 1. Please provide irrigation for all landscape areas.
- 2. <u>Irrigation plan is required for final site plans.</u>

Proposed topography. 2' contour minimum (LDM 2.e.(1))

Proposed elevations should be provided in plan set.

Snow Deposit (LDM.2.q.)

Will Meader

Please indicate snow deposit areas on Landscape Plan that avoid snow/plant conflicts.

Corner Clearance (Zoning Sec 5.9)

Please provide corner clearance zones on Landscape Plan at Grand River.

If the applicant has any questions concerning the above review or the process in general, please do not hesitate to contact me at 248.735.5621 or rmeader rmeader@cityofnovi.org.

District Manager of the second of the second

Rick Meader - Landscape Architect

LANDSCAPE REVIEW SUMMARY CHART

Review Date: November 29, 2016

Project Name: 16-33: HADLEY'S TOWING REZONING – REVISED CONCEPT PLAN

Plan Date: 11/4/16

Prepared by: Rick Meader, Landscape Architect E-mail: rmeader@cityofnovi.org;

Phone: (248) 735-5621

Items in **Bold** need to be addressed by the applicant before approval of the Preliminary Site Plan. <u>Underlined</u> items need to be addressed for Final Site Plan.

Item	Required	Proposed	Meets Code	Comments
Landscape Plan Requir	ements (LDM (2)			
Landscape Plan (Zoning Sec 5.5.2, LDM 2.e.)	 New commercial or residential developments Addition to existing building greater than 25% increase in overall footage or 400 SF whichever is less. 1"=20' minimum with proper North. Variations from this scale can be approved by LA Consistent with plans throughout set 	No	No	
Project Information (LDM 2.d.)	Name and Address	No	No	
Owner/Developer Contact Information (LDM 2.a.)	Name, address and telephone number of the owner and developer or association	No	No	
Landscape Architect contact information (LDM 2.b.)	Name, Address and telephone number of RLA	No	No	
Sealed by LA. (LDM 2.g.)	Requires original signature	No	No	Required for Final Site Plan
Miss Dig Note (800) 482-7171 (LDM.3.a.(8))	Show on all plan sheets	Yes	Yes	
Zoning (LDM 2.f.)	Include all adjacent zoning	Yes	No	 Site is I-1, zoning of property to east and south is not shown. Please show zoning for all adjacent properties.
Survey information (LDM 2.c.)	\$ Legal description or boundary line survey\$ Existing topography	Yes	Yes	Sheet 1

Item	Required	Proposed	Meets Code	Comments
Existing plant material Existing woodlands or wetlands (LDM 2.e.(2))	 \$ Show location type and size. Label to be saved or removed. \$ Plan shall state if none exists. 	Yes	Yes	 Existing trees shown for north half of site (in project area). A tree survey showing all trees in project area, and which are to be removed, is provided.
Soil types (LDM.2.r.)	\$ As determined by Soils survey of Oakland county\$ Show types, boundaries	Yes	Yes	Sheet 2
Existing and proposed improvements (LDM 2.e.(4))	Existing and proposed buildings, easements, parking spaces, vehicular use areas, and R.O.W	Yes	Yes	
Existing and proposed utilities (LDM 2.e.(4))	Overhead and underground utilities, including hydrants	Yes	Yes	Please show any proposed hydrants, if applicable.
Proposed grading. 2' contour minimum (LDM 2.e.(1))	Provide proposed contours at 2' interval	No	No	
Snow deposit (LDM.2.q.)	Show snow deposit areas on plan	No	No	Please add notes indicating snow deposit areas on proposed layout that won't damage landscaping.
LANDSCAPING REQUIRE	EMENTS			
Parking Area Landscap	e Requirements LDM 1.c. &	Calculations (LDM 2.0	o.)	
General requirements (LDM 1.c)	\$ Clear sight distance within parking islands\$ No evergreen trees	No	No	No parking lot islands are provided.
Name, type and number of ground cover (LDM 1.c.(5))	As proposed on planting islands	NA	No	
General (Zoning Sec 5	,			
Parking lot Islands (a, b. i)	 \$ A minimum of 300 SF to qualify \$ 6" curbs \$ Islands minimum width 10' BOC to BOC 	No	No	No parking lot islands are provided.
Curbs and Parking stall reduction (c)	Parking stall can be reduced to 17' and the curb to 4" adjacent to a sidewalk of minimum 7 ft.	Yes	Yes	

Item	Required	Proposed	Meets Code	Comments
Contiguous space limit (i)	Maximum of 15 contiguous spaces	Minimum of 36 consecutive spaces	No	 Landscape islands breaking up the long bays should be provided. Please request a landscape waiver to not provide required islands.
Plantings around Fire Hydrant (d)	No plantings with matured height greater than 12' within 10 ft. of fire hydrants	No hydrants are indicated	TBD	
Landscaped area (g)	Areas not dedicated to parking use or driveways exceeding 100 sq. ft. shall be landscaped	Dense parking lot perimeter landscaping	Yes	Please call out groundcover on landscape plan.
Clear Zones (LDM 2.3.(5))	25 ft corner clearance required. Refer to Zoning Section 5.9	Yes	Yes	 No landscaping is proposed at Grand River entrance. Please show clear vision zones on Landscape Plan.
	OS-2, OSC, OST, B-1, B-2, B-3		C-1, RC, Sp	ecial Land Use or non-
	district (Zoning Sec 5.5.3.C.	III <i>)</i>		
A = Total square footage of parking spaces not including access aisles x 10%	A = x 10% = sf	NA		
B = Total square footage of additional paved vehicular use areas (not including A) under 50,000 SF) x 5%	§ B = x 5% = sf § Paved Vehicular access area includes loading areas	NA		
C= Total square footage of additional paved vehicular use areas (not including A or B) over 50,000 SF) x 1 %	C = x 1% = sf	NA		
Category 2: For: I-1 and I-2 (Zoning Sec 5.5.3.C.iii)				
A. = Total square footage of parking spaces not including access aisles x 7%	$A = 7\% \times x \times sf = xx \cdot sf$	No	No	Please provide calculations
B = Total square footage of additional Paved vehicular use areas (not including A) under 50,000 SF) x 2%	B = 2% x xx sf = xx sf	No	No	Please provide calculations

Item	Required	Proposed	Meets Code	Comments	
C= Total square footage of additional paved vehicular use areas (not including A or B) over 50,000 SF) x 0.5%	C = 0.5% x 0 sf = 0 SF	No	No	Please provide calculations	
All Categories					
D = A+B or A+C Total square footage of landscaped islands	xx + xx = xxx SF	No	No	 Please provide calculations Please provide required islands Please label landscaping areas in SF. A ZBA variance is required to not provide end islands. A landscape waiver is required to not provide interior landscape islands. 	
E = D/75 Number of canopy trees required	xxx/75=xx Trees	No	No	 Please provide calculations Please provide required trees Please uniquely label trees to distinguish them as interior trees. A landscape waiver is required to not provide interior trees. 	
Perimeter Green space	 \$ 1 Canopy tree per 35 If; \$ xx/35=x trees \$ Sub-canopy trees can be used under overhead utility lines. 	No	No	 A large number of trees are proposed around perimeter of vehicle storage area. Please provide calculations Please uniquely label trees to distinguish them as interior trees. A landscape waiver is required to not provide interior trees. 	
Parking land banked	NA	No			
Berms, Walls and ROW	Berms, Walls and ROW Planting Requirements				
Berms					
	n maximum slope of 33%. ncouraged. Show 1ft.	No new berms are proposed			

Item	Required	Proposed	Meets Code	Comments
conflict with utilities.	ed on lot line except in structed with 6" of top soil.			
Residential Adjacent to	Non-residential (Sec 5.5.3.	A) & (LDM 1.a)		
Berm requirements (Zoning Sec 5.5.A)	Refer to Residential Adjacent to Non- residential berm requirements chart	No	TBD	 Adjacent uses/zoning not shown. Site is surrounded by I-1 and I-2 so no berm is required for this.
Planting requirements (LDM 1.a.)	LDM Novi Street Tree List	NA		
Adjacent to Public Righ	its-of-Way (Sec 5.5.B) and ((LDM 1.b)		
Berm requirements (Zoning Sec 5.5.3.A.(5))	Refer to ROW landscape screening requirements chart for corresponding requirements.	NA		 Most of the site is behind adjacent properties. There is no room for berms in Grand River frontage. Please request a landscape waiver – it will be supported by staff.
Cross-Section of Berms	(LDM 2.j)			
Slope, height and width	\$ Label contour lines\$ Maximum 33%\$ Constructed of loam\$ 6" top layer of topsoil	NA		
Type of Ground Cover		NA		
Setbacks from Utilities	Overhead utility lines and 15 ft. setback from edge of utility or 20 ft. setback from closest pole	None shown	No	 Please show any existing or proposed utility lines. Please dimension distance between new trees close to overhead lines and the line.
Walls (LDM 2.k & Zoning Sec 5.5.3.vi)				
Material, height and type of construction footing	Freestanding walls should have brick or stone exterior with masonry or concrete interior	None	TBD	Please include any proposed walls on landscape plan.
Walls greater than 3 ⅓ ft. should be designed and sealed by an Engineer		None	TBD	

ROW Landscape Scree	ning Requirements (Sec 5.5.	3.B. ii)		
Greenbelt width (2)(3) (5)	§ Parking: 25 ft. § Not adjacent to parking: 25 ft	570′	Yes	Only the entry is adjacent to the right-of- way. Vehicle storage area is 570' away from Grand River
Min. berm crest width	§ Parking: 3 ft. § Not adjacent to parking: 0 ft	None		 Most of the site is behind adjacent properties. There is no room for berms in Grand River frontage. Please request a landscape waiver – it will be supported by staff.
Minimum berm height (9)	Parking: 3 ft.Not adjacent to parking: 0 ft	None		See above
3' wall	§ (4)(7)	None		
Canopy deciduous or large evergreen trees Notes (1) (10)	§ No Parking: 1 tree per 40 lf; § 63.49/40= 1.6 trees	None	No	 There is not room for plantings in limited greenbelt area due to corner clearance zone. Please request a landscape waiver for the required tree. It will be supported by staff.
Sub-canopy deciduous trees Notes (2)(10)	§ No Parking: 1 tree per 35 lf§ 63.49/35 = 1.8 trees	None	No	See above
Canopy deciduous trees in area between sidewalk and curb (Novi Street Tree List)	§ No Parking: 1 tree per 55 lf § 63.49/55 = 1.2 trees	None	No	See above
Non-Residential Zoning Sec 5.5.3.E.iii & LDM 1.d (2) Refer to Planting in ROW, building foundation landscape, parking lot landscaping and LDM				
Interior Street to Industrial subdivision (LDM 1.d.(2))	 \$ 1 canopy deciduous or 1 large evergreen per 35 If along ROW \$ No evergreen trees closer than 20 ft. \$ 3 sub canopy trees per 40 If of total linear frontage \$ Plant massing for 25% of ROW 	NA	discaping d	
Screening of outdoor storage,	Per 3.15, A landscaped berm 3	The perimeter along the north,	TBD	Please replace the proposed fencing

loading/unloading (Zoning Sec. 3.14, 3.15, 4.55, 4.56, 5.5)	feet high, a 5 foot tall brick or poured concrete wall, or a decorative fence are required between the site and the I-2 property to the east. If the vehicles stored behind this screening are taller than the chosen screening method, the screen height must be increased to a height at least as tall as the stored material.	east and west sides of the lot are screened with dense landscaping and a 6 foot tall chain link fence with nontransparent fabric		with materials consistent with the requirements of 3.15.2 2. Please indicate the maximum height of vehicles stored on the lot. 3. Please identify the plant material being used along the lot boundaries.
Transformers/Utility boxes (LDM 1.e from 1 through 5)	 \$ A minimum of 2ft. separation between box and the plants \$ Ground cover below 4" is allowed up to pad. \$ No plant materials within 8 ft. from the doors 	No utility boxes shown		If there are any transformers or utility boxes, please provide proper screening for any transformers and city screening detail.
Building Foundation Lar	ndscape Requirements (Sec	c 5.5.3.D)		
Interior site landscaping SF	§ Equals to entire perimeter of the building x 8 with a minimum width of 4 ft. § xx If x 8ft = xx SF	None	No	No building is proposed.
Zoning Sec 5.5.3.D.ii. All items from (b) to (e)	§ If visible from public street a minimum of 60% of the exterior building perimeter should be covered in green space	None	No	See above
Detention/Retention Ba	sin Requirements (Sec. 5.5.	3.E.iv)		
Planting requirements (Sec. 5.5.3.E.iv)	 \$ Clusters shall cover 70-75% of the basin rim area \$ 10" to 14" tall grass along sides of basin \$ Refer to wetland for basin mix 	None	No	 Please provide required shrubs around detention basin. Please include proposed seed mix(es) on landscape plan.
LANDSCAPING NOTES, I	LANDSCAPING NOTES, DETAILS AND GENERAL REQUIREMENTS			
	ze City of Novi Standard No	otes		
Installation date (LDM 2.1. & Zoning Sec 5.5.5.B)	Provide intended date	No	No	Please include all required notes on Landscape Plan.


				Standard City of Novi notes and details are available upon request.
Maintenance & Statement of intent (LDM 2.m & Zoning Sec 5.5.6)	 Include statement of intent to install and guarantee all materials for 2 years. Include a minimum one cultivation in June, July and August for the 2-year warranty period. 	No	No	See above
Plant source (LDM 2.n & LDM 3.a.(2))	Shall be northern nursery grown, No.1 grade.	No	No	See above
Irrigation plan (LDM 2.s.)	A fully automatic irrigation system and a method of draining is required with Final Site Plan	No	No	Need for final site plan
Other information (LDM 2.u)	Required by Planning Commission	NA		
Establishment period (Zoning Sec 5.5.6.B)	2 yr. Guarantee	No	No	See above
Approval of substitutions. (Zoning Sec 5.5.5.E)	City must approve any substitutions in writing prior to installation.	No	No	See above
	clude all cost estimates			
Quantities and sizes		No	No	Include on Landscape Plan
Root type	Refer to LDM suggested	No	No	Include on Landscape Plan
Botanical and common names	plant list	No	No	Include on Landscape Plan
Type and amount of lawn		No	No	Include on Landscape Plan
Cost estimate (LDM 2.t)	For all new plantings, mulch and sod as listed on the plan	No	No	Please add on Final Site Plans.
Planting Details/Info (LE	OM 2.i) - Utilize City of Novi	Standard Details		
Canopy Deciduous Tree	Refer to LDM for detail drawings	Yes	Yes	 Please include all required details on Landscape Plan. Standard City of Novi notes and details are available upon request.
Evergreen Tree		No	No	See above
Shrub		No	No	See above

	T	1	1	1
Perennial/ Ground Cover		No	No	See above
Tree stakes and guys. (Wood stakes, fabric guys)		No	No	See above
Tree protection fencing	Located at Critical Root Zone (1' outside of dripline)	No	No	 Please include detail showing fence one foot outside of dripline. Show tree protection fence lines on demolition/removal plan.
Other Plant Material Re	quirements (LDIVI 3)	<u> </u>	T	4 8
General Conditions (LDM 3.a)	Plant materials shall not be planted within 4 ft. of property line	No	No	 Please locate proposed trees at least 4 ft from property line. Evergreens should allow space for tree's mature width. Please add note on plan view near property line.
Plant Materials & Existing Plant Material (LDM 3.b)	Clearly show trees to be removed and trees to be saved.	Yes	Yes	Show calculations for woodland tree removals and replacement.
Landscape tree credit (LDM3.b.(d))	Substitutions to landscape standards for preserved canopy trees outside woodlands/ wetlands should be approved by LA. Refer to Landscape tree Credit Chart in LDM	No	No	•
Plant Sizes for ROW, Woodland replacement and others (LDM 3.c)	Canopy Deciduous shall be 3" and sub-canopy deciduous shall be 2.5" caliper. Refer to section for more details	No	No	Include on Plant list
Plant size credit (LDM3.c.(2))	NA	No	No	
Prohibited Plants (LDM 3.d)	No plants on City Invasive Species List	No	TBD	
Recommended trees for planting under overhead utilities (LDM 3.e)	Label the distance from the overhead utilities	No	No	 Please show any existing or proposed utility lines. Please dimension distance between new trees close to overhead lines.

Collected or Transplanted trees (LDM 3.f)		No		
Nonliving Durable Material: Mulch (LDM 4)	 § Trees shall be mulched to 4"depth and shrubs, groundcovers to 3" depth § Specify natural color, finely shredded hardwood bark mulch. Include in cost estimate. § Refer to section for additional information 	No	No	Include this information in planting details.

NOTES:

- 1. This table is a working summary chart and not intended to substitute for any Ordinance or City of Novi requirements or standards.
- 2. The section of the applicable ordinance or standard is indicated in parenthesis. For the landscape requirements, please see the Zoning Ordinance landscape section 5.5 and the Landscape Design Manual for the appropriate items under the applicable zoning classification.
- 3. Please include a written response to any points requiring clarification or for any corresponding site plan modifications to the City of Novi Planning Department with future submittals.





November 21, 2016

Ms. Barbara McBeth City Planner Community Development Department City of Novi 45175 W. Ten Mile Road Novi, Michigan 48375

Re: Hadley's Towing Parking Lot (JSP16-0033)

Wetland Review of the Revised Concept Plan (PSP16-0173)

Dear Ms. McBeth:

Environmental Consulting & Technology, Inc. (ECT) has reviewed the Revised Concept Plan (Planned Re-zoning Overlay Conceptual Layout Plans) for the proposed Hadley's Towing Parking Lot project prepared by Greentech Engineering, Inc. dated November 4, 2016 (Plan). The Plan was reviewed for conformance with the City of Novi Wetland and Watercourse Protection Ordinance and the natural features setback provisions in the Zoning Ordinance.

The project is located south of Grand River Avenue and east of Wixom Road, Section 17. The site plan appears to propose the construction of a proposed parking lot in two (2) phases (i.e., proposed parking area and future parking area) and a proposed stormwater detention basin with forebay. The previous iteration of the plan proposed a wetland mitigation area, however the proposed overall wetland impact area has been reduced and a wetland mitigation area is no longer required based on the current Plan. The Plan appears to propose 155 parking spaces in "Phase 1" and 113 parking spaces in future "Phase 2" for a total of 268 total parking spaces. This is a decrease of 175 parking spaces from the previously submitted site plan.

As noted, the current plan proposes a parking area on the northern section of the site and an additional future parking area on the south side of the property. The site stormwater will be managed in a proposed stormwater detention basin located on the southern section of the site.

ECT recommends approval of the Revised Concept Plan for wetlands with the condition that the Applicant satisfactorily address the items noted in the "Comments" section of this letter at the time of Preliminary Site Plan submittal.

The following wetland related items are required for this project:

Item	Required/Not Required/Not Applicable
Wetland Permit (specify Non-Minor or Minor)	Required (Non-Minor)
Wetland Mitigation	Does not appear to be necessary as wetland impacts do not exceed 0.25-acre
Wetland Buffer Authorization	Required
MDEQ Permit	To be determined. It is the applicant's responsibility to contact the MDEQ in order to determine the need for a wetland use permit (for stormwater outfall to Wetland D).

2200 Commonwealth Blvd., Suite 300 Ann Arbor, MI 48105

> (734) 769-3004

FAX (734) 769-3164 Hadley's Towing Parking Lot (JSP16-0033)
Wetland Review of the Revised Concept Plan (PSP16-0173)
November 21, 2016
Page 2 of 7

Item	Required/Not Required/Not Applicable
Wetland Conservation Easement	Required

Based on our review of the Plan, Novi aerial photos, Novi GIS, the City of Novi Official Wetlands and Woodlands Maps (see Figure 1, attached) it appears as if this proposed project site contains City-regulated wetlands and woodlands. The City's wetland and woodland map shows that the overall property contains wetlands to the south. However, a review of aerial photos of the site, the proposed site plan, and previous site visits, the site contains four (4) total areas of wetland (Wetlands A, B, C, and D).

Wetlands

There appear to be several on-site wetland areas on the overall parcel. The Plan indicates an overall on-site wetland impact area of 0.13-acre (this is down from 0.59-acre on the previously submitted concept plan). The current plan proposes to fill Wetlands B and C for the construction of the proposed ("phase 1") parking area. Previously submitted plans proposed the filling of Wetland A for the purpose of the area of "future parking". The current plan does not appear to propose impacts to Wetland A or Wetland D on the south side of the site.

It appears as though all of the wetlands area considered regulated, essential wetlands by the City of Novi and any impacts to wetlands or wetland buffers would require approval and authorization from the City of Novi.

Wetland D is likely regulated by the Michigan Department of Environmental Quality (MDEQ) as well due to its size. The wetland does not appear to be contiguous to a pond, stream, drain or lake; however, the wetland may be larger than five (5) acres in overall size. Final determination of regulatory status should be made by the MDEQ however. A permit from this agency may be required for any direct impacts, or potentially for stormwater discharge from the proposed detention basin. The current Plan does not appear to propose direct impacts (i.e., fill or excavation) to Wetland D but does include the outlet of pre-treated stormwater from the proposed detention basin to Wetland D. It is the applicant's responsibility to contact the MDEQ in order to determine the need for a wetland use permit.

ECT recommends that we conduct an up-to-date wetland field verification at the time of Preliminary Site Plan submittal in order to verify existing regulated wetland boundary locations with respect to the limits of the proposed project. It should be applicant's responsibility to clearly indicate the limits of proposed disturbance in the field prior to any such site inspection as well as to ensure that the wetland delineation flagging on site is clear and up-to-date.

On-Site Wetland Evaluation

ECT visited the site on Thursday, March 27, 2014 for the purpose of a Wetland Boundary Delineation. The wetland flagging and tree identification provided on the Plan was completed by Brooks Williamson & Associates. The wetlands were marked with pink and blue survey tape flagging at the time of our inspection, however, since the last wetland delineation was completed just over three years ago, many of the wetland flags are now missing. The applicant's wetland consultant has stated that they are willing to "refresh" the on-site wetland flagging.

The overall wetland acreage is listed as 0.59 acres. Based on our site inspection, the wetland boundaries appeared to be accurately depicted on the Plan.

Wetland A is a scrub/shrub wetland located south of the proposed development area. Wetland B is an emergent wetland located in the western area of the site, adjacent to the existing CZ Trucking storage/parking area. Wetland C is an emergent wetland located central to the proposed development along the northern boundary. Wetland D is



Hadley's Towing Parking Lot (JSP16-0033)
Wetland Review of the Revised Concept Plan (PSP16-0173)
November 21, 2016
Page 3 of 7

an open water/emergent/scrub-shrub wetland located on the south side of the subject site. Approximate wetland locations (Figures 1 and 2) are attached.

Wetland Impact Review

Four (4) areas of wetland exist on this parcel. The Plan proposes to impact Wetlands B and C, totaling 0.13-acre of wetland impact. The following table summarizes the existing wetlands and the proposed wetland impacts as shown on the Plan:

Table 1. Proposed Wetland Impacts

Wetland Area	Wetland Area (acres)	City Regulated?	MDEQ Regulated?	Impact Area (acre)	Estimated Impact Volume (cubic yards)
А	0.47	Yes City Regulated /Essential	To Be Determined	None Indicated	Not Provided
В	0.11	Yes City Regulated /Essential	To Be Determined	0.11	Not Provided
С	0.02	Yes City Regulated /Essential	To Be Determined	0.02	Not Provided
D	Not Provided	Yes City Regulated /Essential	To Be Determined	None Indicated	Not Provided
TOTAL	Not Provided			0.13	Not Provided

In addition to wetland impacts, the Plan also appears to propose impacts to the 25-foot natural features setbacks of all of the on-site wetlands. The applicant shall indicate the area of all on-site wetland buffers/setbacks on the preliminary site plan as well as indicate the area of all proposed impacts to these areas (both permanent and temporary).

The Applicant shall provide wetland conservation easements as directed by the City of Novi Community Development Department for any areas of remaining wetland. A Conservation Easement shall be executed covering all remaining wetland areas on site as shown on the approved plans. This language shall be submitted to the City Attorney for review. The executed easement must be returned to the City Attorney within 60 days of the issuance of the City of Novi Wetland and Watercourse permit.

Wetland Mitigation

The MDEQ generally requires mitigation for impacts greater than one-third acre and the City usually requires mitigation for impacts greater than one-quarter acre (0.25-acre). Previously submitted plans included impacts to Wetlands A, B and C totaling 0.59-acre. However the current plan now avoids impacts to Wetland A. As such, wetland mitigation is no longer required.

Permits & Regulatory Status

All of the wetlands appear to be considered regulated, essential wetlands by the City of Novi and any impacts to wetlands or wetland buffers would require approval and authorization from the City of Novi.



Hadley's Towing Parking Lot (JSP16-0033) Wetland Review of the Revised Concept Plan (PSP16-0173) November 21, 2016 Page 4 of 7

All of the wetlands appear to be considered essential by the City as they appear to meet one or more of the essentiality criteria set forth in the City's Wetland and Watercourse Protection Ordinance (i.e., stormwater storage/flood control, wildlife habitat, etc.). This information has been noted in the *Proposed Wetland Impacts* table, above.

The project as proposed will require a City of Novi *Wetland Non-Minor Use Permit* as well as an *Authorization to Encroach the 25-Foot Natural Features Setback*. This permit and authorization are required for the proposed impacts to wetlands and regulated wetland setbacks.

Final determination of regulatory status should be made by the MDEQ. It is possible that some of the on-site wetlands (especially Wetland A and Wetland D) may be regulated by the MDEQ. Therefore, wetland fill within MDEQ-regulated wetlands would require authorization. In addition, the discharge of stormwater from the proposed stormwater basin may require an MDEQ Permit. It should be noted that the applicant's wetland consultant has provided correspondence from the MDEQ (dated July 24, 2014) that summarizes the on-site pre1application meeting that was held for this site on May 28, 2014. The following wetland-related issues were determined:

- Wetlands B and C are not regulated by the MDEQ since they are less than five (5) acres in size and not contiguous to any lake, stream, or pond;
- Previous plans showed the discharge of pretreated and detained stormwater to Wetland A. A permit is
 not required for the discharge as long as the storm sewer structure and riprap is outside of the wetland
 boundary, and the wetland is not used for detention or pretreatment;
- Wetland A and Wetland D were not part of the pre-application meeting and were not inspected.

Comments

Please consider the following comments when preparing the Preliminary Site Plan submittal:

- 1. The applicant shall indicate the area of all on-site wetland buffers/setbacks on the Plan as well as indicate the area of all proposed impacts to these areas (both permanent and temporary). The plan should include area (square feet or acres) impact quantities as well as volume impacts (i.e., cubic yards of wetland cut and/or fill).
- 2. It should be noted that it is the Applicant's responsibility to confirm the need for a Permit from the MDEQ for any proposed wetland impact and/or proposed stormwater discharge to wetland. A permit for the proposed impacts to Wetlands B and C does not appear to be required. It is not clear if the MDEQ will require a permit for the discharge of stormwater to Wetland D, as Wetlands A and D were not part of the previously held preapplication meeting for the site.
 - The Applicant should provide a copy of the MDEQ Wetland Use Permit application (or updated letter from the MDEQ stating that no permit is required for the proposed stormwater outfall to Wetland D) to the City (and our office) for review and a copy of the approved permit upon issuance (if applicable). A City of Novi Wetland Permit cannot be issued prior to receiving this information.
- 3. The Applicant shall provide wetland conservation easements as directed by the City of Novi Community Development Department for any areas of remaining wetland. A Conservation Easement shall be executed covering all remaining wetland areas on site as shown on the approved plans. This language shall be submitted to the City Attorney for review. The executed easement must be returned to the City Attorney within



Hadley's Towing Parking Lot (JSP16-0033) Wetland Review of the Revised Concept Plan (PSP16-0173) November 21, 2016 Page 5 of 7

60 days of the issuance of the City of Novi Wetland and Watercourse permit. In addition, all proposed conservation easements shall be indicated and clearly labeled on the Plan.

Recommendation

ECT recommends approval of the Revised Concept Plan for wetlands with the condition that the Applicant satisfactorily address the items noted in the "Comments" section of this letter at the time of Preliminary Site Plan submittal.

If you have any questions regarding the contents of this letter, please contact us.

Respectfully submitted,

ENVIRONMENTAL CONSULTING & TECHNOLOGY, INC.

Pete Hill, P.E.

Senior Associate Engineer

cc: Adrianna Jordan, City of Novi Temporary Planner

Sri Komaragiri, City of Novi Planner

Richelle Leskun, City of Novi Planning Assistant Rick Meader, City of Novi Landscape Architect

Kirsten Mellem, City of Novi Planner

Attachments: Figure 1 – City of Novi Regulated Wetland and Woodland Map

Figure 2 – Wetland Flagging Map



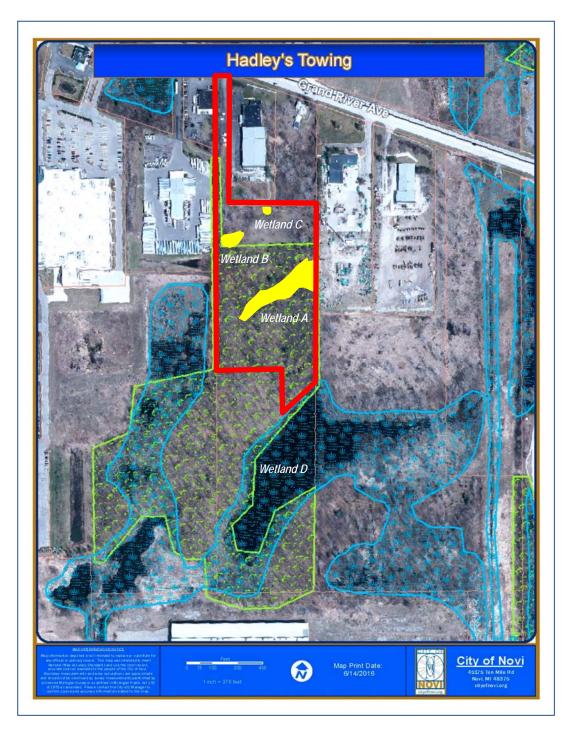


Figure 1. City of Novi Regulated Wetland & Woodland Map (approximate project area is highlighted in red). Regulated Woodland areas are shown in green and regulated Wetland areas are shown in blue).







Figure 2. Wetland Flagging Map. (Note: the 'Approximate limit of work line" indicated is not current and is not applicable to the current Plan).







November 21, 2016

Ms. Barbara McBeth
City Planner
Community Development Department
City of Novi
45175 West Ten Mile Road
Novi, MI 48375

Re: Hadley's Towing Parking Lot (JSP16-0033)

Woodland Review of the Revised Concept Plan (PSP16-0173)

Dear Ms. McBeth:

Environmental Consulting & Technology, Inc. (ECT) has reviewed the Revised Concept Plan (Planned Re-zoning Overlay Conceptual Layout Plans) for the proposed Hadley's Towing Parking Lot project prepared by Greentech Engineering, Inc. dated November 4, 2016 (Plan). The Plan was reviewed for conformance with the City of Novi Woodland Protection Ordinance Chapter 37.

The project is located south of Grand River Avenue and east of Wixom Road, Section 17. The site plan appears to propose the construction of a proposed parking lot in two (2) phases (i.e., proposed parking area and future parking area) and a proposed storm water detention basin with forebay. The previous iteration of the plan proposed a wetland mitigation area, however the proposed overall wetland impact area has been reduced and a wetland mitigation area is no longer required based on the current Plan. The Plan appears to propose 155 parking spaces in "Phase 1" and 113 parking spaces in future "Phase 2" for a total of 268 total parking spaces. This is a decrease of 175 parking spaces from the previously submitted site plan.

As noted, the current plan proposes a parking area on the northern section of the site and an additional future parking area on the south side of the property. The site stormwater will be managed in a proposed stormwater detention basin located on the southern section of the site.

ECT recommends approval of the Revised Concept Plan for woodlands with the condition that the Applicant satisfactorily address the items noted in the "Comments" section of this letter at the time of Preliminary Site Plan submittal.

The following woodland related items are required for this project:

Item	Required/Not Applicable
Woodland Permit	Required
Woodland Fence	Required
Woodland Conservation Easement	Required

2200 Commonwealth Blvd., Suite 300 Ann Arbor, MI

> (734) 769-3004

48105

FAX (734) 769-3164 What follows is a summary of our findings regarding on-site woodlands associated with the proposed project.

Hadley's Towing Parking Lot (JSP16-0033) Woodland Review of the Revised Concept Plan (PSP16-0173) November 21, 2016 Page 2 of 7

Woodlands

The site does contain areas noted as City of Novi Regulated Woodlands. The majority of the property contains Regulated Woodland (see Figure 1). The current plan includes a partial tree list and a partial list of the proposed tree removals. The plan notes that "tree locations on south portion of site not available at time of concept plan submittal". As such, the total impact to existing trees associated with the proposed detention basin and associated stormwater outfall pipe are not calculated on the Plan. The previously submitted concept plan stated that "tree survey to be performed on south portion of property at the time of preliminary site plan submittal".

ECT has reviewed the City of Novi Official Woodlands Map and completed an onsite woodland evaluation on Thursday, March 27, 2014. The entire site is approximately 18 acres, however the area of proposed development is approximately 6 acres. The surveyed trees have been marked with metal foil tree tags allowing ECT to compare the tree diameters reported on the tree list to the existing tree diameters in the field. ECT took numerous diameter-at-breast-height (d.b.h.) measurements and found that the data provided on the Plan at that time was consistent with the field measurements.

On-site woodland contains red oak (*Quercus rubra*), cottonwood (*Populus deltoides*), pignut hickory (*Carya glabra*), black cherry (*Prunus serotina*), basswood (*Tilia americana*), sugar maple (*Acer saccharum*) and several other species.

Woodland Impact Review & Required Replacements

Although not complete, the existing tree list indicates a total of 180 surveyed trees. The Plan indicates the removal of 26 trees 8-inches diameter-at-breast-height (DBH) or greater. The current Plan does not indicate the quantity of Woodland Replacement credits for these removals nor does it provide a plan for proposed Woodland Replacement trees.

It should be noted that the purpose of the City of Novi Woodland Protection Ordinance (Chapter 37) is to:

- 1. Provide for the protection, preservation, replacement, proper maintenance and use of trees and woodlands located in the city in order to minimize disturbance to them and to prevent damage from erosion and siltation, a loss of wildlife and vegetation, and/or from the destruction of the natural habitat. In this regard, it is the intent of this chapter to protect the integrity of woodland areas as a whole, in recognition that woodlands serve as part of an ecosystem, and to place priority on the preservation of woodlands, trees, similar woody vegetation, and related natural resources over development when there are no location alternatives:
- 2. Protect the woodlands, including trees and other forms of vegetation, of the city for their economic support of local property values when allowed to remain uncleared and/or unharvested and for their natural beauty, wilderness character of geological, ecological, or historical significance; and
- 3. Provide for the paramount public concern for these natural resources in the interest of health, safety and general welfare of the residents of the city.

The existing tree survey provided is not complete and as such, it is not clear how many total trees are proposed for removal within the area of stormwater detention basin construction. Complete tree removal and replacement information shall be provided on the preliminary site plan.



Hadley's Towing Parking Lot (JSP16-0033) Woodland Review of the Revised Concept Plan (PSP16-0173) November 21, 2016 Page 3 of 7

A Woodland Permit from the City of Novi would be required for proposed impacts to any trees 8-inch DBH or greater and located within an area designated as City Regulated Woodland, or any tree 36-inches DBH regardless of location on the site. Such trees shall be relocated or replaced by the permit grantee. All deciduous replacement trees shall be two and one-half (2 ½) inches caliper or greater and all coniferous replacement trees shall be six (6) feet in height (minimum). All Woodland Replacement trees shall be species that are listed on the City's Woodland Tree Replacement Chart (attached).

The applicant should clearly indicate on the Plan if existing trees are proposed for removal. The Applicant shall report the number of trees that are proposed to be removed within the following categories and indicate how many Woodland Replacement are required for each removed tree:

Replacement Tree Requirements

Removed Tree D.B.H. (In Inches)	Ratio Replacement/ Removed Tree			
8 < 11	1			
>11 < 20	2			
> 20 < 29	3			
> 30	4			

It should be noted that when a proposed tree to be removed has multiple trunks, each multi-stemmed tree's caliper inch diameter shall be totaled and then divided by 8 to determine the required number of Woodland Replacement trees. The result shall be rounded up to determine the number of replacement credits required. For example, a multi-stemmed tree with 10° , 12° and 13° trunks (10+12+13=34) divided by 8=4.25. Therefore, rounding to the next full number, five (5) replacement credits would be required.

Currently, the Plan does not include a summary of total trees proposed for removal and/or proposed Woodland Replacement trees. A Woodland Replacement Performance financial guarantee for the planting of replacement trees will be required. This financial guarantee will be based on the number of on-site woodland replacement trees (credits) being provided at a per tree value of \$400.

Based on a successful inspection of the installed on-site Woodland Replacement trees, the original Woodland Replacement Performance Guarantee shall be returned to the applicant. A Woodland Maintenance and Guarantee Bond will then be required and will be kept for a period of 2-years after the successful inspection of the tree replacement installation. This Woodland Maintenance and Guarantee Bond amount will be calculated as twenty-five percent (25%) of the value of the planted woodland replacement trees (at a per tree value of \$400).

The Applicant shall provide preservation/conservation easements as directed by the City of Novi Community Development Department for any areas of remaining woodland and woodland replacement trees. The applicant shall demonstrate that the all proposed woodland replacement trees and existing regulated woodland trees to remain will be guaranteed to be preserved as planted with a conservation easement or landscape easement to be granted to the city. This language shall be submitted to the City Attorney for review. The executed easement



Hadley's Towing Parking Lot (JSP16-0033) Woodland Review of the Revised Concept Plan (PSP16-0173) November 21, 2016 Page 4 of 7

must be returned to the City Attorney within 60 days of the issuance of the City of Novi Woodland permit. In addition, all proposed conservation easements shall be indicated and clearly labeled on the Plan.

ECT recommends that we conduct a woodland field verification at the time of Preliminary Site Plan submittal in order to verify existing regulated tree locations and confirm the proposed tree replacement quantities, etc.

Comments

Please consider the following comments when preparing the Preliminary Site Plan submittal:

- 1. The existing tree survey provided is not complete and as such, it is not clear how many total trees are proposed for removal within the area of stormwater detention basin construction. Complete tree removal and replacement information shall be provided on the preliminary site plan.
- 2. A Woodland Permit from the City of Novi would be required for proposed impacts to any trees 8-inch DBH or greater and located within an area designated as City Regulated Woodland, or any tree 36-inches DBH regardless of location on the site. Such trees shall be relocated or replaced by the permit grantee. All deciduous replacement trees shall be two and one-half (2 ½) inches caliper or greater and all coniferous replacement trees shall be six (6) feet in height (minimum). All Woodland Replacement trees shall be species that are listed on the City's Woodland Tree Replacement Chart (attached).
- 3. The location of replacement trees shall be subject to the approval of the planning commission and shall be such as to provide the optimum enhancement, preservation and protection of woodland areas. Where woodland densities permit, tree relocation or replacement shall be within the same woodland areas as the removed trees. Where tree relocation or replacement is not feasible within the woodland area, the relocation or replacement plantings may be placed elsewhere on the project property.
- 4. Replacement material should not be located 1) within 10' of built structures or the edges of utility easements and 2) over underground structures/utilities or within their associated easements. In addition, replacement trees spacing should follow the *Plant Material Spacing Relationship Chart for Landscape Purposes* found in the City of Novi *Landscape Design Manual*.
- 5. The Applicant shall provide preservation/conservation easements as directed by the City of Novi Community Development Department for any areas of remaining woodland and woodland replacement trees. The applicant shall demonstrate that the all proposed woodland replacement trees and existing regulated woodland trees to remain will be guaranteed to be preserved as planted with a conservation easement or landscape easement to be granted to the city. This language shall be submitted to the City Attorney for review. The executed easement must be returned to the City Attorney within 60 days of the issuance of the City of Novi Woodland permit. In addition, all proposed conservation easements shall be indicated and clearly labeled on the Plan.
- 6. The Applicant will be required to pay the City of Novi Tree Fund at a value of \$400/credit for any Woodland Replacement tree credits that cannot be placed on-site.



Hadley's Towing Parking Lot (JSP16-0033) Woodland Review of the Revised Concept Plan (PSP16-0173) November 21, 2016 Page 5 of 7

Recommendation

ECT recommends approval of the Revised Concept Plan for woodlands with the condition that the Applicant satisfactorily address the items noted in the "Comments" section of this letter at the time of Preliminary Site Plan submittal.

If you have any questions regarding the contents of this letter, please contact us.

Respectfully submitted,

ENVIRONMENTAL CONSULTING & TECHNOLOGY, INC.

Pete Hill, P.E.

Senior Associate Engineer

cc: Adrianna Jordan, City of Novi Temporary Planner

Sri Komaragiri, City of Novi Planner

Richelle Leskun, City of Novi Planning Assistant Rick Meader, City of Novi Landscape Architect

Kirsten Mellem, City of Novi Planner





Figure 1. City of Novi Regulated Wetland & Woodland Map (approximate project area is highlighted in red). Regulated Woodland areas are shown in green and regulated Wetland areas are shown in blue).




Hadley's Towing Parking Lot (JSP16-0033) Woodland Review of the Revised Concept Plan (PSP16-0173) November 21, 2016 Page 7 of 7

Woodland Tree Replacement Chart

(from Chapter 37 Woodlands Protection)
(All canopy trees to be 2.5" cal or larger, evergreens as listed)

Common Name	Botanical Name
Black Maple	Acer nigrum
Striped Maple	Acer pennsylvanicum
Red Maple	Acer rubrum
Sugar Maple	Acer saccharum
Mountain Maple	Acer spicatum
Ohio Buckeye	Aesculus glabra
Downy Serviceberry	Amelanchier arborea
Yellow Birch	Betula alleghaniensis
Paper Birch	Betula papyrifera
American Hornbeam	Carpinus caroliniana
Bitternut Hickory	Carya cordiformis
Pignut Hickory	Carya glabra
Shagbark Hickory	Carya ovata
Northern Hackberry	Celtis occidentalis
Eastern Redbud	Cercis canadensis
Yellowwood	Cladrastis lutea
Beech	Fagus sp.
Thornless Honeylocust	Gleditsia triacanthos inermis
Kentucky Coffeetree	Gymnocladus diocus
Walnut	Juglans sp.
Eastern Larch	Larix laricina
Sweetgum	Liquidambar styraciflua
Tuliptree	Liriodendron tulipfera
Tupelo	Nyssa sylvatica
American Hophornbeam	Ostrya virginiana
White Spruce_(1.5:1 ratio) (6' ht.)	Picea glauca
Black Spruce_(1.5:1 ratio) (6' ht.)	Picea mariana
Red Pine	Pinus resinosa
White Pine_(1.5:1 ratio) (6' ht.)	Pinus strobus
American Sycamore	Platanus occidentalis
Black Cherry	Prunus serotina
White Oak	Quercus alba
Swamp White Oak	Quercus bicolor
Scarlet Oak	Quercus coccinea
Shingle Oak	Quercus imbricaria
Burr Oak	Quercus macrocarpa
Chinkapin Oak	Quercus muehlenbergii
Red Oak	Quercus rubra
Black Oak	Quercus velutina
American Bladdernut	Staphylea trifolia
Bald Cypress	Taxodium distichum
American Basswood	Tilia americana
Hemlock (1.5:1 ratio) (6' ht.)	Tsuga canadensis







To:

Barbare McBeth, AICP City of Novi 45175 10 Mile Road Novi, Michigan 48375

CC:

Sri Komaragiri, Kirsten Mellem, George Melistas, Adrianna Jordan, Jeremy Miller, Richelle Leskun AECOM 27777 Franklin Road Southfield MI, 48034 USA aecom.com

Project name:

JSP16-0033 Hadley Towing Rezoning Revised Concept Traffic Review

From: AECOM

Date:

November 17, 2016

Memo

Subject: Hadley Towing Rezoning Revised Concept

The revised concept site plan was reviewed to the level of detail provided and AECOM **recommends approval** for the applicant to move forward with the condition that the comments provided below are adequately addressed to the satisfaction of the City.

GENERAL COMMENTS

- 1. Hadley Towing is requesting to re-zone 5.6 acres of land located directly behind the address 48661 Grand River Avenue. The two parcels are currently owned by the same entity.
- 2. Grand River Avenue is under the jurisdiction of the Road Commission for Oakland County.
- 3. The applicant is requesting a zoning change from I-1 to I-2. The purpose of re-zoning is for the possible future use of the re-zoned portion of the property as an enclosed storage yard.
- 4. The applicant may consider requesting the following variances/waivers:
 - a. City Council variance for the exclusion of a loading zone (AECOM supports)
 - City Council variance for the exclusion of barrier free parking spaces and associated signing (AECOM supports)
 - c. City Council variance for painted end islands instead of raised end islands (AECOM supports)
 - d. City Council variance for the exclusion of landscape islands every 15 spaces (AECOM supports)
 - e. City Council variance for the exclusion of bicycle parking (AECOM supports)
 - f. City Council variance for lack of a traffic impact study (AECOM supports)

TRAFFIC IMPACTS

There is not expected to be any additional trips generated by the proposed outdoor storage yard. There are no
additional uses permitted in the current zoning district. Typically, a planned rezoning overlay (PRO) requires a
rezoning traffic impact study (RTIS). AECOM supports the applicant's request to waive the impact study based on
the proposed land use.

EXTERNAL SITE ACCESS AND OPERATIONS

The following comments relate to the external interface between the proposed development and the surrounding roadway(s).

- 1. The driveway for the proposed development has been constructed as a part of a previous development. It is assumed that this driveway meets all applicable City design standards for geometry, distance, and spacing.
- 2. The applicant could consider a right turn taper for the existing driveway as it is warranted by City of Novi standards; however, because the driveway has previously been constructed it is not required.

INTERNAL SITE OPERATIONS

The following comments relate to the on-site design and traffic flow operations.

1. General traffic flow

- a. Large trucks and emergency vehicles are able to access and maneuver throughout the site.
- b. The applicant should include the location of any existing loading zones. The applicant stated that no loading is intended to take place outside of the enclosed parking area on the site. Because loading zones are required for all industrial zoning, the applicant should **request a Council variance** from the City.
- c. The applicant should include the location of any existing or proposed trash enclosures.

2. Parking facilities

- a. The applicant should provide the location of any parking spaces for the existing development to ensure that any proposed designs do not interfere with existing parking operations.
- b. The applicant has proposed 268 total parking spaces for Hadley's Towing.
- c. The applicant should include curb details including design and height in future submittals.
- d. Due to the proposed use of the site, barrier free parking would not be necessary for access and therefore, the applicant is **requesting a Council variance** for the requirement to include barrier free parking spaces and associated signing.
- e. The proposed parking area contains two end islands for the middle 72 spaces and the applicant is requesting a Council variance for those islands to be painted islands instead of raised islands per City standards. The applicant should include dimensions of the islands in a future submittal.
- f. Section 5.C.ii.i of the City's Ordinance requires that an end island be placed for every 15 parking spaces. The applicant should include those end islands or **request a Council variance** from the City.
- g. The applicant is requesting a Council variance for the absence of bicycle parking.
- h. It is understood that there will be an office within the existing building used for administrative purposes associated with the proposed parking lot. The applicant should confirm the doors which customers will use to access the office in order to confirm that sufficient parking (including barrier free) is available near the entrance.

3. Sidewalk Requirements

- a. The applicant stated in their submittal letter that "the Concept Plan shows a 5' wide walk extending west from the entrance of the site." This is not shown on the Concept Plan.
- b. The applicant should construct an 8' wide sidewalk between the western property line and the existing site driveway, to be in compliance with Section 3.11.9 of the City's Zoning Ordinance and to align with the City's Bicycle and Pedestrian Master Plan.
- 4. All on-site signing and pavement markings shall be in compliance with the Michigan Manual on Uniform Traffic Control Devices.
 - a. Proposed pavement markings should be labeled (including line width and color) in order to ensure compliance.
 - b. Any signing details should be included in a future submittal.

Should the City or applicant have questions regarding this review, they should contact AECOM for further clarification.

Memo


Sincerely,

AECOM

Sterling J. Frazier, E.I.T. Reviewer, Traffic/ITS Engineer

Matthew G. Klawon, PE

Manager, Traffic Engineering and ITS Engineering Services





November 8, 2016

TO: Barbara McBeth- City Planner Kirsten Mellem- Plan Review Center

CITY COUNCIL

Mayor Bob Gatt

Mayor Pro Tem Dave Staudt

Gwen Markham

Andrew Mutch

Wayne Wrobel

Laura Marie Casey

Brian Burke

City Manager Pete Auger

Director of Public Safety Chief of PoliceDavid E. Molloy

Director of EMS/Fire OperationsJeffery R. Johnson

Assistant Chief of Police

Erick W. Zinser

Assistant Chief of Police Jerrod S. Hart RE: Hadley Parking Lot

PSP# PSP16-0173

Project Description: Proposed parking lot of 155 spaces.

Comments:

- 1) Security gates must meet fire department standards. *IFC* 503.6
- 2) If manual gate, gate must have a Knox Lock to allow fire department access at all times.
- 3) Gate opening must meet access road width opening of twenty feet.


Recommendation: RECOMMENDED APPROVAL WITH CONDITIONS

Sincerely,

Kevin S. Pierce-Acting Fire Marshal City of Novi – Fire Dept.

cc: file

Novi Public Safety Administration 45125 W. Ten Mile Road Novi, Michigan 48375 248.348.7100 248.347.0590 fax



51111 W. Pontiac Trail Wixom, MI 48393 Office: (248) 668-0700 Fax: (248) 668-0701

December 1, 2016

Ms. Sri Ravali Komaragiri Planner City of Novi Planning Department 45175 10 Mile Road Novi, Michigan 48375

Re: Hadley's Towing Parking Lot PRO Concept Plan Submittal

Project #JSP 16-33 GreenTech Engineering, Inc. Job No. #16-206

Ms. Komaragiri and consultants,

The following is our response to the Plan Review Center Report, dated September 14, 2016, relating to the above referenced project:

Planning Review Chart: (addressing applicable comments in bold)

- Parking Setback: Setback lines will be indicated on the plans.
- <u>Note to District Standards Wetland/Watercourse Setback:</u> Setbacks will be indicated and further detailed on the plans.
- <u>Note to District Standards Parking Setback Screening:</u> Screening requirements will be met, as described in the landscape review.
- Parking, Loading and Dumpster Requirements End Islands: The applicant requests a deviation to the requirements for proposed landscape islands. Curb islands within the outdoor storage area could create extensive challenges to the driver's maneuverability of tow trucks and towed vehicles. Plantings within proposed curbed islands would most likely be difficult to maintain. As an alternative to the curbed island planting requirements, we propose to relocate an equivalent number of plantings on-site and to the north of the outdoor storage area. The applicant will also create end islands with striping in lieu of the required curb islands.
- <u>I-2 District Required Conditions Outdoor Storage</u>: A note will be added to the plans stating the storage cannot extend to a greater height than the obscure onsite screen. A berm is also being proposed to screen the adjacent property from the storage area.

- <u>Planning Commission findings for permitted uses for I-1 district:</u> The southern portion of the site contains a proposed berm and detention pond only.
- <u>Sidewalks and Pathways Off-Road Non-Motorized Facilities:</u> A sidewalk will be provided along Grand River Avenue.
- <u>Sidewalks and Pathways Pedestrian Connectivity:</u> The proposed use will not create pedestrian traffic.
- <u>Other Requirements Exterior Lighting:</u> A photometric plan will be submitted, as required, at the time of Final Site Plan submittal.
- Other Requirements General Layout and Dimension of Proposed Physical <u>Improvements:</u> Proposed private parking lot and drive dimensions and areas will be added to the plans.
- <u>Other Requirements Economic Impact Information:</u> This information will be provided.
- <u>Lighting and Photometric Plan:</u> A lighting and photometric plan will be provided at the time of Final Site Plan submittal (as required). Parking lot lighting will be primarily handled with lights around the perimeter of the parking lot and as needed on the interior of the lot, meeting site lighting requirements per future photometric plan.
- <u>Public Benefit:</u> The site provides public benefit to local residences and businesses in the following ways:
 - This location is in close proximity to I-96 and Wixom which allows a reduced distance for which towed vehicles travel along the local streets.
 - 2) This site provides a local location for which residents can retrieve their stored vehicles.
 - 3) This site will allow Hadley Towing to meet its contractual obligations for towing services with the City of Novi.
 - 4) This site provides a landscape berm and landscape screening which reduces site visibility from any future buildings on the vacant parcel to the East to the proposed parking lot.

Landscaping Review (dated 11-29-2016)

Rick Meader, City of Novi

EXISTING ELEMENTS

- Existing and proposed overhead and underground utilities, including hydrants:
 - 2. A note will be added stating no utilities exist in the area of construction.
- Existing Trees:
 - 3. Tree fencing will be shown on the plan.
 - 4. Tree replacement calculations will be shown on the plan.

LANDSCAPING REQUIREMENTS

- Adjacent to Public Right of Way Berm (Wall) & Buffer:
 - 2. The applicant requests a deviation to the requirements for proposed berm because the proposed parking lot is over 575' away from the road.
- Street Tree Requirement:

2. The applicant requests a deviation to the requirements for proposed street trees because clear vision zones will not provide room for the required trees.

• Parking Lot Landscape:

3. The applicant requests a deviation to the requirements for proposed landscape islands. Curb islands within the outdoor storage area could create extensive challenges to the driver's maneuverability of tow trucks and towed vehicles. Plantings within proposed curbed islands would most likely be difficult to maintain. As an alternative to the curbed island planting requirements, we propose to relocate an equivalent number of plantings on-site and to the north of the outdoor storage area.

• Parking Lot Perimeter Canopy Trees:

2. Tree calculations and species will be provided relative to this. Perimeter Canopy trees will be shown on the Preliminary Site Plan.

• Parking Lot Screening:

- 4. Maximum height of stored materials will be added to the plan and screening will be provided to meet this height. Fencing will conform to fence requirements.
- 5. No deviation is requested, requirements to be met regarding storage height as noted above.

• Storm Basin Landscape:

2. Proposed landscaping will be added around the detention pond, as required. No deviation is requested.

• Transformer/Utility Box and Fire Hydrant Plantings:

3. Should any of these structures be added, trees will be located a minimum of 10' away.

OTHER REQUIREMENTS

- Plant List
 - 2. Proposed plantings will be identified and listed in this manner.
- Planting Notations and Details
 - 2. Required notes and details will be added to the plans.
- Cost Estimates for Proposed Landscaping:

To be provided with Final Site Plans.

- *Irrigation:*
 - 1. Irrigation will be provided to landscape areas.
 - 2. An irrigation plan will be provided with Final Site Plans.
- Proposed Topography

Proposed elevations will be provided.

Snow Deposit

Snow deposit areas will be delineated on the Landscape Plan.

• Corner Clearance

Corner clearance zones at Grand River will be delineated on the landscape plan, as necessary.

Engineering Review: (dated 11-18-2016)

Jeremy Miller, City of Novi

• All items (1-23) will be provided at the time of Final Site Plan submittal.

Wetlands Review (dated 11-21-2016)

Pete Hill, P.E., Environmental Consulting and Technology, Inc.

- 1. Further information regarding wetland buffer/setback impacts will be provided at Preliminary Site Plan submittal.
- 2. Confirmation from the MDEQ of the necessity of a permit will be provided at the time of Preliminary Site Plan submittal.
- 3. A wetland conservation easement will be considered for the area located on the south portion of the site.

Woodlands Review (dated 11-21-2016)

Pete Hill, P.E., Environmental Consulting and Technology, Inc.

- 1. A tree survey will be provided at Preliminary Site Plan submittal.
- 2. A Woodland Permit will be obtained.
- 3. Replacement trees will be located as requested.
- 4. Replacement trees will be planted to meet these requirements.
- 5. The dedication of a tree preservation easement will be considered with future dialogue as Woodland Permitting is finalized.
- 6. Tree fund prices are noted.

Traffic Review (dated 11-17-2016)

Paula K. Johnson, P.E., AECOM

INTERNAL SITE OPERATIONS

- 1. General Traffic Flow:
 - b. A variance is requested regarding the provision of a loading zone, as required for Industrial zoning. There is no purpose for a loading zone for this land use.
 - c. No trash enclosure is proposed with this project.
- 2. Parking Facilities
 - a. Parking lot striping will be added to the plan.
 - c. Curb details will be added to the plans.
 - d. A variance is requested regarding barrier-free parking, as barrier-free parking is not necessary for the proposed project use.
 - e. A variance is requested to provide painted islands in lieu of raised curb islands in order to provide better maneuverability for trucks on site.
 - f. A council variance for landscape end islands is being requested.

- g. The proposed site use would not generate bicycle traffic and therefore a variance to eliminate the bicycle parking requirement is requested.
- h. The existing building located on the property to the north of the site is currently leased to existing tenants. Should improvements be made to this property in the future, accessibility and parking will be reviewed at that time.
- 3. Sidewalk Requirements
 - a. This item will be added to the plans.
 - b. An 8' wide walk will be added to the plans.
- 4. Pavement Markings
 - a. Proposed pavement markings will be added to the plans, if required.
 - b. Signage details will be included with future submittals.

Fire Department Review (dated 11-8-2016)

Kevin S. Pierce-Acting Fire Marshall


- 1. Proposed security gates will meet fire department standards.
- 2. If a manual gate is proposed, a Knox Lock will be provided.
- 3. A gate opening of 20 feet will be provided.

Please feel free to contact our office with any questions or concerns, regarding the Conceptual Layout Plans.

Sincerely,

Wendy Ripper. P.E.

GreenTech Engineering, Inc.



51111 W. Pontiac Trail Wixom, MI 48393 Office: (248) 668-0700 Fax: (248) 668-0701

November 9, 2016

Ms. Sri Ravali Komaragiri Planner City of Novi Planning Department 45175 10 Mile Road Novi, Michigan 48375

Re: Hadley Towing Parking Lot PRO Concept Submittal Project #JSP 16-33 Greentech Job No. #16-206

Ms. Komaragiri and consultants,

A revised Concept Plan dated 11-4-2016 was submitted to your department. General differences between this Concept Plan and the previous submittal (dated 8-11-2016) are as follows:


- The revised plan shows only two of the three city regulated wetlands to be filled.
 Total wetland fill proposed is now 0.13 acres and therefore should not require mitigation as the previous plan did.
- With the smaller parking area and detention pond, the impact on regulated woodlands is reduced. The parking lot layout has also been revised along the west property line to preserve existing trees in this area.
- The number of total proposed parking spaces is 286 (revised from 443 spaces shown on the August 11 plan. On the revised plan, 155 of these spaces are included in the first phase of the project with 113 being proposed as future parking.
- A 4' high landscaped berm has been added along the east property line.

Please feel free to contact our office with any questions or concerns, regarding the Conceptual Layout Plans.

Sincerely,

Wendy Ripper. P.E.

GreenTech Engineering, Inc.



2603 Ravineside Lane South Howell, MI 48843 Thursday, May 19, 2016

Ms. Barbara McBeth
DEPUTY COMMUNITY
DEVELOPMENT DIRECTOR
45175 West 10 Mile Road
Novi, MI 48375

Re:

17 Acres/48661 West Grand River, Novi, Michigan

Dear Ms. McBeth:

I am the duly authorized member of Andrews Investments, LLC who is the owner of the above referenced property. The purpose of this letter is to advise you that we have entered into a purchase agreement for the sale of the property to Hadley Towing, a company located in Farmington, Michigan. The parties are currently in the due diligence phase. From discussions with the City of Novi, it was determined that Hadley Towing's intended use of the property would require a rezoning of the property from I-1 to I-2. In this regard, Hadley Towing intends to use the property for vehicle storage.

With this in mind, I hereby request that a pre-application meeting be scheduled to discuss the proposed rezoning of the property from I-1 to I-2. Please note that Andrews Investments, LLC, as owner of the 17 acres, supports an application to rezone the property from I-1 to I-2 provided that the rezoning of the property will not become effective unless and until the proposed sale of the property to Hadley Towing closes. Please also note that the adjacent property has a heavy industrial use in that it is a trucking company and thus rezoning to I-2 would be consistent with that use.

Thank you very much for your consideration with respect to this matter. Please feel free to contact me at 517-899-2720 if you have any questions or comments.

Sincerely,


ANDREWS INVESTMENTS, LLC

Mary Jo Andrews, Member

(w/encls.)

cc: Robert A. Peurach, Esq.

41740 Six Mile Road, Ste. 101



WEST PARK INVESTORS, LLC

39525 13 Mile Rd., Suite 250 Novi, MI 49377 (248) 324-0400 (248) 324-0401 fax

1/17/2017

Via E-mail: bmcbeth@cityofnovi.org

Ms. Barb McBeth Novi City Planner City of Novi 45175 Ten Mile Road Novi, Michigan 48375

Re:

Hadley's Towing

JSP 16-33 with Rezoning 18.277

Dear Barb:

I will be out of town when the above referenced matter comes before City Council on Monday, January 23, 2017.

I wanted to go on record that we have been communicating closely with the petitioner over the past several weeks and they have adequately addressed our major concerns.

Therefore, we are in support of their petition conditioned upon the follow:


- 1- The Zoning Map amendment from I-1 (Light Industrial) to I-2 (General Industrial) is limited for 5.6-acre of a 17.76-acre property as indicated in the concept plan. There will be no further requests for expanding the proposed 5.6-acre rezoning area as shown on the concept plan.
- 2- The proposed berm and evergreen trees providing additional screening at the northwest corner of our property shall be protected in a permanent landscape easement. Exact boundaries will be determined at the time of Final site plan. The berm and evergreen trees shall be completed prior to the use of the Phase 1 Parking Lot Expansion.

Sincerely,

West Park Investors, LLC

Gary Steven Jonna

Manager



17	MR. ANTHONY: Yes.	
18	MS. MELLEM: Chair Pehrson?	
19	CHAIRPERSON PEHRSON: Yes.	
20	MS. MELLEM: Member Zuchlewski?	
21	MR. ZUCHLEWSKI: Yes.	
22	MS. MELLEM: Member Baratta?	
23	MR. BARATTA: Yes.	
		18
1	MS. MELLEM: Member Lynch?	
2	MR. LYNCH: Yes.	
3	MS. MELLEM: Motion carries.	
4	CHAIRPERSON PEHRSON: Thank you.	
5	Next item is Hadley's Towing JSP16-33 with	
6	rezoning 18-715. It's a public hearing at	
7	the request of Hadley's Towing for the	
8	Planning Commission's recommendation to City	
9	Council for rezoning of 5.6 acres of the 17.7	
10	acre property in Section 17 on the south side	
11	of Grand River between Wixom and Beck Road	
12	from I1 light industrial to I2 general	
13	industrial with planned rezoned overlay PRO.	
14	The subject property is approximately 17.7	
15	acres and the applicant is proposing to	
16	rezone approximately 5.6 acres of the	
17	northerly portion of the property to	
18	accommodate vehicle towing business and	
19	storage yard. The rezoned area is proposed	
20	to be used as enclosed storage yard for	
21	public towed vehicles.	
22	Sri.	
23	MR. KOMARAGIRI: Thank you. The Page 14	

1	subject property is located in Section 17,	
2	south of Grand River Avenue and east of Wixom	
3	Road. It is currently zoned I1 light	
4	industrial. The applicant is requesting a	
5	zoning map amendment for 5.6 acres in the	
6	northerly portion of 17.76 acre property from	
7	I1 light industrial to I2, general	
8	i ndustri al .	
9	As you can see from the map in	
10	front of you, the proposed southerly limits	
11	of the split rezoning boundary aligns with	
12	the edges and southerly boundary line which	
13	is currently zoned 12.	
14	The future land use map	
15	indicates the property as office research	
16	development and technology. The property to	
17	the south as suburban low rise. The property	
18	to the west and across Grand River as	
19	community commercial, and the one to the east	
20	office research development and technology.	
21	The current proposal is not	
22	supported by the 2010 future land use map or	
23	the current 2016 draft for the land use	
		20
1	undata	
1	update.	
2	However, the planned rezoning	
3	overlay option creates a floating district,	
4	with the proposed conceptual plan attached to	
5	the rezoning of the parcel. With the	

6	56697 amend.txt proposal PRO option, rezoning to I2 would not
7	create anymore high intensity uses than we
8	would typically expect with I2 or the current
9	zoni ng 11.
10	The rezoning reverts to
11	underlying I1 when the use changes, if and
12	when the use changes.
13	In 2013 the staff received an
14	application for combining the subject parcel
15	with the parcel on north for the trailer
16	truck parking from the CZ cartage with a
17	similar site plan. The Planning Commission
18	approved the plan, but the council variance
19	for absence of pavement and curbing was
20	denied. The plan didn't move forward.
21	The current plan is proposing a
22	parking lot with curb and asphalt to be used
23	as outside storage to park towed vehicles.
1	The majority of the site is
2	covered by regulated wetlands and woodlands,

3

4 5

6

7

8

9

10

11 12 21

ands, most of which the applicant will not be impacting with the current development plan for the northern portion of the site only. Four areas of wetland exist on the parcel. The plan proposed .59 acre of wetland impact with .59 acres of proposed mitigation. Thi s is a replacement ratio of one to one. Mitigation for impacts to the emergent

wetlands shall be mitigated for a duration of

1.5 to one within the City of Novi, which the

Page 16

56697 amend. txt applicant agreed to provide in the next submittal. The existing tree survey provided is not complete, and as such, it is not clear of how many trees are proposed for removal within the proposed wetland mitigation area and the proposed stormwater retention area. The current concept plan also does not provide enough detail with regard to the require woodland replacements. of woodland area on the property would

happen with any development under current zoning.

present an esthetic change, but that would

The applicant indicated that as part of their current agreement with the City of Novi, the tow yard has to be within the city limits. The subject property fits their needs. The applicant is proposing to connect to the property on the north to use the building for their operational uses.

The applicant states the rezoning request is necessary to possible use of the rezoned portion of the property as an enclosed outdoor storage yard. The applicant is proposing to develop the property in two phases. The first phase includes construction of 155 parking spaces, which is highlighted in gray, to store vehicles, and the future phase would include 288 spaces all in the northerly portion. The timeline for

20	56697 amend.txt the second phase is not indicated at this	
21	point.	
22	The site plan proposes wetland	
23	mitigation and stormwater detention on the	
		23
1	southerly portion, which is to remain as I1.	
2	An outdoor storage yard is	
3	typically considered a parking lot, verify	
4	for conformance with the zoning code.	
5	However, the use of the subject lot is not a	
6	typical parking lot. This resulted in	
7	multiple deviations for parking lot	
8	landscaping and traffic requirements such as	
9	end islands. The applicant is requesting	
10	those deviations as they would create	
11	extensive challenges to the driver's	
12	maneuverability of tow trucks and towed	
13	vehicle. The applicant is also requesting a	
14	deviation for not requiring a traffic impact	
15	study, as the proposed use would not generate	
16	additional traffic, which the staff supports.	
17	Outdoor storage yard requires	
18	adequate screening on all sides from	
19	surrounding properties, while an attempt is	
20	made to screen with a black chain link fence	
21	and some indicative landscaping, staff is	
22	unable to determine whether this is adequate,	
23	as more detail about the proposed landscaping	
		24
1	is not provided.	

2 Development under the current Page 18

I1 zoning would result into construction of light industrial facility or office up to 67,000 square feet that would result in higher trip generation rates to and from the site onto Grand River Avenue. A similar project in I1 exceeded the maximum city threshold and required traffic study. In comparison the current use of outdoor storage yard is considerably less intense. The probability of an office use is less for the subject property considering the insignificant visibility to the site, due to its flat shape.

For PRO applications, City
Council must determine that the proposed
rezoning would be in public interest, and the
public benefits of the proposed PRO rezoning
would clearly outweigh the detriments. The
benefits offered by the applicant in his
response letter do not meet the minimum
requirements. The applicant mentioned that

우

the proposed use will provide the following benefits. The location is in close proximity to I-96 and Wixom, which allows a reduced distance for which towed vehicles along local streets. The site provides a local location for which residents can retrieve their stored vehicles. The site will allow Hadley Towing to meet its contractual obligations for towing services with the City of Novi. All

Page 19

10	reviews are in general agreements with the
11	concept, but believe required additional
12	information to determine the viability of the
13	proposed rezoning request from light
14	industrial to heavy industrial.
15	Planning in particular requests
16	the applicant to revisit the public benefits
17	that are being offered and to improve
18	screening from adjacent properties.
19	Woodlands and wetlands review
20	recommend approval and they also recommend
21	considering alternate layouts for parking
22	lots to minimize impacts for the regulated
23	woodlands and wetlands. Our wetland
1	consultant Matt Carmer is here if you have
2	any questions in that regard.
3	The applicant has indicated in
4	his response letter to work with the staff to
5	provide more information with the next
6	submittal.
7	The Planning Commission is
8	asked tonight to hold the public hearing and
9	receive public comments.
10	If the Commission agrees with
11	the staff, that additional information is
12	needed, the Commission can choose to postpone
13	the recommendation to council for a later
14	meeting.
15	The applicant, Kipp LeMarbe is
16	here with his engineer, Dan LeClair, to Page 20

우

17	answer any question you may have and start
18	will be glad to answer any questions you have
19	for us.
20	CHAI RPERSON PEHRSON: Thank you.
21	Is the applicant here and wish
22	to address the Planning Commission at this
23	time?
1	MR. LECLAIR: Good evening,
2	Mr. chairman. dan LeClair from Green Tech
3	Engineering. I'm here tonight with Kipp
4	Hadley from Hadley Towing, he is the
5	appl i cant.
6	Just wanted to confirm a couple
7	of things. Sri had done a very good job of
8	explaining our project. A couple of things I
9	just wanted to make mention. What we are
10	doing is we are requesting a rezoning for the
11	northerly portion of the property. The
12	southerly portion of our rezoning would be
13	aligned, it's consistent in I2 with the
14	properties to the east. So that would be
15	kind of a consistent line all the way across
16	the rear of the properties.
17	The rear portion of our
18	property, we are intending at this point to
19	leave that within the I1 zoning as it's
20	currently zoned. Our intention is not to do
21	anything back there other than possibly
22	mitigating wetlands.
23	The plan you have before you is Page 21

1	a conceptual plan in nature. It's required	
2	as part of the PRO. Obviously would be much	
3	more detail that would come along as part of	
4	the preliminary site plan submittal package	
5	that would come following the rezoning	
6	porti on.	
7	With that in mind, we do have a	
8	couple things that we do want to clarify and	
9	respond back to the planning department with	
10	some further responses, information with the	
11	request.	
12	So what we would like to do is	
13	we would like get through the public hearing,	
14	take any comments from the public and	
15	definitely want to hear comments from you	
16	folks and answer sany questions with respect	
17	to the site, that we are aware of at this	
18	time, with Mr. Hadley and his operations, we	
19	would like to request a postponement	
20	following the public hearing. With that we	
21	can answer any questions.	
22	CHAI RPERSON PEHRSON: Thank you,	
23	Mr. LeClair.	
		29
1	This is a public hearing. If	
2	there is anyone in the audience who wishes to	
3	address the Planning Commission at this time,	
4	please step forward.	
5	MR. JONNA: Good evening. My	

Page 22

6	56697 amend.txt name is Gary Jonna, president of	
7	(unintelligible) Real Estate, 39525 Thirteen	
8	Mile Road, Novi, Michigan.	
9	As you may or may not know, we	
, 10	are I represent Westpark Investors, LLC,	
11	which is the property that is to the east of	
12	this property.	
13	And I did have an opportunity	
14	to meet with Mr. Hadley earlier. You know, I	
15	do have a number of concerns and he	
16	graciously agreed to take you know, I	
17	guess, postpone this and give us time to have	
18		
	further discus about, you know, some of the	
19	issues that, you know, that I have concerns	
20	about.	
21	So I appreciate their	
22	cooperation, and during that postponement	
23	period we look forward to getting together	
		30
1	with them and discussing our concerns	
2	relative to the adjacent property.	
3	CHAIRPERSON PEHRSON: Thank you,	
4	sir. Anyone else in the audience?	
5	(No audible responses.)	
6	CHAIRPERSON PEHRSON: Seeing	
7	none, any written correspondence?	
8	MR. LYNCH: Yes, we do have one.	
9	It's from Dan Valentine, 48755 Grand River,	
10	Novi, he supports the proposal.	
11	CHAI RPERSON PEHRSON: Thank you.	
12	With that, we will close the public hearing	

Page 23

0	
¥	

40	56697 amend. txt
13	or public portion, public comment, turn it
14	over to the Planning Commission for their
15	consideration. Member Anthony.
16	MR. ANTHONY: Rick, couple of
17	things that I looked at. So the part of the
18	conceptual plan that they have submitted,
19	shows at least on their graphic, trees that
20	line the perimeter of the parking lot itself.
21	Can you expand a bit on the deficiencies on
22	the landscaping that's proposed or of the
23	information you have so far.
1	MR. MEADER: Sure. My main
2	concern is just the lack of the interior
3	island, which I understand is because of the
4	operations, but that's my main objection to
5	the plan.
6	We don't have any section in
7	the ordinance that allows for that, that
8	would have been a variance, because just like
9	we did with another project, if there is no
10	interior islands there is no section of
11	the landscaping code that allows that.
12	MR. ANTHONY: In the parking lot,
13	with the interior islands, that would require
14	a waiver in order to remove that requirement,
15	is that correct?
16	MR. MEADER: It's my
17	understanding that should be a variance. In
18	this case, it would be a landscaping waiver,
19	my understanding.

20	56697 amend.txt MS. MCBETH: Through the Chair,	
21	because it's a planned rezoning overlay, it's	
22	a deviation from the ordinance standards that	
23	would be included as part of the PRO	
		32
1	agreement.	
2	MR. ANTHONY: So any development	
3	to the east side, which we are just hearing,	
4	parking lot, they would be required to have	
5	those islands, or is that too premature to	
6	even ask?	
7	MR. MEADER: Any parking lot	
8	would be required to have the islands.	
9	MR. ANTHONY: So that would be	
10	consistent then from one to the next, which	
11	is one thing that we are looking for, good.	
12	The next question I have, it	
13	talked about wetlands and wetlands	
14	modification. I know that the diagram	
15	underneath that showed that there was a	
16	section of wetland material that would need	
17	to be area that would need to be	
18	mitigated, what was the modification that	
19	MR. MEADER: I'm going to let	
20	Matt Carmer take that one, our expert.	
21	MR. CARMER: Matt Carmer with	
22	ETC, the city's woodland consultant. Could	
23	you restate the question.	
		33
4	MD ANTHONY WILL	
1	MR. ANTHONY: Within our notes,	

there is a recommendation for modification to Page 25 $\,$

3	avoid wetland impacts, yet when I look at the
4	schematic for the or that's proposed for
5	the parking lot, there is an area of wetland
6	that would be removed. But then the next
7	part talks about the need for wetland
8	mi ti gati on.
9	So I was curious on what the
10	modification is that we would be looking for,
11	and one, is the reference of mitigation in
12	refence to the area of wetland that would be
13	underneath the parking lot?
14	MR. CARMER: So the impact area
15	at 0.59, there is two small wetlands. Two
16	small wetlands up near the parking lot that
17	honestly we are not too concerned about,
18	pretty low quality emergent wetlands.
19	MR. ANTHONY: As these wetlands
20	are defined by the city or defined by the
21	state and city, you know, the city has
22	structure deficits on wetlands, than the
23	state.
	34
1	MR. CARMER: A, B and C, are, I
2	assume, city owned. We haven't heard
3	anything from the DEQ as to what they might
4	want to take jurisdiction on. But standard
5	procedure, wetland D would be state regulated
6	and city. A, B and C would be most likely
9	and of ty. A, B and b would be most likely

MR. ANTHONY: So it's up in C, Page 26

just city, but -- until we hear from them, I

wouldn't completely make that assumption.

7

8

10	where you can see in C in the lower left-hand	
11	corner, that white area, that correlates with	
12	an area in this plan, showing wetland area	
13	that would be filled?	
14	MR. CARMER: Correct.	
15	MR. ANTHONY: So what would the	
16	mitigation would there be mitigation	
17	required for filling that, if so, what would	
18	it be?	
19	MR. CARMER: Yes. So currently,	
20	their plan is basically to take out or fill	
21	and put parking lot on top of all of wetland	
22	A, B and C. And the mitigation for that is	
23	proposed down adjacent to wetland D. Our	
		35
1	concern that we mentioned in the letter	
2	especially is that the area down near where	
3	wetland D is regulated woodland. It's a	
4	pretty decent woodland, it's a nice	
5	composition. It's sandy soils, and it	
6	doesn't seem to be an appropriate place to	
7	mitigate in general. Usually we wouldn't	
8	encourage an applicant to go cut down	
9	regulating trees in order to mitigate	
10	wetlands in that spot.	
11	So I think our two ways we are	
12	hoping to work with the applicant on this, if	
13	they could lower their impact in wetland A,	
14	to get it beneath the quarter acre threshold,	
15	then no mitigation is required. And then we	

don't have to go back by wetland D, cut down $$\operatorname{\textsc{Page}}$$ 27

17	all the trees, grade it, kind of impact that
18	area as well.
19	MR. ANTHONY: It would seem some,
20	I guess, in theory, we wouldn't be gaining
21	any benefit to our natural preservation, if
22	we're losing woodland to replace wetland.
23	MR. CARMER: I agree, yes. I
1	mean, an alternative would be to potentially
2	find another site nearby within the city that
3	they could do the mitigation on that didn't
4	require removing trees and disturbing a
5	regulated woodland. I know those spots are
6	becoming harder to find in the city, but
7	there may be other locations that would be
8	more appropriate to build the wetland
9	mitigation. So it's either reduce the impact
10	to the level, where the mitigation becomes
11	smaller and it's not as big of a issue, or
12	find another site, it would be my guess,
13	because 0.59, you're approaching an acre of
14	wetland mitigation in them. In the steep
15	areas with sandy soils like that, you're
16	going to mitigate you're going to have
17	excavate a significant amount of material,
18	and that creates slopes. So they will have
19	much more than one acre impacted down by
20	wetland D if you build a mitigation area
21	there.
22	MR. ANTHONY: So we have talked
23	that this will be postponed anyway, and so Page 28

1	perhaps, I don't know if we can add at some	
2	point in our postponement that we work in	
3	there at least the user work with the city	
4	to consider that wetland mitigation because	
5	losing a protected woodland to mitigate a	
6	smaller poor quality wetland may not improve	
7	our overall environmental condition of our	
8	ci ty.	
9	I hate to lose a protected	
10	woodland. Those are as valuable as the	
11	wetlands. I think we are giving up one area	
12	that may be of quality for an area that is of	
13	lower quality, from an environmental view.	
14	So when we do get to that point of	
15	postponement, if there these are being	
16	added to the record right now, so they would	
17	be considered. Anything else?	
18	MR. CARMER: One other item that	
19	I might mention is that there are	
20	conservation easements on the east and west	
21	side currently, on adjoining parcels. At	
22	least the southern half of the property, it	
23	sounds like the applicant is planning to put	
		38
1	an easement or to not disturb that area, but	
2	it is providing a nice corridor across a	
3	number of properties, all the way from	
Δ	Providence Hospital over to Sam's Club right	

Page 29

now. So the south end of that site is

6

7 and wildlife both. That would be part of the reason we're hoping not to go in there and do 8 9 a lot of disturbance. So I eaving the 10 MR. ANTHONY: 11 current woodland preserves that corridor? 12 MR. CARMER: Correct. 13 CHAIRPERSON PEHRSON: Thank you. Member Zuchlewski. 14 15 MR. ZUCHLEWSKI: Yes, I have a Is it possible, I guess I'm just 16 question. throwing this out there, as kind of a brain 17 light comes on. Is it possible to take in 18 19 the new parking that's going in there to make it a forest type of parking lot so we don't 20 21 get -- we get absorption of the water into 22 the local area rather than sending it all 23 down to the wetland area? I mean, it's going 39 to get there eventually, but it would take 1 longer. Would that be a possibility that 2 would help out what we are talking about? 3 MR. CARMER: I think that's a 4 5 great idea. One thing, where you see where the parking lot is going to end on the 7 figures, currently, it looks like there is --8 there might have been a revision since the 9 last plan I reviewed a number of days ago. 10 But a detention basin going in 11 south of the parking lot, and so I'm not an engineer, but I imagine their detention basin 12

Page 30

56697 amend. txt

provided a number of functions for wetland

13	56697 amend.txt could be resized or made smaller if you had	
14	less if you had porous pavement and there	
15	might be some alternatives that can work in	
16	there and help minimize the size of the	
17	detention basin, therefore, less area needs	
18	to be impacted, less trees need to come down,	
19	overall less impact.	
20	MR. ZUCHLEWSKI: Thank you.	
21	CHAIRPERSON PEHRSON: Member	
22	Baratta.	
23	MR. BARATTA: To the staff, is	
		40
4		
1	there any ordinance against that pervious	
2	payment or that asphalt? I have used that in	
3	Maryland. I just don't know if we have that	
4	ordi nance here.	
5	MR. MILLER: The ordinance does	
6	not mention it. It hasn't been updated to	
7	take that into account. We have approved	
8	that in the past. We do allow it for in	
9	parking areas, but not the drive aisles.	
10	It's for stormwater detention. It's treated	
11	the same as turf lawn. So it would greatly	
12	reduce the size of the pond required.	
13	MR. BARATTA: To the petitioner,	
14	just one question. You have heard Member	
15	Anthony's comments regarding the wetland and	
16	the woodland mitigation issues. Would you be	
17	opposed to reducing that area? It looks like	
18	it's right in your kind of in your	
19	driveway, for less than the quarter acres	

Page 31

20	that we were discussing?	
21	MR. LECLAIR: As part of our	
22	revisions that we are planning on doing, we	
23	are going to be looking at alternatives for	
		41
1	stormwater management. Being in Michigan and	
2	being an engineer, one of the things that	
3	really scares me is porous pavement because	
4	of the maintenance over time, especialy with	
5	a use like this when they may be bringing in	
6	vehicles of many different sizes and weights.	
7	So those are some of the things that we have	
8	to take into consideration.	
9	But at this point in time,	
10	we're early enough on in the process that	
11	once we get out and make a determination of	
12	where all the regulated trees are, get a	
13	better feel for the back portion of the	
14	property that we are probably going to look	
15	at other alternatives, rain gardens, bio	
16	swales, infiltration to look at the soils.	
17	We are going to look at other alternatives.	
18	I have done projects where we	
19	have actually done in sandy soils where we	
20	have done infiltration underneath the parking	
21	lot, so we have a normal parking lot, the	
22	water goes in the drainage structures and	
23	goes into the ground under that. So we will	
		42
1	be looking at other alternatives, yes.	

우

2 MR. BARATTA: I think one of the Page 32

3	pushbacks you're going to be looking at, with
4	the feedback today, would be in lieu of
5	developing a detention pond, a regulated
6	woodland area, that woodland area, I think
7	that kind of destroys the natural water
8	course that you have there, so whatever we
9	can do to help mitigate that, preserve that
10	wetland feature, in any way it is proposed
11	for getting a pond, that would give you a
12	benefit.
13	MR. LECLAIR: One other thing
14	that should be noted, I did not go back and
15	look at the historical the aerial
16	photographs of this area, but on the property
17	immediately to the east of us, obviously,
18	that's an existing storage yard for their
19	equipment, that wetland C, actually comes to
20	an abrupt halt right there.
21	So I suspect at one time that
22	wetland may have extended off to the east,
23	but it's kind of chocked off right now, so
	4
1	you know, I'm interested to get a little bit
2	farther into this property and see exactly
3	what was going on with that and, you know,
4	where that where that wetland should be.
5	But we are very cognizant of the woodlands,
6	and we are going to do everything we can to
7	try to preserve them.
8	MR. BARATTA: Thank you.
9	CHAIRPERSON PEHRSON: I think Page 33

10	just maybe before Mr. Lynch would consider a	
11	motion, I think there's also the comments	
12	that were made about the additional PRO	
13	information, as far as the public benefits	
14	that still need to be fetted out.	
15	The screening in total for the	
16	storage yard, so as you take into account	
17	what you're planning on, I think what we	
18	would like to see come back is a lot less of	
19	these deviations and changes for	
20	recommendations to the plan itself, so what	
21	you can do whatever you can do to address	
22	those issues in the comment section of the	
23	plan itself would help us as well. So I	
		44
1	appreciate that. And thank you for talking	
2	to go Mr. Jonna and taking another look at	
3	this.	
4	I would support a postponement	
5	at this time. Member Lynch.	
6	MR. LYNCH: With that, in the	
7	matter of Hadley's Towing, JSP16-33, zoning	
8	amendment 18.715, motion to postpone, making	
9	recommendation of the proposed PRO and	
10	concept plan to allow the applicant time to	
11	address concerns and consider making further	
12	modifications to the concept plan, this	
13	recommendation is made because additional	

discussion is needed regarding the offer to

public benefits and conditions of approval

and other issues listed in the staff and $$\operatorname{\textsc{Page}}$$ 34

14 15

17	consultant review letters and further
18	information is needed to quantify and engage
19	potential woodland and wetland impacts and
20	presentation of alternative plans to reduce
21	impacts.
22	MR. BARATTA: Second.
23	CHAIRPERSON PEHRSON: Motion by
	45
1	Member Lynch, second by Member Baratta. Any
2	other comments?
3	(No audi bl e responses.)
4	CHAIRPERSON PEHRSON: Sri, can
5	you call the roll, please.
6	MR. KOMARAGIRI: Member Anthony?
7	MR. ANTHONY: Yes.
8	MR. KOMARAGIRI: Member Baratta?
9	MR. BARATTA: Yes.
10	MR. KOMARAGIRI: Member Lynch?
11	MR. LYNCH: Yes.
12	MR. KOMARAGIRI: Chair Pehrson?
13	CHAIRPERSON PEHRSON: Yes.
14	MR. KOMARAGIRI: Member
15	Zuchl ewski?
16	MR. ZUCHLEWSKI: Yes.
17	MR. KOMARAGIRI: Motion passes
18	five to zero.
19	CHAIRPERSON PEHRSON: Thank you.
20	Appreciate it.
21	Next on the agenda is Beacon
22	Hill, JSP15-08, it's a public hearing at the
23	request of Ivanhoe Companies for the Planning Page 35