

WALKABLE NOVI COMMITTEE
January 16, 2014 at 6:00 p.m.
Novi Civic Center
Activities Room
45175 W. Ten Mile, Novi, MI 48375
(248) 347-0475

Members: Dave Baratta, Doug Bauss, Robert Giacopetti, Gwen Markham,

Andrew Mutch, Charles Staab, Harry Torimoto and Ted Zuchlewski

Staff Support: Barbara McBeth, Deputy Director Community Development

Sara Roediger, Planner

Jason Mangum, Director, Parks, Recreation and Cultural Services

Brian Coburn, Engineering Manager

1) Roll Call

2) Approval of Agenda

3) Audience Participation

4) Matters for Discussion

Item 1

Engineering Update

Item 2


Parks and Recreation Update

Item 3

Bicycle Friendly Community Application

- 5) Communications
- 6) Staff Report
- 7) Adjourn

Future Meetings: March 20, May 15, July 17



ACTIVE NON-MOTORIZED PROJECT PORTFOLIO FOR ENGINEERING DIVISION

	FY13-14			FY14-15		
Punicut Description	01	02	02	04	01	03
Project Description	Q1	Q2	Q3	Q4	Q1	Q2
FY12-13 PROJECTS						
Providence Pathway	DESIGN	DESIGN	DESIGN	ROW	CONSTRUCT	CONSTRUCT
ADA Compliance Plan for City sites	DESIGN	DESIGN	DESIGN	DESIGN		
FY13-14 PROJECTS						
Metro Connector (MDOT LAP)	DESIGN	DESIGN	BID	CONSTRUCT	CONSTRUCT	CONSTRUCT
Meadowbrook Pathway (Bridge St to Grand River)	DESIGN	DESIGN	ROW	CONSTRUCT	CONSTRUCT	CONSTRUCT
13 Mile at Holmes Sidewalk	DESIGN	DESIGN	ROW	CONSTRUCT	CONSTRUCT	CONSTRUCT
2014 ADA Compliance Program	DESIGN	DESIGN	DESIGN	CONSTRUCT	CONSTRUCT	CONSTRUCT
Haggerty Road at Nine Mile Improvements (Bid w/signals)			RE-BID	CONSTRUCT	CONSTRUCT	CONSTRUCT
Segment NC1- East Lake to Hickory Woods	DESIGN	DESIGN	DESIGN	ROW	CONSTRUCT	CONSTRUCT
Greenway Development (ITC Corridor) Phase 1A (Design Only)	DESIGN	DESIGN	DESIGN	DESIGN		
Beck Road at Cheltenham mid-block crossing		DESIGN	DESIGN	BID	CONSTRUCT	CONSTRUCT
Current schedule as of 1/8/2014						

MEMORANDUM



TO: ROB HAYES, P.E.; DIRECTOR OF PUBLIC SERVICES/CITY ENGINEER

FROM: BRIAN COBURN, P.E.; ENGINEERING MANAGER

SUBJECT: ITC CORRIDOR REGIONAL TRAIL UPDATE

DATE: OCTOBER 29, 2013

10/29/2013

To: Mayor and City Council members

FYI. Clay

This memo provides an update on the construction of the north-south regional pathway on the west side of the City of Novi. The 2011 Non-Motorized Master Plan identified a north-south regional trail connection between Maybury State Park to the south and Lakeshore Park/Walled Lake to the north and referred to it as the ITC Corridor Regional Trail. The attached map shows the currently planned sections of this regional pathway along with the updated status for each segment. Significant progress has been made on some segments since construction status was last updated in early August.

The first section of the pathway north and east from 11 Mile Road through the ITC corridor and across the Medilodge property (Phase 3A – Medilodge Connector, as shown on the map) was constructed this summer using private funds as part of the development agreement for Medilodge. This section of pathway is substantially complete and ready for use. The mid-block crossing of Eight Mile Road at ITC Community Sports Park (shown on the map as the Maybury State Park Connector) was constructed this summer by the Road Commission for Oakland County as part of the Eight Mile Road Rehabilitation project and is also ready for use.

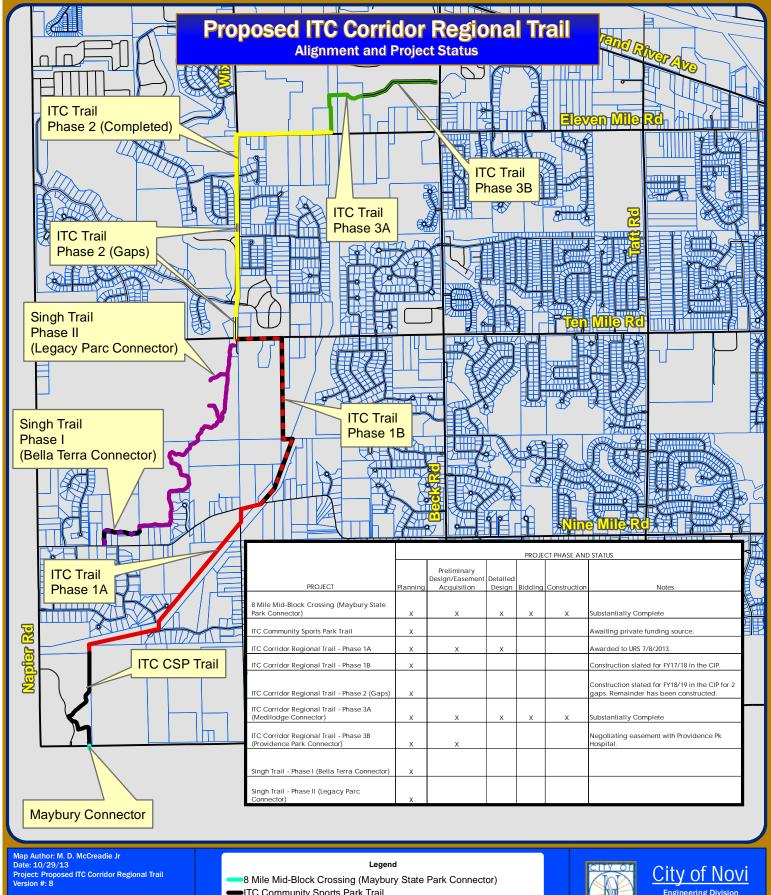
Phase 1A of the ITC Corridor Regional Trail was funded for design this fiscal year. This section of pathway would connect ITC Community Sports Park to Nine Mile Road. Phase 1B of the ITC Corridor Regional Trail would extend the pathway from Nine Mile Road to Fire Station #4 along the ITC Corridor and on City-owned property. The preliminary design for both phases has been completed and is under review with ITC as part of the application to acquire a license agreement. Final design for Phase 1A will be completed by summer 2014.

The pathway connection between the Medilodge site and Beck Road (Phase 3B – Providence Park Connector, as shown on the map) was funded for construction in FY2012-13, however construction has not commenced. There have been several discussions with Providence to acquire an easement on hospital property along the existing sanitary sewer easement for the construction of the pathway. A concept meeting was recently held regarding a proposed senior housing development in the vicinity of the pathway project. The attached map shows an overlay of Providence's conceptual site plan along with the proposed pathway location and the existing sanitary sewer location. You will notice that the plan includes parking areas in the same location as the proposed pathway.

Providence staff indicated that they will be submitting a pre-application site plan submittal for staff review in the coming weeks. We have requested that the site plan incorporate a proposed location for the regional pathway. It is our understanding that Providence does not want to commit to an easement location until the site plan process is underway to eliminate any conflicts between their development plans and the pathway.

The remaining ITC Regional Corridor Trail segments - Phase 2 (gaps along Wixom Road) and the ITC Sports Park Trail - will be initiated once funding has been secured.

cc: Barbara McBeth, Community Development Deputy Director Ben Croy, PE Civil Engineer



MAP INTERPRETATION NOTICE

- ■ITC Community Sports Park Trail
- ITC Corridor Regional Trail Phase 1A
- ITC Corridor Regional Trail Phase 1B
- ITC Corridor Regional Trail Phase 2 (Gaps)
- ■ITC Corridor Regional Trail Phase 3A (Medilodge Connector)
- ITC Corridor Regional Trail Phase 3B (Providence Park Connector)
- Singh Trail Phase I (Bella Terra Connector)
- Singh Trail Phase II (Legacy Parc Connector)



Engineering Division
Department of Public Services
26300 Lee BeGole Drive
Novi, MI 48375 cityofnovi.org

0 500 1,000

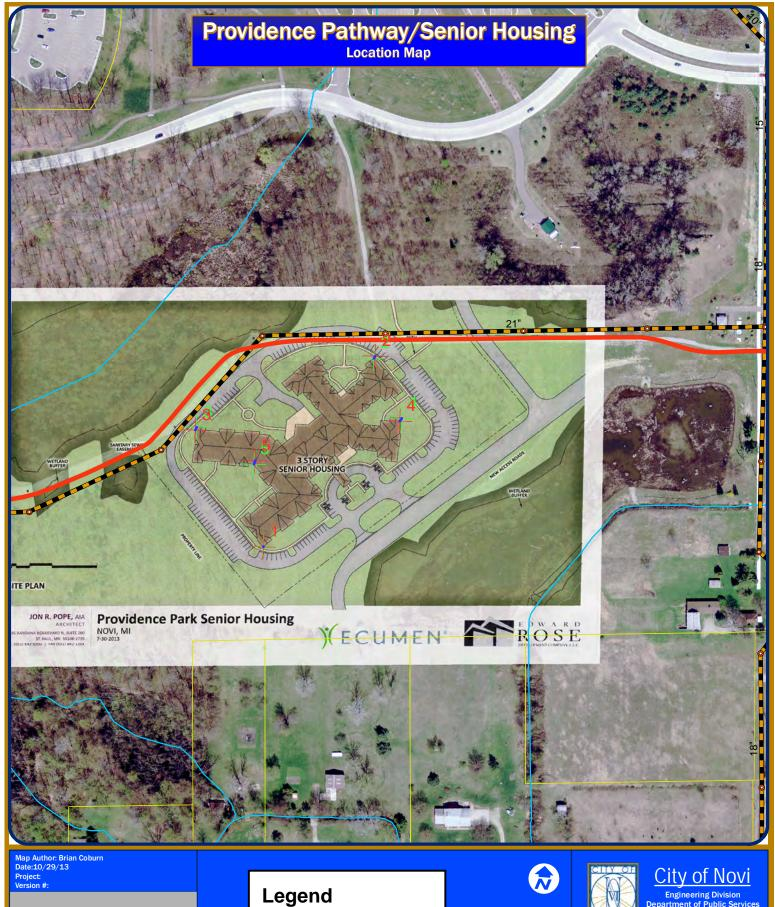
1 inch = 2,500 feet

PHOTOS OF COMPLETED ITC/MEDILODGE PATHWAY









MAP INTERPRETATION NOTICE


Proposed Pathway

Sanitary Sewer



Engineering Division
Department of Public Services
26300 Lee BeGole Drive
Novi, MI 48375
cityofnovi.org

			Feet		
0	40	80	160	240	320



MEMORANDUM



TO: WALKABLE NOVI COMMITTEE

FROM: SARA ROEDIGER, AICP, PLANNER

SUBJECT: BICYCLE FRIENDLY COMMUNITY APPLICATION

DATE: JANUARY 9, 2014

The League of American Bicyclists created the Bicycle Friendly America program to provide a roadmap, assistance and recognition for states, communities, universities and businesses. The Bicycle Friendly Community (BFC) program provides a roadmap to improve conditions for bicycling and the guidance to make your distinct vision for a better, bikeable community a reality. www.bikeleague.org/content/communities

A community recognized by the League as Bicycle Friendly welcomes bicyclists by providing safe accommodation for cycling and encouraging people to bike for transportation and recreation. There are almost 300 communities countrywide with this designation, with eight in Michigan as follows:

Ann Arbor (Silver)
Houghton (Silver)
Grand Rapids (Bronze)
Lansing (Bronze)

Marquette (Bronze) Midland (Bronze) Portage (Bronze) Traverse City (Bronze)

Staff has been working diligently on the submittal of a Bicycle Friendly Community application in order to recognize Novi as a community that encourages bicycling. Input for the application has been received from various City departments and divisions including Parks and Recreation, Engineering, Police, GIS, Neighborhood and Business Relations, and City Managers along with the Novi school district and Motor City Mountain Biking Association to compile all the required information. The application is due February 19, 2014.

For review only. Only applications submitted online will be considered for designation.

APPLICATION TIPS

The application will be referring to your type of jurisdiction as "community" throughout the application due to the great variety of types of jurisdictions applying, which does not include bicycle amenities, services and other resources outside your boundaries.

The word limits for open ended questions are just guidelines as the system is actually using a character limit. Ensure that your entered text does not get cut off, even if you stay within the word limit.

Ensure to log out using the Log Out button. Closing the browser will not log you out completely and will trigger a warning that another user is logged in next time you sign in. If this occurs, and you are certain that no other user is logged in at the same time, you can just disregard the warning and it will disappear within 24 hours.

At the end of the application, you can upload any documents that you would like to provide in support of your application, including at least five high resolution photos (1-2MB). You can submit up to 5 files at the time and there is no limit on how many files can be submitted. Please note that the files will upload immediately to a separate server and will not appear as an attachment.

NAME OF COMMUNITY

Name of Community City of Novi

County Oakland County

State Michigan

Has the community applied to the Bicycle Friendly Community program before?

No

If yes, what was the result of the last application? N/A

If designated, what year was your community first awarded a Bronze or higher

award? N/A

Mayor or top elected official (include title) Mayor Bob Gatt

Phone 248.347.0456

Email bgatt@cityofnovi.org

Address 45175 Ten Mile Road, Novi, MI 48375

Website <u>www.cityofnovi.org</u>

BFC CONTACT PROFILE

Note: This person will receive any future BFC related communication and will be listed as the contact person for the community on the award web profile, if designated.

Name of BFC contact Sara Roediger

Title Planner

Department Community Development

For review only. Only applications submitted online will be considered for designation.

Employer City of Novi

Address 45175 Ten Mile Road, Novi, MI 48375

State Michigan Zip 48375

Phone 248.735.5607

Email <u>sroediger@cityofnovi.org</u>

Is the BFC contact also the Bicycle Program Manager? **No**

If no, does your community have a Bicycle Program Manager? **No**

If different from above, what is the Bicycle Program Manager's contact information (email and phone)? N/A

COMMUNITY PROFILE

1. Type of Jurisdiction (Note: The application wil	l be referring to your ty	vpe of jurisdiction as
"community" throughout the application, which	does not include bicycle	amenities, services
and other resources outside your boundaries.)		

□ Town/City/Municipality

County

- □ Metropolitan Planning Organization/Council of Governments
- □ Regional Planning Organization
- □ Rural Planning Organization
- □ Census Designated Place
- ☐ Indian Country
- **□ Military Base**
- □ Other

If other, describe (50 word limit)

- 2. For purposes of comparison, would you describe your community as largely
- □ urban

suburban

□ rural

3. Climate

Average daytime temperature (in °F)

January 24°F April 48°F July 74°F October 52°F

Average precipitation (in inches)

January 1.5 in. April 3.0 in.

For review only. Only applications submitted online will be considered for designation.

July 2.9 in. October 2.0 in.

http://countrystudies.us/united-states/weather/michigan/novi.htm

4. Size of community (in sq. mi.)

Total area 31.375 sq. mi. Water area 1.1328 sq. mi. Land area 30.242 sq. mi.

5. Total Population **55,374 (2010 Census)**

59,395 (2013 Southeast Michigan Council of Governments Estimate)

70 00/

5a. College/University student population (during semester)

- □ 10% or less
- □ **10-25%**
- □ **25-50%**
- □ **50-75%**
- □ more than 75%
- □ **N/A**
- 6. Population Density (Person per sq. mi. of land area) 1,893
- 7. Median Household Income \$ **80,151**
- 8. Age distribution (in percent)

 Under 5
 5.8%

 Age 5-17
 19.7%

 Age 18-64
 63.2%

 Age 65+
 11.3%

 Totals
 100%

9. Race (in percent)

White	73.0%
Black or African American	8.1%
American Indian and Alaska Native	0.2%
Asian	15.9%
Native Hawaiian and Other Pacific Islander	0.0%
Some other race	0.7%
Two or more races	2.1%
Totals	100%

Hispanic or Latino (of any race)

For review only. Only applications submitted online will be considered for designation.

1,634 (3.0%)

-
10. How many government employees (including the Bicycle Program Manager), <i>expressed in full-time equivalents</i> , work on bicycle issues in your community? One
11. What percentage of the community's Bicycle Program Manager's time is spent on bicycling
issues?
□ 10% or less
□ 11-25%
□ 26-50 %
□ 51-75 %
□ 76-100 %
□ N/A
12. Do you have an officially recognized Bicycle Advisory Committee?
Yes
No
12a. How often does it meet?
□ Monthly or more frequently
□ Every two months
□ Quarterly
□ Annually
12b. How many members serve on the committee? Eight
12c. Which of the following groups are represented or regularly attend the Bicycle Advisory
Committee?
Check all that apply
□ User Group
□ Law Enforcement
□ Chamber of Commerce
□ Public Health
□ Planning Department
□ Transportation Department
□ School Board
□ Parks Department
□ Recreation Department
□ Transit Agency
□ Other
If other, describe (50 word limit)

For review only. Only applications submitted online will be considered for designation.

The Committee includes members of the City Council, Planning Commission, Parks, Recreation and Cultural Services Commission and Novi Parks Foundation.

12d. Name and email of Bicycle Advisory Committee Chair

Council Member Andrew Mutch amutch@cityofnovi.org

13. List all bicycle advocacy groups in your community

Motor City Mountain Biking Association www.mcmba.org

13a. List the name and email of the primary contact for each bicycle advocacy group

Motor City Mountain Biking Association Loren Konkus, Chairperson loren.konkus@gmail.com

13b. Do you contract with any advocacy groups for services or programs? *Check all that apply*

- □ Paid
- □ Volunteer
- \square No

13c. List all advocacy groups that are working with you on this application

Motor City Mountain Biking Association Team Tree Farm

- 14. What are the primary reasons your community has invested in bicycling? *Check all that apply*
- □ Improved quality of life
- ☐ Improving public health
- □ Community connectivity
- □ Transportation options
- □ Reduce car-parking demands
- □ Climate change/environmental stewardship concerns
- □ Decrease traffic congestion
- □ Increase tourism
- □ Increase property values
- Cooperation with adjacent communities

For review only. Only applications submitted online will be considered for designation.

□ Public demand
□ Economic development
☐ Support Smart Growth or other growth management goals
□ Traffic and bicycle/pedestrian safety
□ Meet local or state requirements
□ Other
If other, describe (50 word limit)

15. What was your community's most significant achievement for bicycling in the past 12 months? (500 word limit)

On July 22, 2013 the Novi City Council adopted the City's first bicycle parking ordinance, following a recommendation by the City's Planning Commission. The City of Novi has long promoted bicycling as a healthy, environmentally-friendly way of getting around the City of Novi and the City's adopted Non-Motorized Master Plan recognizes the importance of providing bicycle parking to encourage the use of bicycles for transportation. The Plan recommends updating the City's ordinances to include bicycle parking requirements and design standards which will encourage bicycling in the City since the lack of secure parking keeps many people from using bikes for transportation since leaving a bike unsecured can easily result in damage or theft. The adopted Ordinance amendment requires almost all land uses to provide bicycle parking spaces. The number of required spaces varies by land use, taking into account potential bicyclists, i.e. shoppers, students, employees, recreation facility users, etc. Uses with a higher potential of people arriving by bicycle are required to provide a greater number of bicycle parking spaces. The Ordinance requires bicycle parking areas to be located near building entrances, illuminated for night time use and designed to avoid conflicts with automobiles and pedestrians. Larger developments will be required to provide 25% of the required bicycle parking spaces as covered bicycle parking to further encourage bicycle use. The City installed bike parking facilities at the Civic Center to further promote the intent and standards of the ordinance.

16. If you have applied to the BFC program before, describe any improvements that have occurred for cycling in your community since your last application. (500 word limit) N/A

17. What specific improvements do you have planned for bicycling in the next 12 months? (250 word limit)

- Metro Connector Phase 1: Construct 4,500 foot of 10-foot pathway along Meadowbrook Road as the first phase of the connection between two regional trails, the 275 trail and the M-5 trail. The project will include the construction of a much needed crossing over I-96 on the existing Meadowbrook Road bridge.
- ITC Regional Trail: Design southern 1.5 miles (Phase 1A) of a paved 4.5 mile

For review only. Only applications submitted online will be considered for designation.

long north-south regional pathway along the ITC Transmission Corridor, including a trailhead and trail at the existing Community Sports Park that will include bike racks. In addition, the City is working with Providence Hospital to construct a portion of the pathway (Phase 3B) at the northern end as part of a proposed development.

- Non-Motorized Crossing Improvements: Improvements are planned at two
 locations in the City to better facilitate street crossing including ramps and
 crosswalks at a major intersection and the installation of a mid-block crossing
 on a major road to better connect neighborhoods.
- Annual Non-Motorized Prioritization: As part of this annual review, gaps in the non-motorized transportation system are ranked and identified for completion. In the 2013-2014 budget, four segments have been identified which will add nearly 2,500 feet to the system, including connection to Hickory Woods Elementary School.
- Americans with Disabilities Act (ADA) Compliance Plan Annual
 Implementation: Annual program to retrofit existing pathway facilities in
 public rights-of-way with slope and ramp improvements to meet Americans
 with Disability Act (ADA) requirements for accessibility, based on the findings
 and recommendations of the February 2011 ADA Compliance Plan.

ENGINEERING

18. Does your community currently have any of the following policies in place?
Check all that apply
□ Local complete streets policy
□ Local bicycle accommodation policy
□ Neither
18a. When was it adopted? August 9, 2010
18b. Provide a link or attach a copy of this legislation or policy
http://cityofnovi.org/Resources/Resolution-CompleteStreetsPolicy.pdf
18c. What tools are in place to ensure implementation?
Check all that apply
□ Implementation Guidance
□ Design Manual
□ Training
□ Oversight by Bicycle Program Manager
□ Implementation checklist
□ None of the above

BICYCLE FRIENDLY COMMUNITY

SPRING 2014 APPLICATION
For review only. Only applications submitted online will be considered for designation.

19. Does your community currently have any of the following additional policies in place?
Check all that apply
□ Design manual that ensures the safe and appropriate accommodation of
bicyclists in every new road project
□ Streetscape design guidelines
□ Mixed-use zoning
□ Form-based/design-based codes
□ Connectivity policy or standards
□ Policy to preserve abandoned rail corridors for multi-use trails
□ Other
□ None of the above
If other, describe (50 word limit) The City adopted the City of Novi Non-Motorized
Master Plan in 2011 which presented a set of goals and implementation strategies
that will result in a physical and cultural environment that will support and
encourage safe, convenient and comfortable ways to walk and bicycle throughout
the community.
20. How do you ensure your engineers and planners accommodate cyclists according to
AASHTO, MUTCD or NACTO standards?
Check all that apply
□ Offer FHWA/NHI Training Course
☐ Hire outside consultants to train staff
□ Send staff to bicycle-specific conferences/training
□ APBP webinars
□ Require project consultants to have bike/ped qualifications
□ Adopted a local design manual
□ Other
□ None of the above
If other, describe (50 word limit)
21. Which of the following significant physical barriers to cycling exist in your community?
Check all that apply
□ Major highways
□ Bridges that are inaccessible or unsafe for cyclists
☐ Tunnels that are inaccessible or unsafe for cyclists
□ Large body of water (e.g. river)
□ Roads with bicycle bans
□ Railroad corridors
□ Other
□ No significant physical barriers

BICYCLE FRIENDLY COMMUNITY

SPRING 2014 APPLICATION
For review only. Only applications submitted online will be considered for designation.

If other, please describe (100 word limit)
22. How do you ensure that there are end-of-trip facilities for bicyclists? <i>Check all that apply</i>
☐ Bike parking ordinance <i>for existing buildings</i> specifying amount and location
□ Bike parking ordinance for all new developments specifying amount and
location
□ Ordinance requiring showers and lockers in <i>existing</i> non-residential buildings
□ Ordinance requiring showers and lockers in <i>new</i> non-residential buildings
□ Building accessibility ordinance (Bicycles are allowed to be parked inside non-
residential buildings)
□ On-street bike parking/bicycle corrals
 Ordinance that allows bike parking to substitute for car parking
□ Requirement for new developments to meet LEED-Neighborhood Development
silver standards or higher
□ Developers are eligible for density bonuses for providing end-of-trip facilities
□ Other
□ None
If other, describe (250 word limit)
23. Do your standards for bicycle parking conform with APBP guidelines? Yes
No
No standards
24. What is the total number of public and private bike parking <i>spaces</i> in your community? Approximately 450 (Providence 6, Schools Est. 350, Library 16, City Hall 8, Parks Est. 10, Jeff Hyn Office 7, Town Center Est. 40, Kroger 5, Island Lake 5)
24a. What percentage of bike racks conform with APBP guidelines?
□ 10% or less
□ 11-25%
□ 26-50%
□ 51-75%
□ more than 75%
24b. Of the total bike parking available, please specify the percentage of bike parking spaces that are:
Bike lockers 0%
In bike depots (i.e. Bikestation) 0%
In bike corrals (on-street bike parking) 0%

For review only. Only applications submitted online will be considered for designation.

25. Approximately *what percentage* of the following locations has bike racks or storage units? *Answer all that apply (in percent)*

Public & private schools 90%

Higher Education Institutions 0%

Libraries 100%

Transit stations and major bus stops N/A

Parks & recreation centers 20%

Other government owned buildings and facilities 20% Event venues (e.g. convention center, movie complex) 0%

Hotels & restaurants 0%

Office buildings 2% Retail stores 10%

Multi-family housing 0%

26. Does your community have transit service (bus, light rail, heavy rail)?

Yes

No

26a. What percentage of buses are equipped with bike racks?

- □ 10% or less
- □ **11-25%**
- □ **26-50%**
- □ 51-75%
- □ **75-99%**

26b. Are bikes allowed inside transit vehicles?

Yes

Sometimes

No

If yes or sometimes, describe (50 word limit)

27. What is the centerline mileage of the *existing* off-road bicycle network within your community? **Approximately 224 miles**

27a. How many miles of the following off-road bicycle accommodations do you have? *Answer all that apply (in miles)*

Paved shared use paths (≥10 feet) Approximately 1 mile
Natural surface shared use paths (≥10 feet) Approximately 2 miles
Singletrack Approximately 10 miles

For review only. Only applications submitted online will be considered for designation.

Other Approximately 212 miles

If other, describe (250 word limit) The vast majority of the city's bicycle network consists of the sidewalk/bike path system that border many of the city's streets, accounting for approximately 212 miles. In addition, approximately 1 mile of offroad paved shared use paths that are less than 10 feet in width exist at various parks and recreation facilities located throughout the city.

27b. What percentage of all na	atural surface trails and singletrack are open to bicyclists?
□ None	
□ 1-25%	
□ 26-50 %	
□ 51-75 %	
□ 76-99 %	
□ All	
□ Not applicable	
27c. What are the exceptions?	' (100 word limit)
28. What is the centerline mil roads) 355 miles	leage of your road network (including state owned and private
28a. What is the street netwo	rk density? (centerline miles of road per sq. mi. of land area) 11.3
28b.What percentage of road	s has posted or design speeds of 25mph and lower? 65%
28c. What percentage of road	s has posted or design speeds of 35mph and higher? 27%
28d. What percentage of the G AASHTO, MUTCD or NACTO	existing on-street bicycle network <i>meets or exceeds</i> current ostandards? 100 %
28e. List your existing on-roa or NACTO standards.	d bicycle accommodations that <i>meet or exceed</i> AASHTO, MUTCD
Answer all that apply (in cen	terline miles)
	ridable surface ≥4feet) 2.25 miles
	Omiles
•	Omiles
Protected or buffered bik	e lanes (one-way) Omiles
Protected or buffered bik	· · · · · · · · · · · · · · · · · · ·
Raised cycle tracks	Omiles
Left-side bike lanes	Omiles
Bike boulevards or Neigh	borhood Greenways Omiles

For review only. Only applications submitted online will be considered for designation.

Signed bike routes 2 miles

29. What other ways have you improved conditions for bicyclists?
Check all that apply
□ Road diets
□ Area wide traffic calming
□ Speed limits 20 mph or less on residential streets
□ Bike cut-throughs
□ <mark>Signed bike routes</mark>
□ Off-street way-finding signage with distance and/or time information
□ On-street way-finding signage with distance and/or time information
□ Shared Space/Home Zone/Living Street/Woonerf
□ Roundabouts that accommodate bicycles
□ Colored bike lanes outside of conflict zones
□ Bike/pedestrian overpasses/underpasses
□ Removal of on-street car parking
□ Speed tables to calm traffic
□ Car-free/Car-restricted zones
□ Advisory bike lanes
□ Other
□ None
If other, describe (250 word limit) The City's Non-Motorized Master Plan identified a
proposed network of Bicycle/Pedestrian Focused Corridors and Neighborhood
Connector Routes that are intended to provide desirable routes for bicyclists and
pedestrians alike. The design recommendations for these corridors include
providing connectivity between neighborhoods, using pavement markings and
signage to identify routes, the use of traffic calming measures such as chokers,
raised medians, traffic circles and roundabouts, and even the addition of street
trees along the road side to help create a visual separation from the vehicular
traffic.
30. What percentage of arterial streets provides designated space for cyclists (e.g. bike lanes or
paved shoulders ≥4feet, cycle tracks, etc)?
□ None
□ 1-25%
□ 26-50 %
□ 51-75 %
□ 76-99 %

For review only. Only applications submitted online will be considered for designation.

community?
Check all that apply
□ Maximum car parking standards
□ No minimum car parking standards
□ Paid public parking
□ Shared-parking allowances
□ Congestion charges
□ Prioritization of active mobility in planning and design processes
□ Other
If other, describe (250 words)
29. What maintanance policies on programs engage the on street biavels network (including
32. What maintenance policies or programs ensure the <i>on-street</i> bicycle network (including shoulders) remains usable and safe?
Select all that apply
32a. Street sweeping
□ Before other travel lanes
□ Same time as other travel lanes
□ Weekly
□ Monthly
□ Quarterly
□ Annually
□ Never
32b. Snow clearance
□ No snow
Before other travel lanes
□ Same time as other travel lanes
□ Within 48 hours of storm
□ Never
32c. Pothole maintenance
□ Within 24 hours of complaint
□ Within one week of complaint
□ Within one month of complaint
□ Never

32d. Describe any other maintenance policies or programs for the on-street bicycle network (including shoulders). $(100\ word\ limit)$

For review only. Only applications submitted online will be considered for designation.

33. What maintenance policies or programs ensure the <i>off-street</i> bicycle network remains usable
and safe?
Check all that apply
33a. Path sweeping
□ Not applicable
□ Monthly
□ Quarterly
□ Annually
□ Never
33b. Vegetation maintenance
□ Not applicable
□ Weekly
□ Monthly
□ Quarterly
□ Annually
□ Never
33c. Snow clearance
□ Not applicable
□ No snow
□ Before roadways
□ Same time as roadways
□ Within 48 hours of storm
□ Never
33d. Surface repair
□ Not applicable
□ Within 24 hours of complaint
□ Within one week of complaint
□ Within one month of complaint
□ Never

33e. Describe any other maintenance policies or programs for the off-street bicycle network, if applicable. *(100 word limit)*

The City oversees an ADA Compliance and Transition Program that allocates \$25,000 annually to bring existing facilities up to current standards. In addition, the City has a non-motorized maintenance program which budgets \$30,000 annually to complete any necessary repairs. All of the boardwalks under the car of

For review only. Only applications submitted online will be considered for designation.

the City are inspected twice a year and any necessary repairs are made.

34. Is there a mechanism in place for cyclists	to identify problem intersections or areas to traffic
engineers and planners?	• •
Check all that apply	
□ Online reporting	
□ Hotline	
□ Monthly meeting	
□ Other	
□ None	
If other, describe (100 word limit) \textbf{People} \textbf{r}	egularly post comments on the City's
Facebook page, such as the sample bel	ow regarding suggestions for where paths
should be installed in the City.	
$\underline{https://www.facebook.com/photo.php?fbid=}$	=10152085336197873&set=pb.223492477872
$\underline{2207520000.1387316599.\&type{=}3\&theater}$	
35. How do you accommodate cyclists at inte	ersections in your community?
Check all that apply	
□ Most signals are timed	
☐ Most signals are timed for bicycle sp	
☐ Green wave for cyclists in some locat	
	detector (and marking) or bike accessible
push-button	
□ Video or microwave detection	
□ Bicycle Signal Heads	
□ Advanced Stop Line or Bike Box	
□ Path crossing with high visibility man	rkings or signs
□ Raised path crossings	
☐ Colored bike lanes in conflict areas	
□ Other	
□ None of the above	
□ No signals	
If other, describe (100 word limit)	
36. Describe any other amenities or infrastru	acture improvements that your community provides
· · · · · · · · · · · · · · · · · · ·	ractive bicycling environment (e.g. human-scale
building design guidelines, mixed-use zoning	
	torized Master Plan identified a proposed

network of Bicycle/Pedestrian Focused Corridors and Neighborhood Connector Routes that are intended to provide desirable routes for bicyclists and pedestrians

For review only. Only applications submitted online will be considered for designation.

alike. In addition, the plan includes a site design checklist that helps to ensure developments are designed to accommodate bicyclists and pedestrians alike. A sample of the items that are considered as part of site plan review include:

- Proposed use is compatible with adjacent land uses and with long term land use plans for the area.
- Mixed uses help support non-motorized transportation.
- Overall site design attempts to minimize conflict points between vehicles, pedestrians and cyclists.
- Sight distances have been considered in overall site design and in the placement of entry signs and landscaping.
- Consideration has been given to personal security for pedestrians and cyclists.
- Buildings are located close to the street, but provide adequate clearance for pedestrian activities along street frontage.
- Where appropriate, retail, restaurants and other pedestrian oriented uses animate the street frontage.
- Roads and paths match up with surrounding networks and ensure direct connections through the site for cyclists and pedestrians.
- Block lengths are limited and mid-block crosswalks are provided where appropriate.
- Traffic-calming principles are applied, where appropriate.
- Weather protection and amenities such as trees are provided.
- Intersections are designated to facilitate pedestrian and cyclist crossings.
- Terrain along pathways is kept reasonably level, and ramps are also provided wherever stairs are necessary.
- Slopes along pathways are designed to avoid the ponding of slush and water.
- Vehicle access is separate from pedestrian access, and access and egress controls are designed so vehicles do not block pedestrian ways.
- Bicycle parking is located near entrance for short term users in a high visibility location.
- Loading areas are located off the street, and are screened from public view.
- Appropriate traffic signals and compact geometry of intersections control speeds and allow for safe passage of cyclists. Roads are designed to cross at right angles. Sight lines are respected.
- Sidewalks are provided along all roads, and follow pedestrian desire lines where possible.
- Properly signed crossings are provided wherever a path or sidewalk crosses a road.
- Pathways are clearly defined, delineated, and are of a sufficient unobstructed width. Appropriate amenities such as lighting and weather protection are provided and safety along path is addressed.

For review only. Only applications submitted online will be considered for designation.

- Appropriate signage and physical features are provided for users of all networks to determine their location, identify their destination, and progress towards it.
- Amenities are provided to create a comfortable and appealing environment, pre-empting litter and responding to user needs.

EDUCATION

37a. Elementary

37. What percentage of your public and private schools offer bicycle education, e.g. through a Safe Routes to School or similar program?

□ None	
□ 1-25 %	
□ 26-50 %	
□ 51-75 %	
□ 76-99 %	
□ Not applicable	
37b. Middle School	
□ None	
□ 1-25 %	
□ 26-50 %	
□ 51-75 %	
□ 76-99 %	
□ All	
□ Not applicable	
37c. High School	
□ None	
□ 1-25%	
□ 26-50 %	
□ 51-75 %	
□ 76-99 %	
□ All	
□ Not applicable	
	children taught safe cycling skills?
Check all that apply	
□ Youth bike clubs	

For review only. Only applications submitted online will be considered for designation.

□ Bike clinics or rodeos
□ Youth recreation programs
□ Helmet fit seminars
□ Safety town
□ Trail riding classes
□ Other
□ None of the above
If other, describe (250 word limit)
39. Do you have a ticket diversion program?
Check all that apply
□ For motorists
□ For cyclists
□ No
40. What have you done in the last 18 months to educate motorists and bicyclists on sharing the
road safely?
Check all that apply
□ Public service announcements
☐ Share the Road educational videos on community website/TV channel
□ Community newsletter/magazine article
□ Information in new resident packet
□ Utility bill insert
□ Flyer/handout
□ Info sessions/lunch seminars
□ Bicycle ambassador program
□ Newspaper column/blog on bicycling
□ Dedicated bike page on community website
□ Billboards
□ Share the Road Signs
□ Share the Road information in driver's education
□ Other
□ None of the above
If other, describe (250 word limit) The recently published "A Guide to Bicycling
Facilities in the City of Novi" includes a Bike Safely section that outlines
responsibilities for both motorists and bicyclists.
http://cityofnovi.org/Community/WalkableNoviCommittee/Brochure-BicycleRoutes.pdf

The City also prepared a Biking Safety video that is available of the City's YouTube channel. $\underline{http://www.youtube.com/watch?v=LuoEiOz4V8w}$

BICYCLE FRIENDLY COMMUNITY

SPRING 2014 APPLICATION
For review only. Only applications submitted online will be considered for designation.

41. How many times per year are the following adult bicycling education classes held within your community?
Answer all that apply (in numbers)
Traffic Skills 101 classes or equivalent (full-day training course, including
classroom and on-bike instruction) 0
Cycling Skills classes (three to four hour classroom training courses) 0
Commuter classes (one to two hour classes) 0
Bicycle maintenance classes or workshops 0
Diejele maintenance classes of workshops
42. Do you offer regular Smart Cycling courses for your city engineers and planners that include on-bike instruction and in-traffic cycling? Yes No
43. Has your community hosted a League Cycling Instructor seminar in the past two years? Yes No
43a. How many League Cycling Instructors are there in your community? None
43b. List League Cycling Instructors that have taught <i>at least one class during the past 12 months. (250 word limit)</i> None
44. Which of the following groups of professional drivers have training that includes
information on sharing the road with cyclists?
Check all that apply
□ City staff
□ Taxi drivers
□ Transit operators
□ School bus operators
□ Delivery drivers
□ Other
□ None of the above
If other, describe (100 word limit)
45. Describe any efforts your community has made to ensure your education programs reach traditionally underserved populations, particularly seniors, women, youth and adult minorities and non-English speakers, and persons with disabilities of all ages. (250 word limit) Every educational opportunity that the City offers is open to the general public from the City of Novi or other locations.
-J

For review only. Only applications submitted online will be considered for designation.

46. Describe any other education efforts in your community that promote safe cycling. (500 word limit) As mentioned above, the recently published "A Guide to Bicycling Facilities in the City of Novi" includes a Bike Safely section that outlines responsibilities for both motorists and bicyclists.

http://cityofnovi.org/Community/WalkableNoviCommittee/Brochure-BicycleRoutes.pdf

The Police Department also has a Bicycle Safety page of the City's website. http://cityofnovi.org/Services/Police/Kids/BicycleSafety.asp

ENCOURAGEMENT

47. How do you promote National Bike Month/your own dedicated Bike Month?
Check all that apply
□ Official Proclamation
□ Community Rides
□ Mayor-led/Council-led Ride
□ Public Service Announcements
□ Videos promoting bicycling on community website/TV channel
□ Publish a guide to Bike Month Events
□ Bike Month Website
□ Commuter Challenge
□ Bike Commuter energizer stations/breakfasts
<mark>□ Car-free days</mark>
□ Open Streets/Ciclovia/Sunday Parkways
□ Mentoring program for new riders
□ Bike valet parking at events
□ Bike to School Day
□ Bicycle-themed festival/parade/show
□ Public education campaign relating to cycling (e.g. with a focus on public health
or environmental benefits)
□ Trail construction or maintenance day
□ Other
□ No promotion
If other, describe (250 word limit)
47a. What percentage of the population participate in Bike Month events? Less than 5%
47b. Do you actively promote Bike to Work Day or other bicycle commuting incentive programs Yes
No
If yes, describe (500 word limit) In 2012 the city promoted an internal employee bike

For review only. Only applications submitted online will be considered for designation.

to work day, and a dozen people partook in the event. The event was highlighted in the local media by both WWJ and CBS and promoted on the City's Facebook page.

 $\frac{http://detroit.cbslocal.com/2012/05/14/its-national-bike-to-work-week/https://www.facebook.com/photo.php?fbid=10150982567197873\&set=pb.223492477872.-2207520000.1387305499.\&type=3\&theater$

47c. Approximately what percentage of the community workforce do you reach on Bike to Work
Day?
<mark>□ 1-25%</mark>
□ 26-50 %
□ 51-75 %
□ 76% or more
48. How do you promote bicycling <i>outside</i> of your official Bike Month?
Check all that apply
□ Community and charity rides
□ Mayor-led/Council-led Rides
□ Videos on bicycling on community website/TV channel
□ Public Service Announcements
□ Trail construction or maintenance day
□ Open Streets/Ciclovia/Sunday Parkways
□ Commuter Challenge
□ Business program that provides discounts for customers arriving by bicycle
□ Triathlons and bicycle races
□ Bike commuter events
□ Car-free days
□ Publish a guide to community bicycle events
□ Mentoring program for new riders
□ Bike valet parking at events
□ Bike to School Day
□ Bicycle-themed festivals/parades/shows
□ Public education campaign relating to cycling (e.g. with a focus on public health
or environmental benefits)
□ Community celebration/ride each time a bicycle project is completed
□ Other
□ No promotion
If other, describe (250 word limit)

- 49. List the signature cycling events that occur in your community. (250 word limit)
 - Bike Rodeo: This free program is geared towards kids five to 12 years of age.

For review only. Only applications submitted online will be considered for designation.

The Bike Rodeo includes an appearance from members of the Novi Police Department and stations including Bike Inspections, Start and Stops, and Rock Dodge. Each participant leaves with a special prize from the event.

Tree Farm Relay: Annual Tree Farm Relay Event at Lakeshore Park in Novi, presented by the MCMBA, Team Tree Farm and Dark Horse Racing. This is a unique 4-person team relay race. The course features lots of hills, passing zones and fun. This is a perfect race for the beginner looking to see what team / endurance racing is all about and for experienced racers looking to test their skills against rival teams.

http://www.youtube.com/watch?v=vECLshXASEY

• Artride: As part of the "Digital Detox Week" families are invited to come to the Novi Civic Center and travel the various paths to view various art pieces set up throughout the campus.

49a. How does the municipality sponsor or actively support these events?
Check all that apply
□ Organize the event
□ Fund event
□ Contribute in-kind funding (i.e. police presence, closing roads, etc)
☐ Assist in promoting the event
□ Other
□ No support/ Not applicable
If other, please describe (100 word limit)
50. Does your local tourism board or chamber of commerce promote bicycling in your area?
Yes
No No
If yes, describe (250 word limit)
51. Are there cycling clubs in your community?
Check all that apply
□ Recreational bike clubs
□ Mountain bike clubs
□ Friends of the Trail groups
□ National Mountain Bike Patrol
□ Racing clubs or teams
□ Other
\Box No
If other, describe (100 word limit) Spawned from the Novi Lakeshore Park Tuesday
night ride, Team Tree Farm is a group of bicycling enthusiasts that have been
riding, racing, working on trails and having fun together for several years.

For review only. Only applications submitted online will be considered for designation.

Through group rides, trail advocacy and good times. Team Tree Farm is one of the most exciting cycling groups in Michigan.

In addition, Life Time Cycle Club offers simulated rides in the cycle studio to local group rides from our Gran Fondo series to the world-famous Leadville Trail 100 Mountain Bike Race. They welcome anyone who wants to have fun on two wheels, meet new people, and get out and ride.

51a. List the names of the clubs. (500 word limit)

Motor City Mountain Biking Association (MCMBA) www.site.mcmba.org

52. How many specialty bicycle retailers (shops dedicated primarily to selling bikes and bikerelated equipment) are there in your community? **One**

52a. List their names. *(250 word limit)*

Performance Bicycle www.performancebike.com

53. Which of these bicycling amenities do you have in your community?
Check all that apply
□ BMX track
□ Velodrome
□ Cyclocross course
□ Mountain bike park
□ Pump tracks
☐ Themed Loop route(s) around the community
□ Other
□ None
If other, describe (100 word limit)
Lakeshore Park's mountain bike trail is approximately 10 miles long and covers variety of terrain for both the intermediate and experienced rider. In addition to
the more challenging mountain bike trail, Lakeshore Park also contains an
extensive network of wider trails suited to walking, family biking, and cross-
country skiing
Lakeshore's Mountain Bike Trail (4:38 YouTube video)

53a. Is there a skate park in your community?

Yes

For review only. Only applications submitted online will be considered for designation.

No If yes, do bikes have access to the skate park? Always Sometimes Never
54. Are there opportunities to rent bicycles in your community? Yes No
55. Does your community currently have a bike sharing program that is open to the general public? Yes No Launching this year
55a. If yes, please provide details about the system below. How many bikes are in the system? How many stations are in the system? How many trips are being made annually?
56. Do you have any current League of American Bicyclists designated Bicycle Friendly Businesses in your community? Yes No
If yes, list the names of the businesses and their award level. (250 word limit)
57. Do you have any current League of American Bicyclists designated Bicycle Friendly Universities in your community? Yes No No institutions of higher education
If yes, list the names of the institutions and their award level. (250 word limit)
58. Does your community have a bike co-op or non-profit community bike shop? Yes No If yes, describe its services (250 word limit)

58a. If yes, does the co-op/non-profit community bike shop receive support from the local

government?

For review only. Only applications submitted online will be considered for designation.

□ Grants
□ Free or subsidized property/space
□ Contracts for services, e.g. bicycle skills or maintenance education, event support, etc
□ Other
If other, describe (250 word limit)
59. Does your community have youth recreation and/or intervention programs centered on
bicycling?
Check all that apply
□ Recycle a Bicycle
□ Trips for Kids chapter
□ Earn a Bike program
□ Bike co-op or Community Cycling Center
□ Other
□ None
If other, describe (100 word limit)
60. What mapping and route finding information is available for your community, which has
been updated in the last 18 months?
Check all that apply
□ Online route finding service
Online bike map outlining existing bike infrastructure (by type), public
restrooms and other bicycle amenities
□ Printed bike map outlining existing bike infrastructure (by type), public
restrooms and other bicycle amenities
□ Printed mountain bike trails map
□ Printed greenways and trails map
□ Smart phone app
□ None of the above

61. Describe any other programs or policies your community has to encourage cycling. *(500 word limit)*

The Motor City Mountain Biking Association (MCMBA) hosts a number of special events such as the Forage at the Farm and Flirt with Dirt events, as well Novi Nights, a weekly ride now in its 11th year. Novi Nights is a beginner-friendly, no drop bike ride through Lakeshore Park's mountain bike trails. Weather permitting, they gather each Tuesday evening at 6:30 near the trailhead kiosk, and depart at 6:45. All skill levels are welcome.

A number of Novi youth participate in the Michigan Scholastic Cycling Association

For review only. Only applications submitted online will be considered for designation.

(MiSCA) races, which provide a competitive structure for grade school kids to get involved in cycle racing. (miscabike.org). MCMBA helps MiSCA with an annual race event at Lakeshore Park in Novi that is very well attended.

ENFORCEMENT

62. How does your police department interact with the local cycling community?
Check all that apply
☐ A police officer is an active member of bicycle advisory committee
□ Identified law-enforcement point person to interact with cyclists
□ No current formal interaction
□ Other
If other, describe (100 word limit) The Novi Police Department has information or
the homepage of Police Departments page on the City's website dedicated to safe
bicycling.
63. What kind of training is offered to police officers regarding traffic law as it applies to
bicyclists?
Check all that apply
□ Basic academy training
□ International Police Mountain Bike Association training
□ Law Enforcement Bicycle Association training
□ National Highway Traffic Safety Administration Law Enforcement Training
□ Completion of Smart Cycling course by one or more officers
□ Presentation by League Cycling Instructor or local cyclist
☐ Institute for Police Training and Development bicycle training
□ No training offered
64. What enforcement programs that target improving cyclist safety are in place?
Check all that apply
□ Helmet giveaways
□ Light giveaways
□ Bike lock giveaways
□ Targeting motorist infractions
□ Targeting cyclist infractions
□ Positive enforcement ticketing
□ Share the road campaigns
□ Other
□ None of the above
If other, describe (100 word limit) A Traffic Safety Committee meets quarterly with
representatives from local school districts, the Road Commission of Oakland

Check all that apply

For review only. Only applications submitted online will be considered for designation.

County and the Traffic Improvement Association of Michigan to improve safety for all modes of transportation in Novi.

The Novi Police Department homepage has a link sharing bicycle safety tips and facts. The department also partnered with a local bicycle shop to offer safe riding ic

tips, performing routine maintenance and important safety equipment at publ open houses and "lunch and learn" for employees. In addition, they cover safe bicycling in the youth police and fire academy and safety town initiatives.
65. What percentage of patrol officers are on bikes?
None
1- 10%
10-20%
30-40%
40-50%
More than 50%
66. Are any other public safety (e.g. EMS) employees on bikes? Yes
No
If yes, describe (50 word limit) The Novi Police Department is preparing to
upgrade its mountain bike fleet in 2014 and re-purposing units to the Novi Fire
Department for use at parades and festivals.
67. Do police officers report cyclist crash data or potential hazards to traffic engineers and planners to identify sites in need of safety improvements for cyclists? Yes No
68. Which of the following safety services and amenities are available in your community?
□ Emergency call boxes/phones along trails
□ Trail watch programs/ Trail patrols
□ Street lighting on most arterials
□ Street lighting on most non-arterials
☐ Lighting of most shared-use paths
□ Stolen or impounded bikes recovery system or assistance
□ Non-mandatory bike registration
□ None of the above
69. Are there any local or state ordinances that protect cyclists?

□ Specific penalties for failing to yield to a cyclist when turning

For review only. Only applications submitted online will be considered for designation.

☐ It is illegal to park or drive in a bike lane (intersections excepted)
□ Penalties for motor vehicle users that 'door' cyclists
□ Ban on cell phone use while driving
□ Ban on texting while driving
□ Photo enforcement for red lights and/or speed
□ Vulnerable road user law
□ Safe passing distance law
□ It is illegal to harass a cyclist
□ Other
□ None of the above
If other, describe (250 word limit)
70. Do your local ordinances place any restrictions on cyclists?
Check all that apply
□ Local law requires cyclists to use side paths regardless of their usability
□ Local law requires cyclists to use bike lanes when provided
□ Local law requires that cyclists are required to ride as far to the right of the road
as practicable without exceptions
□ Local or school policies restrict youths from riding to school
□ Other
□ None of the above
If other, describe (100 word limit)

71. Describe any other enforcement programs or policies relating to cycling. (500 word limit) The Novi Police Department established a Mountain Bicycle Patrol Unit in 1996. The goals of the department's bicycle patrol are to:

- Equip and train assigned personnel in effective bicycle patrol tactics as it related to Community Oriented Policing.
- Get officers more closely interacting with citizens and visitors to the City of Novi.
- Enhance the quality and effectiveness of police service that is provided by the department.
- Increase security in and around all schools located in the City of Novi.
- Promote bicycle safety to all children within the City of Novi.

In a proactive unit such as this, with the defined goals in place, much of the success is gauged by the comments that come back to the unit and police administration. The bicycle patrol is comprised of several police officers and sergeants. All personnel have received specialized training in the areas of performance, law enforcement and bicycle safety. The bicycle patrol unit has had nothing but positive comments from all aspects of the community. Local government officials, educators, parents and children alike have all been very receptive to this proactive

For review only. Only applications submitted online will be considered for designation.

unit. Calls come in to the station on a regular basis requesting the bicycle patrol unit to increase their patrols at school functions, subdivision picnics, child safety events and retail shopping areas. The Novi Parks and Recreation Department have been ecstatic about the unit patrolling two new parks in the city and continue to request the unit's presence at various events they sponsor. The Novi Community School district has also reacted in a positive fashion after the unit repeatedly patrolled the grounds during fall football games. The most notable comment that came to one of the bicycle officers at a football game was; "you guys are everywhere."

The decreased number of incidents at public events is another tremendous barometer of the unit's success. The bicycle patrol unit truly created an omnipresent atmosphere at these functions by covering an extended area where foot is the only mode of movement and the traffic flow bottles up a patrol unit. By community standards, the Novi Police Department Bicycle Patrol Unit is a tremendous success.

In addition to the Mountain Bicycle Patrol Unit, the Police Department places photos of found bicycles on the City's website in an effort to reunite owners with their bicycles.

http://cityofnovi.org/Services/Police/Administration/BikeLostAndFound.asp

EVALUATION AND PLANNING

72. Does your community have a comprehensive bicycle master plan or similar section in another document?

Yes

No

Currently under preparation

72a. If yes, please provide details about the plan below.

Provide a link to the plan or describe. (250 word limit)

On February 28, 2011 the Novi City Council adopted the City of Novi Non-Motorized Master Plan. This Plan presented a set of goals and implementation strategies that when substantially implemented will result in a physical and cultural environment that will support and encourage safe, convenient and comfortable ways to walk and bicycle throughout the community. Since the Plan was adopted two years ago, the City has implemented a substantial portion of the infrastructure, policy, public outreach and education goals and implementation strategies. The implementation of the strategies has been the result of many efforts throughout the City's organization.

For review only. Only applications submitted online will be considered for designation.

 $\frac{http://cityofnovi.org/Community/WalkableNoviCommittee/NonMotorizedMasterPlan/FinalNon-MotorizedMasterPlan-ExecutiveSummary.pdf$

When was it passed or most recently updated? **February 28, 2011**Is there a dedicated funding source for implementation?

□ Yes
□ No

If yes, describe the funding source and designated amount (250 word limit)

A Municipal Street millage has been approved for 1.5 mils, of which approximately 10% is allocated for non-motorized improvements as identified in the City's Annual Non-Motorized Prioritization Update. Roughly \$400,000 annually is allocated.

 $\frac{http://cityofnovi.org/Community/WalkableNoviCommittee/2013/AnnualNon-MotorizedPrioritization 2013-2014 Update.pdf}{}$

What percentage of the current plan has been implemented?

Approx. 30%

Are you meeting annual target goals for implementation?

Yes

No

73. Do you have a trails master plan that addresses mountain bike access?

Yes

No

If yes, provide the link to the plan or describe. (250 word limit)

Mountain bike access is included in the City of Novi Non-Motorized Master Plan. http://cityofnovi.org/Community/WalkableNoviCommittee/NonMotorizedMasterPlan/FinalNon-MotorizedMasterPlan-ExecutiveSummary.pdf

74. Is there formal cooperation between the mountain biking community and the community recreation and planning staff?

Yes

No

If yes, describe (100 word limit) The City's parks and Recreation Department meets regularly with the MCMBA for the coordination of trail maintenance, tool storage, scheduling, and events, including weekly rides, Forage at the Farm and Flirt with Dirt at Lakeshore Park. The MCMBA also has a very active national mountain bike patrol presence in our area. With seventeen patrollers either certified or in the process, these patrollers are active in supporting race events, group rides, and acting as positive ambassadors for biking on the trails.

75. Does your community have an on-going bicycle counting and/or survey program that allows for long-term trend analysis of cycling trips (e.g. participation in the National Bicycle and Pedestrian Documentation Project)? □ Yes
□ No If yes, please describe the most recent results. (250 word limit)
75a. If yes, do the counts capture the gender of cyclists? □ Yes
□ No If yes, please describe the most recent results. (100 word limit)
76. Does your community routinely conduct pre/post evaluations of bicycle-related road projects?
□ Yes
□ No
If yes, please describe the results. (250 word limit)
77. Does your community establish target goals for bicycle use, e.g. a certain bicycle mode share
level?
□ Yes
□ No
If yes, please describe (250 word limit)
78. What is the most current journey-to-work data for your community?
Bicycling (in %) 0.3%
Pedestrian (in %) 0.5%
Transit (<i>in</i> %) 0.4 %
$http://factfinder2.census.gov/faces/tableservices/jsf/pages/productview.xhtml?pid=ACS_11_5YR_B083$
<u>01&prodType=table</u>
Percentage of bicycle commuters who are women
Bicycling (<i>in</i> %) 0.1 %
Pedestrian (in %) 0.6%
Transit (<i>in</i> %) 0.4 %
http://factfinder2.census.gov/faces/tableservices/jsf/pages/productview.xhtml?pid=ACS_11_5YR_B080
<u>06&prodType=table</u>
79. What is the average commuting distance to work for residents of your community? <i>Tip: This</i>
data is not available nationally and needs to be collected locally (or estimated).
□ Less than 2 miles
□ 2-5 miles

For review only. Only applications submitted online will be considered for designation.

□ 5-10 miles

□ Above 10 miles

80. What percent of children commute to school by bicycle? *Tip: This data is not available nationally and needs to be collected locally.*

Elementary (in %) **Approximately 1-2%**

Middle School (in %) Approximately 1-2%

High School (in %) **Approximately 1-2%**

81. How many cyclists have been involved in a crash in your community in the past five years involving a motor vehicle? **36**

81a. How many cyclist fatalities have occurred in your community in the past five years involving a motor vehicle? **0**

81b. Do you have a specific plan or program to reduce these numbers?

Yes

No

If yes, describe (250 word limit) A Traffic Safety Committee, consisting of the Novi Public Services, Police, Library, and Community Development Departments meets quarterly with representatives from local school districts, the Road Commission of Oakland County and the Traffic Improvement Association of Michigan to improve safety for all modes of transportation in Novi.

The Novi Police Department has also adopted the Data Driven Approach to Crime and Traffic Safety (DDACTS) the principle of which is that the targeting of specific areas for high visibility police presence can have a significant impact on traffic crashes.

82. Do you measure the Bicycle Level of Service of roads and/or intersections?

 \square Yes

If yes, please describe your methodology and recent results. (250 word limit)

83. Do you have community-wide trip reduction policies or programs?

Yes

No

If yes, describe the policy/program and the results. (250 word limit)

83a. Does the program use individualized marketing to identify and support current and potential bike commuters in your community?

Yes

For review only. Only applications submitted online will be considered for designation.

No

If yes, describe the program and the results. (250 word limit)

84. Have you done an economic impact study on bicycling in your community?

Yes

No

If yes, describe the results. (250 word limit)

85. Do you have a mechanism to ensure bicycle facilities, programs and encouragement efforts are implemented in traditionally underserved neighborhoods?

Yes

No

Not applicable

If yes, describe (250 word limit)

86. Describe any other programs or policies that your community uses to evaluate and/or plan bicycling conditions, programs, and facilities. (500 word limit) **N/A**

FINAL OVERVIEW

87. What are the three primary reasons your community deserves to be designated a Bicycle Friendly Community?

Reason One (250 word limit)

Development of Non-Motorized Plans: Encouraging healthy, active lifestyles through pathway and sidewalk connectivity has been a focus for the City of Novi for many years. A four-time Promoting Active Communities Gold Award winner from the Governor's Council on Physical Fitness, the City of Novi has over 225 miles of public pedestrian and bicycle facilities. To further these efforts, the City Council adopted a comprehensive Non-Motorized Master Plan in 2011. The Plan provides recommendations for in-road facilities, sidewalks, trails, and road crossings, as well as design standards, priority considerations, and funding for non-motorized routes. This plan, financed with Federal Energy Efficiency Conservation Block Grant funds, includes an expanded implementation strategy to help the City continue its efforts to provide a safe, convenient and enjoyable environment for bicyclists, pedestrians and other non-motorized users while demonstrating the potential energy savings new facilities could provide.

Additionally, "Community Connectivity through Pathways" has been identified as one of six major initiatives in the Community Recreation Plan. Through collaboration with the Walkable Novi Committee, the plan's action strategy calls

For review only. Only applications submitted online will be considered for designation.

for the enhancement of non-motorized connectivity throughout the City and to regional destinations.

Reason Two (250 word limit)

Walkable Novi Committee: Established in 2008 to make recommendations for promoting walking and biking in the City of Novi, the Walkable Novi Committee (WNC) includes members of the City Council, Planning Commission, Parks, Recreation and Cultural Services Commission and Novi Parks Foundation. Since its formation, the committee has brought bike awareness to the community as an ongoing project. It has created a high degree of awareness of biking for both recreation and transportation in Novi.

One of the WNC annual tasks is to ensure that non-motorized improvements are implemented in a logical and beneficial manner, through the review and approval of the Annual Non-Motorized Prioritization. As a result of this process, over 7.5 miles of public pathways and sidewalks were constructed by the City of Novi and the State of Michigan. Additionally, private developers completed over 3 miles of public pathways and sidewalks in the City. In the 2012-13 year alone, the City of Novi installed nearly 4,700 feet of pathways, sidewalks and regional/recreational trails, with another 4,000 constructed by other agencies or property owners.

Reason Three (250 word limit)

Regional Connectivity: Because of its location at the intersection of three major highways, I-96, I-275, and M-5, the City of Novi is poised to provide regional connectivity to many areas of metro Detroit. The Novi Non-Motorized Transportation System is recognized by users from the southeast Michigan region and the Michigan Department of Transportation (MDOT) as an exemplary system. Novi has an active community that uses and supports the bicycle system - from commuters to recreational bicyclists of all abilities. The city has obtained several MDOT grants for major bikeway projects.

The I-275 Metro Trail and M-5 Metro Trail are located along the eastern border of the city. These trails provide a key link between the extensive regional trail system to the south and the proposed cross state trail to the north. The ITC corridor that generally runs north-south between Wixom Road and Beck Road has the potential to link key regional parks to residents by connecting Maybury State Park, Novi Community Sports Park, and Lyon Oaks County Park. The improvements Novi completes along these key areas will benefit the people in the metro Detroit region, not just City residents.

88. What are the three aspects of your community most in need of improvement in order to

For review only. Only applications submitted online will be considered for designation.

accommodate bicyclists?

Aspect One (100 word limit)

Filling in the Gaps: Building sidewalks, pathways and boardwalks to fill in the gaps in Novi's non-motorized system are a high priority for the City. Through the annual review with the Walkable Novi Committee, the City has been able prioritize and to devote funds for this purpose. This approach has developed connectivity in much of the City, but there are still locations with gaps that need to be filled.

Aspect Two (100 word limit)

Better Promote Shared Use of Roads: Because Novi has developed as a traditional suburban community, many of the roads were originally designed to primarily accommodate motor vehicles. The City would now like to retrofit roads to include bike lanes, traffic calming measures, wider pathways, etc. Improved road design solutions need to be found so that all users of the roadway feel safe.

Aspect Three (100 word limit)

Walking/Biking to School: In working with the school districts, it has become clear that we need to strengthen our educational effort to encourage more students walking or biking to school. Traffic congestion near the schools before and after the school day can be a problem, which can be improved through the reduction of vehicles on the road. We need to work with the local school districts on curriculum or special programs to promote bicycle use and to teach bicycle techniques and safety.

89. Has completing this application made you more aware of what your community needs to do to be bicycle friendly?

Yes

No

If yes, describe (250 word limit)

Working through this application process has been invaluable in identifying areas in need of improvement, particularly with promotion of bicycling in the City.

90. Are you planning any new projects based on your completion of the Bicycle Friendly Community application?

Yes

No

If yes, describe (250 word limit) Discussions with the various departments and groups as a result of this application has rejuvenated many people's interest in promoting bicycling in the City. The Parks and Recreation Department became very interested in possibly expanding programming to offer a bike festival, clubs, or

For review only. Only applications submitted online will be considered for designation.

other special events in the future.

Submit any documents that you would like to provide in support of your application, including at least five high resolution photos (1-2MB) here. You can submit up to 5 files at the time and there is no limit on how many files can be submitted. By submitting photos, the League of American Bicyclists has the right to use your photos to promote bicycling. Please note that the files will submit immediately and will not appear as an attachment.

See attachments at end of this doc.

We often get requests for model BFC applications from aspiring communities. Would you be willing to share your application?


Yes

No


How have you heard about the BFC program? **Articles in the press**


BICYCLE FRIENDLY COMMUNITY SPRING 2014 APPLICATION For review only. Only applications submitted online will be considered for designation.






BICYCLE FRIENDLY COMMUNITY SPRING 2014 APPLICATION For review only. Only applications submitted online will be considered for designation.











































For review only. Only applications submitted online will be considered for designation.



Looking for some family fun, to cool off, watch a sport, or just take in some great scenery? Hit your kickstand at one of Novi's fantastic parks.

Ella Mae Power Park: 45175 Ten Mile Road Restrooms, Playstructure, Nature Trails, Open Greenspace, Ball fields,

Fuerst Park: 45325 Ten Mile Road Restrooms, Paved Trail, Open Greenspace, Art, Wi-Fi, Amphitheatre

ITC Community Sports Park: 51000 Eight Mile Road Restrooms, Playstructures, Paved trails, Picnic Shelter, Open Greenspace, Ball Fields, Soccer, Tennis, Basketball, Art

Lakeshore Park: 601 South Lake Drive Restrooms, Playstructures, Nature Trails, Picnic Shelters, Open Greenspace, Soccer, Swimming Beach

Pavilion Shore Park: 43390 Thirteen Mile Road Paved Trails, Open Greenspace, Lake Views, Fishing

Rotary Park: 22220 Roethel Drive Restrooms, Playstructure, Nature Trail, Picnic Shelter, Open Greenspace, Tennis

MSU Toligate Farm: 28115 Meadowbrook Road Nature Trail, Open Greenspace, Fishing, Farm, Banquet Facility



Fuerst Park: 45325 Ten Mile Road Sculptures throughout the park

Novi Civic Center: 45175 Ten Mile Road Monthly or bi-monthly rotating exhibits in the Atrium Gallery

Novi Public Library: 45255 Ten Mile Road

An extensive indoor collection and growing outdoor collection

The Art Institute of Michigan: 28125 Cabot Drive Outdoor sculptures and indoor display of student

Villa Barr Art Park: Stay tuned to cityofnovi.org for programs and tours





Township Hall at Fuerst Park: 45325 Ten Mile Road Originally built in 1876, the building was moved in 2008 to its current location at Fuerst Park where it anchors the park amphitheater.

Novi Cemetery: 25445 Novi Road Many veterans are buried in the cemetery including those who served in the Revolutionary War, the War of 1812, the Civil War and WWI and WWII.

Baseline Marker: 51000 Eight Mile Road
This commemorative marker, created by Novi
artist, David Barr, describes the significance of
surveying to the early settlement of Novi and
Michigan and is placed along Baseline Road (Eight
Mile Road).

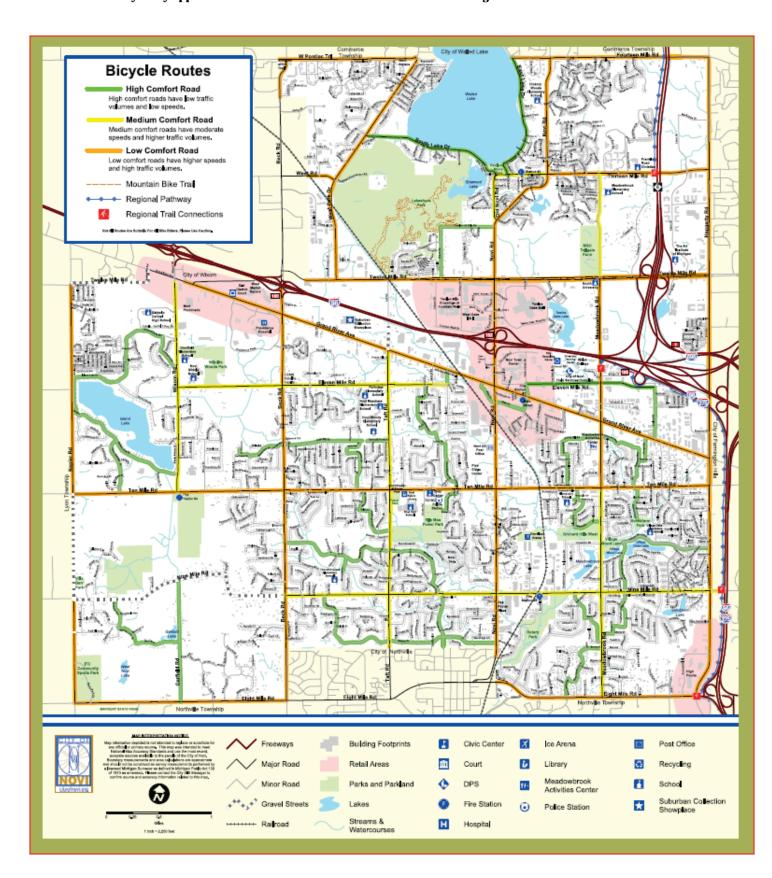
Methodist Church: 23893 Beck Road
The church was started in 1875 and dedicated in
1876. In the spring of 1997, the building was moved
to its current site on Beck Road by the Oakland
Baptist Church.

The Charles Rogers Mansion: 43180 Nine Mile Road The fireplace of the mansion features a cornerstone from the smokehouse of the Thornton farm inscribed 1877. The building is now home to Shiro, a Japanese restaurant.



Novi Public Library: 45255 Ten Mile Road
The Novi Public Library is open Monday-Thursday,
10am to 9pm, Friday and Saturday, 10am to 6pm,
and Sunday, Noon-6pm. In addition to a large
book collection, the Library offers private meeting
rooms, outdoor patio, Wi-Fi access, Read-a-Latte
café, international collections, computer lab, Teen
Stop, DVD and Blu-Ray movies, and more. Visit
novilibrary.org to learn more.

Read Box at Lakeshore Park: 601 South Lake Drive The Novi Public Library will stock a variety of books in the Read Box, May through October. The books are available for people to take, read and share.





For review only. Only applications submitted online will be considered for designation.



Lakeshore Park Mountain Bike and Multi-Use Trails

Novi's Lakeshore Park mountain bike trail consists of 10 miles of single-track that traverses a variety of terrain to satisfy both novice and experienced riders. Technical trail features, such as rock gardens, log piles, skinnies, and a pump track can be found alongside the trail throughout the system.

In addition to the mountain bike trail, Lakeshore Park also features an extensive network of wider trails suited to walking, family biking, snowshoeing, and cross-country skiing. The trail head and information kiosk is located at the south end of Lakeshore Park (601 South Lake Drive). Note that motorized vehicles are not permitted on the trails.



The Lakeshore Park Mountain Bike Trail is maintained, in part, by members of the Motorcity Mountain Biking Association. Beginners to advanced riders are invited to join group rides Tuesday evenings. Visit **mcmba.org** for more information.

A \$5 park entry fee applies to non-Novi residents June-September. An annual pass is available for \$30.





For more information regarding non-motorized transportation in Novi, visit cityofnovi.org or contact the Community Development Department at 248.347.0415.





For review only. Only applications submitted online will be considered for designation.

Just for Kids, Bicycle Safety, City of Novi, Michigan (MI)

Page 1 of 1

Government Community City Services Reference Agendas & Minutes How Do I

Bicycle Safety

The Novi Police Department wants you to have fun riding your bike and be safe too. Check out these tips for bike

ALWAYS!

- · Ride with traffio. Keep to the right of the road.

- Obey all traffic reciplations.
 Obey all traffic regulations.
 Use proper hand signals for turning or stopping.
 Stop and look both ways in order to make sure that sidewalks or streets are clear before entering a street.
 Walk your bicycle across busy streets at corners or crosswalks.
 Use proper headlights and a red tail light or reflector when riding at night

- · Show off. Keep your hands on the handlebars.
- Zigzag, race or stunt ride in traffic.
 Hitch rides on trucks or cars.

- ALWAYS wear your bike helmet and make sure your brothers and sisters do, too.
 Make a deal with your best friends to always wear your helmets when you ride together.
 Don't ride at night.

FACTS!

- . Wearing a bike helmet is the most important thing you can do to protect your brain and your life when riding a bioyole.
 Children between the ages of 5 and 14 have the highest rate of injury of all bioyole riders.
 More then 500,000 children a year go to the hospital emergency rooms of doctors' offices due to bike injuries.

For review only. Only applications submitted online will be considered for designation.

Crossing Guard Etiquette September 2005

Drivers need to be extra cautious as children return to school. Failure to stop at a school crossing when a guard is holding up a stop sign is a misdemeanor.

Parents should educate their children on the following safety tips when using a crosswalk.

Pedestrians

- Wait on the sidewalk for the Crossing Guard to stop traffic and tell you its safe to cross in the crosswalk.
 Remember the Crossing Guard is there for your safety.
- Walk, do not run, and stay between the white lines painted on the street.

Bike Riders

- Get completely off your bike before crossing the street.
- Walk your bike across the street, staying between the white lines painted on the street.
- Do not get back on your bike until you have completely crossed the street and walked over the white line painted on the sidewalk.



Drivers

- Stop for stop sign and remained stopped until the crossing guard steps onto the sidewalk.
- Once the crossing guard is on the sidewalk, look to ensure that no children remain on the roadway before proceeding.

For review only. Only applications submitted online will be considered for designation.



MEDIA RELEASE

CONTACT: Tracie Ringle, Communications Specialist (248)735-5613

FOR IMMEDIATE RELEASE

2nd Annual Bike Rodeo focuses on fun, fitness, and safety

Free event to take place on Friday, May 24

NOVI, Mich, May 3, 2013 - May is National Bike Month. In celebration, the City of Novi Parks, Recreation and Cultural Services Department, American Cycle and Fitness, and the Motor City Mountain Biking Association have partnered to offer a FREE Bike Rodeo on May 24 from 6 pm to 8pm in the north parking lot of Novi High School.

This FREE program is geared towards kids five to 12 years of age. The Bike Rodeo will include an appearance from members of the Novi Police Department and stations including Bike Inspections, Start and Stops, and Rock Dodge. Each participant will leave with a special prize from the event. Pre-registration is not required; bring a bike and helmet.

According to the League of American Cyclists, Michigan is the 12th most bike friendly state. For the past six years, the City of Novi has been recognized by the Michigan Governor's Council on Physical Fitness with a gold level Promoting Active Communities Award due, in part, to a commitment of enhancing non-motorized transportation. The City's Non-Motorized Master Plan serves as guideline for allocating resources to increase the sidewalk and pathway inventory. To date, Novi boasts more than 260 miles of non-motorized facilities.

In the case of inclement weather, the Bike Rodeo will take place inside the Novi Civic Center. To learn about more healthy activities and the Non-Motorized Transportation Plan, visit cityofnovi.org and click on the Engage! link.

###

For review only. Only applications submitted online will be considered for designation.



MEDIA RELEASE

CONTACT: Tracie Ringle, (248) 735-5613

FOR IMMEDIATE RELEASE

Fall for Novi at the annual community open house

Fall for Novi Community Open House will take place on Saturday, September 24, 11 am - 2 pm at the Novi Civic Center

NOVI, Michigan, September 16, 2011 – Everyone is invited to explore Novi – in one location. City departments, Novi Public Library, local schools, healthcare providers, and civic groups will be at the Civic Center (45175 West Ten Mile Rd., between Novi and Taft Rds.) sharing valuable information, eco-friendly tips, health screenings, and more.

Highlights of the event include:

- · Community Bike Ride and Health Walk at 10 am
- The Police Department Open House
- Fire Department demonstrations (live burn at noon)
- Beautification Commission Perennial Exchange (9 am -1 pm)
- Largest "Green Street" ever, showcasing eco-friendly options, electric car charging station, rain barrel and compost bin sale, and more
- Free refreshments
- Kid's activities

calling 248.347.0416.

The Community Bike Ride and Health Walk are FREE and begin at 10 am. Performance Bike will be on hand to inflate tires, check equipment, and provide helmet fittings. The 4-mile bike route is completely on sidewalks and will be led by Police Department personnel. The Health Walk follows a 1.4 mile route around the Civic Center Campus.

Pre-registration for the walk and ride is appreciated by

Rain Barrel and Compost bin sales will benefit the Alliance of Rouge Communities and can be pre-ordered online at cityofnovi.org and picked up at Fall for Novi. A limited number of barrels and bins will be available for purchase the day-of.





####

For review only. Only applications submitted online will be considered for designation.

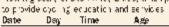
DIGITAL DETOX WEEK

in partnership with the Nexi Perary and Nexi Parks, Pecception, and Cultural Services, you're myited to delebrate events that endourage everyone to turn offscreens and "turn on life." Thank- you Community Federal Credit Union for awarding a \$1,000 grant to func these funfilled. family friendly activities



RE: CYCLING - ON THE ROAD AGAIN!

Spinior and Ly the Prient of the Navi Punit Library, Jack Man Dyke bityole instery arthus ast and urban plannan, shales the habiling story of Back Ailey Elkes, a hon-profit with a mission

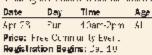


Apr 23 Tue 7-8 cm 18+
Price: From Community Event

Price: Fro Community Front Registration Begins: Fro 10 Location: Whole Meeting from Registration Ends: When Program is halled

FAMILY BIKE EVENT

The Cight Mike and Novi Public Library
have gooding of the Londy and to enjoy a
historic looning to Cally of Novi Society
historic looning to Cally of Novi Society
historic part on thick three by
Thialing contributions could be



Location: Front Looby Registration Ends: When Program is Filled



Beelfickly pair so is stack up against other families in our first even fliptionary prawloof. Other games are also available

Date Day Time Age
Apr 29 Mon 7-8pm Al
Price: Free Community Event
Registration Begins: 15: 40
Location: Whole Meeting Plans

Registration Ends: When Program is Filled

A FAMILY THAT READS TOGETHER -BOOK DISCUSSION

There is no high quite as a well as resulting a finish eigenes.

Join us for a discussion and activities related to **The Minaculous Journal** or Edward Tulane by Kate Ditamil of Loon registration each family will receive a doby of the book.

Date Day Time Age May 1 Wed 7-Som 7 and up

Price: Free Community Event Registration Begins: Co: 10 Location: White Meeting Richm

Registration Ends: When Higgram is Hilled

FAMILY STORY TIME

Enjoy stones read by local Rotary members, along with music and a graft



Registration Begins: Sec 10 Location: Whole Meaning Room Registration Ends: When Program is Filled

DECORATE YOUR OWN KITE

Prepare the the stream of Kile Free water cycle township on time 2. Describely are well suctions as to be set of the test and are commented to the safety.

Date	Day	Time	Grade
May 4	8.4	4 Som	Ran Lui

Price: Thee Community Event Registration Begins: Dec 20 Location: While Meeting Dhomi


Registration Ends: When Program is Filled



Family







For review only. Only applications submitted online will be considered for designation.



NOVI PARKS MEMORIAL DAY PARADE - YOUTH BIKE RIDERS

Kids – show your Novi community pride and spirit! Join Novi Parks' Annual Memorial Day Parade as a bike rider. Decorate your bike with streamers, crepe paper, balloons and American flags - be creative! This great community event takes place on May 30, 2011. Novi Parks promotes, celebrates, encourages and calls to attention to the environmental, physical, and social benefits of bicycling.

GET YOUR BIKE READY NOW

Get your bike tuned up ahead of time at one of the local bike shops in the area. This is a busy time of year for the bike shops so please try to get your bike tuned up early.

BIKE DECORATION

Decorate your bike with red, white and blue streamers, crepe paper, balloons and American flags - be creative and ensure the decorations still allow you to ride safely. Please do not use any decorations that will block your child's view of the road or other parade participants.

START/FINISH

Meet at Holly Hill Village Plaza at 9:30 am. Holly Hill is located at 39555 W 10 Mile Rd S side 10 Mile, W of Haggerty Novi, Michigan 48375. The parade begins at 10:00 am. Look for the signs directing you to the Kids Bike Parade round-up area. We will proceed as a group down the parade route. The parade ends at the Novi Civic Center. No pre-registration is required.

PARADE ROUTE

The parade route begins at Karim Boulevard and continues westbound to the Novi Civic Center and City Hall. Parade route = 2.41 miles.

RULES

Bike riders are required to wear a helmet and be escorted by a parent or designated guardian during the parade. Please see the attached safe cycling information provided by the Novi Police Department.

BE PREPARED

Stay hydrated. Bring a water bottle to use along the route.



SPECTATORS

The two-mile parade route begins at Karim Boulevard and travels west along Ten Mile Road and continues to the Novi Civic Center. Bring a chair and a cheering section for these youngsters.

MEMORIAL DAY VETERANS CEREMONY

Join us at the end of the parade for a special ceremony honoring area veterans at the Novi Civic Center. At the ceremony, we will honor all veterans present with a wreath laying ceremony including patriotic music and speeches by the Mayor of Novi – David Landry and Rick Anderson, the Director of the Great Lakes National Cemetery in Holly, MI.

MORE INFORMATION

Contact Matt Ostermeyer, Recreation Supervisor – Parks, Recreation and Cultural Services at 248-347-0474 or at mostermeyer@cityofnovi.org.

Safety Town Discount Day Eligible

Safety Town is designed to teach children 4-6 years old about all areas of safety. Under the guidance of a teacher, an aide and volunteers, (5 to 1 staff ratio), the children will learn safe practices through simulated, real life situations in our "mini-town." Daily activities include songs, poems, art projects and stories. The experts will visit us to help us learn more about traffic, bike, fire, playground and bus safety. Each child will receive a t-shirt and bike helmet. Parents are asked to stay and attend a 30 minute orientation on the first day. Children must be 4 years old before June 1, 2013 and cannot be 7 years years old before August 1, 2013. Choose the session that fits your summer schedule! Each session consists of 8 classes.

Registration Deadline: 7 days prior to camp start date Location: Walled Lake Community Education Center

Instructor: Karen Nagy and Linda McLaren

Minimum campers: 20 – Maximum campers: 50

Class #: SC13250	Session(s): 8
Instructor: Nagy/McLaren	Location: CEC
Mon-Thurs: 6/17-6/20 AND 6/24-6/27	9:00am-11:30am
Fee: \$115	Ages: 4-6
Class #: SC13251	Session(s): 8
Instructor: Nagy/McLaren	Location: CEC
Mon-Thurs: 7/8-7/11 AND 7/15-7/18	9:00am-11:30am
Fee: \$115	Ages: 4-6
Class #: SC13252	Session(s): 8
Instructor: Nagy/McLaren	Location: CEC
Mon-Thurs: 7/22-7/25 AND 7/29-8/1	9:00am-11:30am
Fee: \$115	Ages: 4-6

