

## WALKABLE NOVI COMMITTEE

AGENDA July 16, 2020 at 5:30 p.m. Zoom Electronic Meeting Platform

(248) 347-0475

- Members: Julie Maday, Brent Ferrell, Justin Fischer, Andrew Mutch, Salene Riggins and Brian Smith
- Staff Support:Lindsay Bell, Senior Planner, Community Development<br/>Barbara McBeth, City Planner, Community Development<br/>Madeleine Kopko, Planning Assistant, Community Development<br/>Jeff Muck, Director of Parks, Recreation and Cultural Services<br/>Rebecca Runkle, Plan Review Engineer

### ROLL CALL

### APPROVAL OF AGENDA

### MATTERS FOR DISCUSSION

a. Discussion of Draft Top 20 segments for Annual Non-Motorized Prioritization Update

### STAFF UPDATES

- 1. Planning Update
  - a. Completed and Scheduled Projects
  - b. 2019-20 Pedestrian/Bike Accidents in Novi
- 2. Engineering Update
  - c. Active Non-Motorized Project Portfolio for Engineering Division
- 3. Parks, Recreation and Cultural Service Update

### AUDIENCE PARTICIPATION

### COMMUNICATIONS

ADJOURN

## MEMORANDUM

CITY OF	TO:	WALKABLE NOVI COMMITTEE
	FROM:	LINDSAY BELL, SENIOR PLANNER
	SUBJECT:	ANNUAL NON-MOTORIZED PRIORITIZATION: TOP 20 SEGMENTS
NOVI	DATE:	JULY 9, 2020
cityofnovi.org		

This memo provides a brief summary of documents included in the packet for Walkable Novi Committee meeting on July 16, 2020. As we have had to adapt to changing circumstances in light of COVID-19 and staffing, the committee has missed two if it's scheduled meetings this year. The annual implementation status update typically reviewed by the committee will not be completed this year. Instead we will move ahead to review the annual prioritization of sidewalk and pathway segments. The following documents are included in the packet:

- 1. A list of all sidewalks that have been completed in the previous year by the city or as part of private development projects.
- 2. A list is included of projects that are either scheduled for construction, under construction or are approved as part of site plan reviews. Site plans which are at the final stamping set approval phase are selected for this list. These segments are removed from the master list that is rated for rankings.
- 3. A table describing each of the Tier 1 and Tier 2 categories.
- A table that lists the draft Top 20 segments. Three new segments made it to Top 20. The remainder of them carried over from last year.
- 5. A map showing the locations of the 2020 top 20 segments.
- 6. The master spreadsheet for all missing segments within City of Novi.
- 7. A list of pedestrian and bicycle accidents from July 1, 2019 to June 30, 2020 provided by the City of Novi Police Department.
- 8. A snapshot of the 8 sidewalk/pathway projects included in the 2020 Capital Improvement Program.
- 9. A memo and associated documents providing updates on public sidewalk projects in design or construction from the city's Project Engineer.

If the Committee approves the draft Top 20, staff will complete the draft report and present at the next Walkable Novi Committee meeting (date to be determined at the upcoming meeting).

Segment Item #	Section #	Туре	Side of Street/ Other	Location	From	То	Segment Length (ft.)
City Projects	S						
52c (part)	20	S	South	Eleven Mile	Bosco Park e	entrance	375
53	20	S	West	Beck Road	Bosco Park	(City Project)	1150
102b (part)	30	Р	North	Nine Mie	ITC Pathway	/	487
98b	30	Р	North	Nine Mie	ITC Pathway	1	830
Off-Road	20-29	Р		ITC Pathway	9 Mile to 11	Mile	10,423
						2019-20 City of Novi Total	13,20
Private Deve	elopment Pro	jects					-
1a (part)	1	S	South	Fourteen Mile	Berkshire E-S	upply	637
18a (part)	11	S	north	Twelve Mile	Novi Senior	Living	322
20b (part)	12	S	West	Haggerty Road	Hillside Offic	e Park	450
62	22	S	North	Ten Mile	Emerson Pa	rk off-site boardwalk	383
64 (part)	22	S	East	Taft Road	Heritage Wo	pods	200
74 (part)	24	S	East	Seeley Road	Novi Tech 6	& 7	317
41 (part)	17	S	East	Wixom Road	Villas at Stor	nebrook	115
166	4	Р	North	West Road	46860 West	Road	354
		•		•		2019-20 Development Total	2,7

## TABLE 2.2: 2020-21 Non-Motorized Improvements under construction or scheduled for construction (at time of report)

Segment Item #	Section #	Туре	Side of Street/ Other	Location	Description	Segment Length (ft.)
-------------------	-----------	------	-----------------------------	----------	-------------	-------------------------

### **City Projects**

39	17	S	West	Beck Road	City Project	363
43	18	S	West	Wixom Road	City/Catholic Central Project	644
45	18	S	South	Twelve Mile Road	Northwest Neighborhood Park (Parks project)	332
120a*	36	S	West	Haggerty	City Project (Eight Mile to Orchard Hill)	1390
120b*	36	S	West	Haggerty	City Project (Orchard Hill to High Point)	375
120c*	36	S	West	Haggerty	City Project (High Point to Nine Mile)	600
32b	15	S	west	Novi Rd.	MDOT (I-96 south side)	723
33	15	S	west	Novi Rd.	MDOT (Crescent)	840
70	23	Р	West	Meadowbrook	City Project (between Grand River and Eleven Mile)	961
60	22	Р	South	Eleven Mile	City Project (Clark-Creek Crossing)	244
51	20	S	North	Ten Mile	City Project (Dinser to Woodham)	1780
78c	24	Р	South	Grand River	City Project (Olde Orchard to Karim)	279
					2020-21 City of Novi Total	8,53
Private Deve	elopment Pro	jects				
2a (part)	1	S	West	Haggerty	Berkshire E-Supply	808
1a (part)	1	S	South	Fourteen Mile	Speedway	134
2a (part)	1	S	West	Haggerty	Speedway	111
68	23	S	South	Grand River	Jaguar	345
77 (part)	24	S	West	Haggerty Road	Suburban Toyota	1031
88 (part)	26	S	North	Nine Mile	Woodbridge Park	502
31b (part)	16	Р	South	Twelve Mile	Amson-Nassar Spec Building	495
17 (part)	11	S	East	Old Novi Road	Lakeview	475
102b	30	S	North	Nine Mile	Terra	469
98b (part)	29	S/P	North	Nine Mile	Terra	787
	I	1	1		2020-21 Development Total	5,15

TABL	.E 3.2: DR	AFT 202	20-202	1 Top 20	Priority Pathway and	l Sidewalk Segments i	ncluding deferred seg	ments		
Overall Segment Rank	Segment Item #	Section #	Type	Side of Street	Location	From	То	# of Pieces in Segment	Segment Length (ft.) excluding Developer Planned & Completed pieces	Projeted CIP Year
1	80b	24	S	north	Ten Mile	Meadowbrook	Willowbrook Estates	1	198	
2	81a	25	Р	south	Ten Mile	Meadowbrook	Willowbrook	1	2,530	21-22
3	38	16	S	east	Beck	Grand River	Eleven Mile	1	2,234	
3	18a	11	S	north	Twelve Mile	Twelve Oaks	Meadowbrook	2	2,613	
5	81b	25	Ρ	south	Ten Mile	Willowbrook	Haggerty	3	2,750	21-22
6	90	26	Ρ	south	Ten Mile	Novi Road	Chipmunk Trail	1	2,400	25-26
7	99a	29	Р	south	Ten Mile	Wixom	400' E of Lynwood	2	2,739	25-26
8	93b	27	S	north	Nine Mile	Plaisance	Taft	2	619	
9	66	23	Ρ	south	Grand River	Sixth Gate	Main Street	2	293	
10	93a	27	S	north	Nine Mile	Novi Rd.	Plaisance	1	1,122	
11	68	23	Ρ	south	Grand River	Funeral Home	Meadowbrook	1	457	
12	58a	21	S	east	Beck	Ashley	Cider Mill	1	1,228	
12	58b	21	S	east	Beck	Cider Mill	Sierra	1	2,553	
14	84a	25	S	east	Meadowbrook	Ten Mile	Chattman	1	2,323	
15	18b	11	S	north	Twelve Mile	Novi Rd.	Twelve Oaks	1	2,027	
15	84b	25	S	east	Meadowbrook	Nine Mile	Chattman	1	2,380	
17	82b	25	S	west	Haggerty	Pavilion Ct Apartments	Nine Mile	1	539	
18	153	36	S	east	Haggerty	City limits	Taco Bell	1	501	
19	21a	13	Ρ	south	Twelve Mile	Meadowbrook	Energy Way	2	3,451	
20	52a	20	Ρ	south	Eleven Mile	Wixom	E side ITC Corridor	1	2,566	
21	72	23	Ρ	north	Grand River	Town Center	Amstaff building	1	677	
21	121a	36	Р	South	Nine Mile	Meadowbrook	Sunrise	1	2,899	

Legend S= 6 ft. sidewalk P= 8 ft. pathway

Segments with pathways or sidewalks on most of the opposite side of the street - note that these segments may be critical for system connectivity & must be analyzed separately for connectivity

Segments which involve a highway crossing or a railroad crossing

Short Segments

CIP Budget Year

Segments included in last years Top 20

Deferred

### TABLE 3.1: Tier and Tier 2 Categories

All proposed adjacent to road pathway & sidewalk segments are reviewed against a set of Tier 1 criteria & assigned points based on the segment's potential service benefits to the citizens of the City, the segments are ranked by the Tier 1 points & the segments receiving the top 20 points are assigned Tier 2 points

### **TIER 1 CATEGORIES**

1

2

### **BICYCLE & PED. ACCIDENTS**

(intersection accidents only included when sidewalk or pathway connection is missing)

- 5 = 1 accident; 10 = 2 accidents; 15 = 3 accidents
- 20 = 4 or more accidents

#### TRAFFIC SAFETY

Each segment is weighted based on the Counts. The values are then multiplied by a multiplier based on respective speed limits to get the final rating

TRAFFIC COUNTS	
(ADT) 2010 Non-Motorized MP	TRAFFIC SPEED
0 = <10K  ADT	< 30 mph = x 1
5 = 10K-20K  ADT	35-40 mph= x 1.2
	>=45 mph = x 1.5
10 = >20K ADT	1

#### ACCESS TO SCHOOLS

All three categories are grouped into one to simplify and avoid double counts.

Final rating would be based on number of schools with the same criteria. i.e. # elem & intermediate schools w/in 1 mile and so on)

3 4.5 = 1 school 9 = 2+ schools

	(# elem & intermediate schools w/in 1 mile )	(# middle & high schools w/in 2 miles)	(# private schools over 100 students w/in 2 miles)
	$\begin{array}{l} 4.5 = 1 \text{ school} \\ 9 = 2 + \text{ schools} \end{array}$	4.5 = 1 school 9 = 2+ schools	4.5 = 1 school 9 = 2+ schools
4	ACCESS TO PARKS (# w/in 1 mile) 6 = 1 park; 12 = 2+ parks		
5	ACCESS TO HOTELS # hotels w/in 1 mile) 2 = 1 Hotel; 4 = 2+ Hotels		
6	ACCESS TO SHOPPING (# shopping areas w/in 1 mile) 3.5 = 1 shopping area; 7 = 2+ sho	pping areas	
8	ACCESS TO PLACES OF WORSHIP (# places of worship w/in 1 mile) 2= 1 places of worship; 4 = 2+ places of worship		

9	CONNECTED TO NEIGHBORING SIDEWALK/ REGIONAL TRAIL SYSTEM 7 = connected to neighboring sidewalk system 14 = connected to regional trail system
10	<b>POPULATION SERVED</b> 0 = low density; 8 = medium density; 16 = high density
11	<b>SEGMENT COMPLETION</b> $5 = \frac{1}{2}$ to 1 mile; 10 = 1 to 2 miles; 15 = over 2 miles
12	<b>CONSIDERABLE PUBLIC INTEREST</b> 5 = top 15 survey responses, resident petitions & documented segments requested by groups & govt agencies
13	NON-MOTORIZED MASTER PLAN 20 = initial investment 15 = major corridor
TIER	2 CATEGORIES (only Top 20 Tier 1 segments receive tier 2 points)
1	EASE OF CONSTRUCTION (easy/hard) 0 = hard; 8 = medium hard; 16 = easy
2	<b>RIGHT-OF-WAY AVAILABILITY</b> (based on % available) 0 = 0%; 4.5 = 25%; 9 = 50%; 13.5 = 75%; 18 = 100%
3	OTHER FUNDING SOURCES (based on % available) 0 = 0%; 4.5 = 25%; 9 = 50%; 18 = 80%+
4	<b>OPPOSITE SIDE SIDEWALK OR PATHWAY</b> (road < 12,000 ADT & 35 mph < existing or planned with higher priority ranking) -20 = complete section link ; -10 = one direction section link
5	PRIVATE DEVELOPMENT POTENTIAL (Positive Points) 8 = little potential

- 4 = partial potential within 10 years 2 = dev potential within 10 years 0 = SP submitted 5

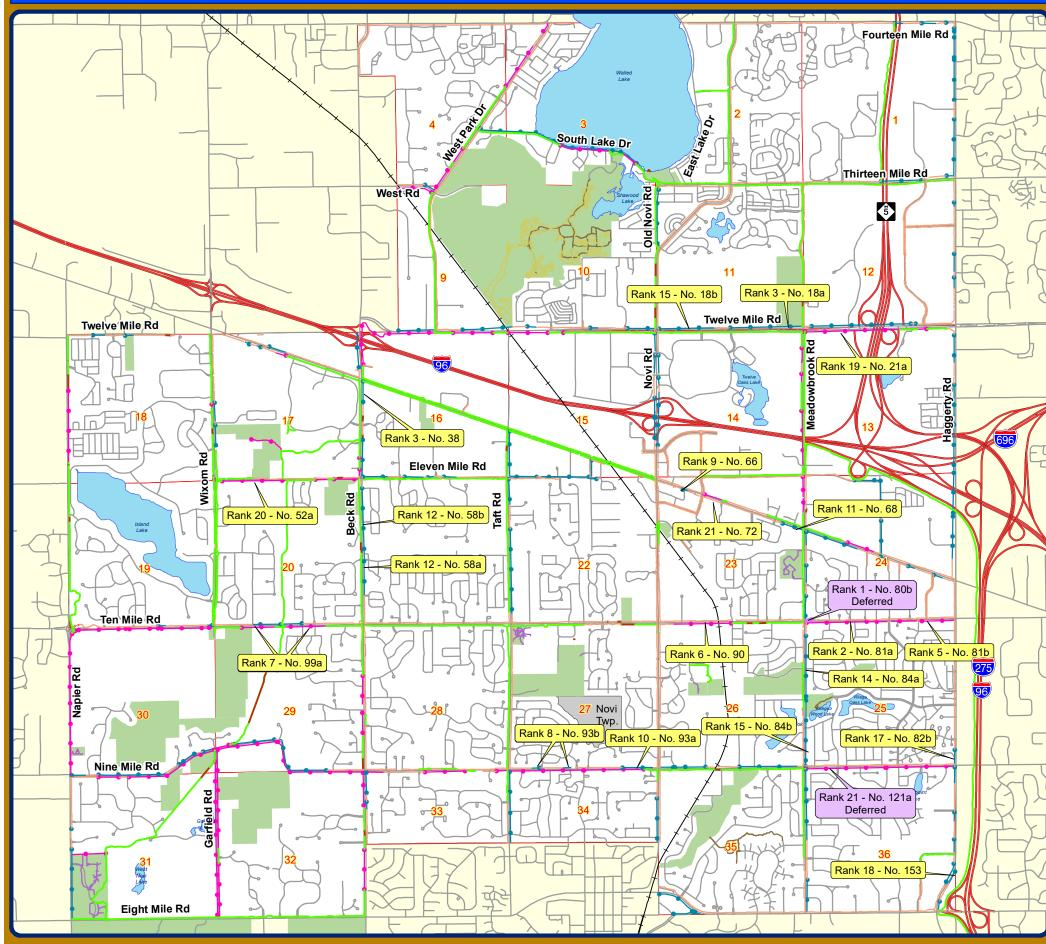
### EVIDENCE OF EXTENSIVE PEDESTRIAN USE

0 = No Evidence 10 = Worn Path

6

\* This a new category added last year based on previous discussions. Engineering department will perform site visits to identify if pedestrians are using the unbuilt paths.

## Map 2: 2020-2021 Top 20 Priority Pathway and Sidewalk Segments



- --- Proposed Sidewalk

- Unpaved Trail

Map Author: Jon Gartha Date: July 9, 2020 Project: 2020 Non-Motorized Update Version #: 1.0

### **MAP INTERPRETATION NOTICE**

Map information depicted is not intended to replace or substitute for any official or primary source. This map was intended to meet National Map Accuracy Standards and use the most recen accurate sources available to the people of the City of Novi Boundary measurements and area calculations a ot be construed as survey measu icensed Michigan Surveyor as defined in Michigan of 1970 as amended. Please contact the City GIS Manager to confirm source and accuracy information related to this map.

## **Annual Non-Motorized Prioritization:** 2020-2021 Update

## **Deferred Segments**

## **Existing Sidewalks and Pathways**

- **Existing Sidewalk**
- **Existing Pathway**

## **Future Sidewalks and Pathways**

Proposed Pathway

## **Existing Off Road Paths & Trails**

- Paved Path
- Mountain Biking Trail
- Railroads Adjoining Novi



## **City of Novi**

**Dept. of Community Development** City Hall / Civic Center 45175 W Ten Mile Rd Novi, MI 48375 cityofnovi.org





2020 MA	STER LIST OF	MISSIN	NG PA	THWAY	' & SIDEWALK SEG	GMENTS, MAJOR F	ROADS									TI	ER 1 CATEGORI Criteria Points							
N	OF DVI novi.org								oer Planned & Completed Pieces		BICYCLE & PEDESTRIAN ACCIDENTS (Intersection accidents only included when sidewalk or pathway connection is missing (1/98 to 9/14)	<b>TRAFFIC SAFETV</b> (ADT) 2010 Non- Motorized MP & Traffic Speed	ACCESS TO SCHOOLS (# elem & intermediate schools within 1 mile ); (# middle & high schools within 2 miles); (# private schools over 100 students within 2 miles)	ACCESS TO PARKS (# within 1 mile)	ACCESS TO HOTELS (# withing 1 mile)	ACCESS TO SHOPPING (# shopping areas within 1 mile)	ACCESS TO PLACES OF WORSHIP (# places of worship within 1 mile)	CONNECTED TO NEIGHBORING SIDEWALK/ REGIONAL TRAIL SYSTEM	POPULATION SERVED	SEGMENT COMPLETION	CONSIDERABLE PUBLIC INTEREST	NON-MOTORIZED MASTER PLAN		
OVERALL SEGMENT RANK	Segment Item #	Section #	S= 6 ft. sidewalk P= 8 ft. pathway	Side of Street	Location	Fom	<u>0</u>	# of Pieces in Segment	Segment Length (ft.) excluding Developer	CIP Budget Year	5 points = 1 accident 10 = 2 accidents 15 = 3 accidents 20 = 4 or more accidents	0 = <10K ADTs", 5 = 10K-20K ADTs 10 = >20K ADTs Then multiplied by 1<35mph, 1.2 for 35- 40mph & 15 for 245	4.5 = 1 school 9 = 2+ school	6 = 1 park 12 = 2+ parks	7 = 2+ hotel	3.5 = 1 shopping area 7 = 2+ shopping	2 = 1 places of worship 4 = 2+ places of worship	y 7 = connected to neighboring sidewalk system 14 = connected to regional trail	0 = low density 7 = medium density 14 = high density	5 = 1/2 to 1 mile 10 = 1 - 2 mile 15 = over 2 miles	5 = top 15 survey responses, resident petitions & documented segments requested by groups & govt agencies	20 = initial investment 15 = major corridor	TOTAL TIER 1 POINTS	TIER 1 RANKING
1	80b	24	s	north	Ten Mile	Meadowbrook	Willowbrook Estates	1	198		10	7.5	9	6	0	0 7	, 4	0	) 14	L 15	5	20	97.5	1
2	81a	25	Р	south	Ten Mile	Meadowbrook	Willowbrook	1	2,530	21-22	20	7.5	9	0	0	7 7	, 4	ں 0	) 14	ι ε	5	20	91.5	2
3	38	16	s	east	Beck	Grand River	Eleven Mile	1	2,234		15	15	9	12	2 2	2 3.5	i C	) 14	۱ <del>،</del>	7 10	0	0	87.5	3
3	18a	11	s	north	Twelve Mile	Twelve Oaks	Meadowbrook	2	2,613		10	7.5	9	12	2 4	4 7	. 2	2 14	l 7	7 15	0	0	87.5	3
5									2,750	21-22	20	7.5	4.5	0	0 0	0 7	. 4	ı 0	) 14	L 5	5	20	87	5
6	81b 90	25 26	P P	south south	Ten Mile Ten Mile	Willowbrook Novi Road	Haggerty Chipmunk Trail	3	2,400	25-26	5	7.5	0	6	6 0	0 7	· 4	۰ ۱	) 14	L 15	5	20	83.5	6
7	99a	29	Р	south	Ten Mile	Wixom	400' E of Lynwood	2	2,739	25-26	5	7.5	0	0	) 0	0 3.5	5 4	14	1 7	7 15	5	20	81	7
8	93b	27	s	north	Nine Mile	Plaisance	Taft	2	619		10	C	4.5	6	6 0	3.5	i c	) 0	) 14	15	5	20	78	8
9	66	23	Ρ	south	Grand River	Sixth Gate	Main Street	2	293		15	7.5	9	6	i 4	4 7	, c	0 0	) 14	15	0	0	77.5	9
10			-						1,122		10	C	0	6	6 0	7 7	, c	0	) 14	15	5	20	77	10
11	93a 68	27 23	S P	north south	Nine Mile Grand River	Novi Rd. Funeral Home	Plaisance Meadowbrook	1	457		10	7.5	4.5	0	2	2 7	. 2	2 14	14	L 15	0	0	76	11
12	58a	21	s		Beck	Ashley	Cider Mill	1	1,228		0	7.5		6	6 0	0 3.5	; C	) 14				0	74	12
12	58b	21	s	east	Beck	Cider Mill	Sierra	1	2,553		0	7.5	9	6	6 0	0 3.5		) 14	14	l 15	5	0	74	12
14	84a	25	s	east	Meadowbrook	Ten Mile	Chattman	1	2,323		0	6	9	0	) 0	0 7	. 4	ı 0	) 14	ч <del>с</del>	5	20	70	14
15	18b	11	s		Twelve Mile	Novi Rd.	Twelve Oaks	1	2,027		10	7.5	4.5	12	2 4	4 7	· 2	2 0	) 7	7 15	0	0	69	15
15	84b	25	s	east	Meadowbrook	Nine Mile	Chattman	1	2,380		0	5	9	0	0	7	. 4	ı 0	) 14	ι <del>ε</del>	5	20	69	15
17	82b	25	s		Haggerty	Pavilion Ct Apts	Nine Mile	1	539		10	15	0	0	) 4	4 0	4	۰ ٥	) 14	15	5	0	67	17
18	153	36	s	east	Haggerty	City limits	Taco Bell	1	501		10	15	0	0	) 0	0 3.5	; C	) 14	14	L 10	0	0	66.5	18
19	21a	13	Р	south	Twelve Mile	Meadowbrook	Energy Way	2	3,451		20	7.5	9	6	5 2	2 0	2	2 7	7	7 5	0	0	65.5	19

2020 MA	STER LIST OF	MISSIN	IG PA	ATHWA'	Y & SIDEWALK SEC	GMENTS, MAJOR	ROADS										R 1 CATEGORIE Criteria Points	S						
N	OV fnovi.org								per Planned & Completed Pieces		BICYCLE & PEDESTRIAN ACCIDENTS (Intersection accidents only included when sidewalk or pathway connection is missing (1/98 to 9/14)	TRAFFIC SAFETY (ADT) 2010 Non- Motorized MP & Traffic Speed	ACCESS TO SCHOOLS (# elem & intermediate schools within 1 mile ); (# middle & high schools within 2 miles); (# private schools over 100 students within 2 miles)	ACCESS TO PARKS (# within 1 mile)	ACCESS TO HOTELS (# withing 1 mile)	ACCESS TO SHOPPING (# shopping areas within 1 mile)	ACCESS TO PLACES OF WORSHIP (# places of worship within 1 mile)	Connected to Neighboring Sidewalk/ Regional Trail System	POPULATION SERVED	SEGMENT COMPLETION	CONSIDERABLE PUBLIC INTEREST	NON-MOTORIZED MASTER PLAN		
OVERALL SEGMENT RANK	Segment Item #	Section #	S= 6 ft. sidewalk P= 8 ft. pathway	Street	Location	From	2	# of Pieces in Segment	Segment Length (ft.) excluding Developer	CIP Budget Year	5 points = 1 accident 10 = 2 accidents 15 = 3 accidents 20 = 4 or more accidents	0 = <10K ADTs*, 5 = 10K-20K ADTs 10 = >20K ADTs Ihen multiplied by 1<35mph, 1.2 for 35- 40mph & 1.5 for >=45	4.5 = 1 school 9 = 2+ school	6 = 1 park 12 = 2+ parks	7 = 2+ hotel	3.5 = 1 shopping area 7 = 2+ shopping	2 = 1 places of worship 4 = 2+ places of worship	7 = connected to neighboring sidewalk system 14 = connected to regional trail	0 = low density 7 = medium density 14 = high density	5 = 1/2 to 1 mile 10 = 1 - 2 mile 15 = over 2 miles	5 = top 15 survey responses, resident petitions & documented segments requested by groups & govt agencies	20 = initial investment 15 = major corridor	TOTAL TIER 1 POINTS	TIER 1 RANKING
20	52a	20	Ρ	south	Eleven Mile	Wixom	E side ITC Corridor	2	2,566		0	0	9	12	2	3.5	2	14	7	10	5	0	64.5	20
21	72	23	Ρ	north	Grand River	Town Center	Amstaff building	1	677		10	7.5	0	6	4	7	0	0	14	15	0	0	63.5	
21	121a	36	Ρ		Nine Mile	Meadowbrook	Sunrise	1	2,899		5	0	4.5	6	0	0	4	0	14	5	5	20	63.5	
23	64	22	S	east	Taft	Ten Mile	Eleven Mile	2	4,218		5	0	9	12	2	0	4	0	14	10	5	0	61	
24	97b 41	29 17	P S		Beck	Cheltenham	Iriquois	1	1,059 1,401		15	7.5	4.5	0	0	3.5		14	3.5	5	0	0	60.5	
25 25	168	17	P		Wixom Novi Rd.	Target across 96	Deerfield Elementary Chick fil A	2	2,100		5	ə 15	9	12	2	3.5	0	0	3.0	15	5		60 60	
25		36	s						1,075		5	0	0	12	- 0	0	4	0	14	0	5	20	60	
25	119a 119c	36	s		Meadowbrook Meadowbrook	Nine Mile Eight Mile	Singh Blvd N of Llewelyn	1	1,191		5	0	0	0	2	0	4	0	14	10	5	20	60	
29	6a	4	P	-	West Park	Pontiac Trail	45182 West Park Dr	1	418		20	0	4.5	0	0	3.5	2	0	14	10	5	0	59	
29	6b	4	Р	west	West Park	45182 West Park Dr	Bristol Corners	1	1,780		20	0	4.5	0	0	3.5	2	0	14	10	5	0	59	29
31	79a	24	s	east	Meadowbrook	Ten Mile	Clermont Ave	1	526		10	6	4.5	0	0	7	4	0	7	15	5	0	58.5	31
31	79b	24	s	east	Meadowbrook	Clermont Avenue	Scarborough Lane	1	661		10	6	4.5	0	0	7	4	0	7	15	5	0	58.5	31
31	79c	24	s	east	Meadowbrook	Scarborough Lane	Grand River		872		10	6	4.5	0	0	7	4	0	7	15	5	0	58.5	31
34	44	18	Ρ	east	Napier	Knights Bridge	Island Lake	1	2,626		10	0	0	6	0	0	0	0	7	15	0	20	58	34
35	121b	36	Ρ	south	Nine Mile	Sunrise	Haggerty	1	2,482		5	0	4.5	0	0	0	4	0	14	5	5	20	57.5	35
36	88	26	s	north	Nine Mile	Heslip	Shiro	1	1,066		10	0	0	12	0	7	4	0	14	10	0	0	57	36
36	32a	15	s	west	Novi Rd.	Twelve Mile	West Oaks	2	1,347		15	15	0	6	4	7	0	0	0	5	5	0	57	36
36	52b	20	Ρ	south	Eleven Mile	Oberlin	Bosco	1	481		0	0	9	12	0	0	0	14	7	10	5	0	57	36
39	51	20	S	north	Ten Mile	Dinser	Woodham	1	1,799	20-21	0	7.5	0	6	0	0	2	14	7	15	5	0	56.5	39

	2020 MA	STER LIST OF	MISSIN	IG PA	THWAY	& SIDEWALK SEG	GMENTS, MAJOR F	ROADS									TII	ER 1 CATEGORI Criteria Points							
1000000000000000000000000000000000000	N									Planned & Completed		k PEDESTRIAN ACC on accidents onl when sidewalk or on is missing (1/98	<b>TRAFFIC SAFETV</b> (ADT) 2010 Non- Motorized MP & Traffic Speed	ACCESS TO SCHOOLS (# elem & intermediate schools within 1 mile ): (# middle & high schools within 2 miles): (# private schools over 100 students within 2 miles)	IO PARKS(# within 1	ACCESS TO HOTELS (# withing mile)	ACCESS TO SHOPPING shopping areas within 1	ACCESS TO PLACES OF WORSHIP (# places of worship within 1 mile)	connected to neighboring sidewalk/ regional trail system	POPULATION SERVED	SEGMENT COMPLETION	CONSIDERABLE PUBLIC INTEREST	NON-MOTORIZED MASTER PLAN		
Note Note<	SEGMENT		Section #	sidewalk P=	Side of Street	Location	From	2	of	Segment Length (ft.) excluding Develor	Budget	accident 10 = 2 accidents 15 = 3 accidents 20 = 4 or more	ADTs", 5 = 10K-20K ADTs 10 = >20K ADTs Then multiplied by 1<35mph, 1.2 for 35- 40mph &	4.5 = 1 school	12 = 2+	3.5 = 1 hotel 7 = 2+	3.5 = 1 shopping area 7 = 2+	2 = 1 places of worship 4 = 2+ places	7 = connected to neighboring sidewalk system 14 = connected	density 7 = medium density 14 = high	mile 10 = 1 - 2 mile 15 = over 2	survey responses, resident petitions & documented segments requested by groups & govt	investment 15 = major	TOTAL TIER 1 POINTS	TIER 1 RANKING
1 1	40	115	34	S	west	Novi Rd.	Timber Ridge develop	City Limits	1	1,591		5	5 7.5	4.5	6	0	) 7	C	0	) 14	L 10	0 0	0	54	40
118 10 <td>40</td> <td>30a</td> <td>14</td> <td>Ρ</td> <td>west</td> <td>Meadowbrook</td> <td>26901 Meadowbrook</td> <td>41500 Gardenbrook Rd(I-9</td> <td>90 1</td> <td>2,034</td> <td></td> <td>5</td> <td>6</td> <td>9</td> <td>6</td> <td>4</td> <td>7</td> <td>C</td> <td>) 7</td> <td>, c</td> <td>) 10</td> <td>0 0</td> <td>0</td> <td>54</td> <td>40</td>	40	30a	14	Ρ	west	Meadowbrook	26901 Meadowbrook	41500 Gardenbrook Rd(I-9	90 1	2,034		5	6	9	6	4	7	C	) 7	, c	) 10	0 0	0	54	40
1       1 <th1< th=""> <th1< th=""> <th1< th="">     &lt;</th1<></th1<></th1<>	42	119b	36	s	east	Meadowbrook	Singh Blvd	N of Llewelyn	1	1,438		5	ō 0	0	0	0	0 0	4	۰ ٥	) 14	l e	5	20	53	42
44       57       68       647       68       64 <t< td=""><td>42</td><td>25a</td><td>13</td><td>S</td><td>west</td><td>Haggerty</td><td>Twelve Mile</td><td>Novi Research Park</td><td>1</td><td>1,019</td><td></td><td>0</td><td>) 7.5</td><td>4.5</td><td>0</td><td>2</td><td>2 0</td><td>C</td><td>0 0</td><td>) 14</td><td>۱ E</td><td>i 0</td><td>20</td><td>53</td><td>42</td></t<>	42	25a	13	S	west	Haggerty	Twelve Mile	Novi Research Park	1	1,019		0	) 7.5	4.5	0	2	2 0	C	0 0	) 14	۱ E	i 0	20	53	42
4 100 17 5 wed Beck and Gran River Book 10 1 1.1.14 0 1.1.14 0 1.1.14 0 1.1.14 0 1.1.14 0 1.1.14 0 1.1.14 0 1.1.14 0 1.1.14 <	42	25b	13	S	west	Haggerty	Novi Research Park	section line	1	3,167		0	) 7.5	4.5	0	2	2 0	C	0 0	) 14	۱ E	i 0	20	53	42
100         10         0	45	150	17	s	north	Grand River	Sams Way	Providence	2	681		0	7.5	0	6	2	2 7	C	0 0	0 0	) 15	5 O	15	52.5	45
417716Pext9ext/9 <td>46</td> <td>169</td> <td>17</td> <td>s</td> <td>west</td> <td>Beck Road</td> <td>Grand River</td> <td>across I-96</td> <td>1</td> <td>1,314</td> <td></td> <td>5</td> <td>5 15</td> <td>0</td> <td>0</td> <td>0</td> <td>) 7</td> <td>C</td> <td>0 0</td> <td>0 0</td> <td>) 5</td> <td>5 5</td> <td>15</td> <td>52</td> <td>46</td>	46	169	17	s	west	Beck Road	Grand River	across I-96	1	1,314		5	5 15	0	0	0	) 7	C	0 0	0 0	) 5	5 5	15	52	46
45666	46	176	16	Ρ	south	Twelve Mile	46675 Twelve Mile R	l-96	1	1,669		5	5 15	0	0	0	) 7	C	0	) C	) 5	5	15	52	46
obc         20	46	177	16	Ρ	west	Beck/I-96	I-96 ROW		2	2,802		5	5 15	0	0	0	) 7	C	0	) C	) (	5	15	52	46
S1 19a 12 S nth TweWalle 2925 sumith 002 TweMalled 1 2,59 0 5,75 0,00 </td <td>46</td> <td>52c</td> <td>20</td> <td>Р</td> <td>south</td> <td>Eleven Mile</td> <td>Beck</td> <td>Entrance to Bosco Park</td> <td>1</td> <td>915</td> <td></td> <td>0</td> <td>0 0</td> <td>9</td> <td>12</td> <td>0</td> <td>0 0</td> <td>C</td> <td>) 14</td> <td>1 7</td> <td>' E</td> <td>5 5</td> <td>0</td> <td>52</td> <td>46</td>	46	52c	20	Р	south	Eleven Mile	Beck	Entrance to Bosco Park	1	915		0	0 0	9	12	0	0 0	C	) 14	1 7	' E	5 5	0	52	46
5119b128nrhIwee NileCC condor10110057,5002000 <td>50</td> <td>40</td> <td>17</td> <td>Ρ</td> <td>south</td> <td>Grand River</td> <td>Providence Hospital</td> <td>Wixom</td> <td>3</td> <td>843</td> <td></td> <td>5</td> <td>5 7.5</td> <td>4.5</td> <td>12</td> <td>2</td> <td>2 0</td> <td>C</td> <td>0 0</td> <td>) C</td> <td>) 15</td> <td>i 5</td> <td>0</td> <td>51</td> <td>50</td>	50	40	17	Ρ	south	Grand River	Providence Hospital	Wixom	3	843		5	5 7.5	4.5	12	2	2 0	C	0 0	) C	) 15	i 5	0	51	50
537524PnthGrad RiverSeleyMedowbrook11,00810,000,0<	51	19a	12	s	north	Twelve Mile	27925 Summit Dr	40020 Twelve Mile Rd	1	2,519		5	5 7.5	9	6	2	2 0	2	2 14	L C	) (	5 0	0	50.5	51
11333334113001010100100	51	19b	12	s	north	Twelve Mile	ITC Corridor		1	100		5	5 7.5	9	6	2	2 0	2	2 14	L C	) (	5 0	0	50.5	51
3       300       14       P       vest       Meadownood       2751 Meadownood       2742 Meadownood       2       910       9       96       9       96       97       90       97       90	53	75	24	Ρ	north	Grand River	Seeley	Meadowbrook	1	1,038		10	7.5	4.5	0	2	2 7	2	2 0	) 7	7 10	0 0	0	50	53
S       N       R	53	173	36	s	west	Haggerty	Eight Mile	Big Boy Restaurant	1	349		0	0	13.5	0	4	3.5	C	) 14	L C	) 15	i 0	0	50	53
A relation         A relation         B relat	53	30b	14	Р	west	Meadowbrook	27551 Meadowbrook	27421 Meadowbrook Rd	2	910		5	6	9	6	0	) 7	C	) 7	, c	) 10	0	0	50	53
57       87       26       8       north       Nine Mile       Meadowbrook       Venture       1       2,128       0       0       4,5       0	56	379	16	9	north	Eleven Mile	Beck	Mandalay Cir F	2	2,392		0	0	9	12	0	0 0	4	I 7	7	, į	5 5	0	49	56
57       112       33       5       est       Beck       Nie Mile       Cip Limits       2       1,11       (1,11)	57	014	-						1	2,128		0	) 0	4.5	6	0	) 7	2	2 0	) 14	10	5	0	48.5	57
57         21b         13         P         south         Twelve Mile         Energy Way         Hagerty         1         335         C         155         7.5         9         6         2         0         2         0         7         0         0         48         67		112							2			10	) 15	4.5	0	0	0 0	C	) 0	) 14	ι ε	0	0		57
									1			15	7.5	9	6	2	2 0	2	2 0	) 7	, (	0	0		57
	57	21b 31a	13	P S	south	Twelve Mile	Energy way Cabaret Dr	Haggerty Hino Motors (railroad cross	si 1	1,585		15	5 7.5		0	4	7	C	0	) (	) 10	5	0	48.5	57

2020 MA	STER LIST OF	MISSIN	IG PA	THWAY	& SIDEWALK SEG	GMENTS, MAJOR F	ROADS										ER 1 CATEGORI Criteria Points	ES						
N	OV fnovi.org								per Planned & Completed Pleces		BICYCLE & PEDESTRIAN ACCIDENTS (intersection accidents only included when sidewalk or pathway connection is missing (1/98 to 9/14)	IRAFFIC SAFETY (ADI) 2010 Non- Motorized MP & Traffic Speed	ACCESS TO SCHOOLS (# elem & intermediate schools within 1 mile ); (# middle & high schools within 2 miles); (# private schools over 100 students within 2 miles)	ACCESS TO PARKS (# within 1 mile)	ACCESS TO HOTELS (# withing 1 mile)	ACCESS TO SHOPPING (# shopping areas within 1 mile)	ACCESS TO PLACES OF WORSHIP (# places of worship within 1 mile)	CONNECTED TO NEIGHBORING SIDEWALK/ REGIONAL TRAIL SYSTEM	POPULATION SERVED	SEGMENT COMPLETION	CONSIDERABLE PUBLIC INTEREST	NON-MOTORIZED MASTER PLAN		
OVERALL SEGMENT RANK	Segment Item #	Section #	S= 6 ft. sidewalk P= 8 ft. pathway	Side of Street	Location	From	2	# of Pieces in Segment	Segment Length (ft.) excluding Developer	CIP Budget Year	5 points = 1 accident 10 = 2 accidents 15 = 3 accidents 20 = 4 or more accidents	0 = <10K ADTs", 5 = 10K-20K ADTs 10 = >20K ADTs Ihen multiplied by 1<35mph, 1.2 for 35- 40mph & 1.5 for >=45	4.5 = 1 school 9 = 2+ school	6 = 1 park 12 = 2+ parks	9 3.5 = 1 hotel 7 = 2+ hotels	3.5 = 1 shopping area 7 = 2+ shopping	2 = 1 places of worship 4 = 2+ places of worship	<ul> <li>7 = connected to neighboring sidewalk system</li> <li>14 = connected to regional trail</li> </ul>	0 = low density 7 = medium density 14 = high density	5 = 1/2 to 1 mile 10 = 1 - 2 mile 15 = over 2 miles	5 = top 15 survey responses, resident petitions & documented segments requested by groups & govt agencies	20 = initial investment 15 = major corridor	TOTAL TIER 1 POINTS	TIER 1 RANKING
61	37b	16	s	north	Eleven Mile	Mandalay Cir E	Taft	1	496		0	0	9	6	2	0	4	0	) 7	15	5 5	0	48	61
62	97a	29	Р	west	Beck	Nine Mile	Cheltenham	1	858		15	7.5	i 4.5	0	0	3.5	4	0	) 7	5	ō 0	0	46.5	62
62	98a	29	s	north	Nine Mile	Kensington	Vasilios Court	1	2,589		0	C	4.5	6	0	0	C	14	1	10	5	0	46.5	62
62	98b	29	s	north	Nine Mile	Vasilios Court	ITC comfort station at Terra	a 2	2,167		0	C	4.5	6	0	0	C	14	<del>،</del> 7	10	5	0	46.5	62
65	35	15	s	east	Taft	Eleven Mile	Grand River	2	1,648		0	C	9	0	4	7	4	0	) 7	10	5	0	46	65
66	17	11	s	east	Old Novi	Linhart Avenue	Novi Road	1	1,611		5	C	4.5	12	2	0	C	0	) 7	, 15	ō 0	0	45.5	66
67	78a	24	Р	south	Grand River	Meadowbrook	Joseph	1	1,967		10	7.5	i 4.5	6	2	7	C	0	) 7	, C	0 0	0	44	67
68	31b	16	s	south	Twelve Mile	Hino Motors	West Park Drive	1	954		15	7.5	0	0	4	7	C	0	) (	5	5	0	43.5	68
69	28	14	Ρ	east	Novi Rd.	south Twelve Oaks er	r North Twelve Oaks entrand	2	988		0	7.5	9	0	4	7	C	0	) (	10	5	0	42.5	69
70	106b	31	Ρ	west	Garfield	Deer Run	Nine Mile	1	2,659		5	C	0	18	0	0	C	14	(	5	ō 0	0	42	70
71	102b	30	s	north	Nine Mile	E of Evergreen Ct	Garfield	3	571		0	C	0	12	0	0	C	14	(	) 15	ō 0	0	41	71
71	116a	34	Р	south	Nine Mile	Chelsea	Center	1	2,183		10	0	0	0	0	7	C	0	) 14	5	5	0	41	71
73	116b	34	Р	south	Nine Mile	Center	Taft	1	2,682		5	0	4.5	0	0	7	C	0	) 14	5	5	0	40.5	73
74	111a	32	Р	south	Nine Mile	Beck	Garfield Conservation area	1	2,654		5	0	4.5	6	0	0	C	14	. (	) 5	5 5	0	39.5	74
74	111b	32	Ρ	west	Nine Mile	Garfield Conservation	Vasilios Court	1	1,224		5	C	4.5	6	0	0	C	14	, (	) 5	5 5	0	39.5	74
74	111c	32	Р	south	Nine Mile	Vasilios Court	Garfield	1	2,109		5	C	4.5	6	0	0	C	14	ч (	5	5 5	0	39.5	74
74	162a	3	s	north	South Lake	West Park	E of Lilley Trail	1	2,000		0	0	0	12	0	3.5	C	0	) 14	10	0	0	39.5	74
78	3a	1	s	north	Thirteen Mile	Haggerty Rd.	39550 Thirteen Mile Rd	1	288		0	C	4.5	0	0	0	2	0	) 7	10	0	15	38.5	78
78	3b	1	s	north	Thirteen Mile	Cabot Drive	M-s (crossing)	1	1,512		0	C	4.5	0	0	0	2	0	) 7	10	0 0	15	38.5	78
80	171	35	Р	south	Eight Mile	Griswold	City Limits	1	1,439		0	15	9	0	0	7	C	0	) 7	. c	0 0	0	38	80
80	174	35	Р	south	Griswold	Eight Mile	City Limits	1	143		0	15	9	0	0	7	C	0	) 7	, c	0	0	38	80

2020 MA	STER LIST OF	MISSIN	ig pa	THWAY	& SIDEWALK SEG	GMENTS, MAJOR F	ROADS				TIER 1 CATEGORIES Criteria Points													
N	OV fnovi.org								Developer Planned & Completed Pleces		BICYCLE & PEDESTRIAN ACCIDENTS (intersection accidents only included when sidewalk or pathway connection is missing (1/98 to 9/14)	TRAFFIC SAFETY (ADT) 2010 Non- Motorized MP & Traffic Speed	ACCESS TO SCHOOLS (# elem & intermediate schools within 1 mile ); (# middle & high schools within 2 miles); (# private schools over 100 students within 2 miles)	ACCESS TO PARKS (# within 1 mile)	ACCESS TO HOTELS (# withing 1 mile)	ACCESS TO SHOPPING (# shopping areas within 1 mile)	ACCESS TO PLACES OF WORSHIP (# places of worship within 1 mile)	connected to neighboring Sidewalk/ regional trail system	POPULATION SERVED	SEGMENT COMPLETION	CONSIDERABLE PUBLIC INTEREST	NON-MOTORIZED MASTER PLAN		
OVERALL SEGMENT RANK	Segment Ilem #	Section #	S= 6 ft. sidewalk P= 8 ft. pathway	Side of Street	Location	From	<u>0</u>	# of Pieces in Segment	Segment Length (ft.) excluding Develo	CIP Budget Year	5 points = 1 accident 10 = 2 accidents 15 = 3 accidents 20 = 4 or more accidents	0 = <10K ADTs*, 5 = 10K-20K ADTs 10 = >20K ADTs Inen multiplied by 1<35mph, 1.2 for 35- 40mph & 15 for >-45	45 = 1	6 = 1 park 12 = 2+ parks	7 = 2+ hotel	3.5 = 1 shopping area 7 = 2+ shopping	2 = 1 places of worship 4 = 2+ places of worship	y 7 = connected to neighboring sidewalk system 14 = connected to regional trail	0 = low density 7 = medium density 14 = high density	5 = 1/2 to 1 mile 10 = 1 - 2 mile 15 = over 2 miles	5 = top 15 survey responses, resident petitions & documented segments requested by groups & govt agencies	20 = initial investment 15 = major corridor	TOTAL TIER 1 POINTS	TIER 1 RANKING
80	175	35	Ρ	south	Eight Mile	Griswold	City Limits	1	228		0	) 15	9	0	0	) 7	C	0	) 7	· (	0	0	38	80
80	101a	30	Ρ	east	Napier	Links of Novi	Nine Mile	1	4,127		0	) (	0	12	0	0 0	2	2 14	ч (	) 10	0	0	38	80
84	149	15	Ρ	east	Clark	Eleven Mile	Grand River	1	601		0	) (	9	0	0	) 7	4	۱ O	) 7	7 10	0	0	37	84
84	102a	30	s	north	Nine Mile	Napier	W of Evergreen Ct	2	3,012		0	) (	0	18	0	0 0	C	) 14	ч (	) (	0	0	37	84
86	77b	24		west	Haggerty	Grand River	Regency Drive	1	499		5	5 7.5	0	0	0	) 7	C	0	) 7	7 10	0	0	36.5	86
87	45	18	S	south	Twelve Mile	Northwest Neighborh	nood Park	1	332	23-24	0	) (	9	6	2	2 7	C	0 0	) 7	7 E	0		36	87
87	178	18	S	south	Twelve Mile	Albert	Pinewood Drive	1	477	25-26	0	) (	9	6	2	2 7	C	0 0	) 7	7 E	0		36	87
87	14a	10	S	north	Twelve Mile	Carlton Forest	BP	1	997		5	5 0	0	0	4	7	C	0 0	) (	) 15	5	0	36	87
87	78b	24	Р	south	Grand River	Joseph	Bashian	1	290		10	) 7.5	4.5	0	0	) 7	C	0	) 7	· (	0	0	36	87
87	78d	24	Р	south	Grand River	Karim	Haggerty	1	383		10	) 7.5	4.5	0	0	) 7	C	0	) 7	· (	0	0	36	87
92	11	9	S	north	Twelve Mile	Novi Concrete	West Park	1	1,334		0	) 7.5	0	0	2	2 0	C	0 0	) (	) (	5	15	34.5	92
92	104	31	Р	east	Napier	Eight Mile	Community Sports Park	1	2,552		0	) (	0	12	0	3.5	C	) 14	L (	) 5	0	0	34.5	92
92	110a	32	Р	west	Beck	Eight Mile	Casa Loma	1	1,473		10	) 15	4.5	0	0	0 0	C	0 0	) (	) 6	0	0	34.5	92
92	12b	9	s	north	Twelve Mile	Liberty Park	Liberty Park	1	349		10	) 7.5	0	0	2	2 0	C	0 0	) (	) 10	5	0	34.5	92
96	110b	32	Р	west	Beck	Casa Loma	Nine Mile	2	1,257		10	) 15	9	0	0	0 0	C	0	) (	) (	0	0	34	96
97	113a	33	Р	south	Nine Mile	Beck	Barclay	1	641		5	5 0	4.5	0	0	0 0	C	) 0	) 14	l e	5	0	33.5	97
97	113b	33	P	south	Nine Mile	Galway	Anna Maria	1	1,537		5	5 C	4.5	0	0	0 0	C	0	) 14	۱ (E	5	0	33.5	97
99	114b	34	s	east	Taft	Nine Mile	Byrne	1	1,423		0	) (	9	0	0	0 0	C	0	) 14	10	0	0	33	99
100	159	19	s	north	Ten Mile	Oak Point Church	Oak Point Church	1	301		0	) 7.5	4.5	0	0	0 0	2	2 0	) 3.5	5 15	0	0	32.5	100
101	107	31	Р	south	Nine Mile	Garfield	Hillside	3	4,157		0	) (	0	18	0	0 0	c	) 14	. (	) (	0	0	32	101
102	49	19	s	north	Ten Mile	Wixom	Island Lake	1	203	23-24	0	) 7.5	0	0	0	0 0	2	2 0	) 7	7 15	0	0	31.5	102
				I	1	1	I	1																

2020 MA	STER LIST OF	MISSIN	IG PA	THWAY	& SIDEWALK SEC	GMENTS, MAJOR F	ROADS				TIER 1 CATEGORIES Criteria Points													
N	OF DVI novi.org								oer Planned & Completed Pieces		BICYCLE & PEDESTRIAN ACCIDENTS (intersection accidents only included when sidewalk or pathway connection is missing (1/98 to 9/14)	<b>TRAFFIC SAFETY</b> (ADT) 2010 Non- Motorized MP & Traffic Speed	ACCESS TO SCHOOLS (# elem & intermediate schools within 1 mile ); (# middle & high schools within 2 miles); (# private schools over 100 students within 2 miles)	ACCESS TO PARKS (# within 1 mile)	ACCESS TO HOTELS (# withing 1 mile)	ACCESS TO SHOPPING (# shopping areas within 1 mile)	ACCESS TO PLACES OF WORSHIP (# places of worship within 1 mile)	CONNECTED TO NEIGHBORING SIDEWALK/ REGIONAL TRAIL SYSTEM	POPULATION SERVED	SEGMENT COMPLETION	CONSIDERABLE PUBLIC INTEREST	NON-MOTORIZED MASTER PLAN		
OVERALL SEGMENT RANK	Segment Item #	Section #	S= 6 ft. sidewalk P= 8 ft. pathway	Side of Street	Location	From	2	# of Pieces in Segment	Segment Length (ft.) excluding Developer	CIP Budget Year	5 points = 1 accident 10 = 2 accidents 15 = 3 accidents 20 = 4 or more accidents	0 = <10K ADTs*, 5 = 10K-20K ADTs 10 = >20K ADTs Then multiplied by 1<35mph, 1.2 for 35- 40mph & 1 5 for >=45	45 = 1	6 = 1 park 12 = 2+ parks	2.5 = 1 hotel 7 = 2+ hotels	3.5 = 1 shopping area 7 = 2+ shopping	2 = 1 places of worship 4 = 2+ places of worship	y 7 = connected to neighboring sidewalk system 14 = connected to regional trail	0 = low density 7 = medium density 14 = high density	5 = 1/2 to 1 mile 10 = 1 - 2 mile 15 = over 2 miles	5 = top 15 survey responses, resident petitions & documented segments requested by groups & govt agencies	20 = initial investment 15 = major corridor	TOTAL TIER 1 POINTS	TIER 1 RANKING
102	1a	1	S	south	Fourteen Mile	Haggerty Rd.	Berkshire	1	595		0	7.5	0	0	0	0 0	2	0	7	, 10	5	0	31.5	102
102	1b	1	s	south	Fourteen Mile	Berkshire	M-5 (crossing)	1	295		0	7.5	0	0	0	0 0	2	0	7	, 10	5	0	31.5	102
105	26	13	s	north	Eleven Mile	Campus Tech	Seeley	1	966		0	C	4.5	0	2	2 3.5	C	7	14	, c	0 0	0	31	105
105	101b	30	Ρ	east	Napier	Ten Mile	Links of Novi	1	1,015		0	C	0	12	0	0 0	C	14	C	) 5	5 O	0	31	105
107	74	24	s	east	Seeley	Eleven Mile	Grand River	1	2,338		0	0	4.5	0	0	) 7	C	0	14	÷ 5	ō 0	0	30.5	107
107	163	3	Ρ	north	South Lake	Lakeshore Park	Pavilion Shore	1	1,180		0	0	4.5	12	0	0 0	C	0	14	- C	0 0	0	30.5	107
107	164	3	Ρ	south	South Lake	Lakeshore Park	Elm Court	1	720		0	0	4.5	12	0	0 0	C	0	14	- C	0 0	0	30.5	107
110	108a	32	s	east	Garfield	Eight Mile	Chianti	1	1,941		5	0	0	18	0	0 0	C	7	C	0	0	0	30	110
110	108b	32	s	east	Garfield	Chianti	Nine Mile	1	3,558		5	0	0	18	0	0 0	C	7	C	0	0 0	0	30	110
112	12a	9	s	north	Twelve Mile	West Park (railroad)	Liberty Park	1	1,373			7.5	0	0	2	2 0	C	0	C	) 15	5 5	0	29.5	112
113	34	15	s	north	Eleven Mile	Clark	Taft	2	2,770		0	C	9	0	2	2 7	4	0	7	, (	0 0	0	29	113
114	113c	33	Р	south	Nine Mile	Anna Maria	Taft	1	410		5	C	4.5	0	0	0 0	C	0	14	, c	5	0	28.5	114
115	106a	31	Ρ	west	Garfield	Eight Mile	Deer Run	1	3,006		5	C	0	18	0	0 0	C	0	C	5	5 0	0	28	115
116	77a	24	s	west	Haggerty	Regency	Section Line	1	1,037		5	7.5	0	0	0	) 7	C	0	7	, (	0 0	0	26.5	116
117	20b	12	s	west	Haggerty	29199 Haggerty Rd	29199 Haggerty Rd	4	188		0	C	6.75	6	0	3.5	C	0	C	5	5 5	0	26.25	117
118	165	3	Р	south	South Lake	Henning	Lakeshore Park	1	1,580		0	0	0	12	0	0 0	C	0	14		0 0	0	26	118
118	162b	3	s	north	South Lake	E of Lilley Trail	Lakeshore Park	1	3,182		0	0	0	12	0	0 0	C	0	14		0 0	0	26	118
120	8	4	Р		West Park	Bristol Corners	West	2	1,648		0	C	0	6	0	0 0	C	0	14	. 6	5 O	0	25	120
121	114a	34	s	east	Taft	Bvrne	City Limits	1	1,113		0	C	9	0	0	0 0	C	0	14		0	0	23	121
122	155	30	P	south	Ten Mile	Links of Novi		1	1,693		0	7.5	0	6	0	0 0	4	0	3.5	; (	0	0	21	122
122	172	35	Р	west	Griswold	Eight Mile	City Limits	1	727		5	o	9	0	0	) 0	c	0	7	· (	) 0	0	21	122

2020 MASTER LIS	ST OF MIS	sing i	PATHW	AY & SIDEWALK SEC	GMENTS, MAJOR I	ROADS				TIER 1 CATEGORIES Criteria Points													
CITY O NOV cityofnovi.o								er Planned & Completed Pieces		BICYCLE & PEDESTRIAN ACCIDENTS (Intersection accidents only included when sidewalk or pathway connection is missing (1/98 to 9/14)	TRAFFIC SAFETY (ADT) 2010 Non- Motorized MP & Traffic Speed	ACCESS TO SCHOOLS (# elem & intermediate schools within 1 mile ); (# middle & high schools within 2 miles); (# private schools over 100 students within 2 miles)	ACCESS TO PARKS (# within 1 mile)	ACCESS TO HOTELS (# withing 1 mile)	ACCESS TO SHOPPING (# shopping areas within 1 mile)	ACCESS TO PLACES OF WORSHIP (# places of worship within 1 mile)	Connected to neighboring Sidewalk/ regional trail system	POPULATION SERVED	SEGMENT COMPLETION	CONSIDERABLE PUBLIC INTEREST	NON-MOTORIZED MASTER PLAN		
OVERALL SEGMENT RANK Segment Item #	Section #	S-6ft sidowalk D-8ft nathway	Street	¥	From	Įo	# of Pleces in Segment	Segment Length (ft.) excluding Developer	CIP Budget Year	5 points = 1 accident 10 = 2 accidents 15 = 3 accidents 20 = 4 or more accidents	0 = <10K ADTs", 5 = 10K-20K ADTs 10 = >20K ADTs Then multiplied by 1<35mph, 1.2 for 35- 40mph & 1.5 for >45	45 = 1	6 = 1 park 12 = 2+ parks	7 = 2+ hotel	3.5 = 1 shopping area 7 = 2+ shopping	2 = 1 places of worship 4 = 2+ places of worship	y 7 = connected to neighboring sidewalk system 14 = connected to regional trail	0 = low density 7 = medium density 14 = high density	5 = 1/2 to 1 mile 10 = 1 - 2 mile 15 = over 2 miles	5 = top 15 survey responses, resident petitions & documented segments requested by groups & govt agencies	20 = initial investment 15 = major corridor	TOTAL TIER 1 POINTS	TIER 1 RANKING
122 14b	0 10	) s	6 north	Twelve Mile	Stoneridge	end of adjacent parcel	1	329		5	5 0	0 0	0	4	4 7	, (	0 0	) C	) 5	0	0	21	122
125 158	3 30	) F	P east	Napier	Links of Novi		1	1,321		0	0 0	0 0	12	C	0 0	) 2	۱ O	3.5	5 (	0	0	19.5	125
125 2a	1	S	6 west	Haggerty	Berkshire	39500 Mackenzie Dr	1	1,518		0	) 7.5	ō 0	0	C	0 0	) (	0	) 7	7 E	0	0	19.5	125
125 2b	1	s	6 west	Haggerty	Thirteen Mile	39525 McKenzie Drive	1	2,090		0	) 7.5	5 0	0	C	0 0	) (	0 0	) 7	۲ ٤	0	0	19.5	125
125 2c	1	s	6 west	Haggerty	Speedway	50-22-01-200-039	1	215		0	) 7.5	5 0	0	C	0 0	) (	0 0	) 7	' E	0	0	19.5	125
<b>129</b> 20a	a 12	2 5	6 west	Haggerty	39600 Lewis Dr	Twelve Mile	2	1,795		0	) 7.5	5 4.5	0	2	2 0	) (	0 0	) C	) 5	0	0	19	129
<b>130</b> 167	7 9	F	south	West	West Park	City Limits	1	1,312		0	0 0	0	6	C	3.5	; (	0 0	) C	) (	0	0	14.5	130
<b>131</b> 156	6 30	) F	P south	Ten Mile	50577 Ten Mile Road	50155 Ten Mile Road	1	1,007		0	) 7.5	5 O	0	C	0 0	) 2	2 0	) 3.5	5 (	0	0	13	131
<b>131</b> 157	7 30	) F	P south	Ten Mile	50155 Ten Mile Road	200' west of Wixom	1	1,709		0	) 7.5	5 O	0	C	0 0	) 2	2 0	) 3.5	5 (	0	0	13	131
133 100	a 30	) F	P south	Ten Mile	Wixom	Fire Station 4 Parkland	4	143		0	) 7.5	5 O	0	C	0 0	) 2	2 0	) C	) (	0	0	9.5	133
133 100	b 30	) F	south	Ten Mile	50155 TEN MILE RD	,	1	148		0	) 7.5	i 0	0	C	0 0	) 2	2 0	) C	) (	0	0	9.5	133
133 100	c 30	) F	o south	Ten Mile	50577 TEN MILE RD		1	148		0	) 7.5	5 O	0	C	0 0	) 2	2 0	) C	) (	0	0	9.5	133
133 100	d 30	) F	south	Ten Mile	51395 TEN MILE RD	Napier	1	147		0	) 7.5	i 0	0	c	) a	) 2	2 0	) C	) (	0	0	9.5	133
<b>137</b> 170	) 4	s	6 north	West	West Park	American Interiors	1	389		0	0 0	0	6	c	) a	) (	0	) C	) (	0	0	6	137
		-				Total		196,665															

Segments with existing pathways or sidewalks on most of the opposite side of the street - note that these segments may be critical for system connectivity & must be analyzed separately for connectivity

Segments which would require construction of a highway or railway crossing for completion.

2020 MASTER LIST OF MISSING PATHWAY & SIDEWALK SEGMENTS, MAJOR ROADS	TIER 1 CATEGORIES Criteria Points
CITY OF NOVI Cityofnovi.org	BICYCLE & PEDESTRIAN ACCIDENTS (intersection accidents only included when sidewalk or pathwar tonnection is missing (1/98 to 9/14)         Included when sidewalk or pathwar included when sidewalk or pathwar connection is missing (1/98 to 9/14)         Motorized MP & Traffic Speed Motorized MP & Traffic Speed Motorized MP & Traffic Speed         Access TO SCHOOLS (# elem & intermediate schools within 1 mile)         Access TO HOTELS (# within 1 mile)         Access TO HOTELS (# within 1 mile)         Access TO PLACES TO HOTELS (# within 1 mile)         Access TO PLACES TO NOTELS (# within 1 mile)         Access TO PLACES OF WORSHIP (# places of worship within 1 mile)         Access TO PLACES OF WORSHIP (# places of worship within 1 mile)         POPULATION SERVED         SEGMENT COMPLETION         NON-MOTORIZED MASTER PLAN
athway	5 points = 1 accident     0 = <10K ADTs*,     4.5 = 1 school     6 = 1 park     3.5 = 1 hotel     3.5 = 1 shopping area     2 = 1 places of worship     7 = connected to neighboring sidewalk system     0 = low density     5 = 1/2 to 1 mile     5 = top 15 survey responses,
MENT RANK	10 = 2 accidents     5 = 10K-20K ADTs     9 = 2+ school     12 = 2+ parks     7 = 2+ hotels     7 = 2+ of worship     14 = connected of worship     7 = medium     10 = 1 - 2 density     resident petitions & documented segments     20 = initial investment       15 = 3 accidents     10 = >20K ADTs Then     10 = >20K ADTs     12 = 2+ parks     7 = 2+ hotels     7 = 2+ shopping     0 = worship     14 = connected to regional trail     7 = medium     10 = 1 - 2 mile     resident petitions & documented segments     20 = initial investment     15 = major corridor
OVERALL SEG	multiplied by     requested by     control     requested by     control     requested by     control     requested by     groups &     requested by     requested by

Short Segments (400 ft or less)

## City of Novi Bicycle Accidents July 1, 2019 and June 30, 2020

### (Source: Jason Meier, Lieutenant – Support Services, City of Novi Police Department)

Between July 1, 2019 and June 30, 2020, the Novi Police Department responded to 9 accidents that involved a bicycle. Of those, 7 caused an injury, but none resulted in a fatality.



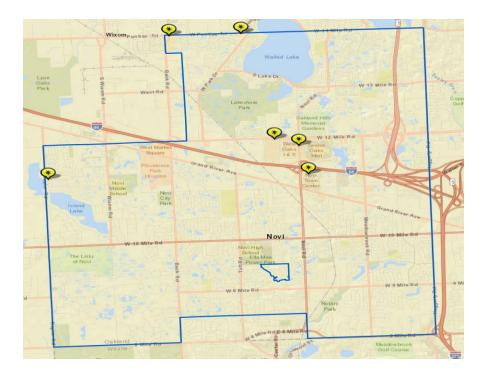
Incident Number	Date	Time	Location
19-39301	July 14, 2019	12:48pm	Beck and Ten Mile
19-46665	August 19, 2019	7:45pm	Pennsylvania and Potomac
19-48496	August 29, 2019	2:35pm	Grand River and Town Center
19-51367	September 13, 2019	5:27pm	Beck and Grand River
19-58030	October 16, 2019	10:55am	Twelve Mile and Meadowbrook
19-58122	October 19, 2019	5:30pm	43500 West Oaks
19-60104	October 29, 2019	7:18am	Wixom and Glenwood
20-19921	April 25, 2020	5:12pm	Nine Mile and Novi
20-25720	May 26, 2020	3:00pm	High Pointe and Haggerty

## City of Novi Pedestrian Accidents

July 1, 2019 and June 30, 2020

(Source: Jason Meier, Lieutenant - Support Services, City of Novi Police Department)

Between July 1, 2019 and June 30, 2020, the Novi Police Department responded to 6 accidents that involved a pedestrian. Of those, all 6 caused an injury, but none resulted in a fatality.



Incident Number	Date	Time	Location
19-52588	September 19, 2019	6:07pm	44053 Twelve Mile
19-60143	October 31, 2019	2:25pm	44997 W. Pontiac Trail
19-67682	December 12, 2019	5:57pm	43175 Crescent
20-558	January 3, 2020	7:59pm	Novi and Twelve Mile
20-855	January 6, 2020	7:48am	Ferhoodle and Aichebaun
20-20833	April 30, 2020	1:45pm	Pontiac Trail and Beck

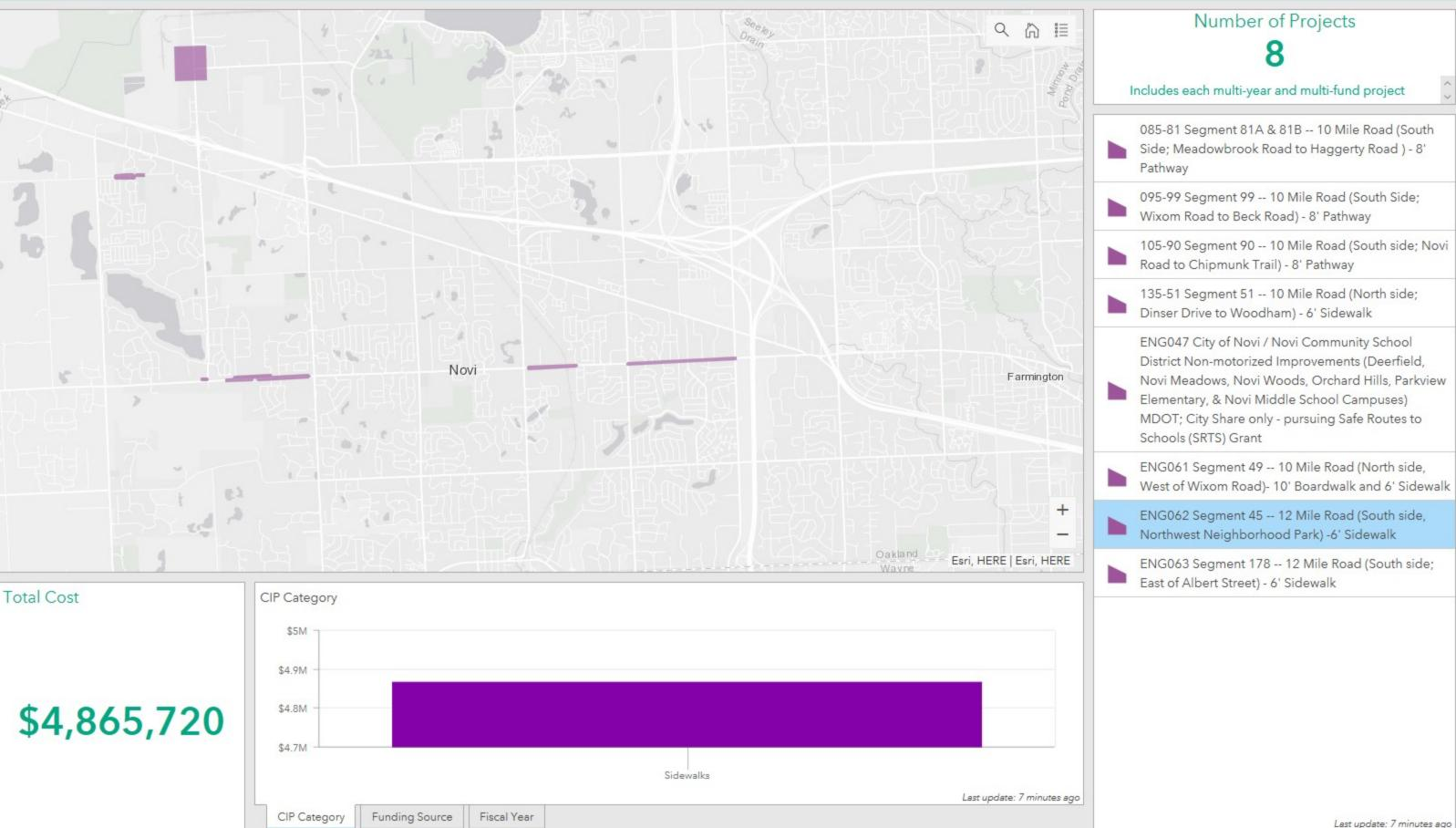
## Welcome to Novi's Capital Improvement Program beginning July 1, 2020; Approved by City Council on May 4, 2020

All capital projects that are greater than \$25,000 will be included in this platform. Projects can be viewed in total or filtered by fiscal year and by budget category. This can be accomplished by selecting the year and category in the designated areas of the platform. If you have Questions or Comments about a project, follow the project's website links or submit your inquiry through the City's customer service portal. If you have any questions about the website itself please contact the City's Finance Department at 248-347-0465.

ŵ

### **Fiscal Year**

2020-2021	2021-2022	2022-2023										
2023-2024	2024-2025	2025-2020										
Funding S	Funding Source											
All Funding Sources												
Department												
All Departme	ents											
Division												
All Divisions												
CIP Categ	CIP Category											
Sidewalks &	Sidewalks & Pathways											







🔲 🛱

## MEMORANDUM

 TO:
 WALKABLE NOVI COMMITTEE

 FROM:
 REBECCA RUNKEL; PROJECT ENGINEER

 SUBJECT:
 PUBLIC PROJECT UPDATES

 DATE:
 JULY 2020

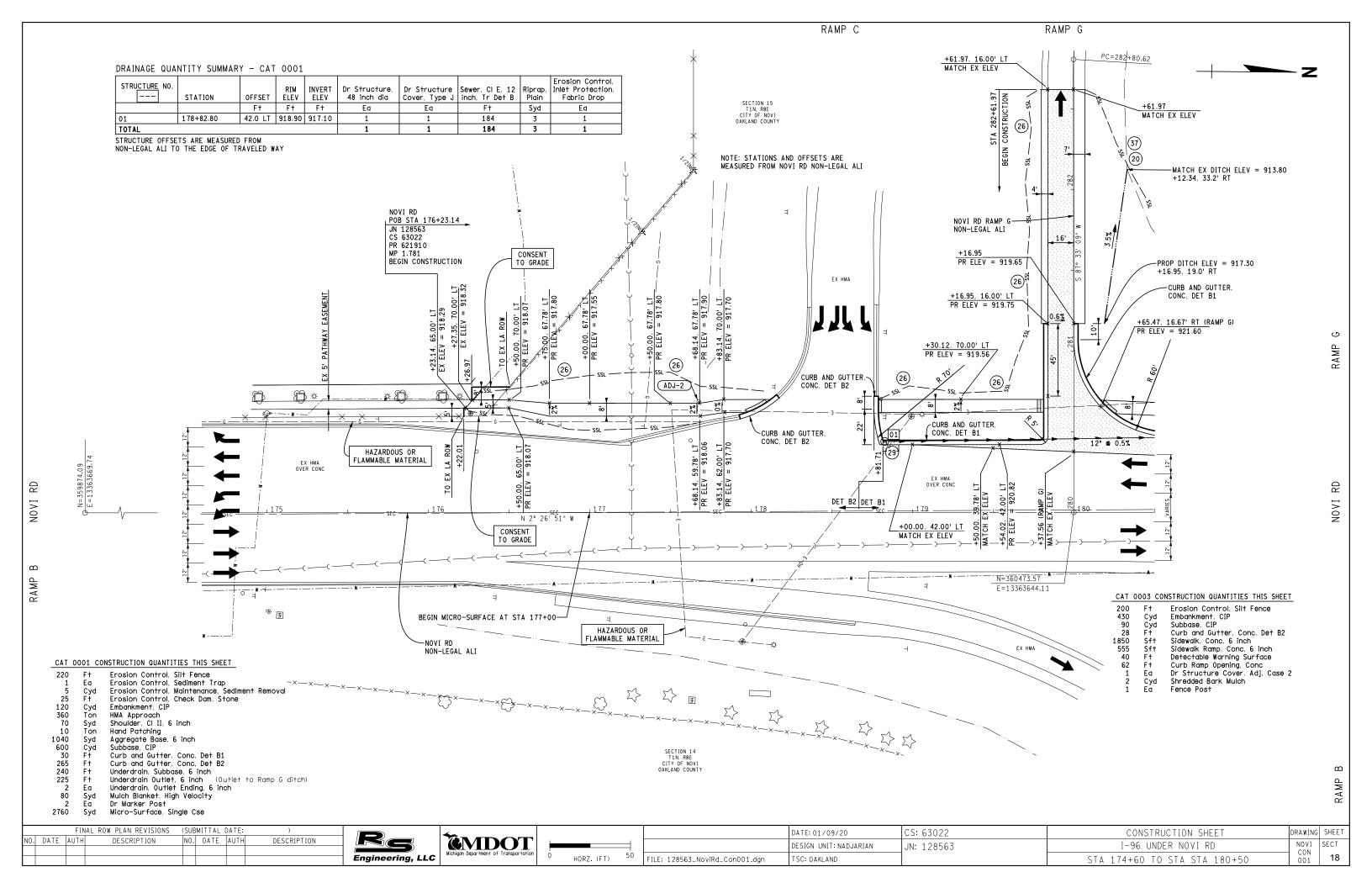
This memo provides an update on public sidewalk projects currently under design and/or construction.

### Public Sidewalk Projects Currently in Design and/or Construction

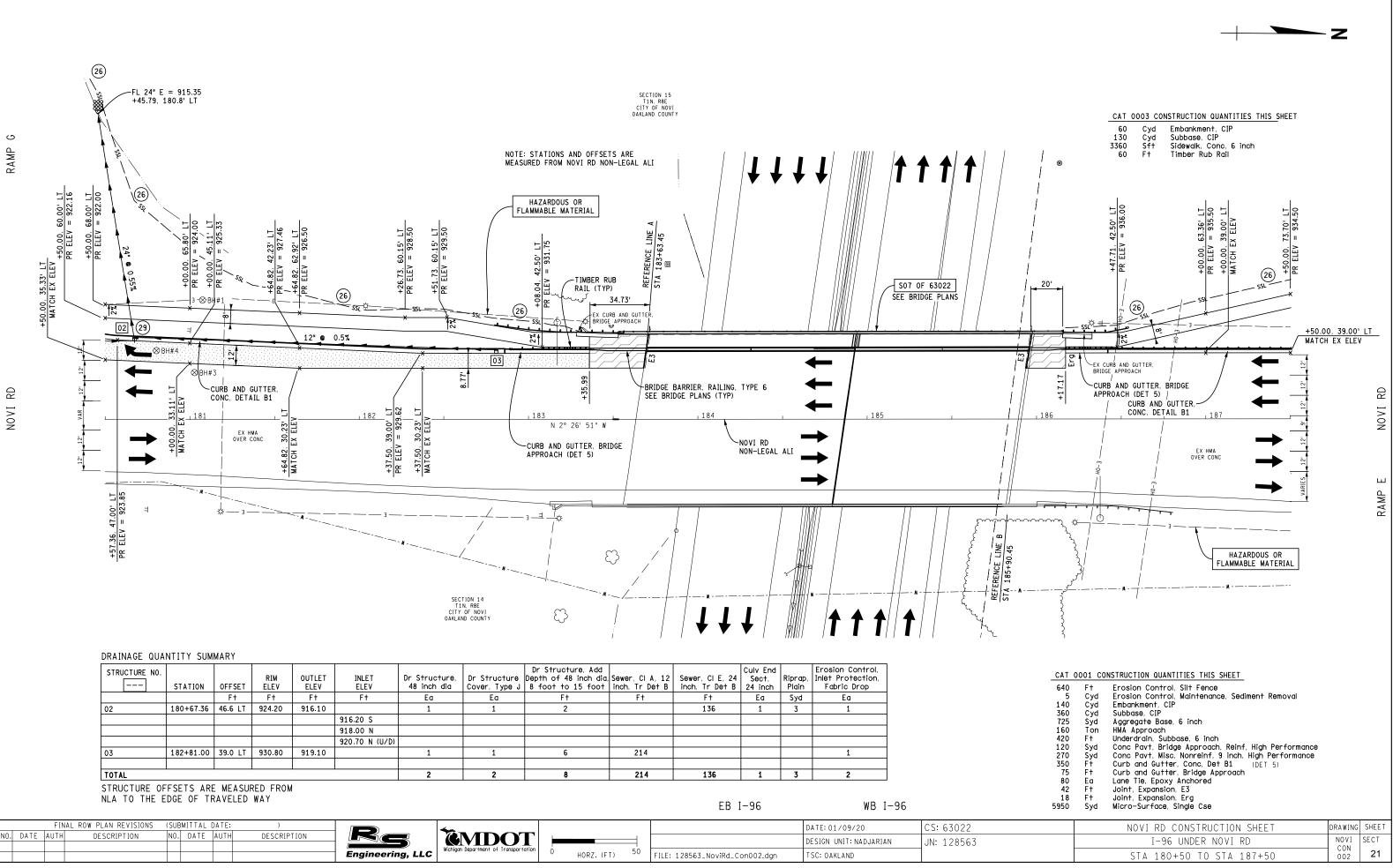
cityofnovi.org

- 2020 Pathway Gap and ADA Compliance Program (OHM)
  - Bid opening on July 13<sup>th</sup>, construction award on July 27<sup>th</sup> City Council agenda
  - o Construction to start August and continue into 2021, if necessary.
  - o See attached project location map.
- Novi Rd/I-96 Non-Motorized Crossing (MDOT)
  - o Bridge, pathway, and signal construction to start mid-July.
  - Includes connections to existing sidewalks, pedestrian crossing signals, and pedestrian bridge lighting.
- Segment 70 Meadowbrook Rd, east side, 11 Mile Rd to 25673 Meadowbrook Rd (OHM)
  - o Design complete, pending easement acquisition
  - o Combined with Bishop Creek streambank stabilization project
- Segment 51 10 Mile Rd, north side, Dinser Dr to Woodham Rd (Spalding DeDecker)
  - o 30% plans completed
  - o Easement acquisition underway (6 easements required)
- Safe Routes to School (OHM)
  - \$1.2M grant awarded to City and Novi Community School District, December 2019. Includes ADA improvements, crosswalks, connecting pathways and sidewalk at six campuses.
  - o 50% design plans expected this month.
  - o Construction in 2021
- ITC Trail Connector, Wildlife Woods to ITC (AECOM)
  - Awarded MDOT TAP Grant (Transportation Alternatives Program)
  - o Construction in 2021
- 10 Mile Rd Project, Haggerty Rd to Meadowbrook Rd (RCOC)
  - o Draft sidewalk design completed
  - o Advance construct 2022



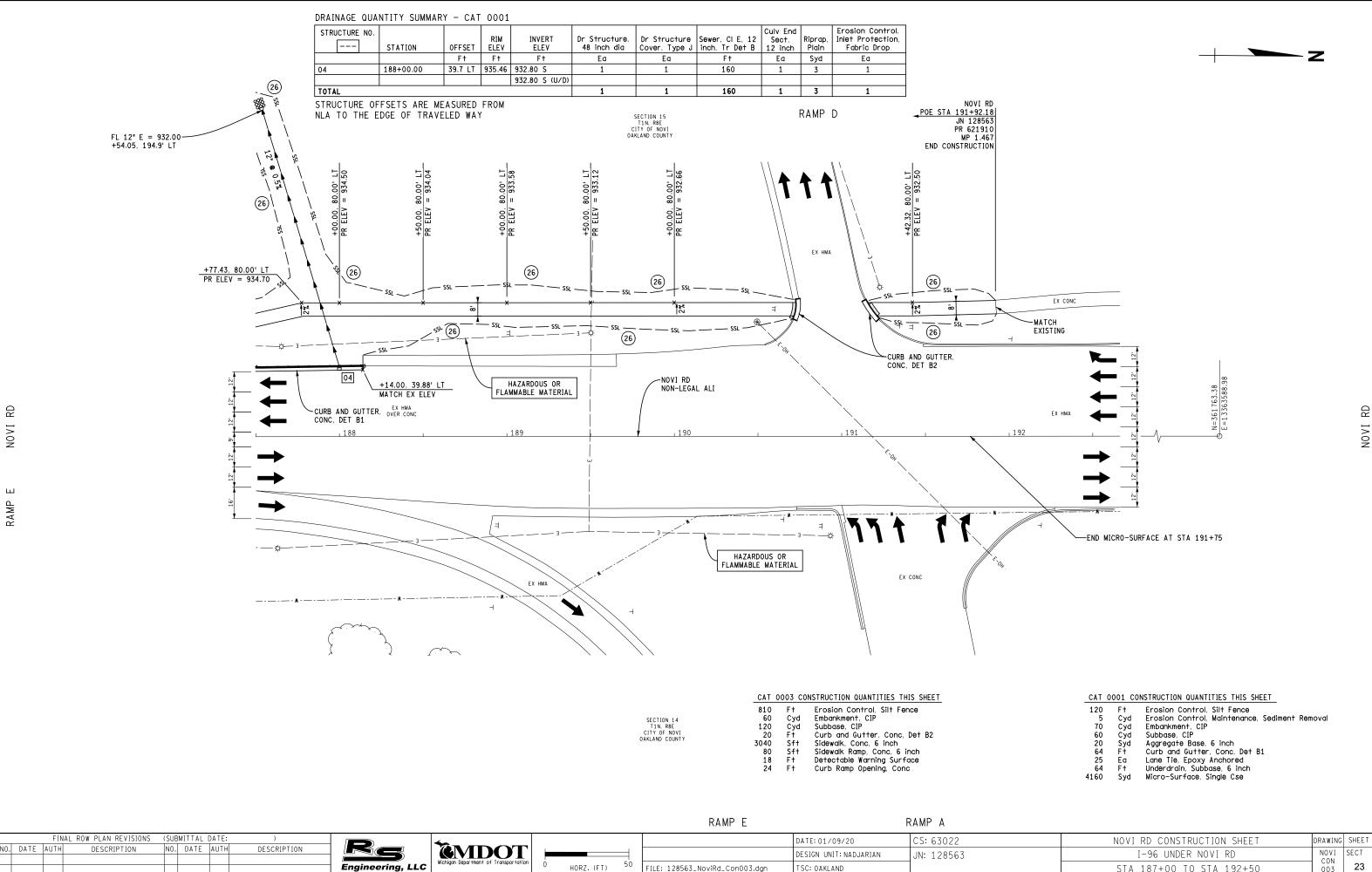






	 STATION	OFFSET	ELEV	ELEV	ELEV	48 inch dia	Cover, Type J	8 foot to 15 foot	inch, Tr Det B	inch, Tr Det B	24 inch	Plain	Fabric Drop
		F†	F†	F†	F†	Ea	Ea	F†	F†	F†	Ea	Syd	Ea
02	180+67.36	46.6 LT	924.20	916.10		1	1	2		136	1	3	1
					916.20 S								
					918.00 N								
					920.70 N (U/D)								
03	182+81.00	39.0 LT	930.80	919.10		1	1	6	214				1
TOTAL						2	2	8	214	136	1	3	2

O. DATE AUTH



NOVI RD CONSTRUCTION SHEET	DRAWING	SHEET
I-96 UNDER NOVI RD	NOVI CON	SECT
STA 187+00 TO STA 192+50	003	23

# **Overall Project Locations: Novi SRTS Project**

### Schools

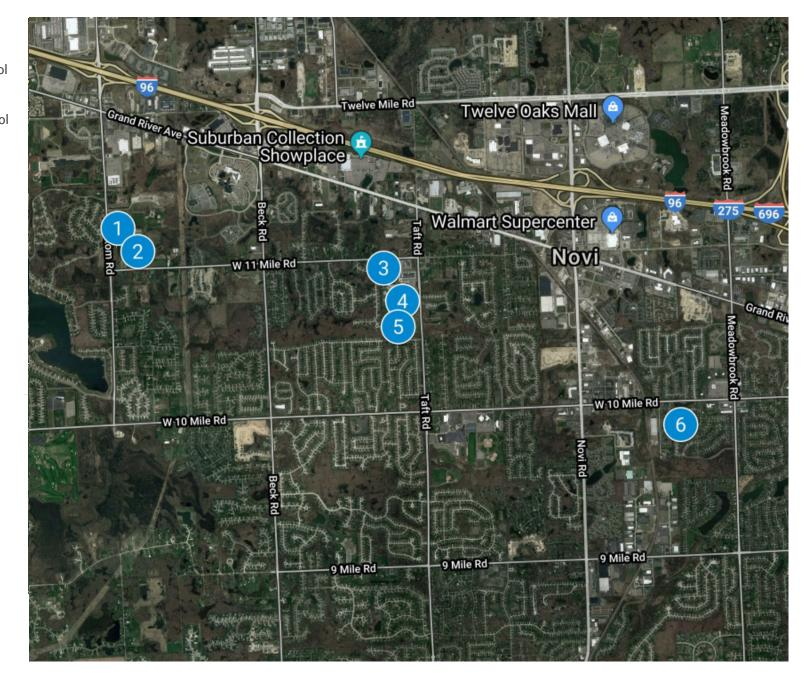
5

Deerfield Elementary School
 Novi Middle School
 Parkview Elementary School

Novi Meadows Elementary School (Fifth Grade Version)

Novi Woods Elementary School

6 Orchard Hills Elementary School



# **Deerfield Proposed Engineering E's**

Deerfield Elementary Assumed Walking Boundary

Deerfield Elementary School

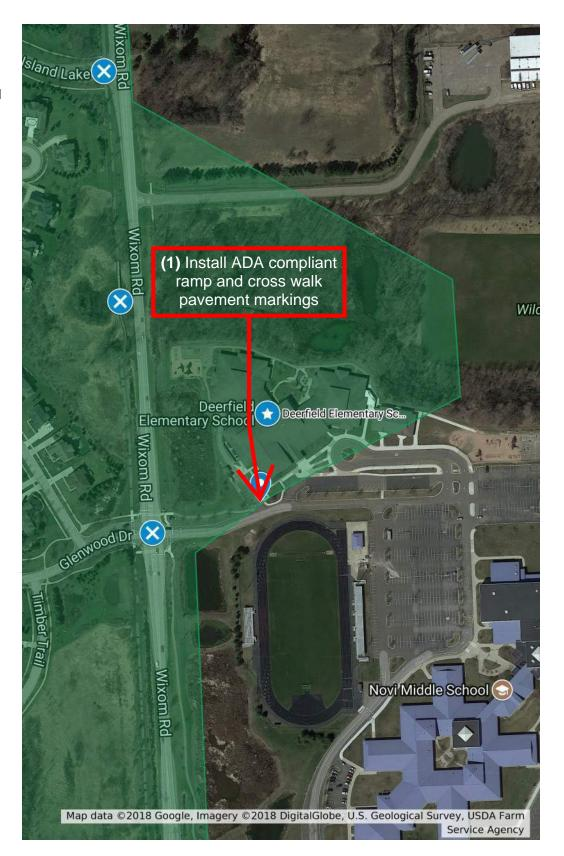
ASSUMED Walking Boundary

### Section II -Project Mapping Requirements:

- No historic properties adjacent to work areas - No river/stream/drains adjacent to work areas - No hazardous/toxic sites adjacent to work areas - No wetlands adjacent to work areas -No public parks/access adjacent to work areas - No coastal zones adjacent to work areas - No FEMA floodplains adjacent to work areas - No PA 116 property adjacent to work areas

## Proposed Infrastructure Improvements

(1) Install ADA compliant ramp and cross walk pavement markings



# **Novi Meadows Proposed Engineering E's**

### Section II -Project Mapping Requirements:

- No historic properties adjacent to work areas

- No river/stream/drains adjacent to work areas

- No hazardous/toxic sites adjacent to work areas

No wetlands adjacent to work areas
No public parks/access adjacent to

work areas - No coastal zones adjacent to work

areas - No FEMA floodplains adjacent to

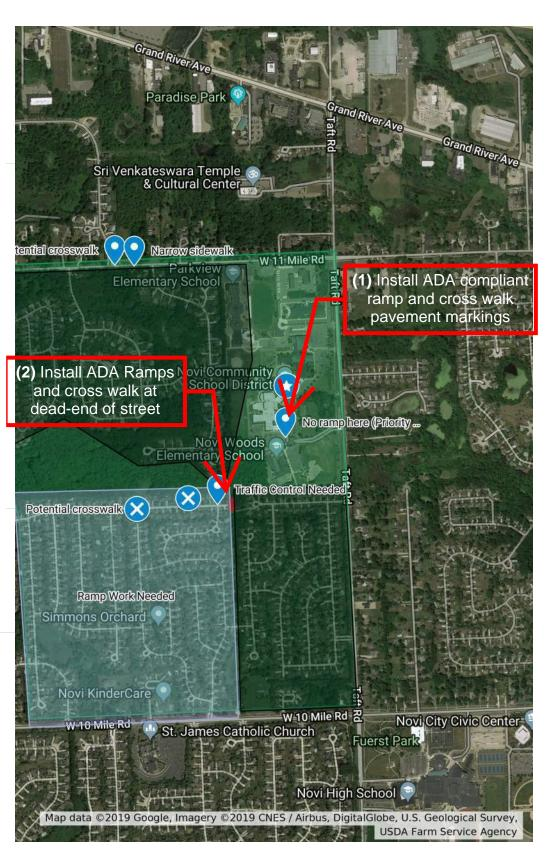
work areas

- No PA 116 property adjacent to work areas

### Proposed Infrastructure Improvements

(1) Install ADA compliant ramp and cross walk pavement markings

(2) Install ADA Ramps and cross walk at dead-end of street



# Novi Middle School Proposed Engineering E's

Novi Middle School Assumed Walking Boundary

오 Novi Middle School

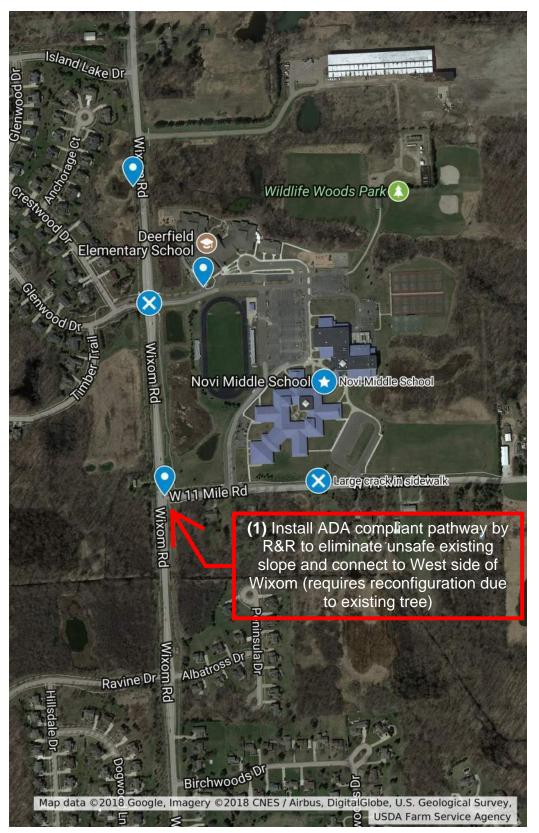
ASSUMED Walking Boundary

### Section II -Project Mapping Requirements:

- No historic properties adjacent to work areas
  No river/stream/drains adjacent to work areas
- No hazardous/toxic sites adjacent to work areas
- No wetlands adjacent to work areas
- -No public parks/access adjacent to work areas
- No coastal zones adjacent to work areas
- No FEMA floodplains adjacent to work areas
- No PA 116 property adjacent to work areas

## Proposed Infrastructure Improvements

(1) Install ADA compliant pathway by R&R to eliminate unsafe existing slope and connect to West side of Wixom (requires reconfiguration due to existing tree)



## (Informational Note)

City of Novi will be installing an RRFB crossing for the ITC Pathway just East of the Middle School in Summer of 2019

# Novi Woods Proposed Engineering E's

### Novi Woods Walking Boundary

Novi Woods Elementary School

Novi Woods Walking Boundary

D

### Proposed Infrastructure Improvements

(1) Install ADA compliant 10' wide pathway from existing pedestrian facilities along Taft Road to Novi Woods Elementary School

### Section II -Project Mapping Requirements:

- No historic properties adjacent to work areas

- No river/stream/drains adjacent to work areas

- No hazardous/toxic sites adjacent to work areas

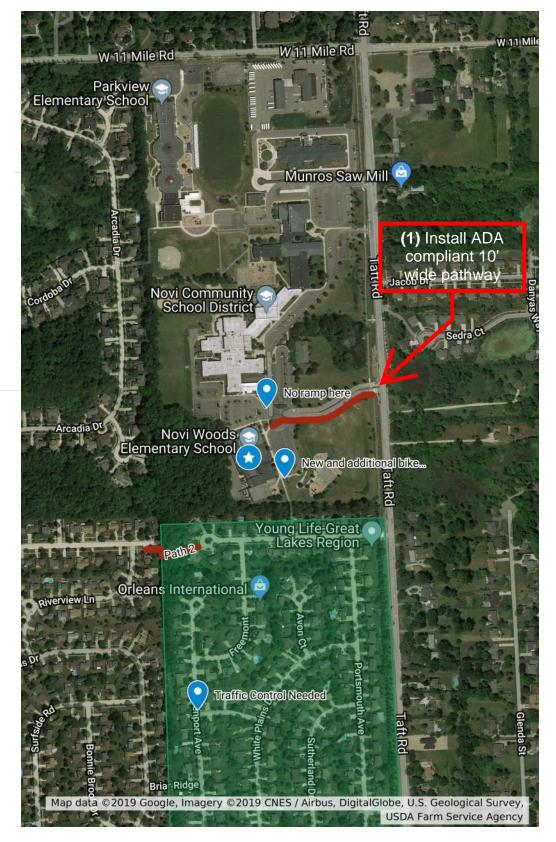
- No wetlands adjacent to work areas

-No public parks/access adjacent to work areas

- No coastal zones adjacent to work areas

- No FEMA floodplains adjacent to work areas

- No PA 116 property adjacent to work areas



# **Orchard Hills Proposed Engineering E's**

Orchard Hills Walking Boundary

Orchard Hills Elementary School

🖓 Walking Boundary

## Proposed Infrastructure Improvements

(1) Install ADA compliant pathway connecting an existing pathway to the school property (as students are currently walking across the grass)

(2) Remove existing curb and install ADA compliant ramp on south end of the crosswalk, located on school property

(3) Install 5-ft sidewalks and ADA crossings along both sides of the road along;

 Tamara Street (School to Borchart Drive)
 Borchart Drive (Existing pathway to Meadowbrook Road)



# **Parkview Elementary Proposed Engineering E's**

Parkview Walking Boundary

Parkview Elementary School
Parkview Walking Boundary

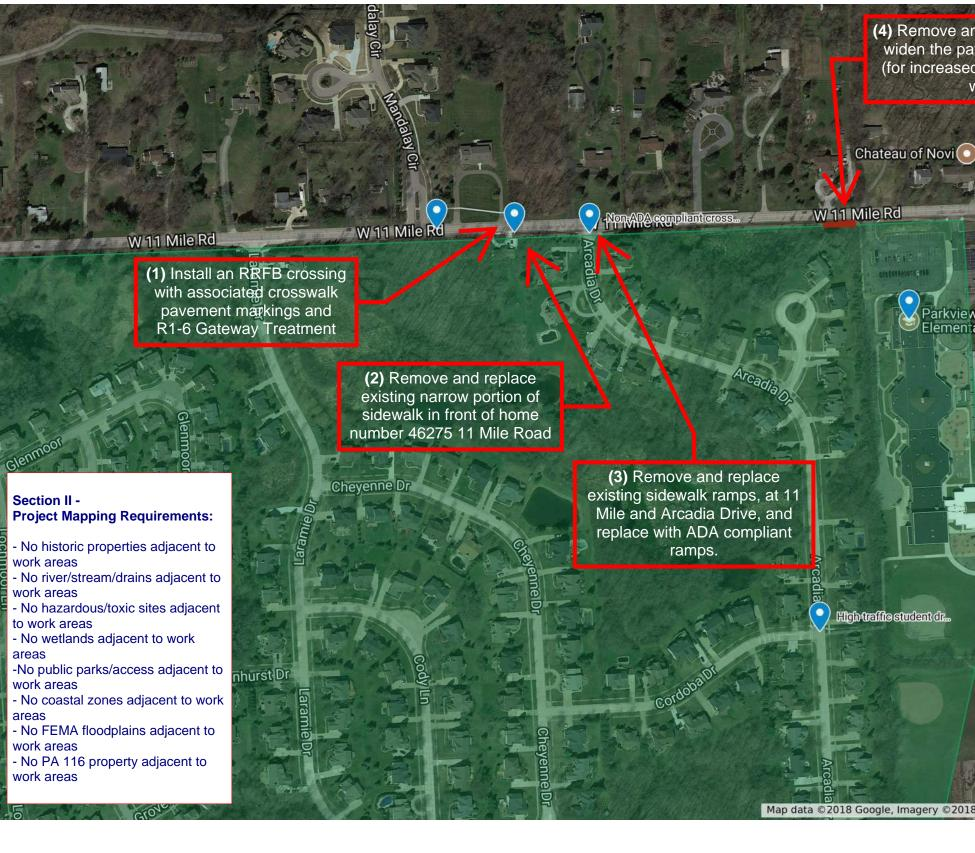
## Proposed Infrastructure Improvements

(1) Install an RRFB crossing with associated crosswalk pavement markings and R1-6 Gateway Treatment

(2) Remove and replace existing narrow portion of sidewalk in front of home number 46275 11 Mile Road

(3) Remove and replace existing sidewalk ramps, at 11 Mile and Arcadia Drive, and replace with ADA compliant ramps.

(4) Remove and replace existing damaged pavement and widen the paved area for the turn south into the school (for increased visibility and more turning room for users with bicycles and wheelchairs)



(4) Remove and replace existing damaged pavement and widen the paved area for the turn south into the school (for increased visibility and more turning room for users with bicycles and wheelchairs) Taft Rd

W 11 Mile Rd W11 Mile Rd 111 11111 Legacy Parkview Elementary School Novi Communit School Distric

Map data ©2018 Google, Imagery ©2018 DigitalGlobe, U.S. Geological Survey, USDA Farm Service Agency

