

## NOVI TOWN CENTER BUILDING X.1 SITE PLAN 10-41A

### **NOVI TOWN CENTER BUILDING X.1, SITE PLAN 10-41A**

Consideration of the request of Novi Town Center Investors, LLC, for a recommendation to City Council for Preliminary Site Plan approval. The subject property is located in Section 14 near the northwest corner of Eleven Mile Road and Town Center Drive, in the TC, Town Center District. The subject property is approximately 35.7 acres and the applicant is proposing to construct an approximately 17,500 square foot retail building to connect the existing Novi Town Center to the proposed Walmart store.

### **Required Action**

Recommend approval or denial of Preliminary Site Plan

REVIEW	RESULT	DATE	COMMENTS
Planning	Approval recommended	10/08/10	<ul> <li>Building setback reductions required (supported by staff).</li> <li>Parking setback variances required (supported by staff).</li> <li>Variance required for loading zone location (supported by staff).</li> <li>Variance required for dumpster location (supported by staff).</li> <li>Variance required for maximum illumination at property line (supported by staff).</li> <li>Issues to address at the time of Final Site Plan submittal.</li> </ul>
Engineering	Approval recommended	10/07/10	Issues to address at the time of Final Site Plan submittal.
Traffic	Approval recommended	09/24/10	<ul> <li>Applicant should discuss parking configuration adjacent to the southwest corner of Building X.1</li> <li>Issues to address at the time of Final Site Plan submittal.</li> </ul>
Landscape	Approval recommended	11/24/10	<ul> <li>Issues to address at the time of Final Site Plan submittal.</li> </ul>
Facade	Approval recommended	10/11/10	<ul> <li>Sec. 9 Waiver supported for underage of brick and overage of concrete "c" brick on the east façade and use of non-copper colored standing seam metal.</li> <li>Materials consistent with the Town Center design shall be used on the south façade in the event the Walmart is not constructed.</li> </ul>
Fire	Approval recommended	10/07/10	<ul> <li>Issues to address at the time of Final Site Plan submittal.</li> </ul>

### Approval - Preliminary Site Plan


In the matter of Novi Town Center Building X.1, SP 10-41A, motion to **recommend approval** of the <u>Preliminary Site Plan</u>, subject to the following:

- a. A permitted reduction of the interior side yard (north) and exterior side yard (east) building setback to 0 feet because:
  - 1.) A reduction in setback, or waiver of a setback altogether, will not impair the health, safety or general welfare of the City as related to the use of the premise or adjacent premises;
  - 2.) Waiver of the setback along a common parcel line between two premises would result in a more desirable relationship between a proposed building and an existing building; and
  - 3.) The adherence to a minimum required setback would result in the establishment of nonusable land area that could create maintenance problems;
- b. The Zoning Board of Appeals granting variances for the lack of parking setbacks in the interior side yard (north) and exterior side yard (east);
- c. The Zoning Board of Appeals granting a variance for the loading zone location;
- d. The Zoning Board of Appeals granting a variance for the location of the dumpster;
- e. The Zoning Board of Appeals granting a variance for the property line illumination levels:
- f. A Section 9 waiver for the underage of brick and overage of concrete "c" brick on the east façade and the use of non-copper colored standing seam metal;
- g. The applicant confirming materials consistent with the Town Center design will be used on the south façade in the event the Walmart is not constructed; and
- h. Compliance with all conditions and requirements listed in the staff and consultant review letters.
- i. (additional conditions here if any)

(This motion is made because the plan is otherwise in compliance with Article 16, Article 24 and Article 25 and all other applicable provisions of the Zoning Ordinance and additional reasons here, if any....)

### <u>Denial</u> - Preliminary Site Plan

In the matter of Novi Town Center Building X.1, SP 10-41A motion to **recommend denial** of the <u>Preliminary Site Plan</u>, (because it is not in compliance with the following sections of the Zoning Ordinance....)





### PLAN REVIEW CENTER REPORT

October 8, 2010

### <u>Planning Review of Preliminary Site Plan</u>

Novi Town Center - Building X.1

SP10-41

### **Petitioner**

Novi Town Center Investors LLC

### Review Type

Preliminary Site Plan

### **Property Characteristics**

Site Location: North of Eleven Mile Road, West of Town Center Drive (Section 14)

Site Zoning: TC, Town Center

Adjoining Zoning: North: TC; South: TC; East (across Town Center Drive): OSC, Office

Service Commercial; West: TC

Current Site Use: Existing Former Mervyn's Store

Adjoining Uses: North: various retail; South: proposed Walmart; East (across Town)

Center Drive): office; West: various retail

School District: Novi Community School District

Site Size: 35.7 acres
 Plan Date: 09/14/10

### **Project Summary**

Novi Town Center is proposing to construct a 17,442 square foot retail building to connect the existing Novi Town Center to the proposed Walmart store. A separate parcel, totaling approximately 12.8 acres, would be split off from the larger Novi Town Center parcel for the proposed Walmart. Parking will be shared between the entire Town Center and the Walmart parcel. This proposal also involves the reconfiguration of a portion of the loading zone for the existing Building D.

### Recommendation

**Approval of the Preliminary Site Plan is recommended.** The plan will be scheduled for an upcoming Planning Commission meeting to be followed by an upcoming City Council meeting. Provided City Council approves the plan, the applicant should make the appropriate corrections to the plan per this and the attached review letters and submit plans for Final Site Plan review.

### Ordinance Requirements

This project was reviewed for conformance with the Zoning Ordinance with respect to Article 16 (TC and TC-1 Town Center Districts), Article 24 (Schedule of Regulations), Article 25 (General Provisions) and any other applicable provisions of the Zoning Ordinance. Items in **bold** below must be addressed by the applicant.

- <u>Building Setback:</u> Due to the proposed parcel split, the interior side (north) yard building setback and exterior side (east) yard are proposed to be 0'. (15' and 50' are required.) The applicant can seek a setback reduction from the City Council. In the TC District, the City Council can reduce building setbacks if the conditions listed in Section 1602.4 are met. Please refer to the planning review chart for specific conditions.
- 2. <u>Parking Setbacks:</u> Due to the proposed parcel split, the interior side (north) yard parking setback is proposed to be 0' and the exterior side (east) yard parking setback is proposed to be 10'. (20' is required.) The applicant should seek variances from the Zoning Board of Appeals.

- 3. <u>Parking Spaces:</u> In order for parking requirements to be fulfilled for the entire site, parking must be shared between the Novi Town Center and the proposed Walmart. **The applicant should include a note on the plans stating parking will be shared between these two sites.**
- 4. Loading Space: Per the Zoning Ordinance, loading space must be located in the rear yard. The applicant has proposed loading space in the exterior side (eastern) yard. The applicant should seek a variance from the Zoning Board of Appeals for the loading zone location. The applicant should also indicate the square footage of the loading zone. It appears vehicles and trucks attempting to access the proposed loading zone for Building D and X.1 will be required to enter from the proposed Walmart parcel and that cross-access easements will be necessary. The applicant should confirm cross-access easements will be provided between the Walmart parcel and the Novi Town Center development.
- 5. <u>Dumpster:</u> All accessory structures must be located in the rear yard. The dumpsters are proposed to be located in the exterior side (eastern) yard. The applicant should seek a variance from the Zoning Board of Appeals for the dumpster location.
- 6. Required Open Space: The provided open space plan appears to indicate the site meets the minimum 15% open space requirement. The applicant should provide area calculations for each area to be counted towards the open space requirement on the Walmart site so that open space calculations can be verified.
- 7. <u>Lighting Plan Required Conditions:</u> The average light level of the surface being lit to the lowest light of the surface shall not exceed 4:1. The applicant should provide the avg/min ratio for the entire site as a whole. The applicant shall also provide information on the color rendition of lamps.
- 8. <u>Maximum Illumination</u>: Maximum illumination at the property line cannot exceed 1 foot candle. This is exceeded in a number of instances. The applicant should adjust the light levels to meet this requirement or seek a variance from the Zoning Board of Appeals.
- 9. <u>Site Plan:</u> Please provide a sheet titled "site plan" showing the proposed exterior changes using an engineer's scale.
- 10. <u>Parcel Split</u>: At this time, no property combination or split has been submitted and the Planning Division has not received a request for condominium approval that would affect the subject property. <u>The applicant must create this parcel prior to Stamping Set approval</u>. <u>Plans will not be stamped until the parcel is created</u>.

### **Response Letter**

A letter from either the applicant or the applicant's representative addressing comments in this and other review letters is required prior to the matter appearing before the Planning Commission and with the next set of plans submitted.

### **Pre-Construction Meeting**

Prior to the start of any work on the site, Pre-Construction (Pre-Con) meetings must be held with the applicant's contractor and the City's consulting engineer. Pre-Con meetings are generally held after Stamping Sets have been issued and prior to the start of any work on the site. There are a variety of requirements, fees and permits that must be issued before a Pre-Con can be scheduled. If you have questions regarding the Pre-Con or to schedule a Pre-Con, please contact Sarah Marchioni [248.347.0430 or smarchioni@cltyofnovi.org] in the Community Development Department.

If the applicant has any questions concerning the above review or the process in general, do not he he he at 248.347.0586 or kkapelanski@cityofnovi.org.

Kristen Kapelansk, AICP, Planner

248-347-0586 or kkapelanski@cityofnovi.org

### PLANNING REVIEW SUMMARY CHART

Project Name: SP10-41 Novi Town Center – Building X.1

Plan Date: 09-15-10

			Meets Require-	
ltem	Required	Proposed	ments?	Comments
Master Plan	Town Center Commercial	No change proposed.	Yes	
Zoning	TC, Town Center	No change proposed.	Yes	
Uses permitted	Uses permitted:  B-1 & B-2 Uses  Office Uses  Public and Quasi-public  Indoor Recreation  Hotels  Outdoor Restaurants  Banks (Drive through not principle)  Residential Dwellings  Day Care Centers  Microbreweries & Brewpubs	No information provided.	Yes	The applicant should check with the Planning Division to confirm that each tenant's proposed use is permitted.
Building Height (Sequions 1602.2 2.2400)	5 stories and 65 feet	28 feet	Yes	
Building Setbacks (Section: 1602-4)	Front: 50' Exterior Side: 50' Interior Side: 15' Rear: 50'	Front (west): 100'+ Exterior Side (east): 0' Interior Side (south): 0' Exterior Side (north):100'+	No	Applicant should seek a setback reduction from the City Council.  Setbacks may be reduced by City Council proving three conditions are met:  (a) That a reduction in setback, or waiver of a setback altogether, will not impair the health, safety or general welfare

liem	Required	Proposed	Meets Require- ments?	Comments	
				of the City as related to the use of the premises or adjacent premise; (b) That waiver of the setback along a common parcel line	
				between two premises would result in a more desirable relationship between a proposed building and an existing	
				building; and (c) The adherence to a minimum required setback would result in	
				the establishment of nonusable land area that could create maintenance problems.	
Parking Setbacks (Sections 2400 & 7602 6)	Front: 20' Side: 20' Rear: 10'	16 new spaces proposed adjacent to proposed Bldg. X.1.  Front (west): 100'+	No	The applicant should revise the plan to meet the required setback or should seek a variance from the Zoning Board of	
		Exterior Side (east): 10' Interior Side (south): 0' Exterior Side (north):100'+		Appeals.  See traffic review letter for additional information on parking	
Architecture / Pedestrian Orientation (Section 1602.7)	Proposed uses, through innovative architecture, shall create a significant	Benches, trash receptacles and a bike rack proposed.	Yes	Please see the façade review letter for additional information relating to architectural	
	pedestrian orientation in keeping with the intent and purpose of these districts.			design.	
	Architectural amenities shall include pedestrian walkways, brick or other approved decorative paving,				

			Meets	·
			Require-	
item	Required	Proposed	ments?	Comments
	coordinated		1	
	pedestrian scale			1
•	lighting, benches, trash	}		
	receptacles, small			
	scale landscape			
	treatments, and major			
	architectural features	1		
	at entranceways and		1	
	focal points of the	·		
	development (e.g.,			
	arch, gateway, bell			
	tower, fountain).			
	_			
	Architectural design	}		
	and facade material		}	
	are to be			
	complimentary to			
	existing or proposed			
•	buildings within the site		· ·	
	and the surrounding			
	area. It is not intended	<i>:</i>	1	
	that contrasts in		1	1
	architectural design			_
	and use of facade			· ·
	materials is to be			·
•	discouraged, but care			}
	shall be taken so that	·		
	any such contrasts will			
	not be so out of			•
	character with existing			
	building designs and			,
	facade materials so as			
	to create an adverse			Ì
	effect on the stability			•
	and value of the			1
	surrounding area.			
Sidewalks	Direct pedestrian	Concrete sidewalks in	Yes	
tsections .	access shall be	front of proposed		
F402 Fane	provided between all	building.		
Moster Plantion	buildings and uses			\
ionduse ov 11)	within a development			
	and between a			
	development and			
	adjacent areas.			

ltem_	Required	Proposed	Meets Require- ments?	Comments
	• •	· .		
Development Amenities Section 1602 (2)	All sites shall provide development amenities in the form of exterior lighting, paved activity nodes, street/sidewalk fumiture, safety paths,	Benches, trash receptacles and a bike rack proposed.	Yes	
	screening walls and planters in accordance with the Town Center Design and Development Study/Technical Reference which is		·	
·	made a part of this Ordinance.			
Signs (Sec. 25(0)	Exterior Signage is not regulated by the Planning Division or Planning Commission.			Please contact Jeannie Niland (248.735.5678).
Exterior Lighting	Photometric plan and exterior lighting details needed at final site plan.	Photometric plan provided.	See Lighting Review Chart	
Parking (Section 2505)	Number of off-street spaces regulated by use in Section 2505.	2,762 spaces for entire center	Yes .	Applicant should provide a note on the plans stating shared parking agreements will be in place between the Novi Town Center and the Walmart parcel.
Parking Space Dimensions (Sec. 2506)	9' x 19' parking space dimensions and 24' wide drives.	9' x 19' with 24' wide drive	Yes	
Barrier Free Spaces Barrier Free	38 spaces required for entire center.	2 additional barrier free spaces provided near proposed Bldg, X.1.	Yes	
<u>Code</u>		46 barrier free spaces provided for entire center		
Barrier Free	8' wide with a 5' wide	Barrier free spaces sized	Yes	

			·	
Item	Required	Proposed	Meets Require- ments?	Comments
Space Dimensions Barrier ree	access aisle (8' wide access aisle for van accessible)	appropriately.		
Barrier Free Signs (Barrier Free Design Graphics Wannell	One barrier free sign is required per space.	One barrier free sign provided for each new space.	Yes	
Loading : Section 2507	Unloading space shall be provided in the rear yard at a ratio of ten (10) square feet for each front foot of building.  173' x 10 = 1,730 sq. ft. of loading required for Bldg. X.1	Loading space proposed in the exterior side (eastern) yard	No	Applicant will need to seek a variance from the Zoning Board of Appeals for the location of the loading zone.  Applicant should provide area calculations for the proposed loading zone.
				It appears cross-access easements should be provided for access to the loading area for Building D and X.1 from the Walmart parcel.
Loading Space Screening (Sec. 2802A-T)	In the TC District, view of loading and waiting areas must be shielded from rights of way and adjacent properties.	Screen wall provided	Yes	The applicant should indicate whether the screen wall will be structurally attached to the building.
Accessory Structure Setback- Dumpster	Accessory structures should be setback a minimum of 10 feet from any building unless structurally attached to the building and setback the same as parking from all property lines; in addition, the structure must be in the rear or interior side yard.	Two dumpsters to be located behind proposed loading zone screen wall setback 15' from nearest building and 20'+ from nearest property line in the exterior side yard.	No	Applicant should relocate the proposed dumpsters or seek a variance from the Zoning Board of Appeals.

ltem	Required	Proposed	Meets Require- ments?	Comments
Dumpster (Chap 21 Sec 21-1/6)	Screening of not less than 5 feet on 3 sides of dumpster required, interior bumpers or posts must also be shown. Enclosure to match building materials and be at least one foot taller than height of refuse bin.	Screening to be provided by proposed buildings and screen wall.	Yes	
Required Open Space (Sec. 1602.8)	Minimum 15% open space required for entire center.	15.6% open space?	Yes?	Applicant should provide square footage calculations for each area to be counted as open space on Walmant open space plan.  Paved sidewalks shall be excluded.

**Lighting Review Summary Chart**Novi Town Center – Building X.1
SP 10-41

	100	Meets	
Item	Required	Requirements?	Comments
Intent (Section 2511.1)	Establish appropriate minimum levels, prevent unnecessary glare, reduce spillover onto adjacent properties, reduce unnecessary transmission of light into the night sky	Yes	
Lighting plan (Section 2511,2.a.1)	Site plan showing location of all existing and proposed buildings, landscaping, streets, drives, parking areas and exterior lighting fixtures	Yes	
Lighting Plan (Section 2511.2.a.2)	Specifications for all proposed and existing lighting fixtures including: Photometric data Fixture height Mounting & design Glare control devices Type and color rendition of lamps Hours of operation Photometric plan	Yes	
Required conditions (Section 2511.3.a)	Height not to exceed maximum height of zoning district or 25 feet where adjacent to residential districts or uses.	Yes	
Required Notes (Section 2511.3.b)	- Electrical service to light fixtures shall be placed underground - No flashing light shall be permitted - Only necessary lighting for security purposes and limited operations shall be permitted after a site's hours of operation.	Yes	

Item Required	Required  Average light level of	Meets Requirements? Yes?	Comments The average minimum ratio
conditions (Section 2511.3.e)	the surface being lit to the lowest light of the surface being lit shall not exceed 4:1.		for the entire site should be no greater than 4:1. Applicant should provide avg/min ratio for entire site as a whole.
Required conditions (Section 2511.3.f)	Use of true color rendering lamps such as metal halide is preferred over high and low pressure sodium lamps.	Yes	
Minimum Illumination (Section 2511.3.k)	- Parking areas- 0.2 min - Loading and unloading areas- 0.4 min - Walkways- 0.2 min - Building entrances, frequent use- 1.0 min - Building entrances, intrequent use- 0.2 min	Yes	
Maximum Illumination adjacent to Non- Residential (Section 2511.3.k)	When site abuts a non- residential district, maximum illumination at the property line shall not exceed 1 foot candle	No	There are a number of instances where lighting at the property line exceeds 1 foot candle. The applicant should adjust light levels to meet Ordinance requirements or seek a variance from the Zoning Board of Appeals.
Cut off Angles (Section 2511.3.1(2))	All cut off angles of fixtures must be 90 degrees when adjacent to residential districts	Yes	

# **ENGINEERING REVIEW**



### PLAN REVIEW CENTER REPORT

October 7, 2010

### **Engineering Review**

Building X.1 at Novi Town Center SP10-41

### Petitioner

Novi Town Center Investors LLC

### Review Type

Preliminary Site Plan

### **Property Characteristics**

Site Location: Novi Town Center

Site Size:

47.77 acres

Plan Date:

September 15, 2010

### **Project Summary**

- Construction of an approximately 17,442 square-foot commercial building associated parking and minor site improvements. The project also includes demolition of approximately 138,349 square-feet of current commercial space and public utilities as well as installation of sanitary sewer to connect Town Center Building "N" to the existing sanitary sewer south. Site access would be provided through the existing Novi Town Center site from Eleven Mile Road and Ingersol Drive.
- Water service would be provided by a lead coming off the existing 8-inch extension from the existing 12-inch water main along the east side of Town Center Drive. A 2-inch domestic lead and a 4-inch fire lead would be provided to serve the building as well as relocating an existing hydrant.
- Sanitary sewer service would be provided from the existing sanitary sewer east of the proposed Building X.1. An additional sanitary sewer line will be added from Building N routing sewage to the south due to the demolition of existing sewer for construction of the Wal-Mart.
- Storm water would be collected the existing at Novi Town Center, be routed through a mechanical treatment structure installed with the Building G and Building F site plans and directed toward the Bishop Creek.

### Recommendation

Approval of the Preliminary Site Plan and Preliminary Storm Water Management Plan is recommended.

### Comments:

The Preliminary Site Plan meets the general requirements of Chapter 11, the Storm Water Management Ordinance and the Engineering Design Manual with the following items to be addressed at the time of Final Site Plan submittal (further engineering detail will be required at the time of the final site plan submittal):

### Additional Comments (to be addressed prior to the Final Site Plan submittal):

### General

- 1. Provide a note on the plans that all work shall conform to the current City of Novi standards and specifications.
- 2. The City standard detail sheets are not required for the Final Site Plan submittal. They will be required with the Stamping Set submittal.
- 3. Provide a note on the demolition sheets that all public utilities will be removed under City of Novi standards. Also add a note to contact the City of Novi Water and Sewer Department a minimum of 72-hours prior to removing any public utilities.
- 4. Provide a traffic control plan including rerouting of traffic during the sanitary work on Eleven Mile Road. Make sure all traffic signage complies with the MMUTCD standards.
- 5. Provide a traffic control sign table listing the quantities of each sign type proposed for the development. Provide a note along with the table stating all traffic signage will comply with the current MMUTCD standards.
- 6. The Non-domestic User Survey form shall be submitted to the City so it can be forwarded to Oakland County. This form was included in the original site plan package.
- 7. Provide a note that compacted sand backfill shall be provided for all utilities within the influence of paved areas, and illustrate on the profiles.

### Water Main

- 8. A gate valve and well are required for at the connection to 8-inch water main. Each GV&W shall be within a water main easement. The proposed fire lead stubbed out to the north does not show a well.
- 9. A valve-box is required for each domestic water lead. These shall also be with a water main easement.
- 10. Three (3) sealed sets of revised utility plans along with the MDNRE permit application (1/07 rev.) for water main construction and the Streamlined Water Main Permit Checklist should be submitted to the Engineering Department for review, assuming no further design changes are anticipated. Utility plan sets shall include only the cover sheet, any applicable utility sheets and the standard detail sheets.

### Sanitary Sewer

- 11. Provide a profile for the proposed sanitary run east of Building X.1.
- 12. Provide a sanitary sewer basis of design for the development on the utility plan sheet.
- 13. Five (5) sealed sets of revised utility plans along with the MDNRE permit application (11/07 rev.) for sanitary sewer construction and the Streamlined Sanitary Sewer Permit Certification Checklist should be submitted to the Engineering Department for review, assuming no further design changes are anticipated. Utility plan sets shall

### Engineering Review of Preliminary Site Plan Building X.1 Novi Town Center SP# 10-41

include only the cover sheet, any applicable utility sheets and the standard detail sheets. Also, the MDNRE can be contacted for an expedited review by their office.

### Storm Sewer

- 14. The proposed MH#21 appears to be in or near the dumpster enclosure. Confirm that the rim will be completely outside of the proposed dumpster enclosure.
- 15. Provide the casting type and other relevant information for each proposed storm structure on the utility plan. Round castings shall be provided on all catch basins except curb inlet structures.

### Paving & Grading

- 16. It is the applicant's responsibility to comply with current ADA requirements.
- 17. Provide additional spot grades as necessary to demonstrate that a minimum 5-percent slope away from the building is provided for a minimum distance of ten feet around the perimeter of the building.
- 18. Provide top of curb/walk and pavement/gutter grades to indicate height of curb adjacent to parking stalls or drive areas.
- 19. Provide ADA accessible ramp details on the plan.

### The following must be submitted at the time of Final Site Plan submittal:

- 20. A letter from either the applicant or the applicant's engineer <u>must</u> be submitted with the Final Site Plan highlighting the changes made to the plans addressing each of the comments listed above <u>and indicating the revised sheets involved</u>.
- 21. An itemized construction cost estimate must be submitted to the Community Development Department at the time of Final Site Plan submittal for the determination of plan review and construction inspection fees. This estimate should only include the civil site work and not any costs associated with construction of the building or any demolition work. *The cost estimate must be itemized* for each utility (water, sanitary, storm sewer), on-site paving, right-of-way paving (including proposed right-of-way), grading, and the storm water basin (basin construction, control structure, pretreatment structure and restoration).

### The following must be submitted at the time of Stamping Set submittal:

- 22. A draft copy of the 20-foot wide easement for the water main to be constructed on the site must be submitted to the Community Development Department.
- 23. A draft copy of the 20-foot wide easement for the sanitary sewer to be constructed on the site must be submitted to the Community Development Department.

### The following must be addressed prior to construction:

24. A City of Novi Grading Permit will be required prior to any grading on the site. This permit will be issued at the pre-construction meeting. Once determined, a grading permit fee must be paid to the City Treasurer's Office.

SP# 10-41

- 25. A Soil Erosion Control Permit must be obtained from the City of Novi. Contact Sarah Marchioni in the Community Development Department (248-347-0430) for forms and information.
- 26. A permit for work within the right-of-way (public utility easements) must be obtained from the City of Novi. The application is available from the City Engineering Department and should be filed at the time of Final Site Plan submittal. Please contact the Engineering Department at 248-347-0454 for further information.
- 27. A permit for water main construction must be obtained from the MDNRE. This permit application must be submitted through the City Engineer after the water main plans have been approved.
- 28. A permit for sanitary sewer construction must be obtained from the MDNRE. This permit application must be submitted through the City Engineer after the sanitary sewer plans have been approved.
- 29. Construction Inspection Fees to be determined once the construction cost estimate is submitted must be paid prior to the pre-construction meeting.
- 30. An incomplete site work performance guarantee for this development will be calculated (equal to 1.5 times the amount required to complete the site improvements, excluding the storm water facilities) as specified in the Performance Guarantee Ordinance. This guarantee will be posted prior to TCO, at which time it may be reduced based on percentage of construction completed.
- 31. A street sign financial guarantee in an amount to be determined (\$400 per traffic control sign proposed) must be posted at the Treasurer's Office.

Please contact Lindon Ivezaj at (248) 735-5694 with any questions.

cc:

Ben Croy, Engineering

Brian Coburn, Engineering

Kristen Kapelanski, Community Development Department

Tina Glenn, Water & Sewer Dept.

### TRAFFIC REVIEW

September 24, 2010

Barbara McBeth, AICP
Deputy Director of Community Development
City of Novi
45175 W. Ten Mile Rd.
Novi, MI 48375



SUBJECT: Building X.1 at Novi Town Center, SP#10-41, Traffic Review of Preliminary Site Plan

Dear Ms. McBeth:

At your request, we have reviewed the above and offer the following recommendation and supporting comments.

### Recommendation

We recommend approval of the preliminary site plan, subject to items shown below in **bold** being satisfactorily addressed on the final site plan.

### **Project Description**

What is the applicant proposing?

1. The applicant, Novi Town Center Investors, LLC (James Clear), proposes to construct approximately 17,442 s.f. of specialty retail space, in-line between the existing T.J. Maxx store (Building D) and the proposed Wal-Mart Superstore. Also included in the site plan are various improvements to the parking areas and sidewalks around the periphery and just outside of the area to be improved by Wal-Mart.

### Traffic Study

Was a study submitted and was it acceptable?

 As discussed in our review letter of September 24, 2010 for the proposed Wal-Mart Supercenter, a single traffic impact study was done (by CESO, Inc.) for the overall Novi Town Center redevelopment, including Building X.1.

### **Trip Generation**

How much traffic would the proposed development generate?

3. According to trip generation rates published by the Institute of Transportation Engineers, 17,442 s.f. of specialty retail space can be expected to generate about 773 trips over a typical weekday, 17 during the AM peak hour and 63 during the PM peak hour. Trip generation on a typical Saturday would likely be comparable to the weekday. It would be

Novi Town Center Building X.1, SP#10-41, Traffic Review of September 2010, page 2

reasonable to expect about 10% of the above trips to be to/from other parts of the Town Center (so-called internal capture).

### Vehicular Access Locations

Do the proposed driveway locations meet City spacing standards?

4. Not applicable.

### Vehicular Access Improvements

Will there be any improvements to the abutting road(s) at the proposed driveway(s)?

5. Not applicable.

### Driveway Design and Control

Are the driveways acceptably designed and signed?

6. Not applicable.

### Pedestrian Access

Are pedestrians safely and reasonably accommodated?

7. The safety of pedestrian traffic between Building X.1 and Building G (and other points to the west) will be enhanced by a 7-ft-wide sidewalk along the proposed "canoe" island in front of Building X.1, a series of four pedestrian ramps, and two marked crosswalks.

### Parking and Circulation

Are parking spaces appropriately designed, marked, and signed? Can vehicles safely and conveniently maneuver through the site?

- 8. The three-legged intersection adjacent to the southwest corner of Building X.I has four parking spaces within the intersection, two for handicapped customers and two undesignated. We are concerned that drivers backing out of these spaces may not always see or otherwise anticipate approaching traffic, especially north-bound traffic coming around the bend with a high-profile van potentially parked in one of the adjacent spaces (e.g., a handicapped space). We recommend that the Planning Commission discuss with the applicant the feasibility of (I) shifting the two handicapped spaces to the north so as to share an access aisle aligned with the pedestrian crossing, (2) deleting the two regular spaces within the intersection, and/or (3) controlling the intersection with all-way STOP signs.
- 9. Although the large "canoe" island along Ingersol at the west end of the proposed Wal-Mart site already exists, the operation of Wal-Mart and other new uses to come (such as Building X.I) will likely increase the amount of traffic using the two access drives at either end of the island. To improve safety at the two internal intersection along these drives immediately east of Ingersol, the six corners lacking a 15-ft curb radius should be rebuilt to that radius prior to repaving the adjacent driving surface.

Our Wal-Mart review called for that applicant to improve only two of these six deficient corners – those on the canoe island itself – since no Wal-Mart traffic will turn adjacent to the other four deficient corners.

- 10. The final site plan should include a detail showing that parking spaces adjacent to raised end islands will be 9 ft wide to the face (not back) of the curb.
- 11. City policy requires reasonable site plan conformance with the Michigan Manual of Uniform Traffic Control Devices. Per MMUTCD Section 3B.18, regular (non-handicapped) parking spaces must be marked in white, not yellow. Since existing parking spaces within the Town Center are marked in yellow, however, we recommend that only the Wal-Mart and certain adjacent parking areas be marked in white. Specifically, the regular spaces between the proposed Wal-Mart property and Ingersol Drive (within the above-cited canoe island), and between the Wal-Mart property and Building N (north and east sides) should be marked in white. All regular spaces north of the Wal-Mart property should be marked in yellow (note that the new spaces adjacent to Building G were recently painted yellow).
- 12. The final site plan should also:
  - (a) Specify 24-inch (MMUTCD-minimum) STOP signs (if any are installed).
  - (b) Include a Signing Quantities summary table.

Sincerely,

BIRCHLER ARROYO ASSOCIATES, INC.


Rodney L. Arroyo, AICP

Vice President

William A. Stimpson, P.E.

William a Stingson

Director of Traffic Engineering





### PLAN REVIEW CENTER REPORT

November 24, 2010

### **Preliminary Landscape Review**

Novi Town Center Building X SP#10-41

### **Petitioner**

Novi Town Center Investors LLC

### Review Type

Preliminary Site Plan

### **Property Characteristics**

• Site Location: North of Eleven Mile Road, West of Town Center Drive

(Section 14)

Site Zoning: TC, Town Center

Adjoining Zoning: North: TC; South: TC; East (across Town Center Drive): OSC,

Office Service Commercial; West: TC

Current Site Use: Existing Former Mervyn's Store

Adjoining Uses: North: various retail; South: proposed Walmart; East (across)

Town Center Drive): office; West: various retail

School District: Novi Community School District

• Plan Date: 08/07/10

### Recommendation

Approval of the Preliminary Site Plan for Novi Town Center Building X SP#10-41 is recommended.

### **Ordinance Considerations**

### Adjacent to Residential - Buffer (Sec. 2509.3.a.)

1. The project site is not adjacent to residential properties.

### Adjacent to Public Rights-of-Way - Berm (Wall) & Buffer (Sec. 2509.3.b.)

1. The project site is not directly adjacent to public right of way.

### Street Tree and Buffer Requirements (Sec. 2509.3.b.)

1. No street trees are required.

### Interior Parking Landscape (Sec. 2509.3.c.)

- 1. Interior Parking Landscape requirements have been met.
- 2. A total of six (6) Parking Lot Canopy Trees are required and have been provided.

### Building Foundation Landscape (Sec. 2509.3.d.)

 A 4' wide landscape bed is required along all building foundations with the exception of access points. Where possible, the Applicant has in-ground landscape beds at the front of the building. Proposed plantings at the east side of the building swerve to screen the loading zone area. 2. A total area of 8' wide multiplied by the length of building foundations is required as foundation landscape area. In total, the Applicant has provided for the necessary landscape area square footage.

### **Loading Zone Screening**

1. Loading zones must be adequately screened to the height of any stored material where practical. The proposed loading zone is screened as much as possible with significant plantings.

### Town Center District (Article 16)

The Town Center District is intended to promote pedestrian accessibility.
 Amenities such as decorative walkways, coordinated pedestrian scale lighting, benches, trash receptacles, small scale landscape treatments and bike racks are strongly encouraged. These amenities could be placed at the building frontage. Any amenities proposed should match the style and character of amenities planed for the adjacent Walmart building.

### Plant List (LDM)

1. The Plant List meets the requirements of the Ordinance and Landscape Design Manual.

### Planting Details & Notations (LDM)

1. The Planting Details and Notations meet the requirements of the Ordinance and Landscape Design Manual.

### Irrigation (Sec. 2509 3.f.(6)(b))

1. All landscape areas are required to be irrigated. Existing site irrigation will be modified to serve the proposed landscape beds.

Please follow guidelines of the Zoning Ordinance and Landscape Design Guidelines. This review is a summary and not intended to substitute for any Ordinance. For the landscape requirements, see the Zoning Ordinance landscape section on 2509, Landscape Design Manual and the appropriate items in the applicable zoning classification. Also see the Woodland and Wetland review comments.

Reviewed by: David R. Beschke, RLA


### **Financial Requirements Review**

To be completed at time of Final Site Plan Review.

Item	Amount	Verified	Adjustment	Comments
Full Landscape	\$			Includes street trees.
Cost Estimate	16,318.50			Does not include irrigation costs.
Final Landscape Review Fee	\$ 244.77			1.5% of full cost estimate  Any adjustments to the fee must be paid in full prior to stamping set submittal.

**Financial Requirements (Bonds & Inspections)** 

Item	Required	Amount	Verified	Comments
Landscape Cost Estimate	YES	\$ 21,318.50	,	Does not include street trees. Includes irrigation.
Landscape Financial Guaranty	YES	\$ 31,977.75		This financial guarantee is based upon 150% of the verified cost estimate. For Commercial, this letter of credit is due prior to the issuance of a Temporary Certificate of Occupancy. For Residential this is letter of credit is due prior to preconstruction meeting.
Landscape Inspection Fee (Development Review Fee Schedule 3/15/99)	YES	\$ 1279.11		For projects up to \$250,000, this fee is \$500 or 6 % of the amount of the Landscape cost estimate, whichever is greater.  This cash or check is due prior to the Pre-Construction meeting.
Landscape Administration Fee (Development Review Fee Schedule 3/15/99)	YES	\$ 191.86	STATE OF THE PROPERTY OF THE P	This fee is 15% of the Landscape Inspection Fee. This cash or check is due prior to the Pre-Construction meeting.
Transformer Financial Guarantee	YES	\$ 500		\$500 per transformer if not included above.  For Commercial this letter of credit is due prior to the issuance of a Temporary Certificate of Occupancy.  For Residential this is letter of credit is due prior to preconstruction meeting.
Street Tree Financial Guaranty	NO	\$ 0		\$400 per tree.
Street Tree Inspection Fee	NO	\$0		6% of the Street Tree Bond as listed above.
Street tree Maintenance Fee	NO .	\$0	117 200 177 277 277 277 277 277 277 277 277 277	\$25 per tree.
Landscape Maintenance Bond	NO	\$ 2,131.85		10% of verified cost estimate due prior to release of Financial Guaranty.





October 11, 2010

City of Novi Planning Department 45175 W. 10 Mile Rd.
Novi, MI 48375-3024

Attn: Ms. Barb McBeth – Director of Community Development

Re: FACADE ORDINANCE - Preliminary Site Plan Review

Novi Town Center Bldg. X.1, SP10-41

Façade Region: 1, Zoning District: TC, OS-C

### Dear Ms. McBeth:

The following is the Facade Review for Preliminary Site Plan for the above referenced project based on the drawings prepared by Yah Yee Associates, Architects, dated September 19, 2010. The percentages of materials proposed for each façade are as shown on the table below. The maximum (and minimum) percentages allowed by the <u>Schedule Regulating Façade Materials</u> of Ordinance Section 2520 are shown in the bottom row. Materials that are in non-compliance with the Facade Schedule are highlighted in bold.

	East	West	South (N/A)	North (N/A)	Ordinance Maximum (Minimum)
BRICK	0%	61%	Note 1	N/A	100% (30%)
CONCRETE "C" BRICK	76%	0%	Note 1	N/A	25%
EIFS	24%	21%	Note 1	N/A	25%
STANDING SEAM METAL (AWNINGS)	0%	18%	Note 1	N/A	25% (Note 3)

As shown above the percentage of Brick is below the Ordinance minimum and the percentage of Concrete "C" Brick exceeds the Ordinance maximum on the east facade. Note 3 of the Facade Chart requires that Standing Seam Metal roofs be copper colored.

Note 1- Building X.1 is configured as the connecting link between the existing Town Center building "D" and the proposed Walmart Superstore to the south. Building X.1 will be directly connected to and will share a common storefront with the Walmart at this location. Please refer to the Walmart review letter for comments regarding architectural compatibility of the connected buildings. It is noted that the south facade of Building X.1 may be exposed to view in the event the Walmart is delayed or not constructed. The applicant should clarify that materials consistent with the Town Center design such as Brick will be used on the south facade in this event. The Planning Commission may wish to stipulate a timeframe for installation of such materials.

Recommendation: The use of non-copper colored standing seam metal is consistent with the Section 9 Waiver previously granted by the Planning Commission on this project. The use of Concrete "C" Brick is consistent with adjacent structures which have painted CMU on service area facades. The design is consistent with the intent and purpose of Ordinance Sections 1602.9 and 2520. A Section 9 Waiver is therefore recommended subject to satisfactory arrangements for the south facade.

### Notes to the Applicant:

1. Inspections - The City of Novi requires Façade Inspection(s) for all projects. Materials displayed on the approved sample board will be compared to materials delivered to the site. It is the applicant's responsibility to request the inspection of each façade material at the appropriate time. This should occur immediately after the materials are delivered. Materials must be approved before installation on the building. Please contact the Novi Building Department's Automated Inspection Hotline at (248) 347-0480 to request the Façade inspection.

Sincerely,

DRN & Associates, Architects PC

Douglas R. Necci, AIA

## **FIRE REVIEW**



CITY COUNCIL

Mayor David B. Landry

Mayor Pro Tem Bob Gatt

Terry K. Margolis

Andrew Mutch

Kathy Crawford

Dave Staudt

Justin Fischer

City Manager Clay J. Pearson

**Director of Public Safety** David Molloy

**Director of Fire and EMS**Jeffrey Johnson

October 7, 2010

TO: Barbara McBeth, Deputy Director of Community Development, City of Novi

RE: Novi Town Center Building X.1

SP#: 10-41, Preliminary Site Plan

### **Project Description:**

Demolition of existing retail buildings in order to build a new Walmart Superstore building and construction of a 17,442 S.F. building between the new Walmart store and the existing 'D' retail building.

### Comments:

- 1. The hydrant locations shall be changed as followings:
  - a. Install a hydrant in front of this new building in the end parking island at the project separation line between this project and the Walmart project.
  - b. Delete the hydrant (FH2) at the rear of the building. This is not needed and would be unusable in a fire due to the proximity to the building.
- The Fire Department Connection shall be relocated to the front side of the building, in an approved accessible location, within 100' of a hydrant. This shall be shown on the Utility Plan sheet.
- 3. The fire protection water main lead shall be separated from the domestic water main lead.
- 4. The control valve on the fire protection water main shall be in a well or it shall be a monitored post indicator valve.

### Recommendation:

This plan is **Recommended for Approval** with the above comments being corrected on the next plan submittal.

Sincerely,

Michael W. Evans

Fire Marshal

CC:

file

Novi Fire Department 42975 Grand River Ave. Novi, Michigan 48375 248.349-2162 248.349-1724 fax

cityofnovi.org

### APPLICANT RESPONSE LETTER



Revised December 1, 2010

November 8, 2010

Ms. Kristen Kapelanski Community Development, City of Novi 45175 W. Ten Mile Road Novi, MI 48375

RE:

Novi Town Center – Building X.1, SP #10-41

Preliminary Site Plan Submittal Novi, MI

### Ms. Kapelanski:

We have reviewed the City of Novi's preliminary site plan review comments, dated October 8, 2010. We offer the following responses to each item. The plans will be revised accordingly for the pending Final Site Plan submittal.

### **Planning Comments:**

- 1-5. See Architectural response.
- 6. We will submit the revise open space plan and calculations to better describe the Walmart and Novi Town Center open space. Note: this revised plan has been included in the Walmart revised plans resubmitted on 11/08/2010.
- 7,8. See Architectural response.
- 9. We will provide a Site Plan sheet showing the proposed exterior changes.
- 10. See Architectural response.

### **Engineering Comments:**

- 1. General Notes Number 1 on Sheet C1.1 states that all work is to conform with the City of Novi's Standards and Specifications.
- 2. The City's Standard Details will be included in the Stamping Set Submittal.
- 3. A note will be added that all utilities that are to be demolished will be removed, cut and capped per City of Novi standards. We will also add a note requiring the Contractor to contact City of Novi Water and Sewer Department 72 hours prior to any utility demolition.
- 4. A Traffic Control Plan, per MMUTCD will be developed and submitted for the sanitary sewer construction within 11 Mile Road
- 5. A traffic control sign table and a note that all sign shall conform to the MMUTCD will be provided.
- 6. A Non-domestic User Survey will be prepared and submitted for the sanitary sewer relocation.



- 7. A note will be included stating that all utilities within the influence of pavement will be compacted sand backfill. Likewise it will be indicated on the profiles as well.
- 8. A Gate Valve and Well will be added to the 8" water main at the connection.
- 9. A valve box is shown for the domestic water service.
- 10. 3 plan sets will be prepared and submitted to the City for review and if appropriate will be forwarded on to the MDNRE for water main permitting
- 11. We will add a profile for the new sanitary east of Building X.1.
- 12. A sanitary sewer basis of design will be prepared and included on the utility plans.
- 13. 5 plan sets will be prepared and submitted to the City for review and if appropriate will be forwarded on to the MDNRE for sanitary sewer permitting.
- 14. The plan will be revised so no storm manholes fall within the dumpster pad.
- 15. Frame and Casting chart will be added to the utility plans. Round casting will be utilized for catch basin within the pavement (not adjacent to a curb).
- 16, All ADAAG will be followed.
- 17. Grades will be proved to show 5% for ten feet in green belt surrounding proposed buildings. (Note: no green belt is adjacent to building X.1)
- 18. Gutter, top of curb and top of walk grades will be provided.
- 19. ADA ramps will be detailed on the grading plans.
- 20. A letter will be prepared and submitted with the revised plans outlining all changes and indicate which sheet had been modified. A statement will be included that all changes to the plans have been identified in said letter.
- 18. An itemized cost estimate will be submitted to the Community Development Department.
- 22-23. Easements for the water main and the sanitary sewer will be submitted to the Community Development Department.
- 24-31. All fees, guarantees and permits will be submitted and paid for prior to construction.

### **Traffic Comments:**

1-7. N/A



- 8. We will revise the intersection near the Southwest corner of Building X.1 to address the traffic engineers concern.
- 9. We will review the six corners adjacent to Ingersol Drive and address the traffic engineers concern.
- 10. All parking spaces will be detailed and identified as being 9 ft. wide. (face of curb to face of curb).
- 11. We will continue to use yellow pavement markings on the Novi Town Center property.
- 12a,b. All signs will conform to the MMUTCD and a sign table will be provided.

Landscape Comments:

All landscape review letter comments have now been addressed.

### Façade Comments:

See Architectural response

### Fire Marshal Comments:

- 1a,b. A hydrant will be installed in the island between the Walmart and Novi Town Center sites, across the drive from the southwest corner of Building X.1. Fire Hydrant FH2 will be eliminated from the plan.
- 2. The FDC will be located at the front of the X.1 building within 100 ft. of the new hydrant.
- 3. The fire suppression line will be independent from the domestic water service.
- 4. The fire suppression line will have a gate, valve and well.

We appreciate your comments and if there is any additional information we can provide please contact me.

Respectfully,

Giffels-Webster Engineers, Inc.

Michael W. Marks, P.E.

Project Manager



November 8, 2010

Novi Town Center, Building "X.1" SP # SP-41 City Review Letter Response

Planning Review dated 10-8-10:

### Ordinance Requirements

- 1. A note will be added to Site Plan sheet A 1.1stating that a City Council waiver will be requested to reduce the South, interior building side yard from the 15' required per ordinance to 0', and to reduce the East, exterior building side yard from the 50' required per ordinance to 0'.
- 2. A note will be added to Site Plan sheet A 1.1 stating that a Z.B.A. variance will be requested to reduce the South, interior parking side yard from the 20' required per ordinance to 0' and to reduce the East, exterior parking side yard from the 20' required per ordinance to 0'.
- 3. A note will be added to Site Plan sheet A 1.1 stating that a shared parking agreement will exist between the Walmart parcel and the Novi Town Center parcel.
- 4. The following notes will be added to Site Plan sheet A 1.1:
  - a. A Z.B.A. variance will be requested to allow the loading zone in the East side yard in lieu of the rear yard as required by ordinance.
  - b. The square footage of the loading zone will be shown.
  - c. A cross-access easement will exist between the Walmart parcel and the Novi Town Center parcel.
- 5. A note will be added to site plan sheet A 1.1 stating that a Z.B.A. variance will be requested to allow the dumpsters to be located in the East side yard in lieu of the rear yard as required by ordinance.
- 6. More specific open space area calculations will be added to Landscape sheet L 0.1 for city confirmation.
- 7. A note will be added to Photometric sheet SE 0.1 stating that the avg/min light level ratios have been provided on a phase by phase basis. A note will also be added to this sheet giving more info. with regard to the lamp color rendition.
- 8. A note will be added to Photometric sheet SE 0.1 stating that a variance will be requested to allow foot candle light levels to exceed 1.0 at shared interior property lines. This condition exists due to one shared contiguous parking field.
- 9. The name of sheet A 1.1 will be changed to Site Plan in lieu of Master Plan. A dash line will also be added to indicate the buildings being demolished.

37911 West Twelve Mile Road Farmington Hills, MI 48331 (248) 489-9160 FAX: (248) 489-0133 E-Mail: wya@wahyeeassoc.com



10. A note will be added to Site Plan sheet A 1.1 stating that a parcel split will be filed for and in place prior to final site plan approval.

Additional comments from Planning Review Summary Chart

1. A note will be added to Site Plan sheet A 1.1 stating that the TJ Maxx loading dock screen wall will be structurally attached to the building.


Additional comment from the Walmart Planning Review Summary Chart (page 6)

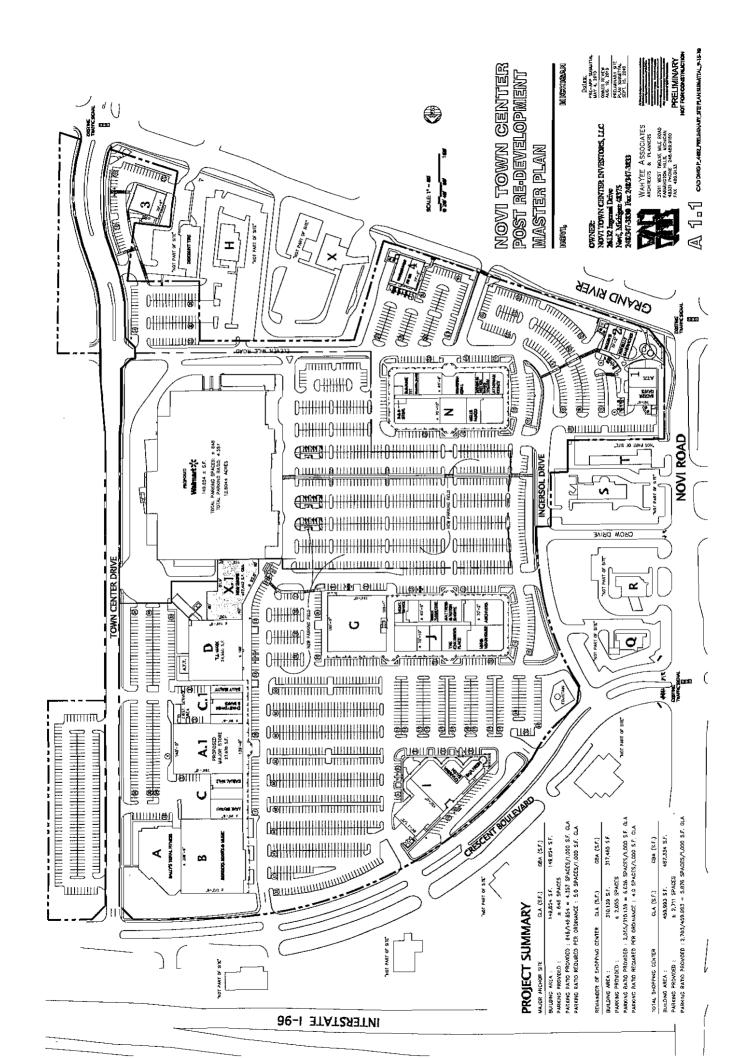
- 1. The number of barrier free parking spaces will be included in the project summary on Site Plan sheet A 1.1.
- Facade Review dated 10-11-10:

### Comments:

A note will be added to Building And Partial Site Plan sheet A 2.1, and to Building Elevation sheet A 4.1stating that the South wall of Building X.1 will not use façade materials similar to the West wall of Building X.1. The intention is that Building X.1 will be built in conjunction with Walmart.

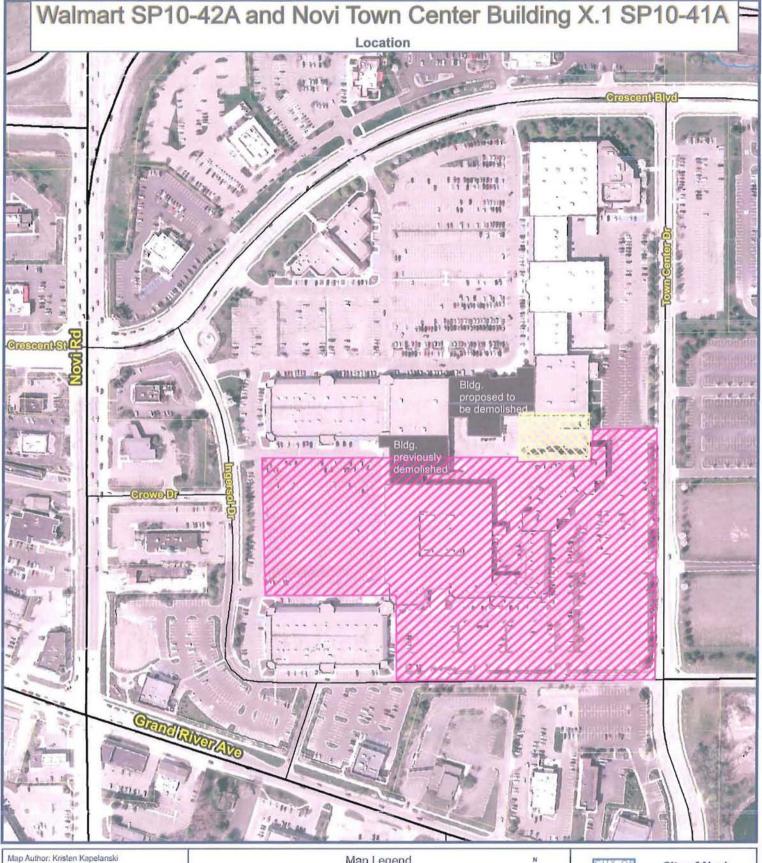
A City Council Section 9 waiver will be requested to use black and green metal awnings, consistent with previous phases of the Novi Town Center Redevelopment, in lieu of the copper color required per ordinance.





### MAPS

Location/Air Photo Zoning Future Land Use Natural Features



Date:November 30, 2010 Project: Walmart SP10-42A and Bldg. X.1 SP10-41A Version #: 1.0

### MAP INTERPRETATION NOTICE

MAY INTERPRETATION NOTICE

May information depicted is not intended to replace or substitute for any official or primary source. This may was intended to meet. National May Accuracy Standards and use the most recent, accurate sources available is the people of the City of Nov. Boundary measurements and area calculations are approximated at should not be construed as survey measurements performed by a licensed Michigan Burveyor as defined in Michigan Public Act 12 of 1970 at amended. Pleased contact the City OIS Manager to confirm source and accuracy information related to this map.

### Map Legend



Bldg. X.1 Project Area (Approx.)



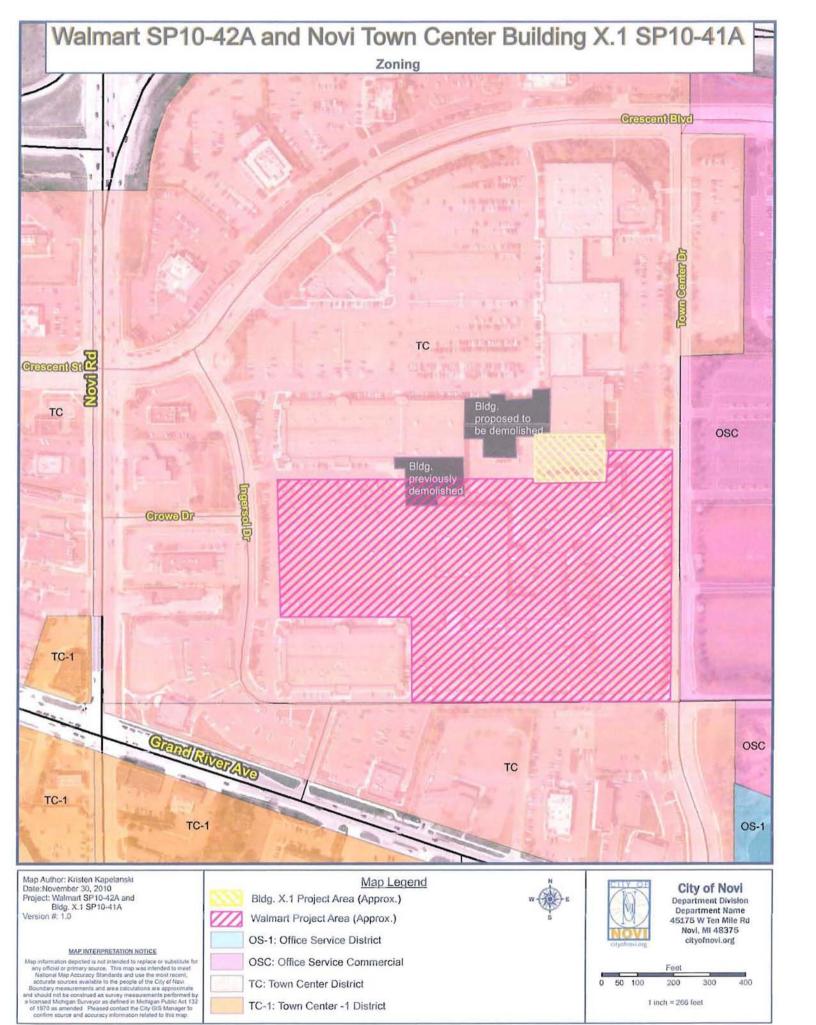
Walmart Project Area (Approx.)

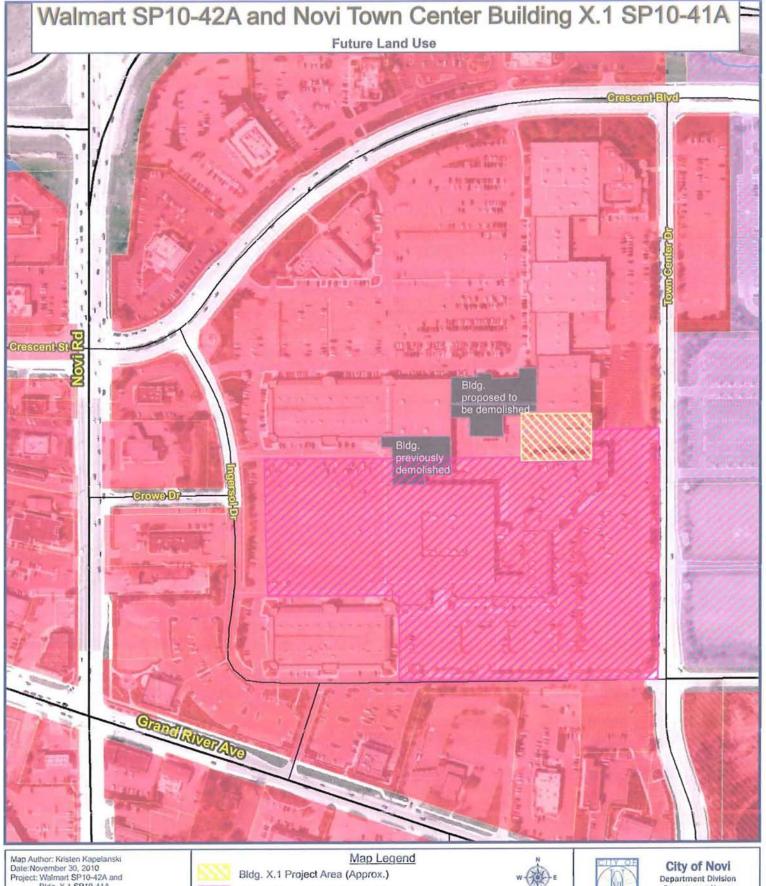


### City of Novi

Department Division Department Name 45175 W Ten Mile Rd Novi, MI 48375 cityofnovi.org

0	50	100	200	300	400
0	50	100	200	300	







### MAP INTERPRETATION NOTICE

Map information depicted is not intended to replace or substitute for any official or printery source. This map was intended to meet National Map Accuracy Standards and use the most recent, accurate sources available to the people of the City of Novi Boundary measurements and are acclusions are approximate and chould not be constituted as survey measurements performed by a Seensed Michigan Sorreyor as defined in Michigan Public Act 132 of 1970 as amended. Pleasand contact the City GIS Manager to confirm source and accuracy information related to this map.

Walmart Project Area (Approx.)

Office Research Development Technology

Office Commercial

TC Commercial

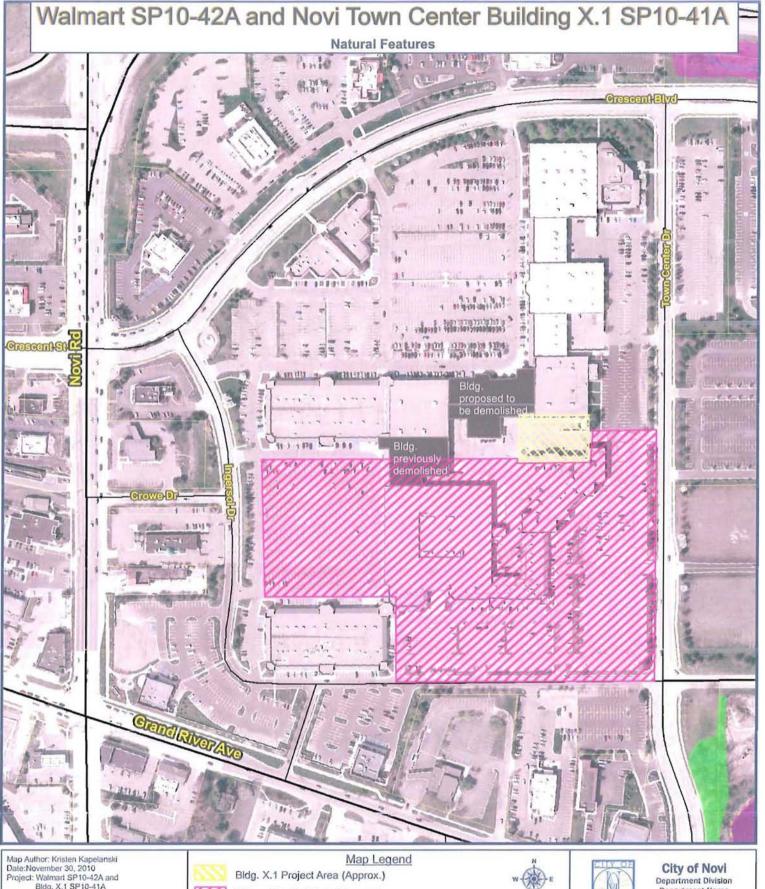
TC Gateway



Department Name 45175 W Ten Mile Rd Novi, MI 48375 cityofnovi.org

-		-			
0	50	100	200	300	400

1 inch = 266 feet



Project: Walmart SP10-42A and Bldg. X.1 SP10-41A

### MAP INTERPRETATION NOTICE

MAP\_INTERPRETATION NOTICE

Map information depoted is not intended to replace or substitute for any efficial or primary source. This map was intended to meet. National Map Accuracy Standards and use the most recent, socrutate sources available to the people of the City of Novi. Boundary measurements and area calculations are approximate and chould not be constitude as survey measurements performed by a licensed Michigan Surveyor as defined in Michigan Public Act 13 of 1970 as amended. Pleasand contact the City GIS Manager to confirm source and accuracy information related to this map.

Walmart Project Area (Approx.)

Wetland Areas

Woodlands



Department Name 45175 W Ten Mile Rd Novi, MI 48375 cityofnovi.org

	Feet							
0	50	100	200	300	400			

1 inch = 266 feet