# **CITY of NOVI CITY COUNCIL**



Agenda Item G February 21, 2012

**SUBJECT:** Approval of Amendment to Easement from Alan Hudson and Judith Whittum-Hudson for an existing Ingress/Egress easement granted to the City and recorded in L. 13010, P. 720 through 722, Oakland County Records, to revise the location of the easement description to reflect the revised location of the storm water detention basin access on the property located at 44550 Thornton Lane (parcel 22-15-376-026).

SUBMITTING DEPARTMENT: Department of Public Services, Engineering Division

## CITY MANAGER APPROVAL:

## BACKGROUND INFORMATION:

Engineering staff has been working with the owner of the property located at 44550 Thornton Lane (parcel 22-15-376-026) to amend an existing ingress/egress easement granted to the City in 1992 that provides access to the city-owned Leavenworth Regional Storm Water Detention Basin. The City plans to improve the existing access drive as part of the 2012 Regional Storm Water Detention Basin Improvement project that is currently in the design phase. It is customary for Engineering staff to initiate contact with property owners adjacent to the project to make them aware of the project and the potential impacts on their property. In this case, the property owner requested that the plans be amended to save a stand of trees within the existing access easement that help screen the property from Grand River Avenue. The attached map shows the general location of the access drive area.

The attached Amendment to Easement would revise the legal description for the Ingress/Egress easement to reflect the amended location for the proposed access drive on the property, and would vacate the portion of the easement that will no longer be used or needed.

The amendment along with associated legal descriptions and exhibits have been reviewed and approved by Engineering staff and the City Attorney's office (see attached February 9, 2012 letter from Beth Kudla Saarela).

**RECOMMENDED ACTION:** Approval of Amendment to Easement from Alan Hudson and Judith Whittum-Hudson for an existing Ingress/Egress easement granted to the City and recorded in L. 13010, P. 720 through 722, Oakland County Records, to revise the location of the easement description to reflect the revised location of the storm water detention basin access on the property located at 44550 Thornton Lane (parcel 22-15-376-026).

	1	2	Y	N		1	2	Y	N
Mayor Gatt					Council Member Margolis				
Mayor Pro Tem Staudt					Council Member Mutch				
Council Member Casey					Council Member Wrobel				
Council Member Fischer							-		

# Leavenworth Regional Detention Basin Improvements Ingress/Egress Easement Amendment

# LEAVENWORTH REGIONAL DETENTION BASIN

Relocated Portion of Ingress/Egress Easement

Existing Ingress/Egress Location

Eleven Mile Rd

Author: Croy 2/10/2012 Project: Leavenwo /ersion #: v1.0 rth Improvements

MAP INTERPRETATION NOTICE

R



City of Novi Engineering Division Department of Public Service 26300 Delwal Drive Novi, MI 48375 cityofnovi.org

1 inch = 100 feet

100

150



30903 Northwestern Highway P.O. Box 3040 Farmington Hills, MI 48333-3040 Tel: 248-851-9500 Fax: 248-851-2158 www.secrestwardle.com

Elizabeth Kudla Saarela Direct: 248-539-2846 bsaarela@secrestwardle.com

## Ben Croy, Civil Engineer City of Novi Department of Public Services Field Services Complex 26300 Lee BeGole Drive Novi, MI 48375

#### Re: Amendment to Ingress/Egress Easement Leavenworth Basin - Hudson Property Our File No. 55142.NOV

Dear Mr. Croy:

In the early 1990s, the property owner of 44550 Thornton Lane granted an Ingress/Egress Easement to the City to access the Leavenworth Basin by crossing the Thornton Lane Property. The City currently intends to make improvements to the Leavenworth Basin and the Ingress/Egress Area. The Ingress/Egress Easement currently passes through a large stand of existing trees. In order to save the trees, you have confirmed that the Ingress/Egress Easement can be relocated by shifting it a few feet to the northeast of the existing easement. The current property owner of 44550 Thornton Lane is in agreement with the proposal so long as the easement area no longer being used is terminated. We have prepared and the property owner has executed the enclosed Amendment to Ingress/Egress The Amendment to Easement amends the location of the Easement. Ingress/Egress Easement Area only for the purpose of shifting the location a few feet to the northeast. The original easement location will be released.

We have received and reviewed, and enclosed please find a copy of the executed Amendment to Ingress/Egress Easement. Except for the location of the easement area, all other terms of the original Easement will remain the same. The terms of the Amendment are satisfactory for this purpose. It is our understanding that the City's Engineering Division has approved the attached exhibits showing the relocated easement area. The Amendment to Easement may be placed on City Council's next available Consent Agenda for approval.

If you have any questions regarding the above, please call me.

Very truly yours,

Elizabeth Kudla Saarela / ses

## EKS

C:

## Enclosures

Maryanne Cornelius, City Clerk (w/Enclosures) Rob Hayes, DPS Director (w/Enclosures) Brian Coburn, Engineering Manager (w/Enclosures) Thomas R. Schultz, Esquire (w/Enclosures)

COUNSELORS AT LAW

1818347\_1.doc

Alan P. Hudson Judith Wittum-Hudson 44550 Thornton Lane Novi, MI 48375

Mr. Ben Croy, PE Civil Engineer City of Novi Department of Public Services Field Services Complex 26300 Delwal Drive Novi, MI 48375

Re: Amendment to Easement, Grant of Temporary Easement

Dear Mr. Croy:

In connection with amendment to Ingress/Egress Easement we deliver to you, as the duly constituted representative of the City of Novi, the following documents, executed by us and to be held in trust upon the conditions stated below:

- 1. Amendment to Ingress/Egress Easement.
- 2. Temporary Access Easement.

These documents are to be held in trust for further use by the City of Novi conditioned upon:

- 1. The City of Novi, fully executes both the Amendment to Ingress/Egress Easement and Temporary Access Easement as same are tendered with this letter.
- 2. The City of Novi duly vacates that portion of the Ingress/Egress Easement and notes same in item no. 2 of the Amendment to Ingress/Egress Easement.

In the event that the City of Novi cannot comply with the terms hereof within the next sixty (60) days, the documents are to be returned to the undersigned and shall not have had any effect.

Please provide copies of the fully executed documents upon the compliance with the conditions recited above.

Very truly yours,

Alan P. Hudson

whith Whith The

2/3/12

Judith Whittum Hudson

#### TEMPORARY ACCESS EASEMENT

Alan Hudson and Judith Whittum-Hudson, whose address is 44550 Thornton Lane, Novi, MI 48375, the "Owners" of the "Property," described as 44550 Thornton Lane (Parcel Number 50-22-15-376-026), hereby grant the City of Novi and its contractor (or subcontractors) permission to access, move men and equipment on and through, the right to store materials and remove and store excavated earth, remove vegetation and alter the underlying land in, over, upon and through the property described above in the particular areas shown in Exhibit A, attached.

The anticipated "Work" on the Property will include the removal and relocation of a portion of the existing Leavenworth Storm Water Detention Basin access drive to allow for the preservation of a stand of trees, and restoration of surrounding areas disturbed during construction to pre-construction conditions. The existing access drive base material will be removed in the area being vacated, and the area will be restored with topsoil, seed and mulch. The new access drive will be constructed using turf pavers in the area from the driveway to a point approximately 75 feet to the northwest. The remainder of the access drive will be constructed with appropriate aggregate materials.

It is expected that the work will be completed by summer 2012. This access easement shall expire on December 31, 2012.

The City of Novi shall provide adequate assurances to the owners, including the naming of owners as additional insured's for and during the course of the work on all liability insurance, payment and/or performance bonds or insurance, and workman's compensation insurance. This provision shall in no way relieve the City from its obligations under the Easement Agreement of September 24, 1992, pursuant to the Amendment to Ingress/Egress Easement dated \_\_\_\_\_\_.

Owners acknowledge that this Easement is freely and voluntarily being executed by Owners after having been apprised of all relevant information and data and other information relevant to the Work. Furthermore, Owners acknowledge that in executing this Easement it does not rely on any inducements, promises or representations made by the City or its representatives, other than those set forth in the terms of this agreement. Owners further acknowledge and represent that they are the sole owners of the Property and/or that they have the right and authority to bind all other individuals or entities that have an interest in the Property, and have been duly authorized to do so.

By signing this Easement, Owners acknowledge that they have read it in its entirety and had the terms used herein, and the potential consequences thereof, explained to it by their own advisor. This Easement prevails over prior communications regarding the matters contained herein between Owners and the City or its representatives.

IN WITNESS WHEREOF, the undersigned has executed this Easement this 2 day of FEBRUMY, 2011.

OWNERS

Alan Hudson

h.l.

Midith Whittum-Hudsor

44550 Thornton Lane **Contact Mailing Address** 

241-374-925

Phone Number

Date

Date

Novi, MI 48375 City, State, Zip

313-577-55

Fax Number

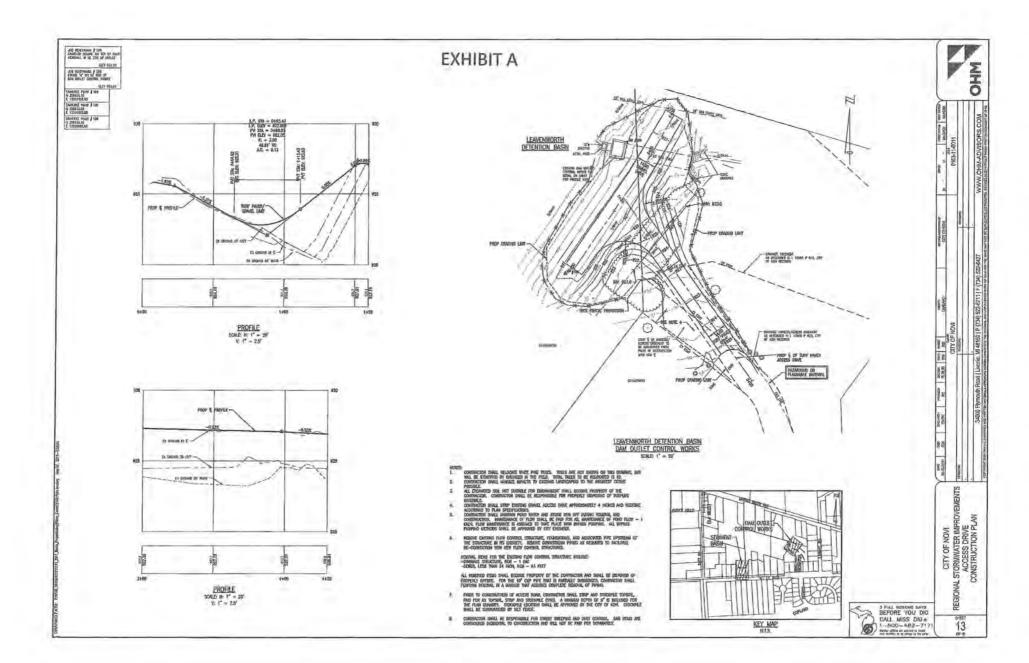
When signed, please return to: Ben Croy City of Novi Department of Public Services **Engineering Division** 26300 Delwal Drive Novi, MI 48375

C:\NrPortbl\imanage\BKUDLA\1341169\_1.DOC

Subscribed and swom before me, this day of <u>FEALURE</u>, 20/L, a Notary Public in and for <u>WAYNE</u> County. State of

(Signature) NOTARY PUBLIC My Commission expires ,2017

MARILYN S. TROUTMAN NOTARY PUBLIC, STATE OF MI COUNTY OF WAYNE MY COMMISSION EXPIRES Oct 13, 2017 ACTING IN COUNTY OF OAKLAND



## AMENDMENT TO INGRESS/EGRESS EASEMENT

THIS AMENDMENT TO INGRESS/EGRESS EASEMENT ("Amendment") is made and executed this <u>3</u><sup>20</sup> day of <u>EBRUARY</u>, 2011, by City of Novi, a Michigan Municipal Corporation, whose address is 45175 West Ten Mile Road, Novi, Michigan 48375 ("Grantee") and Alan Paul Hudson and Judith Whittum-Hudson, husband and wife, whose address is 44550 Thornton Lane, Novi, MI 48375 (the "Grantors").

## WITNESSETH:

WHEREAS Grantors owns property in the City of Novi, which property is described in the attached and incorporated Exhibit A (the "Property"), more commonly known as:

44550 Thornton Lane, Novi, MI 48375

Tax Parcel 22-15-376-026

WHEREAS, Grantors' predecessors in interest conveyed an Ingress/Egress Easement over, upon, across, in, through and under the Property, for purposes of ingress and egress to and from a drainage easement area, which Ingress/Egress Easement is dated September 24, 1992, and recorded on October 19, 1992, in Liber 13010, Pages 720 through 722, and recorded again in Liber 13105, Pages 816 through 818, Oakland County Records (the "Existing 20 Ft Ingress-Egress Easement") as shown in the attached and incorporated Exhibits A and B; and

WHEREAS, Grantors and Grantee seek to revise the location of a portion of the Existing 20 Ft Ingress-Egress Easement so that it is less intrusive to the Property in that relocation of the portion easement will allow for the preservation of existing trees. Therefore, the legal description of the Existing 20 Ft Ingress-Egress Easement has been revised to relocate a portion of the easement area closer to the outside boundary of the property away from an existing stand of mature trees. The Grantors and Grantee intend by this Amendment to revise the legal description of the Existing 20 Ft Ingress-Egress Easement accordingly.

NOW, THEREFORE, upon the recording of this Amendment in the office of the Oakland County Register of Deeds, said Existing 20 Ft Ingress-Egress Easement shall be amended as follows:

- The Existing 20 Ft Ingress Easement shall be amended in part, and Grantors hereby grant an amended easement (the "Amended 20 Ft Ingress-Egress Easement") that shall consist of the Amended 20 Ft Ingress-Egress Easement described in the attached and incorporated Exhibit A.
- That portion of the easement no longer required as described on the attached and incorporated Exhibit A (the "Abandoned Portion of 20 Ft Ingress-Egress Easement"), is hereby vacated by Grantee pursuant to Resolution of City Council dated
- In all respects, other than as hereinabove indicated, the Existing 20 Ft Ingress-Egress Easement is hereby ratified, confirmed and redeclared.
- This instrument shall run with the land first described above and shall be binding upon and inure to the benefit of the Grantors, Grantee, and their respective heirs, representatives, successors and assigns.
- This instrument shall be binding and inure to the benefit of the parties hereto, their heirs, representatives, successors and assigns.

Dated this 3rd day of February ,2012

GRANTORS:

By: Alan Paul Hudson

Judit White Budson

By. Judith Whittum-Hudson

STATE OF COUNTY OF

) ) SS

This Deed was acknowledged before me on this  $\frac{k_p}{k_p}$  day of <u>FEBRUARY</u>, 201), by Alan Paul Hudson and Judith Whittum-Hudson, husband and wife.

Marif S. Irontma

MARILYN S. TROUTMAN NOTARY PUBLIC, STATE OF MI COUNTY OF WAYNE MY COMMISSION EXPIRES OCI 13, 2017 ACTING IN COUNTY OF O AKLANDO

Notary Public	AYNE	County,	MI
			13.2017
ACTING	IN	OAFLAND	
GRANTEE			

CITY OF NOVI, a Michigan Municipal Corporation

By:

Robert J. Gatt Its: Mayor

STATE OF MICHIGAN ) ) ss. COUNTY OF \_\_\_\_ )

The amendment to ingress/egress easement was acknowledged before me this \_\_\_\_\_ day of \_\_\_\_\_, 2011, by David Landry, the Mayor of the City of Novi, on its behalf.

2

Notary Public

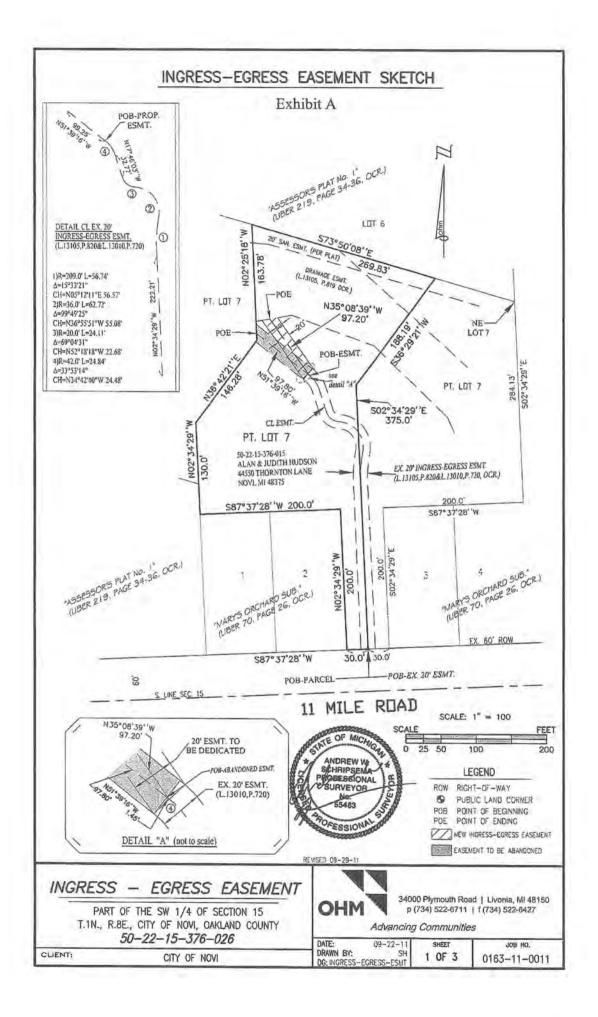
County,

My Commission Expires:\_

Drafted by and when recorded return to:

Elizabeth M. Kudla SECREST, WARDLE 30903 Northwestern Highway Farmington Hills, MI 48334

1723775\_1.doc



## INGRESS-EGRESS EASEMENT DESCRIPTION

## Exhibit A

#### LEGAL DESCRIPTION (THE PROPERTY)

(PER WARRANTY DEED, LIBER 18593, PAGE 593-594, OAKLAND COUNTY RECORDS)

Part of Lot 7, "Assessor's Plat No. 1", part of the SW 1/4 of Section 15, Town 1 North, Range 8 East, City of Novi, Oakland County, Michigan, as recorded in Liber 219 of Plats, Page(s) 34-36, Oakland County Records, more particularly described as follows:

Commencing at the NE corner of said Lot 7; thence the following courses along the boundary of said Lot 7; thence S 02°34'29" E 284.13 feet and S 87°37'28" W 200.0 feet and S 02°34'29" E 200.0 feet and S 87°37'28" W 30.0 feet to the Point of Beginning; thence continuing along the boundary of said Lot 7, S 87°37'28" W 30.0 feet and N 02°34'29" W 200.0 feet and S 87°37'28" W 200.0 feet and N 02°34'29" W 200.0 feet and S 87°37'28" W 200.0 feet to a point on the boundary of said Lot 7; thence N 02°34'29" W 130.0 feet along the boundary of said Lot 7 and an extension thereof; thence N 36°42'21" E 146.28 feet; thence N 02°25'18" W 163.78 feet to the Northerly line of said Lot 7; thence S 36°29'21" W 188.19 feet; thence S 02°34'29" E 375.0 feet to the Point of Beginning. Subject to all easements and restrictions of record, if any.

#### EXISTING 20 FT. INGRESS - EGRESS EASEMENT DESCRIPTION (LIBER 13105, PAGE 820 & LIBER 13010, PAGE 720, OAKLAND COUNTY RECORDS)

A 20 foot wide easement for ingress and egress, being a part of Lot 7, "Assessor's Plat No. 1", part of the SW 1/4 of Section 15, Town 1 North, Range 8 East, City of Novi, Oakland County, Michigan, as recorded in Liber 219 of Plats, Page(s) 34-36, Oakland County Records, more particularly described as follows: Commencing at the NE corner of said Lot 7; thence the following courses along the boundary of said Lot 7; thence S 02°34'29" E 284.13 feet and S 87°37'28" W 200.0 feet and S 02°34'29" E 200.0 feet and S 87°37'28" W 30.0 feet to the Point of Beginning; thence N 02°34'29" W 222.21 feet; thence 56.74 feet along a curve to the right, said curve having a radius of 209.0 feet, a central angle of 15°33'21" and a chord bearing and distance of N 05°12'11" E 56.57 feet; thence 62.72 feet along a curve to the left, said curve having a radius of 36.0 feet, a central angle of 99°49'25" and a chord bearing and distance of N 36°55'51" W 55.08 feet; thence 24.11 feet along a curve to the right, said curve having a radius of 20.0 feet, a central angle of 69°04'31" and a chord bearing and distance of N 52º18'18" W 22.68 feet; thence N 17º46'03" W 32.77 feet; thence 24.84 feet along a curve to the left, said curve having a radius of 42.0 feet, a central angle of 33°53'14" and a chord bearing and distance of N 34°42'40" W 24,48 feet; thence N 51°39'16" W 99.25 feet to the Westerly line of the subject property and the Point of Ending (said point being located N 73°50'08" W 387.47 feet and S 02°25'18" E 152.06 feet from the NE corner of said Lot 7). The extents of said easement to be shortened or lengthened to terminate at the Westerly line of the subject property.

Contains 10,454 square feet or 0.24 acres of land, more or less. Subject to all easements and restrictions of record, if any.

R	EWSED 09-29-11				
INGRESS - EGRESS EASEMENT		34000 Plymouth Ro	ad   Livonia, MI 48150		
PART OF THE SW 1/4 OF SECTION 15 T.1N., R.8E, CITY OF NOVI, OAKLAND COUNTY	OHM Adv		734) 522-6711   f (734) 522-6427		
50-22-15-376-026 CLIENT: CITY OF NOVI	DATE: 09-1 DRAWN BY: DG: INGRESS-EGRESS-	22-11 SHEET SH 2 OF 3 ESMT	JOB NO. 0163-11-0011		

## INGRESS-EGRESS EASEMENT DESCRIPTION

Exhibit A

#### AMENDED 20 FT. INGRESS - EGRESS EASEMENT

A 20 foot wide casement for ingress and egress, being a part of Lot 7, "Assessor's Plat No. 1", part of the SW 1/4 of Section 15, Town 1 North, Range 8 East, City of Novi, Oakland County, Michigan, as recorded in Liber 219 of Plats, Page(s) 34-36, Oakland County Records, more particularly described as follows: Commencing at the NE corner of said Lot 7; thence the following courses along the boundary of said Lot 7; thence S 02°34'29" E 284.13 feet and S 87°37'28" W 200.0 feet and S 02°34'29" E 200.0 feet and S 87°37'28" W 30.0 feet to centerline of existing ingress and egress easement; thence along said centerline the following six (6) courses: 1) N 02°34'29" W 222.21 feet, 2) 56.74 feet along a curve to the right, said curve having a radius of 209.0 feet, a central angle of 15°33'21" and a chord bearing and distance of N 05°12'11" E 56,57 feet, 3) 62.72 feet along a curve to the left, said curve having a radius of 36.0 feet, a central angle of 99°49'25" and a chord bearing and distance of N 36°55'51" W 55.08 feet, 4) 24.11 feet along a curve to the right, said curve having a radius of 20.0 feet, a central angle of 69°04'31" and a chord bearing and distance of N 52°18'18" W 22.68 feet, 5) N 17°46'03" W 32.77 feet and 6) 24.84 feet along a curve to the left, said curve having a radius of 42.0 feet, a central angle of 33°53'14" and a chord bearing and distance of N 34°42'40" W 24.48 feet to the Point of Beginning of the centerline of proposed easement, the easement lying 10 feet on each side of the following line; thence N 35°08'39" W 97.20 feet to the Southerly line of an existing drainage easement, as recorded in Liber 13105, Page 819, Oakland County Records and the Point of Ending. The extents of said easement to be shortened or lengthened to terminate at the Southerly line of said drainage easement and the lines of existing Ingress-Egress easement.

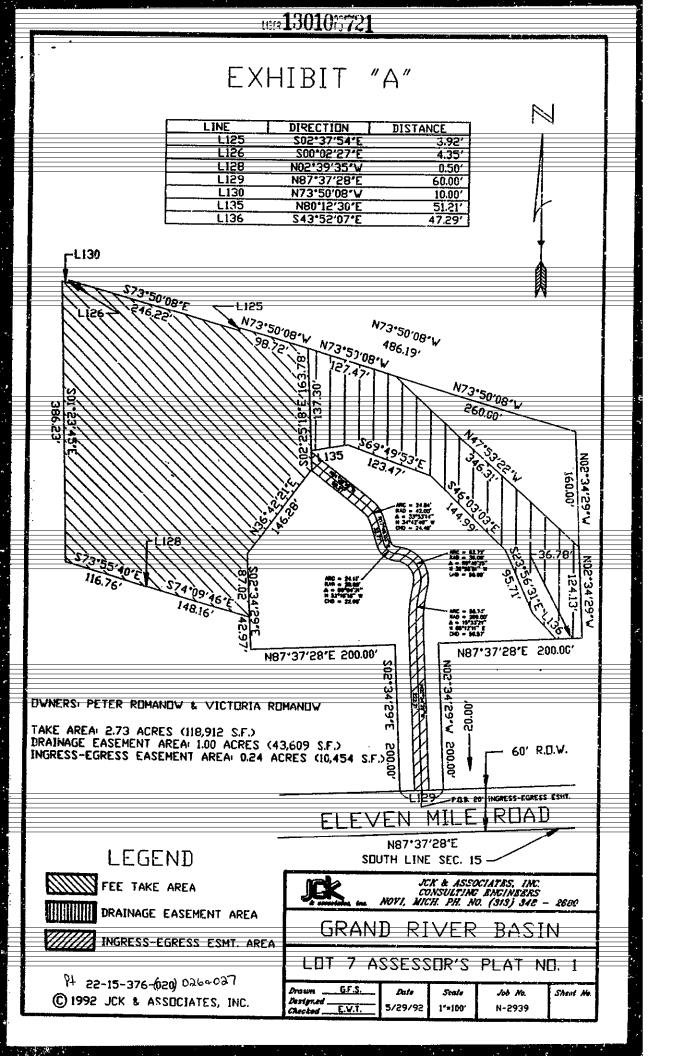
Contains 1,944 square feet or 0.045 acres of land, more or less. Subject to all easements and restrictions of record, if any.

### ABANDONED PORTION OF 20 FT. INGRESS - EGRESS EASEMENT

A 20 foot wide easement for ingress and egress, being a part of Lot 7, "Assessor's Plat No. 1", part of the SW 1/4 of Section 15, Town 1 North, Range 8 East, City of Novi, Oakland County, Michigan, as recorded in Liber 219 of Plats, Page(s) 34-36, Oakland County Records, more particularly described as follows: Commencing at the NE corner of said Lot 7; thence the following courses along the boundary of said Lot 7; thence S 02°34'29" E 284.13 feet and S 87°37'28" W 200.0 feet and S 02°34'29" E 200.0 feet and S 87°37'28" W 30.0 feet; thence N 02°34'29" W 222.21 feet; thence 56.74 feet along a curve to the right, said curve having a radius of 209.0 feet, a central angle of 15°33'21" and a chord bearing and distance of N 05°12'11" E 56.57 feet; thence 62.72 feet along a curve to the left, said curve having a radius of 36.0 feet, a central angle of 99°49'25" and a chord bearing and distance of N 36°55'51" W 55.08 feet; thence 24.11 feet along a curve to the right, said curve having a radius of 20.0 feet, a central angle of 69°04'31" and a chord bearing and distance of N 52°18'18" W 22.68 feet; thence N 17°46'03" W 32.77 feet; thence 24.84 feet along a curve to the left, said curve having a radius of 42.0 feet, a central angle of 33°53'14" and a chord bearing and distance of N 34°42'40" W 24.48 feet; thence N 51°39'16" W 1.45 feet to the Point of Beginning of the centerline of easement to be abandoned, the easement lying 10 feet on each side of the following line; thence N 51°39'16" W 97.80 feet to the Westerly line of the subject property and the Point of Ending (said point being located N 73°50'08" W 387.47 feet and S 02°25'18" E 152.06 feet from the NE corner of said Lot 7). The extents of said easement to be shortened or lengthened to terminate at the Westerly line of the subject property. Contains 1,920 square feet or 0.045 acres of land, more or less. Subject to all easements and restrictions of record, if any.

-		REVISED 09-29-11				
PART	OF THE SW 1/4 OF SECTION 15 BE., CITY OF NOVI, OAKLAND COUNTY	ОНМ			ad   Livonia, MI 48150   1 (734) 522-6427 35	
50-22-15-376-026		DATE:	09-22-1	SHEET	JOB NO.	
CLIENT: CITY OF NOVI		DRAWN BY: DG: INGRESS-	EGRESS-ESM		0163-11-0011	

-	$\frac{92}{263811}$
Existing Recorded tiers	130108720
INGRE	SS/EGRESS EASEMENT
KNOW ALL MEN BY THESE PRESENTS, the	AT PETER ROMANOW AND VICTORIA ROMANOW, HIS
WIFE, WHUSE ADDRESS IS 5655 SHIRLEY	Y ANN DRIVE, HARRISON, MICHIGAN 48625 Hichigan Municipal Corporation, whose address is
401/D West len Mile Road, Novi, Mic	bloan 48375, an easement for ingress/eques
of Novi, Oakland County, State of N	lowing described premises situated in the City Aichigan, to wit:
A 20 foot wide easement for ingress	
I INVEL UAKIANU LOUNTV. MICHIGAN, AS	recorded in Liber 219 of Plats, Pages 34-36,
Uak land County Records, the center l	ine of said easement being more particularly
following courses along the boundar	theast corner of said Lot 7, thence the y of said Lot 7; thence S02°34'29"E 284.13 reet
	"34''Y9"F 200 00 feet and \$27937'92"H 30 00 feet
to the point of deginning: thence N	102°34'29"W 222.21 feet; thence 56.74 feet along wing a radius of 209.00 feet, a central angle
or 15-33 21" and a chord bearing an	d distance of NO5º12'11"E 56 57 feet, thence
04.72 feet along a curve to the lef	t. Said Curve having a radius of 36 00 feet a
Central angle of 99-49-25", and a c	hord bearing and distance of N36°55'51"W 55.08 ve to the right, said curve having a radius of
ZV.UV TEEL, a CENTRAL AND LE OF 59"D	4'31" and a chord bearing and distance of
	46'03"W 32.77 feet: thenco 24 84 feet slove s
	g a radius of 42.00 feet, a central angle of istance of N34°42'40"H 24.48 feet; thence
NOL 39 10 W 99.25 feet to the wester	rly line of the subject property and the point
VI CHUTHU ISATU DOTRE DETRO TOCATEM	N/3*501108"W 387 47 Soot and \$0090571072 120 Ac
shortened or lengthened to terminate	aid Lot 7). The extents of said easement to be e at the westerly line of the subject property.
See Exhibit "A" attached hereto and	0001 OCT/9/92 Od:5723
Subject to special conditions as set	tforth in attached Exhibit <sup>Com</sup> BEEDS Point 0001 OCT18:92 Notation
For the sum of <u>\$4.360.00 (Four Tho</u>	wsand Three Hundred Thillars) == 2.63
damages, losses, claims, suits, cost suffer, sustain, or be subject to ca indirectly, by reason of the use of granted herein.	anting of this easement, the City of Novi shall antor, from and against any and all detriments, is, or other expenses which the Grantor may mused either wholly or in part, directly or the above premises pursuant to the rights
,	, successors, and assigns.
Dated this $\underline{z} \not\prec \underline{z}$ day of $\underline{z}$	eptembers, 1992.
Signed in the presence of:	Signed by:
	HAR FEGUDEEDS FAIL AND TO T
have & Boward	ATTA 1001 007.19/90 04:5704
Loss & BOWMAN	Peter Romanow
Touchi DO Sund in	A STATION TO THE STATE &
Laterentern C ale Taxas	HC Weetor ia Romanow *
STATE OF MICHICAN)	FFL OF ANTINA CAST OF A D S
COUNTY OF OAKLAND)	AND THE REPORT OF THE REPORT O
The foregoing instrument was acknowle September, 1992, by <u>Peter</u>	edged before me this <u>29</u> day of <u>r Romanow and Victoria Romanow, his wife</u> .
Drafted by and return to:	- Dang E. Bowman Notary Public
Gary E. B~wman JCK & Associates, Inc.	Aakland County Nichigan
P.O. Box 759	Oakland County, Michigan Commission Expires: 11-18-92
Novi, Michigan 48376	· · · · · · · · · · · · · · · · · · ·
N-2939	1 1 1 22-15-376-621) 0264027
	<b>О.К. – т</b> е



## 18/3**13010**%722

## EXHIBIT "B"

#### Environmental Inspection

Seller grants to City of Novi the right during the term of this option to perform any and all reasonable acts in connection with the premises which are deemed necessary and desirable by the City in order to determine whether or not the premises are suitable for its purposes and in particular to have the premises inspected for environmental contamination or hazardous materials. The Seller grants to City during the period of this option the following rights:

- a. To enter upon the premises to take percolation tests and other borings, make surveys or otherwise investigate the premises to determine its composition and suitability for its purposes.
- b. To allow entry upon the premises by the City of Novi or the City's environmental engineering firm to prepare an environmental site assessment or environmental audit report of the premises so as to assess with a reasonable degree of certainty the presence or absence of hazardous materials and the potential cost of clean up. If the inspection shows any material level of environmental contamination of hazardous materials the City shall have the option to terminate this Agreement by written notice to the Seller within ten (10) days after completion of the inspection and neither shall have any further liability to the other.
- c. The premises so disturbed by reason of the exercise of any of the foregoing powers, shall be reasonably restored to its original condition by the City of Novi.